

# WISCONSIN PROPERTY ASSESSMENT MANUAL 2011



## Wisconsin Property Assessment Manual TABLE OF CONTENTS

	Page
Chapter 1 OVERVIEW OF THE PROPERTY TAX	1-1
Professional Appraisal Practices	
Professional Ethics	
Statutes Governing Assessments	
Administrative Structure of the General Property Tax in Wisconsin	
Wisconsin's Equalized Values	
Chapter 2 ASSESSOR CERTIFICATION	2-1
History of Certification	2-1
Certification Levels	
Temporary Assessor Certification	2-5
Examination Guidelines	2-6
Delinquent Tax	
Revocation of Certification	
Recertifications	
Chapter Links and Contacts	
Chapter 3 STAFFING RECOMMENDATIONS	3-1
Budget	
Assessor Training	
Public Relations	
Office Space	
Staffing Requirements	
Position Descriptions	
Chapter 4 DATES GOVERNING ASSESSMENTS	4-1
The Assessment Cycle	
Chart: Annual Assessor Requirements by Assessment Type	4-2
Work Procedures	4-3
Calendar of Assessment Events	4-8
Chapter 5 REAL PROPERTY ASSESSMENT-GENERAL	
Discovery of Realty	
Mapping	5-1
Legal Descriptions	5-7
Rectangular Survey System	
Metes and Bounds	5-17
Recorded Subdivisions	5-24
Certified Surveys	5-25
Assessors Plats	
Wisconsin Plane Coordinate System	5-27
Abandonment of Railroad Lines	5-28
Listing	5-30
Property Record Card Requirements	5-30
Parcel Numbering System	5-32
Preparation of the Assessment Roll.	
Classification of Property	
Correction of Assessment Poll	5.46

Chapter 6 REAL PROPERTY ASSESSMENT-SPECIAL	6-1
Forest Crop Law	
Managed Forest Law	6-3
Tax Incremental Finance	6-7
Waste Treatment Facility	6-8
Valuation of Property with Contaminated Well	6-12
Chapter 7 REAL PROPERTY VALUATION	7-1
Part 1. Real Estate Concepts	
Bundle of Rights	
Ownership Interests	
Real Estate Instruments & Transfers.	
Part 2. Concepts of Value.	
Standards of Value	
Arms-Length Transaction	7-8
Uniformity	
Valuation Principles	
Valuation Considerations	
Property Considerations	
Part 3. Overview of Appraisal Practices	7-19
Scope of Assignment	7-19
Market Value of Bundle of Rights	7-19
Effective Date	7-19
Data Collection	7-19
Overview of 3 Approaches to Value	
Reconciliation	7-20
Sales Comparison Approach	7-21
Cost Approach	
Income Approach	
Part 4. Overview of Mass Appraisal	7-36
Chapter 8 RESIDENTIAL PROPERTY VALUATION (CLASS 1)	8-1
Valuing Land	
Site and Use Analysis	
Sales Comparison Approach	
Abstraction Method	
Allocation Method	
Capitalization of Ground Rents	8-9
Cost of Development Method	8-9
Valuing Improvements	8-15
Sales Comparison Approach	8-17
Cost Approach	8-20
Special Residential Properties	8-24
High End Residences	
Riparian Property	
Contaminated Property	
Historic Property	
Earth Sheltered Housing	
Solar Energy Systems	
Condominiums	
Timeshares	8-59
Chapter 9 COMMERCIAL VALUATION (CLASS 2)	0_1
Trends & Factors	
Commercial District Analysis	9-2

Market Area	9-5
Valuation Techniques.	9-6
Land Valuation	9-6
Improvement Valuation	9-10
Cost Approach	9-12
Income Approach	9-12
Market Rent vs. Contract Rent	9-13
Lease Considerations	9-32
Valuation of Specific Commercial Properties	9-34
Retail Stores	9-34
Shopping Centers	9-34
Office Buildings	9-35
Apartments	9-35
Bed and Breakfast Establishments	
Hotels and Motels	9-37
Federally Subsidized Housing	9-38
Golf Courses	9-47
Historic Properties	9-48
Contaminated Properties	9-49
Hospitals-Vacant New Construction	9-50
Wind Energy Systems	9-51
Landfill	9-52
Chapter 10 MANUFACTURING (CLASS 3)	
Overview of the Process	
Property Classification	
Exempt Machinery and Equipment Classification	
Definitions	
Manufacturing Valuation	
Business & Property Classification Index	
Telephone Company Assessment	
Utilities, Pipelines, Railroads and Airlines	
Manufacturing and Utility Section Offices Map	10-36
Chapter 11 AGRICULTURAL VALUATION (CLASS 4)	
1995 Wisconsin Statutory Changes (ACT 27)	
The Farmland Advisory Council	
Charge for Converting Use	
Full Valuation Compliance	
Classification	
Classification Examples	
Valuation	
Traditional Agricultural Valuation	
Special Purpose Agricultural Land Valuation	
Agricultural Production (NAICS) (Chapter 11, Appendix A)	
Calculating Use-Value of Farmland for Property Assessment Chapter Tax 18 (Chapter 11, Appendix B)	
Use-Value Conversion Charge (Chapter 11, Appendix C)  Agricultural Forest (Chapter 11, Appendix D)	
Agricultural Polest (Chapter 11, Appelluix D)	.11 <b>-</b> D-
Chapter 12 RESIDUAL LAND VALUATION	12 1
Undeveloped Land (Class 5)	
Forest Lands (Class 6)	
Volume Tables	12-3 12-1(

Chapter 13 PUBLIC RELATIONS IN THE ASSESSMENT OFFICE	13-1
Techniques of Public Relations	
Avoiding Criminal Trespass	
Public Relations in Revaluation	
Chapter 14 ASSESSMENT SALES RATIO ANALYSIS	14-1
Unusable Sales Data	
Determination of Sale Price	
Rejection Criteria	
Assessment Sales Ratio	
Use of Assessment/Sales Ratio Studies.	
Statistical Methods	
Statistical Testing of Sales Samples	
Use of Assessment/Sales Ratios	
Chapter 15 PERSONAL PROPERTY ASSESSMENT	15_1
Discovery of Personalty	
Classification Guide Real v. Personal	
Data Collection and Review	
Listing of Personal Property.	
Valuation of Personal Property	
Boats and Other Watercraft.	
Public Utilities	
Machinery, Tools, and Patterns	
Furniture, Fixtures, and Office Equipment	
All Other Personal Property	
Manufactured & Mobile Homes	
Omitted Personal Property	
Occupational Taxes	
Chapter 16 VALUATION OF FIXED ASSETS	16-1
Accounting for Fixed Assets	
Valuation of Fixed Assets	
Explanation of a Price Index	
Developing Composite Conversion Factors	
Statement of Personal Property	
Chapter 17 DATA COLLECTION & REPORTING	17-1
Retention of Assessment Records	
Real Property Forms and Record Systems	
Personal Property Forms and Record Systems	
Miscellaneous Forms.	
Form Index	
Chapter 18 BOARD OF REVIEW AND ASSESSMENT APPEALS	18-1
Board of Review	
Board of Review Sessions	
Board of Review - Clerk	
Duties of the Assessor	
Board of Review - Property Owner	
Appeals from the Board of Review Decision.	
To Circuit Court	
To Wisconsin Department of Revenue	

To Municipality and Court	
Section 70.75 Reassessments	
Schedule D-1 Exempt Computer Equipment	18-29
Chapter 19 REVALUATION	19-1
Section 70.05(5)(b) - Trespass	
Section 70.055 - Expert Help	
Section 70.05(2) - Assistant Assessors	
Section 70.75 - Reassessment	
Revaluation by Local Assessor	
Expert Assessment Resolution	
Standard Revaluation Contract.	
Standard Specifications for Revaluation	(PR-210)
Chapter 20 COMPUTER-ASSISTED ASSESSMENT	20-1
Computers	
Elements of an Automated Assessment System	20-7
Selection of a CAMA System	
Chapter 21 LEGAL REFERENCE	21-1
Legal Review of 2009 – 2010 Court Decisions	
Subject and Citation Index	e e e e e e e e e e e e e e e e e e e
Assessor	
Assessment Roll	
Real Property	
Personal Property	
Real Property v. Personal Property	
Uniformity of Assessments	
Exemptions of Property	
Board of Review	
General	21.9-1
Chapter 22 EXEMPTION GUIDE	22-1
Part I. Overview	
Burden of Proof	
Exemptions Strictly Construed	
The Exemption Application	
Evaluating Exemption Requests	22-3
Recurring Exemption Requirements	22-4
Taxed in Part	
Appealing Exemption Decisions	22-9
Part 2. Specific Exemptions	22-10
Education Institutions	22-10
Religious Institutions	22-10
Benevolent Associations	
Benevolent Low-Income Housing	
Chapter 50 Facilities	
Fraternal Societies	
US Government Owned Property	
Archaeological Sites	
Native American Property	
Part 3 Exemption Guide (Chart)	22.25

Chapter 23 CABLE TELEVISION	23-1
Introduction	
Definition	23-1
Headend	23-2
Distribution System	23-2
Subscriber Connection	23-3
Signal Carriage	23-3
Regulation	23-5
Data Collection and Review	23-5
Cable Television Valuation	
Personal Property	23-6
Unit Valuation	23-7
The Income Approach to Value	23-7
Direct Sales Comparison Approach	
Summary	
Glossary	23-15
GLOSSARY	G-I
Property Tax Terms	G-1
Statistical Terms	G-7
Architectural and Construction Terms	G-9
APPENDIX A	A-1
Compound Interest Tables	
Tables of Weights and Measures	
Addresses of Bureau of Equalization Offices	
Addresses of Bureau of Manufacturing/Utilities Offices	
Sources of Information, Maps, and Publications	
Standard System of Identifying and Coding Local Assessment Classification	
Cash Equivalent Financing	
Website Address Links	
Acronym List	A-50

#### CHAPTER 1

#### **OVERVIEW OF THE PROPERTY TAX**

Municipalities are the primary units of property tax administration in Wisconsin. Section 70.045 Wis. Stats., defines a property taxation district as "a municipality, either the town, village or city, in which general property taxes are levied and collected."

A separate property tax roll is prepared annually for each municipality (taxation district) in the state. The tax roll is the official record of the amount of taxes levied against property located within the municipality, and the portion of tax which will be paid by state tax credits.

The municipal clerk delivers a new tax roll and tax roll certificate to the treasurer of the municipality each December. The names and property descriptions in the tax roll come from the assessment roll, which is the official record of the taxable value of property within the municipality. These values determine how much of the total general property tax will be charged to each property taxpayer.

The law requires that the assessor as sess all property not exempt by law, which has any marketable value. To make an assessment the assessor must first identify the property and be able to distinguish it from other property. The assessor must understand the difference between real and personal property and be thoroughly familiar with the different classes of property.

An assessor provides two major services. The first is to administer the official duties of the office such as preparing assessment rolls, granting exemptions, filing reports, and monitoring assessment performance. The second is to discover, classify, and value property Successful property assessment requires the assessor to apply professional standards and practices when engaging in administrative and appraisal activity.

#### PROFESSIONALLY ACCEPTABLE APPRAISAL PRACTICES

1991 Wisconsin Act 39 changed Section 70.32 Wis. Stats., to require that property be assessed according to professionally acceptable appraisal practices. This language applies directly to Wisconsin's assessment professionals.

The International Association of Assessing Officers (IAAO) also prescribes standards and practices specifically for assessors. The IAAO was one of the founding members of the Appraisal Foundation and continues to be represented by that organization. The efforts of the Appraisal Foundation and the IAAO continue to be in concert, including the importance of providing USPAP standards that govern professional appraisal and assessment practices. The Department of Revenue will require assessor compliance with USPAP by the year 2012.

#### **Statutes and Case Law**

Although statutes and case law may be thought of as standards, they are not optional in the sense of "attempting to achieve." Rather, they are required.

Two of the primary requirements are contained in Sections 70.32 and 70.05, Wis. Stats. Section 70.32, requires assessors to assess residential, commercial, manufacturing, forest, other, and personal property at full value. Agricultural land must be assessed according to use value guidelines, and undeveloped and agricultural forest must be assessed at 50% of its full value. Section 70.05, Wis. Stats., requires each major class of property, except agricultural, to be assessed within ten percent of full value once in every five-year period.

1-1 Revised 12/10

#### **Performance and Technical Standards**

Performance and Technical standards for Wisconsin's assessors are contained primarily in three documents.

- The Wisconsin Property Assessment Manual (WPAM).
- International Association of Assessing Officers (IAAO) Technical Standards. (Effective 1-1-12)
- Uniform Standards of Professional Appraisal Practice (USPAP). (Effective 1-1-12)

#### **WISCONSIN PROPERTY ASSESSMENT MANUAL (WPAM)**

The Wisconsin Property Assessment Manual describes technical, procedural, and administrative practices. It also defines procedures, policies, and assessor performance expectations.

The authority for preparing the *Wisconsin Property Assessment Manual* comes from Section 73.03 of the Wisconsin Statutes. This statute requires that the Department of Revenue prepare a manual that "shall discuss and illustrate accepted assessment methods, techniques and practices with a view to more nearly uniform and more consistent assessments of property at the local level." It goes on to say "The manual shall be amended by the department from time to time to reflect advances in the science of assessment, court decisions concerning assessment practices, costs, and statistical and other information deemed valuable to local assessors by the department."

The 2010 Wisconsin Property Assessment Manual prescribed new standards to take effect in 2012. The new standards are:

- 1. Technical Standards from the International Association of Assessing Officers which deal with issues such as mass appraisal, public relations, and sales ratio studies.
- 2. *Uniform Standards of Professional Appraisal Practice* from the Appraisal Foundation. These standards focus on practices that promote public trust and on communicating in a manner that is meaningful and not misleading.

#### IAAO TECHNICAL STANDARDS

The International Association of Assessing Officers (IAAO) strives to be the "internationally recognized leader and preeminent source for innovation, education, and research in property appraisal, assessment administration, and property tax policy."

The IAAO accomplishes this, in part, by publishing Technical Standards. These are listed below and are available without charge from the IAAO website at <a href="https://www.iaao.org">www.iaao.org</a>:

- Guide to Assessment Administration Standards
- Standard on Contracting for Assessment Services
- Standard on Administration of Monitoring and Compliance Responsibilities
- Standard on Assessment Appeal
- Standard on Automated Valuation Models (AVMs)
- Standard on Digital Cadastral Maps and Parcel Identifiers
- Standard on Facilities, Computers, Equipment, and Supplies
- Standard on Manual Cadastral Maps and Parcel Identifiers
- Standard on Mass Appraisal of Real Property
- Standard on Professional Development
- Standard on Property Tax Policy
- Standard on Public Relations
- Standard on Ratio Studies
- Standard on Valuation of Personal Property
- Standard on the Valuation of Properties Affected by Environmental Contamination
- Standard on Verification and Adjustment of Sales

Whether or not the IAAO Standards appear in the WPAM, the most current version in effect on January 1 or a given assessment year is incorporated by reference in the manual.

#### UNIFORM STANDARDS OF PROFESSIONAL APPRAISAL PRACTICE (USPAP)

The Appraisal Foundation strives to be the "ultimate source of appraisal standards, appraiser qualifications and standards of ethical conduct in all valuation disciplines to assure public trust in the valuation profession." The Appraisal Foundation has codified industry-wide appraisal standards in a document entitled *Uniform Standards of Professional Appraisal Practice* (USPAP).

The Appraisal Foundation's stated purpose for USPAP is to "promote and maintain a high level of public trust in appraisal practice by establishing requirements for appraisers. It is essential that appraisers develop and communicate their analyses, opinions, and conclusions to intended users of their services in a manner that is meaningful and not misleading."

The USPAP document is updated every two years and is available without charge on the Foundation's website (www.appraisalfoundation.org). The USPAP table of contents includes:

Preamble
Ethics Rule
Competency Rule
Scope of Work Rule
Jurisdictional Exception Rule
Standards and Standards Rules

Standard 1: Real Property Appraisal, Development Real Property Appraisal, Reporting

Standard 3: Appraisal Review, Development and Reporting Standard 4: Real Property Appraisal Consulting, Development Standard 5: Real Property Appraisal Consulting, Reporting Mass Appraisal, Development and Reporting Standard 6: Personal Property Appraisal, Development Standard 7: Personal Property Appraisal, Reporting Standard 8: Standard 9: Business Appraisal, Development Standard 10: **Business Appraisal Reporting** 

Whether or not those sections of USPAP appear in the WPAM, the most current version in effect on January 1 of a given assessment year is incorporated by reference in this manual, beginning with January 1, 2012 assessments.

The Preamble of USPAP states "USPAP does not establish who or which assignments must comply. Neither The Appraisal Foundation nor its Appraisal Standards Board is a government entity with the power to make, judge, or enforce law. Compliance with USPAP is required when either the service or the appraiser is obligated to comply by law or regulation, or by agreement with the client or intended users." Section 70.32 Wis. Stats., requires the use of professionally acceptable appraisal practices therefore, beginning January 1, 2012, assessments must be conducted in a manner that meets those USPAP standards applicable to assessment practice.

There are exceptions to USPAP, which are recognized in the Jurisdictional Exception Rule. This rule states, in part, "If any applicable law or regulation precludes compliance with any part of USPAP, only that part of USPAP becomes void for that assignment." In an assignment involving a jurisdictional exception, USPAP requires the appraiser to:

- 1. identify the law or regulation that precludes compliance with USPAP;
- 2. comply with that law or regulation;
- 3. clearly and conspicuously disclose in the report the part of USPAP that is voided by that law or regulation; and cite in the report the law or regulation requiring this exception to USPAP compliance

The jurisdictional rule goes on to say, "Law includes constitutions, legislative and court-made law, and administrative rules and ordinances." These provisions recognize the need to respect jurisdictional requirements when appraising property for assessment purposes.

USPAP Standard Rule 6 addresses mass appraisal.

"In developing a mass appraisal, an appraiser must be aware of, understand, and correctly employ those recognized methods and techniques necessary to produce and communicate credible mass appraisals." For example, when reporting a mass appraisal, the appraiser must follow USPAP Standards Rule 6-2 which requires the appraiser to identify the client and other intended users, the intended use of the appraisal, the type and definition of value, the effective date of the appraisal, the characteristics of the properties, and the scope of the work necessary to produce a credible assignment.

#### **PROFESSIONAL ETHICS**

Ethics serve to guide professional conduct and behavior. Section 19.59 Wis. Stat., defines a code of ethics for local government officials, including assessors. Several portions of the statute are of particular import to municipal assessors. For example, Section 19.59(1)(a) states in part,

"No local public official may use his or her public position or office to obtain financial gain or anything of substantial value for the private benefit of himself or herself or his or her immediate family, or for an organization with which he or she is associated."

Section 19.59(1)(b), Wis. Stats. states in part,

"No person may offer or give to a local public official, directly or indirectly, and no local public official may solicit or accept from any person, directly or indirectly, anything of value if it could reasonably be expected to influence the local public official's vote, official actions or judgment, or could reasonably be considered as a reward for any official action or inaction on the part of the local public official."

Section 19.59(1)(c)1, Wis. Stats. states in part that no local public official may

"Take any official action substantially affecting a matter in which the official, a member of his or her immediate family, or an organization with which the official is associated has a substantial financial interest."

In addition to the statutory ethics requirements, the assessor will find ethical considerations related to appraisal practices in the Ethics Rule of USPAP which states,

"An appraiser must promote and preserve the public trust inherent in appraisal practice by observing the highest standards of professional ethics."

USPAP's Ethics Rule is divided into four sections: Conduct, Management, Confidentiality, and Record Keeping. Although appraisers are responsible to conform to all of these, the parts most applicable to Wisconsin assessors are the Conduct and Confidentiality provisions.

The Conduct provision states in part, "An appraiser must perform assignments with impartiality, objectivity, and independence, and without accommodation of personal interests."

The Confidentiality provision states in part, "an appraiser must protect the confidential nature of the appraiser-client relationship. An appraiser must act in good faith with regard to the legitimate interests of the client in the use of confidential information and in the communication of assignment results."

Violation of any ethical code is considered misconduct on the part of certified assessment personnel and is subject to disciplinary action.

#### STATUTES GOVERNING ASSESSMENTS

For purposes of taxation, property in Wisconsin is divided into general property and exempt property. General property is defined as all property that has not, by law, been exempted from general property taxes. (Chapters 70, 76, and 77 of the Wisconsin Statutes specify the types of property that are exempt.) General property taxes are levied by the state and by local taxing jurisdictions and are charged to a unit of property in the same proportion that the unit's value is to the total property value within the jurisdiction.

General property is divided into two broad categories, real property and personal property. Real property is land, any improvements that have been attached to the land, and all fixtures, rights, and privileges pertaining thereto. Personal property includes all goods, wares, merchandise, chattels, and effects, of any nature or description having any real or marketable value, and not included in real property.

An additional class of property has been added to Section 70.32 under the 2003 Act 33. General real property must, by law, be further divided into the following eight classes, according to its use:

- 1 Residential
- 2. Commercial
- 3. Manufacturing
- 4. Agricultural
- 5. Undeveloped Land, formerly swamp, or waste
- 5m. Agricultural Forest
- 6. Productive Forest Land
- 7. Other

There is also a requirement that general personal property must be placed in one of the following categories:

- steam and other vessels
- machinery, tools and patterns
- furniture, fixtures and equipment
- all other general personal property

It is the job of the assessor to estimate the value of property as of January 1 of each year and to record this information in the assessment roll. All real property is recorded in one section of the assessment roll while personal property is recorded in a separate section.

Section 70.32, Wis. Stats., refers to the assessment of real property. Usually, parcels of real property will be 40 acres (a quarter-quarter section) or smaller pieces (blocks or lots, for example) derived from the subdivision of an original 40 acre parcel. Whatever its size, or legal description, every parcel of general real property which is listed separately in the roll must first be classified by use and then be assigned a value for land, and for improvements, if there are any, which will be used in the calculation of the tax to be charged against the property. If a legal description of real property contains different classes of property, the assessor should indicate how much of the parcel's total acreage and value is within each class (refer to chapter 11 for instructions on how to value agricultural property). The name and address of each owner or other person or company responsible for the tax should also be entered next to the property description.

The law, under Section 70.30, Wis. Stats., also refers to the assessment of the several items of personal property which are to be separately valued and taxed. The assessor must list the name of each person who will be charged a general tax on personal property, and next to the person's name must be entered the number and value of the several items for which the person will be taxed. Each person listed separately, and the number and value of items charged to that person, are often referred to collectively as an account.

Manufacturing property is assessed by the State. Beginning with the January 1, 2003 manufacturing assessments the Department of Revenue will charge municipalities with manufacturing properties. The annual fee will be based on equalized value of the manufacturing property located in the municipality multiplied by a rate determined by the department to cover 50% of the budgeted cost associated with administering the assessments. The state assesses manufacturing property at the same time that local assessors are determining the value of non-manufacturing property. The state prepares an assessment roll for the manufacturing property located in a municipality while the local assessor prepares a roll for all other property within the same municipality. Owners of manufacturing property may protest the state-determined values to a state Tax Appeals Commission. Owners of non-manufacturing property may protest the locally determined values to a local Board of Review.

In each assessment roll, there is one list of separate parcels of real property, and another list of separate personal property accounts. The January 1 value recorded in the assessment roll for each property is the basis used to determine how much of the total general tax levy is to be charged to that real or personal property.

Before the amount of property tax for each individual property can be determined, the amount of money to be spent by each of the various taxing jurisdictions must be known. In Wisconsin, the state, counties, towns, villages, cities, and school districts are all taxing jurisdictions. Each jurisdiction may levy a general property tax on properties located within its legal boundaries for use by the jurisdiction to finance its operations. While the general property tax is the principal source of revenue over which the local units have direct control, the property tax does not supply all revenues that these units need. Certain non-property revenues that are collected by the state are returned to local, school, and county units by sharing the tax collected through aids or credits. Consequently, the property tax has become a supplemental tax which is levied by the

local, school, and county units after all other non-property revenues have been estimated. The sum of the tax is the difference between the estimated expenditures to be made by the jurisdiction in the next year, and the estimated non-tax revenues available to the jurisdiction in the next year, such as state aids, shared taxes, and license fees.

Once the amount of taxes to be levied by each taxing jurisdiction has been determined, the tax levy must be divided among all of the taxation districts that contain territory in the jurisdiction. A state levy, for example, would be apportioned among all of the taxation districts in the state; an individual county's levy among all of the taxation districts in the school district.

All of the values in different municipalities but in the same taxing jurisdiction, must be pulled together to calculate how much of the total levy to apportion to each municipality. The values determined by local assessors cannot be used to apportion levies among different municipalities. To do so would violate the rule of uniformity, because different assessors may value property at different percentages of fair market value; therefore, the state, using various information, converts the assessed values, by municipality, and by taxing jurisdiction, to a uniform level. These uniform values are also called equalized values because all of the various local levels of assessment have been equalized and all of the general property has been valued on an equal basis, namely 100 percent of market value. The equalized values are used by the taxing jurisdictions to apportion their tax levies among municipalities.

While local, school, county, and state units each levy a tax on property, only the local units make the primary assessment and the initial tax collection. This is accomplished in the following manner. The state reforestation tax is billed to each county clerk who, in turn, bills this tax to each town, city, and village within the county.

School boards levy a tax on property after they have estimated their non-property revenues and these taxes are billed by the school clerk to each taxation district, or part of a taxation district, within the school district. Likewise, all taxes levied on property by the county boards are billed by the county clerk to each town, village, and city within the county. All of these bills are apportioned among the various municipalities or school districts within the county, based upon the proportion of full property values that each individual district or municipality bears to the county total full value.

After the levies are apportioned by the taxing jurisdictions, the local clerk totals all of these billings and adds them to the amount, if any, the local unit has levied on property for local needs. The amount of this total tax levy that will be borne by each property is based on the assessed value of each property as established by the local assessor, in relation to the total assessed value of the taxing district. The relationship of each individual assessment to the total assessed value of the taxation district will equal the tax liability for each property in relation to the total tax liability of the tax district.

### <u>Individual Assessment</u> = <u>Individual Tax Liability</u> Total Assessed Value Total Tax Liability of Taxation District

To apportion the tax levies among the individual properties in the taxation district, the tax rate is calculated. The tax rate is the rate that is necessary to raise sufficient money from the property tax to meet the levy. It is determined by dividing the total assessment of a district into the levy and is often expressed in dollars per hundred or dollars per thousand of assessed value.

Once the tax rate has been established, the amount of property taxes to be borne by an individual property is determined by multiplying the assessed value by the tax rate.

When the town, city, or village treasurer collects the taxes, considerable amounts of money are turned over to the county. The county in turn, keeps the county taxes, but returns the amount of the state reforestation to the State Treasurer.

To summarize, the allocation of school, county, and state taxes to each taxation district is based upon the full value of the entire district, but the amount allocated to each individual taxpayer is based upon the local assessed value of each parcel.

1-8

	Figure 1-1							
BASIC PROPERTY TAX FUNCTIONS OF THE SEVERAL UNITS OF GOVERNMENT								
GOVERNMENTAL UNIT	TAX LEVY OR APPORTIONMENT	ASSESSMENT	REVIEW	TAX COLLECTION				
Local Taxation District  Town Village City	For general government- Fire, Police, Public works, etc. levied by town, village or city board of common council. Tax billed to individual property owners	Made by town, village, city or county assessing officers. Assessed value for each parcel entered in local assessment roll-(Section 70.05-70.10) or by the county assessor if under 70.99	Local Board of Review, Circuit Court, State Supreme Court (Section 70.46) and Wisconsin Department of Revenue	All collections made by local treasurer in the first instance. Local treasurer remits county & state taxes collected to county treasurer & school taxes to treasurer of school district				
Special Purpose District	For general operations, capital improvements and debt retirement; general property tax levied by district commission and apportioned to taxation district clerks, special assessments and charges billed directly to taxpayer.	Made by Wisconsin Department of Revenue Sections 60.306(3), 33.30(3)(c)	No specific review per se	All general property tax monies received from taxation district treasurer. Special assessments and charges may be collected by special purpose district treasurer				
Vocational, Technical and Adult Educational District	For capital improvements, operation maintenance, debt retirement; levied by district boards & apportioned to taxation district clerks by district board secretary (Section 38.16)	Made by Wisconsin Department of Revenue (Section 38.16)	No specific review per se	None- all property tax monies received from taxation district treasurer.				
School District	For school construction & operation; levied by school boards & apportioned to taxation district by clerk of school district. (Section 120.12)	Made by Wisconsin Department of Revenue (Section 121.06) known as equalized value of school districts.	No specific review per se	None- All property tax monies received from taxation district treasurer.				
County	For welfare & highways, etc. Levied by county board and apportioned to taxation districts by county clerk. (Section 70.63)	Made by Wisconsin Department of Revenue. (Section 70.57) See (1) below	Wisconsin Tax Appeals Commission (Section 70.64)	County treasurer collects only delinquent taxes and postponed payments, but must keep complete record of all payments over extended period of time.				
(1) County may now	For reforestation purposes levied by state legislature (Section 70.58) and apportioned to each county by Department of Administration & Secretary of State. (Section 70.60)	Made by Wisconsin Department of Revenue (Section 70.57). Known as full values or county assessment. The assessment of manufacturing property is also a state function	Wisconsin Department of Revenue (Section 70.57 [2] & [3])	None- State treasurer receives all property tax money due from county treasurer.				

#### ADMINISTRATIVE STRUCTURE OF GENERAL PROPERTY TAX

The power to tax property was granted to local governments by Article VIII of the Constitution of the State of Wisconsin. This article requires that the taxation of property be uniform. To ensure uniformity in the taxation of property throughout the state, the State Legislature has sole responsibility for all laws pertaining to property tax assessments and tax collection. It has the right to prescribe what shall be taxed and what shall not be taxed, and to classify persons and property for purposes of taxation. To further promote uniformity of local property tax administration, the Wisconsin Department of Revenue has been given broad supervisory and regulatory duties that are implemented primarily through the Division of State & Local Finance.

In Wisconsin, the property tax is administered on a widely decentralized basis and touches every level of government. The following outlines the various duties of town, village, city, county, and state governments in regard to the administration of the property tax. This list is by no means complete, but includes the most important areas.

#### TOWN, VILLAGE, AND CITY GOVERNMENTS

#### **GOVERNING BODY, TOWN BOARD, COMMON COUNCIL, BOARD OF TRUSTEES**

Each municipality must raise the funds needed to operate its own functions in addition to its share of the funds needed for the county and school district operations and the state forestation tax. Property taxes are the major source of revenue for local units, and primary responsibility for assessment and tax collections rests with each town, village and city in the state. The governing units provide for a method of selecting the assessor and assistant assessor. They fill vacancies and unexpired terms of assessing officials, establish the salaries of assessing officials, and provide the operating and capital budgets of the assessor's office (in counties not under the county assessor system). In counties adopting the county assessor system, the assessor is appointed either by the county executive, the county administrator, or the chairman of the county board with the approval of the county board.

#### **ASSESSOR**

It is the assessor's duty to discover, list and value all taxable real and personal property within the taxation district. It is the assessor's responsibility to ensure that parcels within the district are valued uniformly. Preparation of the annual assessment roll is the end result of each year's work. The assessor also submits a number of annual reports to the Department of Revenue concerning changes to property, which are discovered each year.

By far the largest percentage of assessors are part-time officials. Full-time assessors are found primarily in the more densely populated municipalities and are provided for in counties under the county assessor system authorized by Section. 70.99, Wis. Stats., Personnel of the Department of Revenue who value manufacturing property are also referred to as "the assessor."

#### **Methods of Selection**

Section 70.05(1), Wis. Stats., requires that each taxation district have an assessor. "There shall be elected at the spring election one assessor for each taxation district not subject to assessment by a county assessor under Section 70.99, Wis. Stats. if election of the assessor is provided." The election of assessors, whether in a town, village, or city, is held biennially in odd numbered years. An elected assessor must be an elector of the taxation district, and holds office for a term of two years.

As an alternative to an elected assessor, the law makes provision for the appointment of assessors. Whenever an assessor is appointed, the requirement that the assessor be an elector of the taxation district does not apply. If a corporation is appointed as the assessor, the corporation shall designate the person in its employ who will be responsible for the assessment.

An assessor, whether elected or appointed, must be currently certified by the Department of Revenue. Certification of assessors is discussed in more detail later in this chapter.

Aside from these basic requirements, the statutory provisions for selecting the assessor vary somewhat for towns, villages, and cities; therefore, each will be discussed separately.

#### **Towns**

Section 60.30, Wis. Stats., outlines the election of assessors in towns. This section provides for the election of an assessor biennially, in the odd numbered years, as described above. Elected assessors in towns must take and file the official oath of office within five days before June 1, even though the assessor is elected in the April election. This is done so that when the Board of Review meets in May the newly elected assessor has not yet taken office, and therefore, is not put in the awkward position of having to defend assessments made by the previous assessor.

The law also provides methods of appointing town assessors. There are two different ways that a town may change from an elected assessor to an appointed assessor. One way is through a referendum, the other is by a vote of the electors at the town meeting. The provisions for appointing assessors are listed in Section 60.307 Wis. Stats. This section also provides that no assessor may hold the office of treasurer and assessor at the same time. In addition, it allows the electors of a town, by referendum held at a regular or special election, to vote to combine the offices of the assessor and clerk, to take effect at the expiration of the current terms of both officers.

#### Villages

Section 61.19, Wis. Stats., governs the selection of assessors for villages. It provides for the election of an assessor in each village in odd-numbered years, except as otherwise provided. This section also provides that the method of selection or tenure of any office may be changed in accordance with the provisions of Section 66.01, Wis. Stats.

Section 66.01, Wis. Stats., applies to both villages and cities, and deals with home rule and the manner of enacting, amending, or repealing a city or village charter. As it applies to the assessor, this section provides that an ordinance, which could change the method of selection or tenure of an assessor, can be passed by a two-thirds vote of the governing body. Such an ordinance cannot take effect until 60 days after its passage and publication and may be submitted to a referendum vote initiated by either the electors or the governing body.

Section 61.34(2), Wis. Stats., provides for the joint employment of an assessor through a cooperative arrangement among villages or cities. It states that "The village board, in behalf of the village, may join with other villages or cities in a cooperative arrangement for executing any power or duty in order to attain greater economy or efficiency, including joint employment of appointive officers and employees." This enables cooperating districts to employ a full-time, non-resident, professional assessor.

The law requires that in villages, the assessor's oath must be administered and filed within five days after notice of appointment is given and for elected assessors within five days before June 1.

#### Cities

For cities, the selection of the assessor is outlined in Section 62.09, Wis. Stats. This section provides for selection of city officials either by appointment or through election by voters. It also states that officers shall continue to be selected in the manner prevailing until changed in accordance with the provisions of Section 66.01, Wis. Stats. The requirements of this section were discussed previously in regard to the selection of assessors in villages. The same provisions also apply to cities.

There are special provisions for the selection of assessors in first class cities. Section 70.06, Wis. Stats., governs the process and provides that the assessment of property be under the direction of the commissioner of assessments. The commissioner of assessments is responsible for dividing the city into tax districts and appointing one assessor for each district. The assessors must be residents of the city, are full-time employees, and hold office in accordance with the civil service laws. With the approval of the common council, the commissioner of assessments also has the authority to appoint a chief assessor, chief appraisers, supervising assessors, supervising appraisers, property appraisers, and other expert technical personnel as necessary for the valuation of the city to be made in accordance with law.

In cities, appointed assessors must take and file the official oath within ten days after notice of the appointment. Elected assessors must take and file the oath within five days before June 1.

#### **Assistant Assessors**

The law also makes provision for the appointment of assistant assessors. Section 70.05(2), Wis. Stats., provides that the governing body of any town, city or village not subject to county assessment under Section 70.99 Wis. Stats., may provide for the selection of one or more assistant assessors to assist in the discharge of the assessor's duties. The word "assistant" means one who acts as a subordinate helper. Many municipalities hire appraisal firms under this section to aid the assessor in performing a revaluation. In such cases, much of the assessment work may be performed by the appraisal firm; however the assessor still has final responsibility for the assessments. Assistant assessors hired under this section are not required to be residents of the taxation district.

#### **Expert Help**

Section 70.055, Wis. Stats., provides a means by which the governing body of a municipality may employ expert help to work with the assessor in completing an equitable assessment in compliance with the law. This section states "If the governing body of any town, village or city not subject to assessment by a county assessor under Section 70.99 Wis. Stats., determines that it is in the public interest to employ expert help to aid in making an assessment in order that the assessment may be equitably made in compliance with law, the governing body may employ such necessary help from persons currently certified by the Department of Revenue." This section is used when a municipality determines that an equitable and uniform assessment cannot be made without a revaluation of the entire municipality. Therefore, expert help is hired to work with the assessor to perform a revaluation. When hired, the expert help has the same powers and duties as the regular assessor. The local assessor is not relieved of any responsibility when an expert appraiser is hired to aid in making the assessments. When appointed, the expert help acts together with the assessor as an assessment board in exercising the powers and duties of the assessor. All persons appointed under this section must file the official oath prior to beginning the duties of office.

#### **Vacancies**

In addition to methods of selecting assessors for a full term, the law also provides a means for filling vacancies in that office. Sections 17.23 through 17.25, Wis. Stats., outline the procedure for cities, villages, and towns.

If a vacancy occurs in a city where the assessor is elected, the law provides for a temporary appointment by the appointive power until a successor is elected and qualifies. The elected successor would remain in office for the remainder of the unexpired term. In cities where the assessor is appointed, vacancies are filled in the same manner as the original appointment for the remainder of the unexpired term.

For vacancies in villages where the assessor is elected, the law provides for a temporary appointment by a majority of the village board for the remainder of the unexpired term, or until a special election can be held. If the assessor is an appointed position, the vacancy is filled in the same manner as the original appointment.

In towns, a vacancy in the office of an elected assessor is filled by appointment by the town board for the remainder of the unexpired term. In towns where the assessor is appointed, vacancies are filled by appointment for the remainder of the unexpired term by the appointive power in the same manner as the original appointment.

#### Certification

All assessors and assessment personnel performing assessment work in the state must be currently certified in compliance with law and the administrative rules prescribed by the Department of Revenue. Section 70.05(1), Wis. Stats., provides that no person may assume the office of town, village, or city assessor unless certified by the Department of Revenue as qualified to perform the functions of the office of assessor. If a person who has not been certified is elected to the office, the office shall be vacant and the appointing authority shall fill the vacancy from a list of persons so certified by the Department of Revenue. The law further provides that assistant assessors and expert help must also be certified as specified in Section 70.05(4), Wis. Stats., which states: "All assessment personnel . . . appointed under this section shall have passed an examination and have been certified by the Department of Revenue as qualified for performing the functions of the office" and in Section 70.055(1), Wis. Stats., which requires that applicants for certification as expert appraisers submit satisfactory evidence that they possess the necessary qualifications for certification by successfully completing an examination given by the Department of Revenue.

The Department of Revenue, under Section 73.09, Wis. Stats., is granted the authority to establish by rule, the level of certification, continuing education requirements, examinations, and the requirements for and responsibilities associated with temporary certification for all assessors and assessment personnel of each local unit of government and for county assessor systems. The Assessor Certification Program is discussed in more detail in Chapter 2. Information regarding the Assessor Certification Program can be found on the DOR web site at the following address: <a href="https://www.revenue.wi.gov/training/assess/index.html">www.revenue.wi.gov/training/assess/index.html</a>

#### Compensation

The statutes provide for compensation for assessors, but except for the county assessor, leave the amounts up to the judgment of the employer. Salaries for the assessor and other appraisal positions should be competitive with other appraisal positions, and not based on the salaries of other local officials. Competitive salaries are necessary to retain a competent assessor and other appraisal staff. For the county assessor, the Office of State Human Resources Management recommends a reasonable salary range based upon pay for comparable work or qualifications in the county.

#### Liability/Causes for Removal

It has been determined by the courts that an assessment made in good faith cannot be questioned in a court of equity, and that the assessor's duties are quasi-judicial, which relieves the assessor from personal liability for errors in the performance of the duties of office. This does not, however, include intentional misconduct or fraud. The law provides that any assessor who willfully or intentionally violates or fails to perform the duties imposed on that office by law, is subject to a state fine, civil liability, or removal from office.

#### State Fine

Section 70.501, Wis. Stats., provides that any assessor who intentionally violates or fails to perform any of the duties imposed by law shall be subject to a fine of \$50 to \$250. It states "Any assessor, or person appointed or designated under Sections 70.055 or 70.75, Wis. Stats. who intentionally fixes the value of any property assessed at less or more than the true value thereof prescribed by law for the valuation of the same, or intentionally omits from assessment any property liable to taxation in the assessment district, or otherwise intentionally violates or fails to perform any duty imposed by law relating to the assessment of property for taxation, shall forfeit to the state not less than \$50 nor more than \$250."

#### **Civil Liability**

Section 70.503, Wis. Stats., provides that an assessor found guilty of any violation or omission of duty is liable in damages to any person sustaining loss or injury as a result. It says "If any assessor or person appointed or designated under Sections 70.055 or 70.75, Wis. Stats. is guilty of any violation or omission of duty. such persons shall be liable in damages to any person who may sustain loss or injury thereby, to the amount of such loss or injury; and any person sustaining such loss or injury shall be entitled to all the remedies given by law in actions for damages for tortious or wrongful acts."

#### Removal

Section 17.14(1), Wis. Stats., provides that any assessor, in addition to being removable as otherwise provided, may be removed by the circuit court for the county for one or more of the following causes:

- a. Willful or intentional assessment of property at other than its true cash value with the intent to subject the property to more or less than its lawful share of taxes.
- b. Willful or intentional omission of taxable property from the assessment roll with intent to permit the same to escape taxation.
- c. Willful or intentional assessment of the property of one person at a lower value than the property of another or others whereby favoritism or discrimination between taxpayers in the district is shown.
- d. Solicitation or receipt of any favor, reward, money, or other thing of value from the owner of any taxable property in the assessment district for the assessment or valuation of property at other than its true cash value.
- e. Solicitation or demand by any assessor, of any owner of property liable to assessment in the assessment district, to aid, assist, or promote the business or interests of the assessor so that by means and virtue of the office, the assessor gains or receives pecuniary profit or advantage that could not otherwise have been gained or received.
- f. Any violation of law in the valuation or assessment of property in the assessment district.
- g. Failure to use the *Wisconsin Property Assessment Manual* provided under Section 73.03(2a), Wis. Stats. and as required by Sections 70.32(1) and 70.34, Wis. Stats.

#### **BOARD OF REVIEW**

In municipalities not served by a county assessor, Boards of Review meet annually to inspect the assessment rolls for errors, omissions, and duplications. In addition, they hear complaints by taxpayers and may make warranted adjustments on assessed values based solely upon sworn oral testimony before the Board. Boards of Review for those counties under the county assessor system meet at specified dates in the various municipalities starting with the statutory date for all Boards of Review. Otherwise they function similarly to other Boards of Review.

#### **MUNICIPAL ATTORNEY**

Municipal attorneys research and pass upon questions of property tax law put to them by the assessors. They act as counsel for the municipalities during the Board of Review proceedings. In the performance of these tasks municipal attorneys may seek legal advice from the Office of General Counsel of the Department of Revenue.

#### **CLERK**

The clerks add the assessment rolls, examine and correct all double assessments, imperfect descriptions and other apparent errors, and make all corrections to the assessment roll ordered by the Board of Review. They annually report assessed values (which should reflect the value of annexations and detachments prior to the date of assessment) to other governmental agencies. They calculate the tax rates and extend taxes against each parcel of real estate and personal property in the tax roll. Clerks also execute warrants for collections and deliver the tax rolls to the treasurers.

#### **TREASURER**

The local treasurers collect taxes, as entered in the tax roll, in the month of January each year. The treasurer collects the first installment of postponed real estate taxes during January. The second installment is collected by the county treasurer. In February, settlement is made with the county treasurer including a list of delinquent taxes. In cities the amounts and number of installment payments are determined in the city charter.

#### **COUNTY GOVERNMENT**

#### **CLERKS**

The county clerks purchase and distribute assessment rolls, tax rolls, and other necessary forms needed by local units for assessment and tax collections. These forms are prescribed or approved by the Department of Revenue. County clerks also apportion county taxes, state reforestation tax (and state special charges) to each town, village, or city in the county based upon the full valuations determined by the Department of Revenue pursuant to Section 70.57, Wis. Stats.

#### **REAL PROPERTY LISTER**

All counties have established this function. The Lister keep maps and records of all real property ownerships and print the name of the owner and legal description of each parcel as of the assessment date of each year, in the assessment rolls, tax rolls and property records. Most major cities in Wisconsin do these items at their own expense. The information supplied by Lister to local assessors should be reviewed for correctness, but all changes must be made by the Lister. All valuation issues are the responsibility of the assessor.

#### **COUNTY TREASURER**

The county treasurers keep complete records of all taxes paid, postponed, or delinquent. They take collection of postponed and delinquent taxes over an extended period and eventually take tax deeds to parcels on which taxes remain delinquent. County treasurers also make settlement with local treasurers and eventually charge back to local units all taxes that are uncollectible

#### COUNTY ASSESSOR SYSTEM

Section 70.99, Wis. Stats., provides that a county assessor system may be established for any county by passage of a resolution or ordinance adopting such a system by an approving vote of 60% of the entire membership of the county board. After passage of an enabling resolution or ordinance by the county board, the county executive or administrator, or the chairperson of the county board, with the approval of the county board, appoints a county assessor from a list of candidates provided by the Department of Revenue, who have passed an examination and have been certified by the Department as qualified for performing the functions of the office. Once appointed, the county assessor is responsible for the assessment of all towns, villages, and cities in the county.

After being appointed, the county assessor may select deputies and assistant assessors. The Department of Revenue shall establish levels of proficiency for all appraisal personnel to be employed in offices of the county assessor.

Any person appointed as a county assessor or assistant assessor, shall have permanent tenure after successfully serving the probationary period in effect for that county, and may be removed or suspended only for the reasons named in Section 17.14(1), Wis. Stats., or for such cause as would sustain the suspension or removal of a state employee under state civil service rules. Employees of the assessor shall be incorporated into the civil service program of the county if one exists.

Any assessment made by the county assessor shall be performed as required of a local assessor. There are, however, several different procedures under the county assessor system.

In making the first assessment of any city, town, or village, the county assessor shall equalize (adjust to a common level) the assessment of property within each taxation district. Each subsequent year, the county assessor shall revalue as many taxation districts within the county as staffing permits to bring and maintain each district at full value. All districts must be revalued within four years.

There is one Board of Review for each county under the county assessor system. It shall have five to nine members, no more than two of whom may reside in the same city, town, or village, and are appointed by the county executive, if there is one, otherwise by the county board chairperson. In either case, appointments are subject to county board confirmation. Members serve staggered five-year terms.

To prevent the Board of Review from being overburdened, a county board may establish a county Board of Assessors to investigate objections and to eliminate those of a minor nature such as obvious errors, misunderstandings, etc. The Board of Assessors is comprised of the assessor or the deputy, and other members of the assessor's staff as the county assessor may designate.

Upon adoption of a county assessor system, each town, village, and city assessor duly appointed or elected continues in office for the current year's assessment, but as soon as the current year's assessment is completed all assessment records, books, maps, aerial photographs, appraisal cards, and any other data must be turned over to the county assessor. The local assessor is divested of all authority in respect to the jurisdiction of the county assessor.

#### **COUNTY BOARD**

The county boards receive a report on the full value of each town, village, and city in the county directly from the Department of Revenue. The county board uses the full value of each town, village, and city for the purpose of apportionment of county and state reforestation taxes.

#### **DISTRICT ATTORNEY**

In property tax administration, district attorneys are concerned with assisting local treasurers with the collection of delinquent personal property taxes. They also assist the Department of Revenue in the commencement and prosecution of actions and proceedings for penalties, forfeitures, removals, and punishment for violations of property tax law.

#### STATE GOVERNMENT

#### **DEPARTMENT OF REVENUE**

The Wisconsin Department of Revenue is responsible for the administration of all state tax laws, establishment of equalized values for local governments, the supervision of property tax implementation, and the administration of several local aid and property tax relief programs. The Department is organized into six major divisions - State and Local Finance; Income, Sales, and Excise Taxes; Research and Policy; Enterprise Services, Lottery, Processing and Customer Services. In addition to these divisions the Office of General Counsel reports to the Secretary of Revenue.

#### Secretary of Revenue

The Secretary of Revenue is appointed by the Governor, confirmed by the Senate, and serves at the Governor's pleasure. The Secretary is the head of the Department of Revenue, and through division personnel administers the full range of tax, inspection, and supervision laws contained in the Wisconsin Statutes. The Secretary of Revenue, upon appeal and adjudication, orders reassessments, supervised assessments and revaluation of individual assessments established by municipal Boards of Review.

#### Office of General Counsel

The Chief Counsel and staff attorneys provide legal advice and opinions to officials of the Department, and also represent the Department in the trial of cases before the Tax Appeals Commission.

#### **Bureau of Assessment Practices**

The Bureau of Assessment Practices within the Department of Revenue is charged with developing uniform assessment standards and practices. The Bureau maintains the *Wisconsin Property Assessment Manual* which serves to define those standards and provides guidance for Wisconsin property assessment professionals in the valuing of real and personal property. The Bureau proposes legislation to improve equity and uniformity in assessment.

The Bureau of Assessment Practices is also responsible for certifying local assessors and assessment personnel. It develops and administers examinations for the various levels of certifications, establishes continuing education and recertification requirements, and administers the program for recertifying assessment professionals who meet established criteria. As part of this process, the Bureau reviews and approves training programs for assessors, develops seminars and training materials, and contributes to training activities for municipal assessors through the statewide vocational system, annual assessor conferences, the League of Wisconsin Municipalities, the Wisconsin Association of Assessors, and other professional organizations. The Bureau is responsible for developing and enforcing disciplinary procedures for assessment professionals and for conducting investigations related to potential disciplinary actions

The Bureau of Assessment Practices also develops publications to assist property owners, assessors, members of the Board of Review, business owners, and others to understand the assessment process and Wisconsin's property tax system. The Bureau provides assistance to assessors seeking guidance in best practices and responds to questions posed by property owners related to the assessment and appeals process.

#### **Bureau of Property Tax**

The 2004 reorganization of the Division of State and Local Finance resulted in a new organizational structure for the former Bureaus of Equalization, Manufacturing and Telco Assessment, Local Government Services and Utilities and Special Taxes. The Bureau of Property Tax (BPT) is comprised of the following Sections: Equalization, Manufacturing and Utility Assessment and Local Government Services.

The Equalization Section provides direct supervision and assistance to local units of government by meeting annually with local assessors in each of the counties for the purpose of instruction in assessment laws and techniques. Other functions of this Bureau include the following: (1) processing of petitions submitted by property owners to seek reassessment of entire municipalities provided by Section 70.75, Wis. Stats; (2) supervising municipal revaluations under Section 70.055, Wis. Stats. and (3) administrating individual assessment appeals under Section 70.85, Wis. Stats. and (4) the real estate transfer return program.

The Manufacturing and Utility Assessment Section is responsible for the annual market value assessment of all taxable real and personal manufacturing and telephone company property in the state pursuant to Section 70.995, Wis. Stats. Municipal assessors with manufacturing property in their districts are notified prior to February 15th of each year which parcels will be assessed by the Department for the next assessment year. All objections to manufacturing assessments and exempt computer values are investigated by the State Board of Assessors. The State Board of Assessors is chaired by the Manufacturing and Utility Assessment Section Chief. Other members of the Board are the Manufacturing and Utility Assessment Section central and district managers. Under Section 70.995(14), Wis. Stats. each municipality with manufacturing property pays a fee for the services provided by the BPT.

The Manufacturing and Utility Assessment Section is responsible for auditing utility and special taxes. Until 1854 all railroad and public utility property was assessed and taxed locally as general property. Local assessment created serious problems because local assessors were unable to assess the property on a uniform basis. This was because much of the property extended beyond the boundaries of the municipality or even the county.

Since local governments were unable to cope with these problems, the state assumed the administration of railroad taxes in 1854, and since that time has also assumed the taxation of most other public utilities such as light, heat, and power companies. The assessment of the property of utility companies is the joint responsibility of both the Section and the various local assessors because the law provides that all property of utility companies which is not used for utility business purposes is to be assessed locally, while property used for utility purposes is to be assessed by the Department of Revenue. In addition, structures used in part for the operation of a public utility and in part for non-operating purposes, are assessed in part by the local assessor and in part by the Department of Revenue. The local assessor assesses the portion of the structure that represents the extent of its use for non-utility purposes. The Department of Revenue values the portion used for utility purposes. Since it is not always obvious which property is devoted to utility versus non-utility purposes, or what percentage of a structure is used for non-operating purposes, local assessors frequently need to make inquiry to the Bureau if they are in doubt as to the proper tax jurisdiction.

Railroad, telegraph, airline, pipeline, conservation, and regulation companies are by law assessed and taxed according to an ad valorem method while light, heat, power, carline companies, and rural electric associations are by law taxed on a gross revenue method. Ad valorem taxes are based on the value of the property and the tax rate applied is the average state full value property tax rate. This rate is determined by the Department of Revenue and is computed by dividing the total general property taxes levied by all units of government by the full value of all general property in the state. Under the gross revenue method, taxes are based on receipts, and the various tax rates are statutorily specified.

All state assessed utility tax revenues are designated as state funds, except revenue from airline and railroad companies, which is earmarked for use by the State Department of Transportation, and certain taxes paid by railroad companies and attributable to terminal properties, which are turned over to the municipalities in which the terminal is located

#### **Local Government Services Section**

Rapid growth in government services and the resultant growth in property taxes have resulted in the need for more effective central data gathering and processing. Control of public spending, sound land use, administration of local assistance programs, and stimulation of economic growth, are all policy areas affected by several interrelated units of government - federal, state, county, municipal, and special districts. The services provided in a given locality may receive support financially by various governmental units, in the form of state shared revenue payments, school aids, local license fees, etc. that an evaluation either locally or statewide of each local government unit's fiscal status is difficult without the compilation of accurate and timely information. The Local Government Services Section (LGS or Section) was created to assist in the collection, verification, and certification of fiscal information.

Certification of fiscal information is an important function of the LGS Section and directly affects every owner of general taxable property in the state. The Section certifies annually to the Department of Public Instruction the full valuation of general property of school districts for the apportioning of general taxes for school purposes. The certification of the full value of school districts must be completed on or before October 1. The State Superintendent of Public Instruction then certifies the appropriate full values to each school district clerk. The apportionment of the general property tax portion of the school budget is based upon the full value of each municipality, or part of a municipality, which is located within the school district. The school district clerks then apportion the levies to the municipalities involved.

Annually, the LGS Section produces a certification of the general property full valuations for Wisconsin Technical College Districts that is used in apportioning the general property tax portion of their budgets to the underlying municipalities. This Section also certifies the full value of town sanitary districts, metropolitan sewerage districts, and lake protection and rehabilitation districts.

The Section determines the amounts of general property tax relief, including school levy tax credits and the lottery and gaming credit pursuant to Section 79.10 Wis. Stats. The maximum property value eligible for the lottery and gaming credit payment is certified and forwarded to clerks and in March of each year the actual payments due to each municipality is forwarded to the Department of Administration (DOA). The DOA in turns prepares and forwards the payments to municipalities.

The Section also determines and certifies the individual municipal and county amounts of shared revenues. These shared revenues were historically distributed according to population and tax effort and are derived from state tax collections. Payments are distributed twice a year, 15% in July and 85% in November.

State aids to municipalities and counties for exempt computers due to the exemption of specified computer equipment from the general property tax are determined and certified by LGS.

The State Average Full Value Rate is determined and certified by the Section for purposes of ad valorem taxation of certain utility and railroad properties. LGS provides to the DNR annually each August an adjustment factor based on the change in equalized values and the level of assessment. This certification facilitates DNR's administration of the Payment in Lieu of Taxes (PILOT) on Stewardship lands. The Section also makes numerous other certifications that permit borrowing by towns, villages, cities, school districts and other special purpose districts.

#### **DEPARTMENT OF ADMINISTRATION**

The Department of Administration calculates the state reforestation tax and apportions the same to each county clerk. It receives the warrant rolls of amounts of tax credits and shared revenues and other aids payable to each town, village, city, or county treasurer from the Department of Revenue. The State Treasurer makes the actual disbursement.

#### ATTORNEY GENERAL

The Attorney General's office receives requests for legal opinions and consultations from the Office of General Counsel of the Department of Revenue, and represents the Department in certain actions.

#### **COURTS**

In addition to the various governmental agencies listed above, certain matters regarding property tax administration are also brought to the attention of the circuit courts of Wisconsin and the State Supreme Court.

#### **WISCONSIN'S EQUALIZED VALUES**

Property tax is a topic that we can all relate to, but few of us can explain in any detail. What we do know is that it creates questions at many levels. Every year, each parcel of taxable real estate or item of personal property generates a tax bill. We always wonder what will happen to our tax bill when our municipality announces that it plans on a revaluation of all properties for the coming year. As the municipality works out its budget, the newspapers report on the changes to the tax rate. We know that the December tax bill can have a large impact on our own budgets; however, we often don't understand how we can effectively correct, change, or impact those tax bills.

It is the local assessor's responsibility to discover, list, and value each taxable real estate parcel and each taxable personal property account. That value is what the local clerk uses to determine the share of the property tax that is borne by the property. We count on the assessor's estimate to reflect our property's market value (we want accuracy). We also count on everyone else's assessment being equally accurate (we want uniformity). What we really hope for is that the property tax system is administered fairly. We are willing to pay our **fair share**. That would mean that our share of the local taxes to be collected is the same as our percentage of the total taxable property. That is the purpose of the locally assessed values.

We typically assume the market value of our property changes with each year's inflation (or deflation). Even though there is a new assessment roll every year, most assessors don't review and revalue the assessments yearly. That means in a year without a revaluation, the assessed value does not reflect the property's market value.

If each municipality has a separate assessor, and they do revaluations in different years, how can we compare the values between municipalities? Why do we care? Remember, the school districts, the county, the vocational schools and special districts like lake rehabilitation districts also collect part of their budgets from the local property tax. These overlying taxing jurisdictions need to collect the levy they need from each of the municipalities they lie within. The municipality's share of those budgets will be passed on to each property owner. Fairness demands that the Department of Revenue (DOR) compare "apples to apples," by making sure that we use one consistent standard in estimating the taxable value of each municipality. Then those overlying tax levies can be fairly apportioned to each municipality. That is a primary reason for the Equalized Value.

The need for these estimates began even before Wisconsin became a State in 1848. A historical summary of the property tax states: "Many of the residents of the territory lived on farms, and others lived in buildings where they also produced goods or services for sale. That is, much of the property created income, and the value of the property reflected that income, which could be used to pay taxes. Because of the close relation between the value of property and the income created by it, the Territory of Wisconsin followed the centuries-old practice and imposed a property tax. ...It was also clear then that property tax assessments were likely to be inaccurate. ...One cause of that problem was that assessors were elected at that time and, thus, perhaps tempted to please certain constituents. ...Because of these assessment inaccuracies, the county

boards were directed to compare the assessments of the property in the county's towns and then adjust them to approximate equality, a process called 'equalization' "1

Over the years the responsibility evolved from the County Board level to a board comprised of high level government officials (in 1854 it included the governor, lieutenant governor, the state's secretary of state, treasurer, attorney general, superintendent of public instruction and the bank comptroller). Although more objective, they were no better trained for the job, nor were they as familiar with all the property they were determining value for. In 1901, the task of administering the property tax, including estimating Equalized Value, was given to the Tax Commission (now DOR).

This section describes one of the main functions of DOR in its property tax administration, the development of the Equalized Value. Additional DOR publications are available on DOR's website. DOR also provides property tax frequently asked questions at <a href="http://www.revenue.wi.gov/faqs/index-pt.html">http://www.revenue.wi.gov/faqs/index-pt.html</a>. In this section, the definition, the methods of development, and the uses of the Equalized Value will be addressed.

#### **DEFINITION OF EQUALIZED VALUE**

The Equalized Value is the estimated value of all taxable real and personal property in each taxation district, by class of property, as of January 1, and certified by DOR on August 15 of each year.

General property is divided into two broad categories, real property and personal property. Real property is land, any improvements that have been attached to the land, and all fixtures, rights, and privileges pertaining thereto. Personal property includes all goods, wares, merchandise, chattels, and effects, of any nature or description having any real or marketable value, and not included in real property.

General real property in the State must, by law, be divided into the following eight classes, according to use:

- 1. Residential
- 2. Commercial
- 3. Manufacturing
- 4. Agricultural

- 5. Undeveloped Land
- 5m. Agricultural Forest
- 6. Productive Forest Land
- 7. Other (Farm Sites & Farm Buildings

The statutes also require that general personal property be placed in one of the following categories:

Steam & Other Vessels Machinery Tools & Patterns Furniture, Fixtures & Equipment
All Other General Personal Property

The Equalized Value is an estimate of the market value of all residential, commercial, manufacturing, productive forest, other (farm sites and farm buildings), and personal property. The Equalized Value also estimates the use-value of agricultural land; 50% of the market value of undeveloped land; and 50% of the market value of agricultural forest land. It is computed independently from the estimate of the local assessor. While both the local assessor and DOR make estimates, the local assessor estimates the value of *each parcel*; DOR estimates the value of the *entire* town, village, or city.

We refer to the 'taxable' property because originally *all* property was subject to the property tax. Over time changes occurred where specific items, like churches, merchants inventories, or manufacturer's processing machinery and equipment, have been exempted from property tax altogether. In other instances, it is exempted from the property tax because it pays other taxes, like automobiles (license fees) or railroads (gross receipts taxes). Also, certain classes of property, while remaining taxable, are not valued at market value, but at some percentage thereof.

<sup>1</sup> Stark, Jack, "Property Tax and Tax Relief in Wisconsin", *State of Wisconsin Blue Book 1991-1992*, Wisconsin Legislative Reference Bureau, (Madison:1991), 103 1-16

The value is needed for each taxation district, which includes every town, village and city plus those portions that are located in an adjacent county. As of January 1, 2008, there were 1851 municipalities and 1908 taxation districts.

The detail in the local assessment roll, showing the assessed value of land, improvements and their total, for 8 classes of real property and 4 classes of personal property, is also the breakdown required of the Equalized Values. Each local assessor values all classes of property except property classified as 'manufacturing'. Since 1974, the DOR has assessed manufacturing property at its market value, by revaluing annually. The market value assessments developed by the DOR as the primary assessor for manufacturing property become part of the Equalized Value.

All value estimates need to be made as of a specific time. In Wisconsin, that is as of the close of January 1 of each year. In effect, this would mean that if a building burned to the ground on January 1, it would not be included in the assessed value, or generate a tax. If the fire started after midnight, and burned on January 2, it technically existed on January 1 and would be included in the Assessed Value and the Equalized value, and would receive a tax bill later that year in December.

State laws recognize the difficulty in maintaining assessments at the value standard (market, use value, or 50% of market). In most cases individual property assessments are at different levels than the value standard. However, the Equalized Value is always at the value standard. The relationship between a municipality's Equalized Value and its total assessment is referred to as the aggregate level of assessment.

Just as the statutes provide for the time the assessor should finish the assessment roll (it should be done by the first Monday in April), DOR must also finish its estimate of the Equalized Value timely. It is made available to each county, each municipality, and the public on August 15 of each year.

Our constitution required that the property tax should be uniform. That has been interpreted by the Supreme Court to mean the 'taxable class' should bear its tax burden based on its value as a percentage of the total value. Wisconsin residents voted to change the 'uniformity' clause in the constitution in 1974 to allow for non-uniform taxation of agricultural land and undeveloped land. Our laws changed in the 1995-97 Budget Act 27 to implement the constitutional change impacting agricultural land. By the January 1, 2000 assessments, the valuation of agricultural land was fully implemented based on its potential to generate agricultural income, rather than its most likely sale price.

The statutes were modified again in the 2003-04 Budget Act 33, which changed the name of the 'swamp and waste' class of property to 'undeveloped', and added the 'agricultural forest' class of property. Effective for January 1, 2004 assessments, these two classes of property are to be valued at 50% of their market value, and Equalized at the same percentage.

What is discussed in this paper is the process of estimating a municipality's total value in a standardized fashion; calculating the Equalized Value. Its purpose is to *guarantee the fairness in distribution of the tax burden*. If a city has 30% of the total value in the county, the city taxpayers should pay 30% of the taxes to be collected for the county costs. No more; no less.

#### **DEVELOPMENT OF EQUALIZED VALUES**

The annual Equalized Value of each municipality represents DOR's estimate of the total value of all taxable property. Changes in the Equalized Value from year to year are caused by many things; increases or decreases in market prices, annexation gains or losses, new construction, demolition of buildings, relocation of businesses, taxable status of property, and statutory changes in the basis for valuation in various classes of property.

In addition to establishing the total Equalized Value for each town, village, and city, DOR must list the value by various eight classes of real property and four classes of personal property. Whereas, the values of individual real estate parcels or personal property accounts within the classes are determined by local assessors, not by DOR.

The exception to this is the assessment of the manufacturing class of property, where DOR is the assessor. DOR estimates a market value assessment each year for each manufacturing property, and adds these values to the other class totals at market value for the final Equalized Value. However, since the manufacturing values are at full market value on an annual basis, the values must be equated to the local level of assessment. This process is guarantees the taxes will be uniform with the other classes of property in the municipality.

The annual establishment of the Equalized Value of every municipality in the state requires the development of over 64,000 statutorily required figures in 1,908 taxation districts. DOR uses six basic strategies to determine equalized values: (1) sales analysis, (2) use value analysis, (3) property appraisal, (4) local reports, (5) Manufacturing Class, and (6) Section 70.57, Wis. Stats., corrections.

- (1) Sales Analysis: Sales are analyzed through two principal methods: (a) assessment-to-sales ratio studies and (b) unit value projections. The sales that form the basis of the analysis represent the calendar sales for the year prior to the January 1 being estimated (the calendar year sales in 2007 are the basis of analysis for the January 1, 2008 values). The Real Estate Transfer Returns (RETR's), filed with the county register of deeds, form the database of all sales in the state. A significant percent represent non-market sales (family sales, sheriff sales, trust activity or transfers of convenience). The obvious non-market transactions are eliminated initially; other problem sales are brought to DOR's attention by the local assessors throughout the year, as they review them to determine if the transaction can be used to estimate an assessment to sales ratio. The remaining market value sales are then analyzed statistically.
  - a. Assessment/sales studies compare actual selling prices of residential and commercial market sales with the local assessment of the property sold. If the sales evidence represents a reasonable cross section of the type of properties existing in the community as a whole, and there are a sufficient number of sales, the relationship between the sales and assessments is assumed to reflect the overall accuracy of the total assessed value of that class. This relationship is considered to be its "assessment level". The total local assessment of that class is then ratioed to full value, resulting in the statistically derived Equalized Value of that class. Annually these assessment/sales studies amount to the review of approximately 240,000 real estate sales.

For example, assuming there are five market sales of residential property in a township, the sales analysis would be made as follows:

Township of Badger Sales Analysis

	_		Ratio of Assessment
Sale	Assessed Value	Selling Price	To Sales Price
No. 1	\$91,800	\$93,000	98.71%
No. 2	\$61,200	\$64,000	95.63%
No. 3	\$29,800	\$35,800	83.24%
No. 4	\$117,400	\$121,000	97.02%
No. 5	\$84,800	\$99,600	85.14%
TOTAL	\$385,000	\$413,400	93.13%

NOTE: For ease of illustration, only 5 sales are shown.

In this example, the average ratio of the total assessed value to total actual sales price is 93.13% - even though the ratio of individual properties are above or below this average. The total assessed value of the class is divided by 93.13% to project the market value of class. The statistical sales value established by this analysis is compared to the Equalized Value of the class established by DOR for the previous year. This comparison indicates the trend in value for the class in a particular tax district and this trend serves as a guide in establishing the current year's Equalized Value. It is noted that with sufficient sales evidence of differing types of property within a municipality, ratio projections can be refined to more accurately reflect specific conditions within the community. This component of the Equalized Value, done annually and reflecting the market place change in the municipality's values, is reported by DOR as the 'economic change'. Since the local assessor usually doesn't recalculate market value each year, this economic change is the primary reason the assessment level changes in years between revaluations.

- b. Unit value sales analysis is used by DOR to value property classified by municipal assessors as agricultural forest land, undeveloped, productive forest land or other (farm sets and the land supporting them). Sales (38 acres or larger) are verified and broken down into their component parts to identify average selling prices per acre and the contributory value of any improvements (houses, barns, and other improvements to the land). The average selling prices per acre of land are then used to estimate the market value of all lands so classified by municipal assessors. Annually, approximately 4,700 transactions are analyzed in this manner statewide.
- (2) Use Value Analysis: DOR, in conjunction with the University of Wisconsin's Department of Agriculture and the UW Extension, produces values for agricultural land, based on its productive capability. A Farmland Advisory Council approves the final use value guidelines. The procedures utilize two steps to estimate values on a per acre basis for each municipality containing agricultural land. In the first step, values are estimated from the income that could be generated by crop production of the land, divided by the capitalization rate. In the second step, the values produced by the income approach are adjusted based on land rental information compiled by the University of Wisconsin-Extension agents. These values are calculated for 3 grades of tillable soils and for pasture. The design of the data and calculations (using 5 year averages and accounting for detail from each municipality, like the local tax rates), remove short term fluctuations, create individual municipal values, and respond to the data limitations encountered with limited corn production in the northern part of the state. Annual changes to use-values are limited to the annual statewide change in Equalized Values, less the value of agricultural land and new construction.
- (3) **Property Appraisals:** Sample appraisals are used by DOR on a cyclical basis as a further test of the quality of sales-based value projections. Where there is a lack of sales activity, appraisals are substituted in an analysis similar to the assessment/sales method. This involves the selection of a randomly chosen sample of properties (in the same class) to be appraised in detail. What few sales that do occur are field verified and incorporated into the analysis. The value indicated by the appraisals is compared to the locally assessed values to develop a ratio of assessments to appraised values. The information gained from this analysis is used as a guide in valuing the entire class.
- (4) **Local Reports:** There are two significant annual reports which DOR uses to set the current Equalized Value: (a) the Municipal Assessment Report, due by the second Monday in June and (b) the Clerk's Statement of Assessments, also due by the second Monday in June.
  - a. Local assessors are required to report all changes in locally assessed property values to DOR due to such changes as annexations or detachments, new construction, classification changes impacting the basis of valuation, revaluations or changes in assessment level, and property formerly exempt but now assessed. The majority of these changes in value on the local roll would only be available from the local assessor and are an integral component of the changes DOR makes to the Equalized Value. While DOR uses the assessor's report on new construction, we would not adjust for the reported changes due to revaluation. That is because DOR values are

adjusted to market changes annually, while the revaluation changes reflect the assessor's catching up for those years when most assessments were copied from year to year.

The accurate reporting of New Construction and Demolitions occurring within a community has taken on greater importance with the imposition of levy limits in 2005. The amount municipalities and counties can increase its levy is directly tied to the values reported on the Municipal Assessment Report.

The Equalized Value of personal property is based upon assessment information reported by local assessors. Upon review of the Municipal Assessment Report by DOR, assessment figures are adjusted to reflect true cash value. Local assessors rely primarily on the Statement of Personal Property filed annually by business owners to assess personal property.

- b. After the BOR has met and finalized the local assessment for a particular year, the local clerk, or designated county official, submits a Clerk's Statement of Assessments to DOR. This report summarizes the final values on the local assessment roll for Real and Personal property, and breaks down the values by each school district and by special districts (such as lake rehabilitation districts). This report is compared to the assessor's report for any additional changes made by the BOR. Again, appropriate changes indicated (up or down) are made to the Equalized Value by DOR. Since this report shows no detail of the changes to the real property, it is more effective for corrections to the personal property values. This report is also used in the calculation of the school district values since it has the values in each school district and special district summarized. Until the municipality provides a final Statement of Assessments, DOR cannot calculate the aggregate local level of assessments, nor can they equate the manufacturing assessment roll to that local level of assessments.
- (5) **Manufacturing Class:** The Manufacturing Class of property is assessed by DOR annually at 100% of market value. These values are incorporated into the Equalized Values. After the municipality has completed the local assessment roll, the manufacturing full value assessments are adjusted to the local level for extension of local taxes.
- (6) **Section 70.57, Wis. Stats., Correction s:** A significant effort is expended in reviewing prior year Equalized Value determinations, primarily because of the timing of the Municipal Assessment Reports. DOR is required by statute to certify the Equalized Values on August 15 of each year. Every taxing jurisdiction awaits the values because of the impact portions of the value have on their aids or their levy limits. However, assessors with multiple districts plan their work to extend throughout the year, and the assessors cannot reasonably complete their job in the same time frame as DOR. DOR's experience is that 40 to 50% of the assessor reports are estimates. After reviewing all amended reports, recent experience is that ½ of the municipalities need a correction in the current year for over or under estimates in the prior 2 years. It is critical that these late reports be reviewed to guarantee to all other municipalities that they were not harmed due to underreporting by one late municipality.

Finalizing Equalized Values: Using one or more of the techniques described for the development of value, DOR determines the market value of residential, commercial, manufacturing, productive forest, other, and personal property. Agricultural use-values are applied to each subclass of agricultural land; the market values of undeveloped and agricultural forest land are reduced by 50%, by statute for each municipality in the state. The taxation district Equalized Value totals are summed to arrive at the County and State Equalized Value totals. This value and the value of each county is certified to the Department of Administration on August 15 of each year. In addition, values for each Tax Incremental Financing (TIF) District are calculated based on the TID Assessment Report. The total assessed value of a TID is then adjusted by the municipality's overall level of assessment. This process ensures TID values that are responsive to changes

within the TID, as determined by the municipal assessor. The TIF incremental value is excluded in the apportionment values provided to the county.

**Appealing Municipal or County Equaliz** ed Values: On or about August 15th, DOR notifies each municipality and county of its Equalized Value. The municipality and county may ask for a meeting with the Supervisor of Equalization to review those values. These meetings provide an opportunity for each municipality or county to obtain further information concerning how the Equalized Value was developed. Formal appeal of the Equalized Values is provided by Section 70.64, Wis. Stats. Under these procedures, any municipality or county can appeal the values by October 15<sup>th</sup> to the Wisconsin Tax Appeals Commission; a state agency separate from DOR.

#### **USE OF EQUALIZED VALUES**

Wisconsin statutes contain over one hundred references to Equalized Values. Listed below are some of the major statutory uses of Equalized Values.

**Apportionment of Certain Property Tax Levies:** A single county or school district can contain a dozen or more municipalities (townships, villages, and cities). Property tax levies of such jurisdictions are apportioned to each municipality on the basis of Equalized Value. For example, if a municipality contains 50% of the Equalized Value within a county, its residents should pay 50% of the county property taxes levied.

The following example shows why state-determined Equalized Values are an essential element of a fair property tax system.

Imagine what could happen in a hypothetical county with only two townships that have identical tax bases, but different assessment levels. Assume that the county has a total tax levy of \$100,000 and that the Equalized Value of all property in the county is \$100 million -- \$50 million in each township.

	Local Assessed Value	% to County Total of Assessed Value	Full Value or Equalized Value	% to County Total of Equalized Value
Township A	\$20,000,000	28.6%	\$50,000,000	50.0%
Township B	\$50,000,000	71.4%	\$50,000,000	50.0%
TOTAL COUNTY	\$70,000,000	100.0%	\$100,000,000	100.0%

A serious equity problem would result if the county levy were apportioned using the locally assessed values:

Township A	28.6% of \$100,000	= \$28,600
Township B	71.4% of \$100,000	= \$71,400
TOTAL COUNTY LEVY		= \$100,000

But the picture changes substantially if the county levy were apportioned using the Equalized Values. A fair tax system would apportion one-half of the county levy to each as follows:

Township A	50% of \$100,000	= \$50,000
Township B	50% of \$100,000	= \$50,000
TOTAL COUNTY LEVY		= \$100,000

If locally determined assessed values were used to allocate county taxes, municipal assessors would have an incentive to deliberately under-value property in order to decrease the burden on their taxpayers. Thus, in order to allocate both taxes and state aids fairly, Equalized Values are needed to measure taxable values in all municipalities using the same yardstick to properly apportion taxes.

**Establishing School Dist rict Equalized Values:** The typical Wisconsin school district boundaries often overlap all or parts of several different taxation districts. The school district Equalized Value is established by ratioing the assessed value of each school district within each taxation district (obtained from the municipal Clerk's Statement of Assessments) to full value, based on the average level of assessment for that taxation district. Those values from all taxation districts in the school district are added together to produce the school district's Equalized Value. Any tax incremental district's incremental value is not included in the total district value. This total school district value is then the basis to apportion a school district's levy to each municipality in the school district.

The school district Equalized Values should not be confused with equalizing school taxes. The concept of 'equalizing school taxes' or 'tax based equalization' is a facet of the Wisconsin property tax system. In 1924, the Department of Public Instruction published a report, quoted in the 1991-1992 Blue Book which presented: "indisputable evidence that the present method of distributing our state school fund does not furnish adequate financial support for all the common school districts of the state without excessive taxation in the poorer districts." There were some municipalities where the property owners could not afford to contribute enough to the schools to guarantee that their students received an equal education compared to well-to-do municipalities. They needed help from the State.

What evolved is a school aid formula, which attempts to 'equalize' educational opportunities. It guarantees adequate funds for fairness in the quality of education for every child, while addressing the problem of excessive property tax burdens. It does this by redistributing more of the income taxes collected by the state as aid to the districts with weak property tax bases. This form of 'equalization' is not the focus of this paper.

The concept of 'equalizing school taxes' is also a cornerstone to the state's shared revenue formulas. Counties and municipalities received \$672,400,013 in 2007 to offset the costs of the property tax. The program allocates more aid to governments who have a lower per capita wealth (property value divided by population) and who have higher revenues to collect. Here, the goal, as with equalizing school taxes, is to give a greater share of the state revenues to the needier municipalities

Allocation of State Aids to Local Governments: The distribution of funds to local governments under several state programs is determined in part by formulas that measure differences in per capita or per student Equalized Values. Examples include general school aids and shared revenue payments to municipalities and counties. Generally, school districts or local governments that have relatively low Equalized Values per capita qualify for larger state aid payments.

**Calculation of Allowable Debt:** The Wisconsin Constitution limits municipal and county debt to no more than 5% of Equalized Value. Certain school districts have debt limits of 10% of Equalized Value.

**Determination of Manufacturing Equated Property Values:** DOR determines the fair market value of all manufacturing property in the state, at a 100% level of assessment. Municipalities assess property for tax purposes at a different overall percent of market value. The manufacturing fair market values must be adjusted ("equated") to the general level of assessments in the municipality to preserve uniformity of taxation. For example, if a municipality is assessing all non-manufacturing property at 93.13% of market value, the value of any manufacturing property in the municipality would be adjusted to that same level (e.g., full market value of a manufacturing property is \$150,000 X 93.13% = equated assessment of \$139,700).

<sup>2</sup> Wisconsin Department of Public Instruction, Education in Wisconsin, 1922-1924 Biennial Budget, (Madison:1924), 28

Calculation of Average Statewide Property Tax Rates: Utility tax computations and other state programs require the use of an average statewide full value property tax rate. Equalized values allow this rate to be determined in spite of differences in local assessment ratios.

Measuring Compliance with Assessment Standards: State law requires that the assessed value of each of the major classes of property within a taxation district must be within 10% of the full value of that same class at least once during any given five year period. DOR annually calculates the level of assessment by class and provides that information to each municipality. After four consecutive years of at least one major class (over 5% of the municipal value) with a level over 110% or under 90%, a warning letter is sent to the municipality. After the fifth year, the assessment staff is required to attend training during the sixth year of noncompliance. If non-compliance continues for the seventh year, DOR will order a revaluation for the eighth year (contracted and monitored by DOR), and costs are billed to the municipality.

Calculating Estimated Fair Market Values on Tax Bills: As shown on the attached property tax bill, the assessment ratio is used to compute an estimated fair market value for each property. This is intended to give property owners a way to determine if the assessment placed on their property is reasonable.

#### CONCLUSION

The fact that both assessed and fair market values are shown on property tax bills underscores the fact that Wisconsin has a dual system of property valuation. Individual parcels of property are valued (assessed) by local assessors (except for manufacturing property, which is assessed by the state) while the estimated value of all taxable property in each municipality (Equalized Value) is determined by DOR. The local assessor is concerned with equity between property owners in the municipality, while DOR is concerned with equity between municipalities and counties. This Equalizing procedure assures that school taxes, county taxes, and major state aids are apportioned fairly to the state's 1851 municipalities.

#### STATE OF WISCONSIN

#### Real Estate PROPERTY TAX BILL FOR 2008

VILLAGE OF BADGER AMERICA CO.

IMPORTANT: Correspondence should refer to tax number See reverse side for Important Information

Be sure this description covers your property. This description is for property tax bill only and may not be a full legal description.

LEGAL DESCRIPTION

PART OF THE FIRST ADDITION TO THE SECOND ADDITION CONSISTING OF 1 LOT

BILL AND SUE HOMEOWNER RR 9 BADGER, WI 58425

Drainage District Notification: \$

PARCEL # 12-116-0029-0000

Г						_		16-0029-0000
Assessed Value Land 56,100	Ass'd. Value Improvement 234,300	ts Total Asses:			. <b>Assmt. Ratio</b> 7 <b>9.</b> 00%		sessed Value Rate NOT reflect Credits)	.020250551
Est. Fair Mkt. Land	Est. Fair Mkt. Improvemen	its Total Est. I	Fair Mkt.		A Star in This Box Means Unpaid Prior Year Taxes	Schoo	I taxes reduced by	
71,000	296,600	367,			Unpaid Prior Year Taxes		l levy tax credit	\$462.37
Taxing Jurisdiction	Est.	2007 State Aids ated Tax Dist.	20 Est. Sta Allocated	ite Aids	200 Net		2008 Net Tax	% Tax Change
STATE OF WI					60.	10	62.38	3.8%
AMERICA CO	4	1,005	40	,918	1,145.	22	1,122.70	-2.0%
VILLAGE OF BADGER	12	6,820	126	,972	292.	52	298.64	2.1%
SCH. DIST. #3150	69	4,444	684	,032	3,511.	20	3,914.58	11.5%
TECH. COLLEGE #56	5	0,799	51	,916	479.	04	482.46	0.7%
Total	91	3,068	903	,838	5,488.	80	5,880.76	7.2%
	First Do	llar Credit			0		31.95	100%
	Lot	tery Credit			98.	93	107.56	8.7%
		operty Tax			5,389.	15	5,741.25	6.5%
JANE DOE TREAS. VILLAGE OF RR 9, P.O. BOX 689 BADGER, WI 58425		Ś	\$ 6,100	0.27			GARBAGE	359.02
		r First Installment F	Pavment Due	On or Bef	ore January 31			
			<b>3</b> ,175					
And Casand Installment Daymont Daysh	Ja Tay				Defens July 24			
And Second Installment Payment Payab JOHN SMITH, CO TR		nd Second Installm	-		Delore July 31			
AMERICA CO COURTH BADGER, WI 58425		Ş	<b>3</b> 2,924	4.40				
Check For Billing Address Change					TOT	AL DUE FOR FULL	. PAYMENT	
Check For Billing Address Change.						PAY B	Y JANUARY 31, 2009	
BILL AND SU RR 9	JE HOMEOWNER						<b>\$</b> 6,	100.27
BADGER, WI	58425						g: If not paid by due dates, inst ent subject to interest and if appli (See rever	

1-29 9/2008

#### CHAPTER 2

# **ASSESSOR CERTIFICATION**

The State of Wisconsin requires all assessors and technical level assessment personnel to be certified. State certification of assessors and assessment personnel ensures that individuals working in the assessment field possess the minimum knowledge necessary to perform the assessment function. Establishing minimum standards is required by statute in order to ensure quality property assessments, and therefore greater equity in property taxation.

#### HISTORY OF CERTIFICATION

Assessor certification is not a new or unique development to Wisconsin. All of the states neighboring Wisconsin have assessor certification programs. Wisconsin's involvement in certifying assessors began in 1969 when the first county assessor system was established in Wisconsin. At that time the Department of Revenue certified a list of qualified candidates for the office of county assessor. In 1973, the Legislature enacted section 70.99, a statute that provided for mandatory certification of county assessors and their appraisal staff. The Legislature also enacted sections 70.055 and 70.75, statutes that provided for mandatory certification of expert help.

In 1974, the Advisory Committee on Assessor Certification was formed. The goal of this committee, which consisted of representatives from the Department of Revenue and from the assessing and appraisal fields, was to define the criteria for local assessor certification. Following closely the proposals of this committee, the Legislature enacted s. 70.05(1), Stats., requiring all assessors and assessment personnel assuming office on or after January 1, 1977, to be certified. This requirement was extended in s. 73.09(2), Stats., to all Department of Revenue assessment personnel commencing on January 1, 1981.

#### **CERTIFICATION LEVELS**

There are five levels of certification in the Wisconsin Assessor Certification program; three are assessor levels and two are for assessment personnel other than the assessor. The levels of certification, in order of increasing responsibilities, are: Assessment Technician, Property Appraiser, Assessor 1, Assessor 2, and Assessor 3. The duties that an individual is authorized to perform are progressively more complex as the level of certification becomes higher. An individual certified at the higher level is allowed to perform the duties of any subordinate level of certification, except for the Assessor 3 level. An Assessor 3 can only perform duties associated with the Assessor 3 certification.

Each town, village, city, and county within Wisconsin is rated for a specific minimum level of certification for the statutory assessor depending on the relative complexity of the property assessment function. If an individual is elected or appointed to the office of assessor and is not certified at the appropriate level for the municipality, the office is declared vacant and the appointing authority must appoint an appropriately certified individual to fill the office of assessor. A non-certified individual cannot be appointed to fill an unexpired term of an appointed or elected assessor.

Certain property assessment personnel other than the statutory assessor must also be certified. The level of certification required depends on the duties performed. Each level of certification has a description of the duties authorized at that particular level. If an individual performs any or all of the duties described at a particular level of certification, the individual must be certified at that level to legally perform those duties. Clerical personnel do not fall under the definition of assessment personnel and therefore do not have to be certified.

2-1 Revised 12/10

# **DUTIES BY CERTIFICATION LEVEL**

The levels of certification established by Administrative Rule Tax 12.06, along with the prescribed duties for each level of certification, are as follows:

#### **Assessment Technician**

- 1. Assessment Technician shall be authorized to perform, in accordance with the Wisconsin Property Assessment Manual, and under the direct supervision of a property appraiser or an assessor, the following duties:
  - a. Measuring and listing of land and improvements;
  - b. Calculating building cost data from information contained on property record cards;
  - c. Posting maps, plats, and charts for a property appraiser or assessor;
  - d. Collecting data pertaining to construction costs, municipal boundaries and other information for an appraiser or assessor.
  - e. Accompanying and assisting an appraiser or assessor in making physical inventories of all types of real and personal property;
  - f. Verifying property descriptions on real estate transfer returns by checking records of the county
  - g. Classifying of real property according to use.
- 2. Assessment Technician shall not be authorized to serve as a Property Appraiser, or an Assessor 1, Assessor 2, or Assessor 3.

# **Property Appraiser**

- 1. Property Appraiser shall be authorized to perform, in accordance with the Wisconsin Property Assessment Manual, and under the direct supervision of an assessor, the duties of an Assessment Technician and the following duties:
  - a. Inspecting residential, commercial, agricultural, and residual classes of real property for assessment purposes;
  - b. Assembling pertinent information relative to tangible personal property subject to taxation;
  - c. Appraising real and personal property for assessment purposes;
  - d. Supervising subordinate assessment staff;
  - e. Appearing before municipal Board of Review as a representative of the assessor to give testimony relative to real and personal property assessments.
- 2. Property Appraiser shall not be authorized to serve as Assessor 1, Assessor 2, or Assessor 3.

#### Assessor 1

- 1. Assessor 1 shall be authorized to perform, in accordance with the Wisconsin Property Assessment Manual, any of the duties of a Property Assessment Technician, Property Appraiser, and the following duties:
  - a. Serving as statutory assessor in an assessment district with a degree of complexity requiring the level of Assessor 1 as determined by the Department of Revenue which shall include responsibility for all assessed values of real and personal property in the assessment district for which the individual is a statutory assessor;
  - b. Contacting taxpayers of the assessment district to explain the property assessment laws and procedures under which the property assessments are determined;
  - c. Supervising subordinate assessment staff.

2. Assessor 1 shall not be authorized to sign the assessment roll as statutory assessor in an assessment district with a degree of complexity requiring the level of Assessor 2 or Assessor 3 as determined by the Department of Revenue.

#### Assessor 2

- 1. Assessor 2 shall be authorized to perform, in accordance with the Wisconsin Property Assessment Manual, any of the duties of a Property Appraiser, an Assessment Technician, an Assessor 1, and the following duties:
  - a. Serving as statutory assessor in an assessment district with a degree of complexity requiring level of Assessor 2 as determined by the Department of Revenue which shall include responsibilities for all assessed values of real and personal property in the assessment district for which the individual is statutory assessor;
  - b. Supervising subordinate assessment staff.
- 2. Assessor 2 shall not be authorized to sign the assessment roll as statutory assessor in an assessment district with a degree of complexity requiring the level of Assessor 3 as determined by the Department of Revenue.

#### **Assessor 3**

- 1. Assessor 3 shall be authorized, in accordance with the Wisconsin Property Assessment Manual to perform the following duties:
  - a. Serving as statutory assessor in an assessment district with a degree of complexity as determined by the Department of Revenue at the level of Assessor 3 which shall include responsibility for all assessed values of real and personal property in the assessment district for which the individual is statutory assessor;
  - b. Policy determination, budgetary formulation, and responding to appropriate levels of government involved in the property assessment process;
  - c. Supervising subordinate assessment staff.
- 2. Assessor 3 shall not be authorized to sign the assessment roll as statutory assessor in any assessment district with a degree of complexity requiring the level of Assessor 1 or Assessor 2 as determined by the Department of Revenue, nor serve on the staff of any assessment district as Assessment Technician, Property Appraiser, Assessor 1, or Assessor 2.

#### LEVELS OF CERTIFICATION BY ASSESSMENT DISTRICT

The Department of Revenue by administrative rule has established the levels of certification required for statutory assessors by assessment district based on the complexity of the assessment function.

#### Assessor 3

Municipalities requiring an Assessor 3 level of certification are the following:

City of Madison - Dane County City of Milwaukee - Milwaukee and Washington Counties

#### **Assessor 2**

Municipalities requiring an Assessor 2 level of certification are the following:

Town of Bristol - Kenosha County

Town of Caledonia - Racine County

Town of Grand Chute - Outagamie County

Town of Menasha - Winnebago County

Town of Mt. Pleasant - Racine County

Town of Salem - Kenosha County

Town of Somers - Kenosha County

Village of Allouez - Brown County

Village of Ashwaubenon - Brown County

Village of Brown Deer - Milwaukee County

Village of Elm Grove - Waukesha County

Village of Fox Point - Milwaukee County

Village of Greendale - Milwaukee County

Village of Hales Corners - Milwaukee County

Village of Menomonee Falls - Waukesha County

Village of Pleasant Prairie - Kenosha County

Village of Shorewood - Milwaukee County

Village of Twin Lakes - Kenosha County

Village of Whitefish Bay - Milwaukee County

City of Appleton - Calumet, Outagamie, and Winnebago Counties

City of Beaver Dam - Dodge County

City of Beloit - Rock County

City of Brookfield - Waukesha County

City of Cudahy - Milwaukee County

City of DePere - Brown County

City of Eau Claire - Chippewa and Eau Claire Counties

City of Fitchburg - Dane County

City of Fond du Lac - Fond du Lac County

City of Franklin - Milwaukee County

City of Glendale - Milwaukee County

City of Green Bay - Brown County

City of Greenfield - Milwaukee County

City of Janesville - Rock County

City of Kenosha - Kenosha County

City of LaCrosse - LaCrosse County

City of Manitowoc - Manitowoc County

City of Marshfield - Marathon and Wood Counties

City of Mequon - Ozaukee County

City of Middleton - Dane County

City of Monona - Dane County

City of Muskego - Waukesha County

City of Neenah - Winnebago County

City of New Berlin - Waukesha County

City of Oak Creek - Milwaukee County

City of Oconomowoc - Waukesha County

City of Oshkosh - Winnebago County

City of Racine - Racine County

City of Sheboygan - Sheboygan County

City of South Milwaukee - Milwaukee County

City of Stevens Point - Portage County

City of Sun Prairie - Dane County

City of Superior - Douglas County

City of Waukesha - Waukesha County

City of Wausau - Marathon County

City of Wauwatosa - Milwaukee County

City of West Allis - Milwaukee County

City of West Bend - Washington County

City of Wisconsin Rapids - Wood County

#### Assessor 1

All towns, villages, and cities not specifically mentioned as requiring Assessor 2 or Assessor 3 level of certification shall require an Assessor 1 level of certification.

# TEMPORARY ASSESSOR CERTIFICATION

Section 73.09, Wis. Stats., provides that the Department of Revenue shall establish rules for the temporary certification at the first level of certification (Assessment Technician) and designate the functions that may be performed by such persons. It also provides that the Department shall establish the requirements for and responsibilities associated with temporary certification. In accordance with the law, the following guidelines have been implemented for temporary certification at the Assessment Technician level.

Temporary certification allows an individual to perform at the Assessment Technician level under direct supervision of the certified individual signing the assessment roll, or, if employed within the Wisconsin Department of Revenue, under the supervision of the individual's immediate supervisor. Direct supervision under Administrative Tax Rule 12.05 means that the statutory assessor is personally responsible for all work performed by temporarily certified individual(s). All work of those with temporary certification must be monitored the certified.

The individual supervising a person with temporary certification is responsible for ensuring that the start and end dates of the temporary certification are strictly adhered to. No more than two persons employed by private firms in the same municipality may hold temporary certification at the same time.

For temporary certification under Tax Rule 12.05 direct supervision means that the statutory assessor is personally responsible for all the work performed by the temporarily certified individual(s) that he or she has sponsored. The sponsor must monitor the activities of the temporarily certified individuals to ensure full compliance with the requirements of the tax rule.

To become temporarily certified an individual must submit a written application on the prescribed form to the Bureau of Assessment Practices, along with a \$20 examination fee. A copy of this two-sided form can be found toward the end of this chapter. For an application to be approved, the applicant cannot have been previously temporarily certified, and must have a job commitment from an elected or appointed assessor; from a firm contracting to make the assessment under Sec. 70.05(2), 70.055, or 70.75, Wis. Stats.; or from the Wisconsin Department of Revenue. The application form must be signed by both the applicant and the sponsor, and notarized.

Temporary certification does not become effective until the Department of Revenue sends a letter of approval to the applicant. The Application for Temporary Certification form PC-724 also serves as the individual's application to attempt the next certification exam.

Once issued, the temporary certification is effective until whichever of the following events occurs first:

- 100 days have expired since the certification became effective
- upon issuance of the results of the first certification exam following the effective date of the temporary certification.

#### **EXAMINATION GUIDELINES**

Certification is achieved by passing a written exam. Examinations for all levels of certification are offered quarterly. The exam schedule showing locations and dates, as well as the exam application form PR-722, can be found under the Training option on the DOR website.

The completed exam application, along with the \$20 exam fee, must be mailed to Wisconsin Certification Examination Services and received by the application deadline. Applications received after the deadline are scheduled for the following quarter. Prior to the exam, applicants will receive a letter confirming the date, time, and location of the exam.

Certification is attained by correctly answering 70% or more of the questions on the Department of Revenue prescribed exam. The use of hand-held, solar-powered or battery-powered, silent calculators that perform simple mathematical functions are permitted; however, calculators or devices that contain programmable data and use alpha-key pads to store text information are <u>not</u> permitted. In addition, any device that allows external programming through the use of separate disks or cards is <u>not</u> permitted. Exam proctors will not provide calculators The examinations for each of the five levels are independent of each other. That is, an individual need not successfully complete a certification exam at one level before attempting the exam for a different level. Those individuals who are unsuccessful at passing a certification exam are provided with a written evaluation containing an itemized breakdown of questions answered correctly by subject area.

# **EXAM CONTENT BY LEVEL OF CERTIFICATION**

The five levels of exams have a potential of testing six subject areas. These areas are math, rectangular survey (legal descriptions), construction terminology, Wisconsin property assessment law, basic appraisal, and administration. The areas and to what extent they are tested will depend on the level of exam being taken. Figure 2-1 shows the emphasis placed on a particular subject area for each certification level.

Figure 2-1

Subject Area	Technician	Appraiser	Assessor 1	Assessor 2	Assessor 3
Math	42	10	4		
Legal Descriptions	28	20	30	16	
Construction Terms	15	25	22	22	
WI Assessment Law	15	20	100	74	50
Appraisal		25	44	88	25
Administration					125
Total # Exam Questions	100	100	200	200	200
Max Time Allotted for Exam	2 Hours	2 Hours	4 Hours	4 Hours	4 Hours

#### STUDY RESOURCES FOR EXAMS

Assessor Certification Study Material is available on the can be downloaded from this link on the DOR Internet: http://www.revenue.wi.gov/training/assess/PM-201.pdf

The study materials consist of chapter reprints from Volume I of the Wisconsin Property Assessment Manual and covers: legal descriptions, construction terminology, basic appraisal concepts, and valuation of fixed assets. The site also contains a link to Chapter 70, Wisconsin Statutes, which provides the information required to answer the examination questions related to property tax law.

Candidates may also find a general mathematics book useful in reviewing basics such as addition, subtraction, multiplication, division, ratios, fractions, percentages, area calculations, and basic algebraic formulas. Candidates seeking Assessor 3 certification would benefit from management texts and courses covering human resource development, administration, supervision, and budget policies.

# **DELINQUENT TAX**

1997 Wisconsin Act 237 expanded, effective January 1, 1999, the withholding of occupational licenses and credentials of taxpayers that owe delinquent Wisconsin taxes. The act created section 73.09(7m), Wis. Stats, which specifically applies to assessor certifications.

Certificate holders are screened at initial issuance, renewal, and periodically to identify individuals with Wisconsin tax delinquencies. Those with delinquent tax liabilities are notified and allowed at least 10 days to pay the amounts due. If the delinquent account is not satisfactorily resolved, a Certificate of Delinquent Taxes in that person's name is sent to the Bureau of Assessment Practices. At that point the Bureau notifies the certified assessor of the date that his or her certification will be revoked. A minimum of 30 days notice is provided to the certified individual.

When an individual's initial certification or renewal application has been denied or certification revoked for a delinquent tax liability, the person is entitled to a hearing before the Department of Revenue. The hearing is limited to the questions of: a) mistaken identity of the credential holder; and b) whether the credential holder has resolved the delinquent tax account for which he or she is liable.

Upon receipt of a Department of Revenue Tax Clearance Certificate, the Bureau of Assessment Practices will reinstate any remaining portion of that person's assessment certification period.

# REVOCATION OF CERTIFICATION

Wisconsin Statutes related to assessor certification contain provisions intended to ensure the integrity of the certification program by establishing procedures for revoking certification under certain circumstances.

The Secretary of Revenue or any designee may revoke the certification of any assessor, assessment personnel, or expert appraiser for the practice of any fraud or deceit in obtaining certification, or any negligence, incompetence, or misconduct, including making a fraudulent change in the assessment roll after it is opened for examination under s. 70.47(3).

# RECERTIFICATION

Chapter 221, Laws of 1979 directed the Department of Revenue to establish by administrative rule, policies and procedures for recertification. Since that time, the law governing the length of certification has been modified several times. Since August 15, 1991, certifications expire five years after the date of issuance.

There are two ways for an individual to become recertified.

Alternative 1: Passing the current certification examination. A \$20 examination fee is required.

<u>Alternative 2</u>: Completing four of the five most recent annual Assessor Schools sponsored by the Department of Revenue (Section 73.06(1), Stats.) and completing the continuing education requirements as established by the Department of Revenue for the level of certification being sought. Both the Assessor School requirement and the continuing education requirements must be completed during the current five year certification period in order to be credited toward future recertification. When all education requirements have been met, the certificate holder may file an application for recertification.

# **DEPARTMENT OF REVENUE ASSESSOR SCHOOL**

The continuing education alternative requires individuals seeking recertification to complete at least four annual assessor schools developed by the Department of Revenue (Sec. 73.06(1) of the Wis. Stats) during each five year certification period.

Beginning in 2009, assessors have the option of meeting this recertification requirement by viewing assessor school materials on DOR's internet site under assessor training. In order to get credit for viewing these materials, the assessor must submit an online affidavit certifying that assessor school materials have been completed.

# **CONTINUING EDUCATION REQUIREMENTS**

Continuing education requirements (CEUs) have been established by the Department of Revenue for each level of certification. These requirements are in addition to assessor school education. The continuing education requirements for recertification by certification level and subject area are shown below. Instruction approved as meeting CEU requirements are posted online each month under Assessor Training.

# CONTINUING EDUCATION REQUIREMENTS BY CERTIFICATION LEVEL (Minimum Classroom Hours)

Level of Certification	Appraisal	Property Tax Law or Supervisory/ Management	Total Program Hours Required
Assessment Technician	0	0	0
Property Appraiser	20	0	20
Assessor 1	15	15	30
Assessor 2	15	15	30
Assessor 3	3	27	30

When an individual is certified at multiple levels, coursework may be applied to meet continuing education requirements at each level. For example, if an individual certified as both an Assessor 3 and Assessor 2 attends a course approved for three hours of continuing education in the area of appraisal, those three hours can be applied to meet both the Assessor 3 and Assessor 2 continuing education requirements.

To receive continuing education hours for non-credit classroom instruction, the program must be approved by the Department of Revenue prior to attendance. The Committee on Continuing Assessor Education is responsible for reviewing and approving materials submitted by course sponsors for continuing education hours. A course will not be approved unless it includes a minimum of 2.5 hours of instruction. In addition, proposed courses are evaluated to determine whether the subject area of the program is appropriately categorized as appraisal related, property tax law, or supervisory/management related instruction. The Committee also reviews the qualifications of the course instructors and establishes the number of continuing education hours that will be granted for each course.

Requests for course approval must be submitted to the Bureau of Assessment Practices on the appropriate state-prescribed form no later than 60 days prior to the beginning of the program.

In order for certified individuals to receive CEU credit for approved courses, certain constraints apply:

- 1. The entire course must be attended and completed during the applicant's current certification period but not later than two months prior to the expiration date.
- 2. Coursework that begins before an individual is certified cannot be used to meet recertification requirements.
- 3. An individual can receive CEU credit for a given course only once during any one certification period.
- 4. During any one recertification period, an instructor may apply continuing education hours toward recertification one time for each different program they instruct.

Credit programs offered by an accredited institution are automatically approved for assessor continuing education credit if the conditions of Administrative Tax Rule 12.065 are met. Tax Rule 12.065 defines a credit program as a course that can be applied toward an associate or higher degree at an accredited institution of higher education.

The course content must fall within the guidelines of "Appraisal," "Property Tax Law" or "Management Instruction" as defined in Administrative Tax Rule 12.065. The rule defines Appraisal instruction as those programs consisting of broad-based appraisal knowledge essential to assessors and assessment personnel in performing the appraisal function. It defines Property Tax Law or Management instruction as those programs which consist of assessment administration knowledge which is broad based and essential to assessors in performing the assessment function.

# APPLYING FOR RECERTIFICATION

The list of approved Assessor Continuing Education Courses is updated monthly and posted on DOR's internet site under Training. To receive CEU credit for credit courses, the individual must provide the Department with evidence of satisfactory completion within 30 days of completion of the course. Satisfactory completion means receiving a passing grade for the program. Auditing a credit program does not satisfy the requirement of satisfactory completion.

For each annual meeting called by the Department and approved non-credit program attended, the participant will receive a certificate of attendance. An individual who takes approved credit courses should keep the grade reports. These certificates and reports should be retained for use in completing the Application for Recertification of Assessment Personnel form PM-112.

When all education requirements have been met, it is the responsibility of the individual to submit a notarized application for renewal along with a \$20 recertification fee to the Department of Revenue, attesting that the recertification requirements have been met. The applicant must list on the application form, the continuing education programs and the assessor schools completed in fulfillment of the recertification requirements. The educational requirements must be fulfilled and the application submitted to the Bureau of Assessment Practices at least 60 days prior to the certification expiration date.

# **CHAPTER LINKS & CONTACTS**

#### **LINKS**

The following forms are available on DOR's website under forms

PC-722 Application for Assessor Certification Examination

PC-724 Application for Temporary Certification

PM-112 Application for Recertification of Assessment Personnel Continuing Education Alternative

The following are available on DOR's website under 'Training, Assessor'

Approved Continuing Education Courses Exam schedule & locations Study materials related to examination content

#### CONTACT INFORMATION

Correspondence related to assessor certification issues should be addressed to the following agency:

Wisconsin Department of Revenue Bureau of Assessment Practices, M/S 6-97 Assessor Certification P.O. Box 8971 Madison, WI 53708-8971

Telephone #: (608) 266-7750

E-mail: bapdor@revenue.wi.gov

Fax #: (608) 267-0835

# APPLICATION FOR ASSESSOR CERTIFICATION EXAMINATION

Make check or money order payable to Wisconsin Department of Revenue.

NOTE: A \$20.00 EXAMINATION FEE MUST ACCOMPANY THIS APPLICATION. Exam fee is non-refundable.

SEND APPLICATION AND CHECK OR MONEY ORDER TO:

Wisconsin Certification Examination Services 101 E Wilson St 4th FI PO Box 7855 Madison WI 53707-7855

INSTRUCTIONS: Please complete all information fully and accurately. Please type or print all information in ink. Certification of assessors is required by Sec. 70.05 of the Wis. Statutes.

The mailing address you supply will be considered your business contact information.

Name (Last)		(First)		(M.I.)	Social sec	curity nun	nber
Mailing Address		City		County		State	Zip code
Telephone Number		E-mail					Birth date
Do you presently hold any Wisconsin Assessor certification?   No Yes  If Yes, which level?							
Examination for which you are	applying*						
Assessment Technician	Prop	erty Appraiser	Assessor	1	ssessor	2	Assessor 3
NOTE: An Assessor 3 may only perform the duties prescribed for an Assessor 3.							
Exam Site:							
Ashland	Gree	en Bay	Madison			Wausa	ıu
Eau Claire	Kend	osha	Milwauke	е			
☐ Fond du Lac	☐ La C	rosse	Rice Lake	e			
Month:							
☐ February	☐ May		August		1	Novem	nber
I certify that all the information on this application is true and complete to the best of my knowledge and that any false or omitted information may disqualify me from certification.							

<sup>\*</sup>Pursuant to section 73.09(7m), Wis. Stats., exam applicants may be screened for Wisconsin tax delinquencies. If a delinquent account is not satisfactorily resolved, the certification will not be issued.

#### APPLICATION FOR TEMPORARY CERTIFICATION

#### At Assessment Technician Level

#### **INSTRUCTIONS:**

- 1. Enclose a \$20.00 examination fee (Examination fee is non-refundable.)
- 2. Be sure to sign page 2.
- 3. Complete entire form.
- 4. Send application and check or money order made payable to: Wisconsin Certification Examination Services

Wisconsin Department of Revenue

Bureau of Assessment Practices, Mail Stop 6-97

Temp Cert

PO Box 8971

Madison, WI 53708-8971

- 5. This will also be your application for the next assessor certification exam.
- 6. The mailing address you supply will be considered your business contact information.

# Reprint of Administrative Rule for TEMPORARY ASSESSOR CERTIFICATION AT THE ASSESSMENT TECHNICIAN LEVEL

Tax 12.05 Temporary assessor certification. (ss. 73.09(1) and (6), Stats.)

- (1) APPROVAL. Temporary assessor certification shall be approved under the following conditions:
  - (a) The applicant shall not have been temporarily certified previously.
- (b) The applicant shall have a job commitment from an elected or appointed assessor, from a firm contracting to make the assessment under ss. 70.05(2),70.055, or 70.75, Stats., or a job commitment from the bureau of property tax.
- (c) The certified individual signing the assessment roll for a local tax unit of government or county assessor system under s.70.99, Stats., or the applicant's immediate supervisor if in the bureau of property tax, shall be responsible to see that the following conditions are met:
  - 1. The effective start and end dates of temporary assessor certification are adhered to.
  - 2. No more than two persons employed by private firms may function as temporary assessors in the same municipality.
- (2) APPLICATION. Application for temporary assessor certification shall be in writing and notarized on the form prescribed by the department of revenue.
- (3) WHEN VALID. Temporary assessor certification shall become effective upon the mailing of a letter of approval by the department of revenue. Temporary certification shall expire after whichever of the following first occurs:
  - (a) 100 days have expired since the certification became effective; or
- (b) The results of the first assessor certification examination conducted after the temporary assessor certification became effective are issued.
- (4) AUTHORIZED DUTIES. A temporary certified individual shall be authorized to perform in accordance with the Wisconsin property assessment manual, and under the direct supervision of the certified individual in sub. (1)(c), the duties defined for the lowest assessment technician level of local assessor certification under sub. (1)(c).

#### APPLICANT PERSONAL INFORMATION

Name (Last)		(First) (M.I.)		Social Security Number			
Mailing Address		City			County	State	Zip Code
Telephone Number	E-mail Address					Birth Date	
Examination for Which You Are Applying	g *						
Assessment Technician Prope	rty Appraiser As	sessor 1 A	ssessor 2	Ass			erform the duties or an Assessor 3)
By becoming temporarily certified, you a August, and November. Where do you	•		exam. Exams	are norr	nally scheduled qu	uarterly in	n February, May,
Ashland F	ond du Lac	Kenosha		Madisor	n	Rice	e Lake
Eau Claire	au Claire Green Bay La Crosse Milwaukee				Wau	usau	
Do You Presently Hold Any Wisconsin Assessor Certification?							
Temporary Certification is for the Lowest Level of Assessor Certification and is Granted Only Once.  Have You Ever Been Temporarily Certified in Wisconsin?  No Yes If yes, when?							

<sup>\*</sup> Pursuant to section 73.09(7m), Wis. Stats., exam applicants may be screened for Wisconsin tax delinquencies. If delinquent account is not satisfactorily resolved, the certification will not be issued.

# **APPLICANT**

I have read Tax Rule 12.05 on temporary certification and understand the requirements for, and responsibilities associated with temporary certification. I certify that all information on this application is true and complete to the best of my knowledge, and that any false or omitted information may disqualify me from certification. Furthermore, I authorize the release of the pass/fail results of my assessor certification exam over the phone to the certified assessor signing below.					
Sign Here		Date			
Social Security Number					
Oocial Occarity Hamber					
CERTIFIED ASSESSOR (	WITH NOTARIZED SIG	NATURE)			
I have read Tax Rule 12.05 on temporary certification only: (1) performs the duties prescribed for the assomonic municipality), (3) functions as an assessment technapproval. I am statutory assessor for the above indivalid until receipt of the notice of approval from the	essment technician level _ (approval must be oblician during the effective icated municipality and re Wisconsin Department of	(2) works in the TVC of tained prior to working in a different dates established in the notification of ealize that temporary certification is not of Revenue.			
Signature					
Certification Number		Date			
Name (Print)					
Address					
City	State	Zip Code			
Subscribed and sworn to me on this					
Date					
		(Seal)			
Signed(Notary Public)		()			
County of					
My Commission Expires On					
FOR DEPARTMENT OF REVENUE USE	ONLY – DO NOT WRIT	E IN THE AREA BELOW			
Application for Temporary Certification: Appro	ved Disapproved				
		for anding data and Tay Dula 12 05/2)			
Beginning Date of Temporary Certification is					
Тетро	orary Certification Number	er			
Signed	Date				
-					

# Wisconsin Department of Revenue Bureau of Assessment Practices Assessor Certification Recertification Requirements

Wisconsin Statutes Section 73.09 (4) (c) states, "Recertification is contingent upon submission of an application for renewal, at least 60 days before the expiration date of the current certificate, attesting to the completion of the requirements specified in par. (b). Persons applying for renewal on the basis of attendance at the meetings called by the department under s. 73.06 (1) and by meeting continuing education requirements shall submit a \$20 recertification fee with their applications."

Administrative Rule Tax 12.065(2)(c) states, "The program shall be attended and completed not later than 2 months prior to the expiration of the applicant's current certification period."

To be eligible for Recertification, you are required to:

- TIMELY COMPLETE ASSESSOR SCHOOLS AND CONTINUING EDUCATION REQUIREMENTS:
  - Attend 4 of 5 Assessor Schools
  - Complete required hours of training at least 60 Days Prior to expiration date

# CONTINUING EDUCATION REQUIREMENTS BY CERTIFICATION LEVEL (Minimum Classroom Hours)

Level of Certification	Appraisal	Property Tax Law or Supervisory/Management	Total Program Hours Required
Assessment Technician	0	0	0
Property Appraiser	20	0	20
Assessor 1	15	15	30
Assessor 2	15	15	30
Assessor 3	3	27	30

# 2. TIMELY SUBMIT THE COMPLETED APPLICATION AND RECERTIFICATION FEE

• Postmark the Recertification Application, with \$20, **60 Days Prior** to your expiration date

All requirements must be fulfilled and the Recertification Application, form PM-112, must be submitted and postmarked by the following dates based upon your certification expiration date:

	Application		Application
<b>Expiration Date</b>	Postmarked By	<b>Expiration Date</b>	Postmarked By
January 1	November 1	August 31	July 2
February 28	December 28	September 1	July 3
March 31	January 30	September 30	August 1
April 1	January 31	November 30	October 1
May 31	April 1	December 1	October 2
June 1	April 2		

#### THESE ARE ABSOLUTE DEADLINES

If you do not meet the requirements, you will need to retest to maintain your certification.

# **Recertification Application Certified Assessment Personnel**

# \*\*\* APPLICATION MUST BE POSTMARKED AT LEAST 60 DAYS PRIOR TO YOUR CURRENT CERTIFICATION EXPIRATION DATE \*\*\*

	ney order made payable to the Wisconsin De	epartment of	Revenue must be enclo	sed with this ap	plication.
Do you need a rece	eipt?	are annivinc	•		
•	s you supply will be considered your busines				
Last Name		First Name		MI	
				I	
Mailing Address				Telephone Number	PΓ
City		State	Zip Code	County	
		State		County	
l	r which you are applying for recertification <i>(check</i>	_			
Assessment Te		Asses			Assessor 3
l	nd by the Department of Revenue (Sec. 73.06(1		-	ive years prior to	your certification
Please attach photo https://ww2.revenue	ally completed approved programs for ass copies of attendance certificates or gradum. wi.gov/Assessor Education/application.	de reports r			
Program Number	Program / Course Title		Attended	Hours	Hours
I attest that the inform	nation I have provided on this form and		TOTAL HOURS		
attached copies of certi meet the requirement continuing education a	ficates of attendance and/or grade reports to be recertified under the assessor alternative described in Tax 12.065 of the live Code pursuant to Section 73.09(4) of	Wisco Asses PO Bo	RN COMPLETED APPL nsin Department of Revisor Certification and Tra ox 8971 on, WI 53708-8971	enue	\$20 FEE TO:
Signature	Date				
	FOR DOR	R USE ON	LY		
EXP	. DATE:	REC	EIVED:		
PRC	OCESSED:	CAR	D SENT:		

# CHAPTER 3 STAFFING RECOMMENDATIONS

To help ensure equitable assessments, each municipality should provide the necessary funds to allow for the hiring a sufficient number of competent staff to perform the assessments in accordance with the law and accepted appraisal practices. The municipality should allocate funds for the purchase of office supplies and assessment aids.

#### **BUDGET**

In the budget of any unit of government, salaries and benefits are the biggest single outlay of funds in relation to other expenses. This amount will vary depending on the size of the staff and the number of professional, technical, and clerical positions.

There is a correlation between compensation received and the quality of work performed. To attract and keep competent staff, competitive salaries are necessary. Salary levels for the part-time assessor, full-time assessor, or the assessor's staff should not be arbitrarily placed in line with salaries of other local officials. The assessment salaries should reflect the responsibilities, education, certification, and experience requirements of the position, and should be in line with similar positions in private and other governmental agencies.

Large municipalities with full-time staff members generally accept this premise; however, this is not always the case in small municipalities. Smaller taxation districts usually require part-time personnel who maintain other means of support and perform the assessment function for only a few months a year. Even so, these individuals are still required to be certified and have knowledge of appraisal theories and techniques. In such municipalities, the part-time assessor is often responsible for all assessment duties in the district (See Figure 3-1 for a comparison). While there are fewer properties to assess, their assessment may be just as difficult as properties in large metropolitan areas, but the salaries paid in relation to the responsibilities are not always in direct proportion. Whether serving a large or small district the assessor is expected to accomplish and maintain certain activities and standards. Some of these activities and standards are:

- 1. An overall assessment level between 90%-110%. There is a relationship between the level of assessment and the quality of assessment. It has been determined that the higher the assessment level the better the uniformity of assessment.
- 2. Uniformity between classes of property. The spread of assessment ratios between property classes should not be greater than 10%.
- 3. Uniformity within classes of property. The coefficient of dispersion for the municipality should be low. A coefficient of 15 or less is good, 15 to 20 is average, and over 20 is poor.
- 4. A complete set of up-to-date property record cards that are completed in accordance with the Wisconsin Property Assessment Manuals.
- 5. Equity between the assessments of land and improvements. The variance between the aggregate ratio of all land classes versus the aggregate ratio for all classes of improvements should not be greater than 10%.
- 6. A complete set of maps, aerial photos, and soil surveys that are current and appropriate for the municipality.
- 7. Improvement in the overall quality of the assessments. The assessor can achieve this by: acquiring continuing education and appraisal or assessment designations, conducting annual market analyses, properly maintaining the assessments, applying effective techniques of the cost, market, and income approaches to value, and complying with reporting systems to state agencies.

3-1 Revised 12/04

The municipality can contribute to the improvement of the overall quality of assessments by allowing assessor input in the budgeting process and by providing for a budget that includes adequate funding for the assessor's salary, assessor training, modern office equipment and supplies, support staff as necessary, periodic revaluations, modernization of appraisal systems, and public relations relative to the assessment function.

The statutory assessor is responsible for completing all assessment activities when operating a single person office. Figure 3-1 provides a table of job activities and identifies the staff member responsible for performing the duties.

Figure 3-1
Assessment Personnel

Job Activities	Position Classification
Typing letters and reports	Clerk Typist
Filing appraisal cards and personal property returns	31
Prepare notices of increased assessment	
Adding and balancing assessment roll	
Perform general correspondence for assessor's office	General Secretary
Maintain office records on personal and fiscal matters	
Schedule meetings with taxpayer groups & other governmental agencies	
Process all personal property forms and data	Assessment Technician
Check self-reporting forms for accuracy	
Assist appraiser in valuation duties	
Assist in making drawings of buildings	
Measure and list land and improvements	
Post maps, plats, and charts	
Calculate building cost data	
Collect data on construction costs	
Verify property descriptions	
Inspection of all classes of real property for assessment purposes	Real Property
Appraise real property	Appraiser
Testify before Board of Review on data relative to real property assessments	
Inspection of personal property for assessment purposes	Personal Property
Assemble pertinent information on tangible personal property subject to taxation	Appraiser
Appraise personal property	
Testify before Board of Review on data relative to personal property assessments	
Serve as statutory assessor for assessment district	Statutory Assessor
Sign the assessment roll	
Determine policy and develop budget figures for the assessment office	
Respond to appropriate levels of government involved in the property assessment	
process	

#### ASSESSOR TRAINING

With continuing education requirements in effect as one means of attaining recertification, there is added emphasis on assessor training (refer to Chapter 2 for continuing education requirements). The assessment budget should include funding for periodic training of the assessor and assessment personnel. Training needs may vary depending on the size of the assessment jurisdiction and the job responsibilities; however, as a minimum, the assessor should receive training in assessment law and administration, basic appraisal theory, and applications of appraisal theory. Courses and assessment related conferences are offered throughout the year by the various vocational schools in the state, the UW-Extension, the Wisconsin Association of Assessing Officers (WAAO), the Wisconsin League of Municipalities, the International Association of Assessing Officers (IAAO), the Appraisal Institute, and various private organizations and individuals. (Refer to the Appendix for addresses of the vocational schools, IAAO, and Appraisal Institute.)

#### **PUBLIC RELATIONS**

It is important that adequate funding be provided to promote public information regarding the assessment process. In addition to providing funding for the statutorily required assessment notices and Board of Review determinations, the budget should provide for annual tax bills and informational booklets such as *Guide for Property Owners, Property Assessment Appeal Guide, Property Tax Guide for Wisconsin Mobile Home Owners* and the *Agricultural Assessment Guide*.

# OFFICE SPACE AND OFFICE SUPPLIES

To effectively perform the assessments, it is imperative that the assessor be provided with the necessary records, forms, equipment, supplies, and office space to do the job. While assessors in some smaller municipalities may work from their homes, this may not always be desirable and in many cases is not practical. All of the various assessment records, maps and other supplies require considerable space, which should be provided, or at least made available to the assessor upon request. As a minimum, the assessor should also be provided with modern office equipment, including a telephone and fax machine, computer, typewriter, calculator, access to a photocopy machine, fireproof filing cabinets, and office furniture. (The supplies and equipment needed will vary depending on the number of assessment personnel and the sophistication of the assessment system.)

This presents another element that must be considered by smaller districts: is it essential for each municipality to have its own assessor? In some cases, it may be more practical for several districts to pool their resources to hire a full-time, experienced assessor.

Each municipality must analyze its assessment needs and evaluate the alternatives available. The number one priority of every municipality must be equitable assessments. The means to achieve equitable assessments will be the result of efficient use of labor, supplies, and cost effective assessment procedures. The governing body that understands the assessment needs of its municipality and meets those needs through effective planning will achieve accurate and equitable assessments for many years to come.

Once staffing needs have been determined, an analysis must be made of other resources necessary to perform the assessments in the most efficient and equitable manner possible. Based on prior experience, assessment administration texts, and this section, the assessor would determine mapping, data processing, and capital outlay needs (such as furniture and supplies), and office rents, if applicable, in order to prepare and justify the annual budget request to the governing body.

#### STAFFING REQUIREMENTS

The number of assessment personnel required will vary from one district to the next. Staffing needs will range from a single part-time assessor in small municipalities to an assessment office consisting of supervisors, appraisers, technical, clerical, and other staff in large municipalities. The number of staff required will also vary depending on whether a manual or automated assessment system is used, since this will affect staff efficiency. Efficiency is dependent on the availability of adequate equipment such as tape measures, maps, soil surveys, historical records, current assessment manuals, calculators and computers.

In determining the number of positions required to staff an assessment office, the Wisconsin Department of Revenue has drawn on the experience of its own staff, the records of performance by professional appraisal firms, and the experience of city assessment offices and county assessor systems both in and out of state. To arrive at minimum staffing requirements, the individual characteristics of the property to be assessed (full value and number of properties) and the different steps that make up the total assessment process were considered.

#### MANUAL ASSESSMENT SYSTEMS

The estimates shown in Figure 3-2, lines 1 and 2, are based upon the use of a manual assessment system with one assessor (who has prior appraisal/assessment experience) handling the assessment process including: listing, pricing, applying appropriate depreciations, valuing improvements by the market, cost, and income methods (where appropriate), valuing vacant and improved land parcels by the market approach, and verification of final assessed values. This would be comparable to a revaluation and would assume the gathering of all new data on property record cards.

For example, assume the following number of improved parcels in a township with a part-time assessor:

Residential = 91 improved parcels Commercial = 6 improved parcels Agriculture = 141 improved parcels

The following calculations produce the average "person days" required to complete the project:

91 improved residential parcels/5 appraisals per day (ave.) = 18.2 person days

6 improved commercial parcels/2 appraisals per day (ave.) = 3.0 person days

141 improved ag parcels/2 appraisals per day (ave.) = 70.5 person day

**TOTAL** = 91.7 person day

The total of 91.7 or 92 person days indicates that it would take an assessor 92 working days to completely reassess the township. Based on this information, an appropriate work schedule could be developed. Built into these figures is time for other routine duties such as taxpayer contact and Open Book and Board of Review appearances.

After an adequate set of property record cards have been created, the assessor on a year-to-year basis, should be able to field verify the land and improvement information on the record cards, cost out the improvements, estimate depreciation, make any necessary adjustments, and arrive at a final dollar value at a faster pace (See Figure 3-2, line 2).

Another area to be considered is the assessment of personal property. The assessment of personal property would include discovery, inspection, assembling pertinent valuation information, listing, and valuation. Figure 3-2, line 3 lists the average number of personal property parcels that can be completed in one day.

Figure 3-2

Improved Parcels Per Day, Manual System							
Position	Activity	Residential	Commercial	Agricultural			
Assessor	Measure, list, and value	5	2	2			
Assessor	Field verification of land and improvement information on Property record cards (after adequate set of record cards have been created)	10	5	5			
Appraiser	Assessment of personal property	-	10	10			
Data Collector	List and Measure	15	8	7			

To reduce the cost of the assessment process, many larger districts employ data collectors. These individuals measure and list properties and cost them out to the point of developing replacement costs new. Depreciation, market adjustments, and other valuation data is determined by the assessor who is responsible for the final assessment of each property. The use of data collectors allows the appraisal staff to devote more time to performing field studies, market analyses, assessment/sales ratio studies, and also reduces the number of staff appraisers needed. Figure 3-2, line 4 shows the number of parcels that data collectors can daily list and measure.

The number of support staff (in the form of clerk-typists or receptionists) required in an assessment office, will vary with the duties assigned. In general, however, one support position is required for every five full-time professional positions.

# **AUTOMATED ASSESSMENT SYSTEMS**

Private enterprise has been employing computer-assisted systems and based on that experience, coupled with the experience of various governmental agencies, the following staffing guidelines, and job descriptions are suggested.

Even with an automated assessment system, certain routine management duties remain; therefore, a chief assessor, deputy assessor, and supervising appraisers may be needed, depending upon the size of the municipality. The bulk of the workload will be completed by field data collectors. They will be able to list and measure the number of improved parcels listed in Figure 3-3, line 1.

Figure 3-3

Improved Parcels Per Day, Automated System						
Position	Activity	Town	Village	City		
Data Collectors	List and Measure	8	15	15		
Appraiser	Field verification of computer generated value estimates	85 to 100 properties per day				

For example, assume a city has 48,000 parcels. The following calculations are required to determine the number of data collectors needed on a full-time (but temporary) basis.

48,000 parcels/15 listings per day = 3,200 person days

3,200 person days/234 average # of working days per year per employee = 13.68 or 14 data collectors

To accomplish this workload, the data collectors may be a mixture of permanent and temporary help, and must be certified at the Assessment Technician level by the Wisconsin Department of Revenue.

Once the data is listed, it is processed, and value estimates are produced. Once these estimates are received by the appraisal staff, they must be field verified. During this review, market adjustments, cost and design factors, and depreciation estimates may be changed if the values produced do not seem appropriate. (See Figure 3-3, line 2 for the number of properties that an appraiser can review per day.) The appraiser would assume other duties such as market analysis, ratio studies, taxpayer contact, and Open Book and Board of Review appearances when not reviewing values.

After the property record card has been completed, it will be handled in one of two ways, either by in-house computer facilities or by a private service contractor. Large municipalities will generally have data processing facilities in-house and will maintain their own data entry operators, systems analyst, and data processing manager. If a municipality does not have its own computer or finds it impractical to acquire one, it may contract with an outside service bureau or combine with other municipalities to establish a regional facility. By using a service bureau, a municipality is basically renting time and space on the computer and pays only for time used. If problems arise that require a systems analyst, additional charges may result. Staff size will vary depending on whether the municipality has its own computer or purchases computer time from another agency.

As previously discussed, the size and organization of an assessment office will vary among municipalities, based on the size of the municipality, type of parcels to be appraised, and whether or not data processing is used. Figure 3-4 is a typical organizational chart for a large municipality employing automation in the appraisal process. The numbers of assessment positions shown on the chart are based on a city with approximately 105,000 parcels. While the number of positions required would vary from municipality to municipality, the basic organization would remain the same, and can therefore, be used as a guide.

# **POSITION DESCRIPTIONS**

The following example position descriptions are meant to help define different types of work performed, knowledge, experience, and level of certification for various activities in one person or multi-staff offices. Since each municipality's property makeup, resources, and needs differ, the actual job description should be tailored to those specific needs.

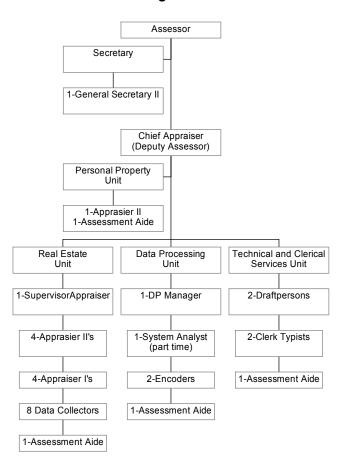
# POSITION: STATUTORY ASSESSOR (ONE PERSON OFFICE)

#### Nature of Work

This is technical and professional work in the appraisal of real and personal property for taxation purposes. The work involves complete responsibility for the discovery, listing, and valuation of all real and personal property. This person would perform all field activities; plan all work programs; make all cost studies of current construction costs as evidenced by new construction; interview appropriate individuals to discover the current value of taxable personal property; determine the tax exempt status of property; conduct sales analyses and dispersion studies; view properties and analyze structural and locational value-determining factors; make adjustments on assessments as indicated by market factors; value all taxable residential, commercial properties; prepare and deliver the forms required by the Department of Revenue; sign the assessment roll; send Notices of Changed Assessment, provide instructional materials, attend the Open Book, and the Board of Review; present evidence to support value estimates; and take corrective action when necessary.

3-6 Revised 12/04

Figure 3-4



# Desirable Knowledge, Abilities, and Skills

This position requires knowledge of the principles, methods, and techniques of real and personal property valuation; thorough knowledge of laws, court decisions, rules and regulations governing personal and real property assessments for taxation purposes; working knowledge of construction costs, index numbers, and conversion factors applicable to both real and personal property; ability to deal courteously and tactfully with the property owners and to enforce tax laws with firmness; ability to analyze data, maintain permanent records, prepare comprehensive reports and to testify and support assessments before the Board of Review; and ability to communicate clearly and concisely, orally and in writing. Experience in or general knowledge of computer science and statistics is desirable.

# **Desirable Experience and Training**

This position requires extensive experience in the appraisal of personal and real property, including residential, and commercial property for taxation purposes, and the ability to analyze sales data and establish unit values. Successful completion of courses in real estate, property appraisal or other related fields offered by technical schools or organizations, such as the Wisconsin Association of Assessing Officers, International Association of Assessing Officers, the Appraisal Institute, American Society of Farm Managers and Rural Appraisers, are examples of desirable training. Graduation from college or technical school with a degree in real estate, economics, public administration or a related field is desired but not required.

# **DOR Required Certification**

Assessor 1 or Assessor 2 level of certification is required, depending on the complexity of the assessment work.

# POSITION: STATUTORY ASSESSOR (MULTI-STAFF OFFICE)

# **Nature of Work**

This is administrative and professional work in supervising the appraisal of real and personal property for tax purposes and in the direction of related activities of the Assessor's Office. The work involves complete responsibility for assessing all real and personal property and the preparation of the assessment roll. Much of the detailed responsibility of this work is delegated to assistants and the Assessor is primarily concerned with the establishment and review of techniques used in performing the assessments and the review and analysis of taxpayer complaints of inequities. The Assessor plans, organizes, directs, and reviews the work of real and personal property appraisers and other employees engaged in making and recording assessments, and preparing assessment rolls; views property and analyzes structural and locational value-determining factors and establishes property values for assessing purposes; confers with and advises employees regarding work methods and procedures and personally handles unusual and complex cases; signs the assessment roll; interviews the public, receives and adjusts complaints involving assessments and other matters arising in the work; and makes recommendations regarding adjustments to the assessments in all tax cases that result in litigation. The Assessor performs other duties as required.

# Desirable Knowledge, Abilities, and Skills

This position requires knowledge of the principles, methods, and techniques of real and personal property valuation; thorough knowledge of laws, court decisions, rules and regulations governing personal and real property assessments for taxation purposes; knowledge of office methods, procedures and equipment; ability to analyze factors which tend to influence the value of property and to exercise sound and objective judgment in the determination of equitable property values; and ability to establish and maintain effective public relationships.

# **Desirable Experience and Training**

This position requires extensive experience in the appraisal of personal and real property, including residential, agricultural, and commercial property for taxation purposes, including experience in an administrative capacity. Successful completion of courses in real estate, property appraisal or other related fields offered by technical schools or organizations such as the Wisconsin Association of Assessing Officers, International Association of Assessing Officers or the Appraisal Institute are examples of desirable training. Graduation from an accredited college or university with completion of courses in real estate, public finance, economics, property assessing or public administration is desirable but is not required.

# **DOR Required Certification**

Assessor 2 level of certification is required. Assessor 3 level of certification is recommended.

# POSITION: CHIEF APPRAISER (DEPUTY ASSESSOR, SUPERVISING ASSESSOR, ASSISTANT ASSESSOR)

# **Nature of Work**

This is technical and supervisory work, performed primarily in the office, in regard to the appraisal of real estate and tangible personal property. This person plans and directs work of the valuation staff and evaluates performance; recommends the hiring of new valuation personnel and is responsible for assigning, orienting, training, and supervising such personnel; evaluates individual performance; directs the staff in making cost studies of current construction costs; supervises the preparation of sales analyses and dispersion studies; recommends, develops, interprets, and implements the assessor's policies, operating practices, standards and procedures, and evaluates results; provides technical assistance and advice on complex or unusual property valuation problems; represents the assessor at meetings, speaking engagements, and in contacts with the public, taxpayer associations and real estate or business groups; and directs preparation of assessment appeal cases and production statistics.

# **Areas of Responsibility**

This position would have broad supervisory responsibilities over the technical, clerical, and data processing service units while maintaining direct supervision over the real estate and personal property units. This person would assist in developing policies, planning long term programs, making difficult administrative decisions, perform related work as required, and would assume the duties of the assessor in the event of the assessor's inability to act through absence, incapacity, resignation, or otherwise.

# Desirable Knowledge, Abilities, and Skills

This position requires knowledge of the principles and practices pertaining to the valuation of property, Wisconsin property tax laws, court decisions, rules and regulations; working knowledge of construction costs, index numbers, and conversion factors applicable to both real and personal property; ability to plan, assign, and direct the activities of a professional staff engaged in assessment activities; ability to communicate verbal and written ideas clearly and logically and to speak effectively before groups; ability to meet and deal tactfully with property owners, the public, and public officials; thorough knowledge of principles and techniques in training and supervising personnel.

# **Desirable Experience and Training**

The individual should have experience in estimating building and construction costs, the physical characteristics of improvements, and the methods and techniques used in valuing real and personal property. The individual should also have the ability to analyze sales data and establish unit values for the assessment of residential and commercial land. Successful completion of courses in real estate, property appraisal or other related fields offered by technical schools or organizations, such as the Wisconsin Association of Assessing Officers, International Association of Assessing Officers or the Appraisal Institute, are examples of desirable training. Graduation from college with a degree in real estate, economics, public administration, or a related field is desired but not required.

# **DOR Required Certification**

Assessor 2 level of certification is required. Assessor 3 is recommended.

# **POSITION: APPRAISER II**

#### **Nature of Work**

This would be the highest professional level in the appraisal series. Under general direction, this individual makes market value appraisals of difficult and complex multi-residential, commercial, recreational, and institutional real property, utilizing the market, cost, and income approaches to arrive at a total value including land, improvements, and personal property. This position also performs statistical and special studies and prepares written reports on appraisal problems; collects and analyzes data on building costs, interest, capitalization, rental rates, and operating costs. The Appraiser II may perform all the duties of an Appraiser I or assist in the performance of the duties of the Statutory Assessor or Chief Appraiser.

# Areas of Responsibility

This position would be responsible for appraisal of complex properties such as major hotels and office buildings, department stores, shopping centers, banks, and insurance companies; assisting in training and supervising Appraiser I and Assessment Aides; preparing assessment appeals cases and testifying as to market value before the Board of Review or Circuit Court; meeting with representatives of governmental agencies on matters of zoning, building ordinances, sanitation, easements, engineering requirements, geological conditions, and other conditions which affect the market value of property; providing technical advice to an appraisal crew in analyzing interest rates, incomes, and operating expenses; determining rates and allowances for economic and functional depreciation of property, considering age, type, conditions, and trends within the city; assembling, correlating, and analyzing data on cost, income, and sales; representing the assessor at meetings, speaking engagements and in contacts with the public, taxpayer associations, and investment groups.

# **Essential Knowledge and Abilities**

This position requires the ability to make market value appraisals that meet acceptable standards, including land, improvements, and personal property, of complex residential income producing properties, and less complex stores and office buildings; ability to effectively supervise and train Assessment Aides and Appraiser I's; considerable knowledge of property appraisal and assessment principles, practices, and techniques, and Wisconsin property tax laws and rules; knowledge of statistical principles and techniques and ability to analyze statistical data; thorough knowledge of types, methods, and materials used in all types of building construction; knowledge of principles of supervision and training; ability to maintain effective public relations; and the ability to keep accurate records and make reports.

# **Desirable Experience and Training**

This position requires experience in estimating building and construction costs, the methods and techniques used in valuing real property, and the ability to analyze sales data and establish unit values for the assessment of residential and commercial land. Successful completion of courses in real estate, property appraisal, or other related fields offered by technical schools or organizations, such as the Wisconsin Association of Assessing Officers, International Association of Assessing Officers or the Appraisal Institute, are examples of desirable training.

# **DOR Certification**

Assessor 1 level of certification is required. Assessor 2 is recommended.

#### POSITION: APPRAISER I

# Nature of Work

This is the professional entry-level position in the appraisal series. Under close supervision this person is trained to either make market value appraisals of residential properties and less complex commercial real properties utilizing the market, cost, and income approaches; or verify the accuracy of reported data on property statements and to inspect and appraise personal property including stock, machinery, equipment, supplies, furniture, fixtures, and leasehold improvements. The individual may perform technical work in the office or assist the Appraiser II in valuing more complex properties. Related work is performed as required.

# **Areas of Responsibility**

This individual is trained to appraise residential and less complex commercial real properties; assist in field reviewing and verifying estimated sales prices; measure, plot, diagram, and describe buildings; compute square foot area and note quality characteristics for property records; interpret legal descriptions, blueprints, and topographical maps; assist in appraising typical properties to develop unit value factors for revaluing a neighborhood; collect sales, building costs and lease, rent, business income, and expense data; explain appraisal and assessment practices to the public; assist in examining accounting records, financial statements, and related documents of commercial business firms and apartment houses to verify the accuracy of reported data; assist in processing property statements by inspection and comparison to prior year statements to determine if all property is reported; assist in preparing assessment appeal cases and testifying as to market value before the Board of Review.

# **Essential Knowledge and Abilities**

This position requires knowledge of basic principles of business, economics, general concepts of property appraisal, and current trends of assessments. It also requires ability to assemble and analyze data, prepare written reports, maintain records, and make mathematical computations, analyze financial and accounting data, read and interpret deeds, maps, plats, and blueprints; working knowledge of Wisconsin tax law; and ability to develop and maintain effective public relations, speak and write effectively, and establish and maintain cooperative relations with fellow employees.

# **Desirable Experience and Training**

This position requires some experience in estimating building and construction costs, the physical characteristics of the improvements, and the methods and techniques used in valuing real and personal property. Schooling in appraisal-related fields is recommended.

# **DOR Required Certification**

Property Appraiser level of certification is required. An Assessor level 1 of certification is recommended.

#### POSITION: ASSESSMENT AIDE

#### Nature of Work

This position performs technical property assessment work in the office and provides support services to the professional and technical staff of the assessor's office. Under supervision, this individual is trained to follow established procedures to accomplish routine technical work related to the appraisal and assessment functions. This individual may be trained to assist in obtaining information concerning property in the field. Related clerical work is performed as required.

# Areas of Responsibility

This individual assists in making drawings of buildings being appraised from blueprints when necessary; assists in performing sales analysis and dispersion studies; assists in drawing plot plans of land parcels on property record cards; records sales information on property record cards; calculates cost appraisals and ratios from appraiser's notes and reports; proofreads and checks mathematical computations on completed appraisal cards; posts appraiser's estimates of value on appropriate summaries and reports; posts forms for data processing input and maintains control forms and letters; verifies location, size, and parcel numbers of properties from less difficult legal descriptions; writes less difficult legal descriptions, assists public in locating property from legal descriptions; assists in processing simple property statements and calculating full cash values using life tables; assists in computing square foot area, noting property characteristics and calculating replacement cost new of single family dwellings; assists in discovering new and out-of-business personal property accounts.

# Desirable Knowledge, Abilities, and Skills

Knowledge of office procedures, general knowledge of principles, practices, and instruments used in drafting, layout design and map interpretation; general knowledge of property descriptions, deeds, and survey data; ability to make mathematical calculations; interest in working with detailed data involving forms and numbers; ability to write and speak with clarity; and ability to deal courteously and tactfully with property owners.

# **Desirable Training and Experience**

Such training as may have been gained through graduation from high school is recommended for this position. Training or experience in real estate would also be helpful.

# **DOR Required Certification**

The Assessment Technician level is required.

# **POSITION: GENERAL SECRETARY**

# Nature of Work

This position acts primarily as private and confidential secretary to the assessor. In addition, it provides support as needed for other units.

#### **Duties**

- 1. Perform all general correspondence for the Assessor's Office, maintaining and keeping a follow-up file of all correspondence and reports requiring an answer.
- 2. Take minutes covering meetings with the Assessor and transcribe them as needed.
- 3. Be able to take dictation of a difficult and technical nature and transcribe letters, directions, reports on legislative matters, speeches, and articles on taxation and assessment practices with speed and accuracy.
- 4. Keep records of all appointments and conferences.
- 5. Help develop and type all charts, tables and reports for the Assessor.
- 6. Type and make copies for the Assessor's Office.

- 7. Maintain all office records on personnel and fiscal matters:
  - a. Personnel Records sick leave, vacation, com-pensatory time and leave without pay; responsible for filling out time cards
  - b. Telephone Records keep records of all long distance calls
  - c. Process monthly expense reports
  - d. Do all purchasing for Assessor's Office with Assessor's authorization and within budget allowances
  - e. Keep a general expenditure ledger, balance it with the auditor, and maintain a control for budget purposes
  - f. Assist the Assessor in the development of an annual budget
- 8. Process daily work reports receive work reports from staff required to file them; and compile daily, weekly, and monthly reports for the Assessor of work completed.
- 9. Pick up mail, open, sort, stamp date received, and route to appropriate personnel.
- 10. Perform other duties as assigned.

# **Desirable Training and Experience**

This position requires such training as may have been gained through graduation from high school and/or vocational school and office experience. Resourcefulness, tact, patience, courtesy, and ability to carry out instructions with a minimum of supervision is also desirable.

# **DOR Certification**

No certification by the Wisconsin Department of Revenue is required for this position.

# **POSITION: CLERK TYPIST**

#### Nature of Work

This position performs clerical work requiring advanced clerical skills. Work is typically varied and is performed under general supervision.

The work involves typing of letters, reports, and general typing involved in the routine operation of the Assessor's Office. Filing duties include filing property appraisal cards, personal property returns, and general correspondence. General clerical duties include maintaining a name and address file with cross-reference to real estate parcels and personal property accounts; preparing notices of changed assessment; making valuation changes in the assessment roll from the data cards; adding and balancing assessment rolls; and other related work as required.

# Desirable Knowledge, Abilities, and Skills

This position requires knowledge of modern office methods and procedures; knowledge of business English and spelling; ability to perform varied and difficult clerical tasks; ability to make arithmetic computations and to keep a variety of records; ability to meet the public and to get along well with others; ability to understand and carry out oral or written instructions; and accuracy, neatness, and dependability.

# **Desirable Training and Experience**

This position requires such training as may have been gained through graduation from high school and one year of office experience or an equivalent combination of training and experience.

# **DOR Certification**

No certification by the Wisconsin Department of Revenue is required for this position.

# **Summary**

While every taxing district may not require all of the positions previously described, the personnel that are needed should meet the qualifications as described for the position they will fill. This is important because the same work must be performed whether the municipality is a small one or a large one, and the same basic knowledge and skills are required.

#### Sources

Career Ladders Program, City of Madison, Assessment Division.

International Association of Assessing Officers. Improving Real Property Assessment, A Reference Manual. Chicago, Illinois, 1978.

# CHAPTER 4 THE ASSESSMENT CYCLE

# and Dates Governing Assessment

Each year the governing body selects the type of assessment that will be conducted for the current assessment year. While some assessor duties are carried out each and every year, other duties are dependent on the type of assessment being conducted for the municipality.

Assessments fall into two broad categories: maintenance and revaluation. Maintenance consists of copying the assessment roll from the previous year and updating values to the current level of assessment when changes warrant. Examples of changes include new construction, combining or splitting of parcels, remodeling, demolition, annexation and zoning changes, changes in classification, and any other occurrence that might affect value or the attributes of the parcel. These changes may, or may not, result in a change in value; nonetheless each of these requires the Property Record Card (PRC) to be updated. Reliable valuation depends on reliable data so ongoing maintenance and updating of information is a high priority responsibility for all assessors.

Sometimes maintenance is not enough to meet the requirements of fair and uniform assessments. At these times, a revaluation is needed. Revaluation refers to assessment of all parcels in the municipality. This is periodically necessary because economic conditions are constantly changing. The tasks required to accomplish revaluation are dependent on the condition of the PRC data. If the municipality hasn't conducted a revaluation in the past ten years or so; or if the property record card data is believed to have become significantly out of date; or when assessment values seem out of sync with the market; the assessor will have to effectively 'start over'. Revaluation is described in detail in Chapter 19, Revaluation.

Other situations arise that are less extreme. Maintenance is not enough, but the expense of a full revaluation isn't justified. Perhaps a full revaluation was conducted in the past five years and property record cards seem largely accurate, yet certain neighborhoods seem to be increasing or decreasing in value faster than others. Or perhaps the property record cards are reasonably reliable but the governing body wants exterior inspections conducted to ascertain what's happening in various neighborhoods or for some other compelling reason (for example, the effect of flood damage). Each of these situations requires a different work effort on the part of the assessor.

The assessor must also analyze sales that have occurred during the previous tax year. Each sale must be analyzed to determine it's suitability for inclusion in market sales analysis (when it meets the criteria of an arms-length transaction) and in sales/ratio analysis. Criteria for fielding sales is discussed more fully later in this chapter and in Chapter 14.

Table 4-1 summarizes the types of tasks associated with different levels of revaluation and those tasks associated with annual maintenance. The table is not an exhaustive list of all assessor responsibilities but serves as a starting point for planning activities for the tax cycle.

Administration of the property tax in Wisconsin requires cooperation between state and local government officials and among the various functional units within a municipality. Coordination is required due to myriad inter-dependant tasks and processes. The assessor must be familiar with the statutes and dates that govern the assessment process, as well as the property tax-related roles of various public officials and governmental units. Figure 4-1 in the second half of this chapter outlines the assessment cycle and the time frame for completion of each phase, along with statutory references.

.

# ANNUAL ASSESSOR REQUIREMENTS BY ASSESSMENT TYPE

	Full Revaluations	Exterior Revaluation	Interim Market Update	Annual Review/Maintenance
Appropriate when	PRC is outdated or inaccurate, <u>or</u> assessment uniformity is poor <u>or</u> full revaluation hasn't been done in 10 years <u>or</u> assessment uniformity is poor <u>or</u> reassessment is required per statute 70.75.	Most PRC information can be verified by exterior inspection and full revaluation completed within past 6-9 years	PRC is deemed reliable <u>and</u> full revaluation completed within past 5 years <u>and</u> assessment level shows unacceptable degree of variance in some neighborhoods or classes	PRC is deemed reliable <u>and</u> revaluation was completed within past 5 years <u>and</u> assessment level during previous assessment year is within acceptable parameters
Real Property affected	All property	All property	Changes identified in column A PLUS Analysis of problem strata identified from previous assessment year	Annexed properties Change in exemption status Demolitions & fire damage New construction Change in classification Parcels with ongoing construction Change in legal description Change in zoning
Land Study	On-site Inspection	On-site Inspection	As necessary	As necessary
Inspect Exterior	All Buildings	All Buildings	Buildings w/changes	Buildings w/changes
Inspect Interior	All Buildings	Buildings w/changes	Buildings w/changes	Buildings w/changes
Building Measurements	Measure all buildings	Measure or verify as needed	Measure or verify as needed	Measure or verify as needed
Photos	All primary buildings	As necessary	As necessary	As necessary
Sketch	All primary buildings	As necessary	As necessary	As necessary
Analyze neighborhoods, property types, trends	Required	Required	Required. Results determine whether assessment is full value or aggregate assessment level	Optional
Property Record Card (PRC)	Create new	Update/create new as needed	Update/create new as needed	Update/create new as needed
Review classifications	Required	Required	Required	Required
Validate usability of sales	Required	Required	Required	Required
Verify sales attributes	Required	Required	Required	Required
Parcels to be valued	All Parcels	All Parcels	Parcels with changes	Parcels with changes
Review / revalue properties	All Parcels	All Parcels	Parcels with changes	Parcels with changes
Assessment level	Full Value	Full Value	Aggregate assessment level or full value as appropriate	Aggregate Assessment
Mail Notice of Change in Assessmt	Only if assessment changes	Only if assessment changes	Only if assessment changes	Only if assessment changes
Discovery & assessment of Personal Property	Required	Required	Required	Required
Add omitted property to roll (Stat 70.44)	Required	Required	Required	Required
Correct errors in roll (Stat 70.43)	Required	Required	Required	Required
Hold open book / attend BOR	Required	Required	Required	Required

A change in color across a row indicates a change in the level of task work required compared to the preceeding assessment type

4-2 Revised 01/10

#### **WORK PROCEDURES FOR ASSESSORS**

# PREPARATION AND PRELIMINARY WORK (Prior to January 1)

#### **OBTAIN ASSESSMENT FORMS**

Prior to beginning the assessments, the assessor must obtain the appropriate forms. The forms used in the assessment process are prescribed by the Department of Revenue and are available from the county. Among the forms that must be acquired are the assessment roll, property record cards, statements of personal property, statements for property subject to occupational taxes, tax exemption reports, Municipal Assessment Report, and assessment notices.

The assessor must also have current copies of Volumes 1 and 2 of the Wisconsin Property Assessment Manual Series. Copies of the Manual are available from the Department of Revenue, Bureau of Assessment Practices.

#### MAIL OUT OR DISTRIBUTE APPROPRIATE REPORTING FORMS

After obtaining forms, the assessor distributes the statements of personal property, which are to be completed and returned by the taxpayer. The forms should be distributed well in advance of the due date so taxpayers have enough time to properly complete them. Completed forms received by the assessor should be verified for accuracy in content and checked for arithmetic and procedural errors. In cases where the forms are not returned, the assessor should attempt to obtain the data when performing the fieldwork. Any reporting forms, which appear to be questionable, should also be verified in the field.

# ACQUIRE AERIAL PHOTOS, SOIL SURVEYS, AND OTHER MAPS

The assessor needs a complete set of up-to-date maps showing each parcel of property to ensure that each is correctly described and that property is not omitted from assessment. Aerial photos and soil surveys are also needed for use in classifying and grading agricultural, swamp, and forestlands. Maps are generally available through the county, aerial photos can be obtained through the Agricultural Stabilization and Conservation Service (ASCS) or the State Department of Transportation, and soil surveys are available from the Soil Conservation Service. For additional sources of maps, refer to the Appendix.

#### **OBTAIN REAL ESTATE TRANSFER RETURNS**

Real estate transfer returns are confidential under Wisconsin Statute Section 77.265. The real estate transfer returns will be scanned and verified by the Department of Revenue and the images stored on disk. The original returns, after scanning, will be forwarded to the local assessors. The Bureau of Property Tax will send the assessors a listing of sales (data collection form) which corresponds to the scanned transfer returns. Upon receipt, the assessor posts the assessments and property classes on the data collection form and returns the completed form to the Supervisor of Equalization.

Transfer returns are valuable to the assessor for analyzing assessment equity, providing data on market value and economic trends, and for maintaining accurate legal descriptions. They notify the assessor that property has changed hands, indicate the price of the sale, provide a legal description of the property conveyed, and indicate the financing terms and conditions.

A review of the legal description contained on the transfer return will alert the assessor to land splits or parcels combined through the sale. Where a parcel's boundaries have been changed, it will be necessary to prepare a new legal description and to note any changes on the assessment maps and other property records.

A new parcel number must also be assigned. The real property lister assigns parcel numbers, and can also be contacted for assistance in preparing legal descriptions.

The assessor must verify the data contained on each transfer return. This is done to find out if the sale is an arm's-length transaction, learn the terms of the sale, determine whether the sale price included personal property, and learn if any other special circumstances affected the sale. Once the sales that are not arm's-length have been eliminated, the assessor can utilize the remaining data to perform sales analyses.

#### ANALYZE SALES DATA and-CONDUCT SALES RATIO STUDIES

The assessor must stratify and analyze sales, performing assessment/sales ratio studies. This procedure is described in detail in Chapter 14. This is done to determine the assessment level, and to check the equity of the assessments, both within classes (land vs. improvements, new improvements vs. old improvements, etc.), and between classes of property (residential vs. agricultural, etc.). Through analysis of the sales the assessor can determine whether inequities exist in the assessments of certain types of properties and correct any problems that are found. The assessment level must be determined to be sure that new construction is assessed at the same level as other property, and that there is equity between the assessments of real estate and personal property.

#### **OBTAIN COPIES OF BUILDING PERMITS**

To be continually aware of construction and major remodeling activities occurring in the municipality, it is important that the assessor receive copies of all building permits issued. The assessor should inspect each property on which a building permit has been issued, and update the records and assessment accordingly. Where construction or remodeling has not been completed by the January I assessment date, it should be noted on the property record card, and rechecked the next year for additional changes. Records should be kept of all building permits issued, and the information should be posted on the property record cards.

# **IDENTIFY ZONING CHANGES AND OTHER LAND USE FACTORS**

The assessor must be aware of planning, zoning, restrictive covenants, and other controls which affect land use, development, and value. The assessor must maintain a zoning map, and any changes occurring should be noted on the map and on the property record cards. Where sales indicate that zoning changes or other planning action such as proposal of a new highway, a freeze on building permits, a sewer moratorium, etc., are affecting property values in a given area, the assessments should be reviewed and adjusted accordingly.

# **OBTAIN MARKET, COST, AND INCOME DATA**

The law requires that property be valued from the best information that can be obtained. The assessor should contact realtors to obtain additional information on sales for use in the market approach, and collect property income and expense data for use in the income approach. Builders and contractors in the area should also be contacted for local construction costs. This data can be used to verify the cost schedules in Volume 2 and determine whether adjustments are warranted in the local modifier.

#### FORMULATE A PLAN FOR VIEWING PROPERTIES

Prior to beginning fieldwork, the assessor should develop a plan for viewing properties. In rural areas the assessor may wish to start with section one and proceed numerically assessing all sections; in platted areas it is probably best to start with one block and account for all property in the block before proceeding to the next block. The record cards and other data to be taken into the field should be organized in the order in which they will be used.

# FIELD WORK (June-April)

#### **REVIEW AGRICULTURAL CLASSIFICATION**

Because the use of agricultural parcels can change frequently, the assessor must review the classification of these parcels on an annual basis to determine whether land classified as agricultural in the prior year is still being used for agricultural purposes. This task is made easier if the assessor provides all property owners who had land classified as agricultural in the prior year with the Agricultural Use Value Information Request (Form PR-324). The form collects information on the use of forest and agricultural lands as of Jan 1 and requests that property owners return the completed form to the assessor's office no later than March 1.

The form is optional for property owners; the assessor cannot penalize the owner for failing to return the form. However, in the absence of a completed form, the assessor may <u>not</u> assume that the parcel is no longer agricultural. In these cases, the assessor must verify that the parcel is no longer being used for agricultural purposes before changing the classification.

#### **VIEW AND VALUE REAL ESTATE**

To achieve equity in the assessments it is essential that the assessor maintain current and complete records on every property in the municipality. A property record file (paper or electronic) must be created for each new parcel resulting from land splits, or new construction. Where demolitions or remodeling have occurred, the assessor must update the record cards and assessments. The data collected by the assessor should be sufficient to allow use of all three approaches to value, as deemed appropriate. Once the property has been appraised, there should be final review to ensure that it is relative to similar properties.

The trespass law entitles the assessor to enter a property once during an assessment cycle unless the property owner authorizes additional visits. There are conditions regarding the entering of property. For more complete information regarding those conditions, please refer to page 19-1 of this manual. If the property owner denies the assessor access to the property, the assessor must maintain a list of denied entries.

#### **VIEW AND VALUE PERSONAL PROPERTY**

Section 70.34, Stats., provides that "all articles of personal property shall, as far as practicable, be valued by the assessor upon actual view at their true cash value . . . ." Whenever possible, the assessor should view personal property, even though the owner may submit a statement of personal property. A physical inspection is performed to verify the information reported on the statement, and may disclose additional facts which cannot be found by simply reviewing a personal property statement. In addition, since personal property statements are not required from farmers or other firms or corporations whose personal property is not used for the production of income, it will be necessary to visit each such establishment to determine the amount and value of the personal property. The data contained on all of the personal property forms is later transferred to the assessor's personal property summary worksheet. The assessor should keep a record of all statements of personal property submitted, and where necessary, should follow-up on, or collect any forms which have not been returned in a timely manner.

# **OFFICE WORK**

#### **COMPLETE THE ASSESSMENT ROLL (March-April)**

After having reviewed the assessments in the field, and making any changes as necessary in the property records and assessments, the assessor completes the assessment roll. For real estate, the class code, acreage, and assessment for each parcel is entered in the real estate section of the assessment roll. The assessments

entered in the roll should match those shown on the property record cards. Personal property assessments are entered in the personal property section of the assessment roll in alphabetical order.

When completing the assessment roll, the assessor must correct any errors which have been found to exist from the previous assessment year. Property omitted from assessment in previous years (up to two years) shall also be entered in the assessment roll. The procedure for entering omitted property in the assessment roll is described in the Chapter 5 - Real Property Assessment-General.

Once the assessments have been completed, the assessor totals each page of the assessment roll and completes the Real Estate Assessment Roll Summary and the Personal Property Assessment Roll Summary.

# SEND OUT NOTICES OF CHANGED ASSESSMENT (April)

Once the assessments have been completed, the assessor is statutorily responsible for mailing assessment notices to property owners whose assessments have changed from the previous year's assessment. Section 70.365, Stats., provides that "when the assessor places a valuation of any taxable real property . . . and arrives at a different total than the assessment of it for the previous year, the assessor shall notify the person assessed . . . in writing. . . at least 15 days before the meeting of the Board of Review . . . (The notice) shall contain the amount of the changed assessment and the date of the meeting of the local Board of Review . . . "

(The notice) shall contain the amount of the increased assessment and the date of the meeting of the local Board of Review. . . ." The assessor must attach to the assessment roll a statement that the notices have been mailed as required under s. 70.365, Stats.

In addition, the assessor shall send a notice to a property owner who is being assessed for omitted property in any of the 2 next previous years or for the correction of an error for the previous year. The notice must be mailed regardless of the amount of increase. In addition to the changed assessment, the notice shall provide information regarding the property owner's appeal rights at the Board of Review, and the date, time and location of the Board of Review meeting (s).

# COMPLETE THE MUNICIPAL ASSESSMENT REPORT (May)

After completing the fieldwork, all statements of personal property are arranged in alphabetical order and the assessments are entered on the personal property summary worksheet booklet.

Assessors are to submit the Municipal Assessment Report electronically to the Department of Revenue by the second Monday of June.

# TURN ASSESSMENT ROLL OVER TO CLERK

(by 1st Monday of May, 1st Monday of April for County Assessors)

The assessment roll is to be completed and turned over to the local clerk by the first Monday in May. Before the Board of Review, the assessor completes and signs the Assessor's Affidavit, which is attached to the roll. Once the Assessor's Affidavit has been signed, the assessor cannot impeach the affidavit, and the assessor's value must be accepted as correct unless the testimony of sworn witnesses proves otherwise.

## ATTEND ALL HEARINGS BEFORE THE BOARD OF REVIEW

(During the 30-day period beginning on the 2<sup>nd</sup> Monday of May, beginning on the 2<sup>nd</sup> Monday of April for County Assessors)

Section 70.48, Stats., requires that the assessor or the assessor's authorized representative attend all hearings before the Board of Review, without order or subpoena, and under oath submit to examination and fully disclose to the Board information concerning the assessment in question. The assessor should be prepared to take all books, papers, records, etc. to the Board of Review meeting to explain how the assessments were derived. The assessor's role at the Board of Review meetings is described in Chapter 18.

### **NOTE: FOR NEW ASSESSORS**

It is recommended that new assessors, in the first year of performing assessments, limit themselves to placing new construction on the roll, deleting buildings removed, performing the personal property assessments, and completing the assessment roll and various reports previously discussed. Entering new construction on the assessment roll includes collecting data on each building constructed or remodeled since the previous January 1, completing a property record card, and estimating the value of the building using the same methods and procedures used by the previous assessor, if feasible. Adjustments may be required on those properties which the assessor feels are radically out of line; however, attempts to make extensive changes in the first year of assessing may not be the most practical policy.

If a new assessor, after evaluating the existing assessment situation in a municipality, feels that there are extensive inequities in the assessments, this fact should be brought to the attention of the local governing body. The Supervisor of Equalization for the district should also be contacted to help determine the best way to remedy the situation. In some cases, a complete revaluation of the municipality may be the only alternative. Chapter 19 discusses revaluation and the various alternatives available to a municipality considering revaluation.

Where it is not feasible to perform a revaluation or otherwise correct extensive inequities during the current assessment year, the new assessor may be hesitant to sign the assessment roll for that year. This is understandable since liability for all of the assessments rests with the assessor once the roll has been signed. Should the assessor refuse to sign the assessment roll, defense of those assessments then becomes the responsibility of the municipality, as determined by the courts in the case of Bass v. Fond du Lac County, 60 Wis. 516. For additional information on this, see Chapter 21

# Figure 4-1

# CALENDAR OF EVENTS\* PROPERTY ASSESSMENTS AND TAX LEVIES

PERIOD OR DATE	STATUTORY REFERENCE	SUBJECT	LAW OR COMMENT
Prior to January 1	70.01	Calendar year is basis of general property tax	"When so levied such taxes are a lien upon the property against which they are basis of general charged. That lien is superior to all other liens, and is effective as of January 1 in the year when the taxes are levied."
	70.05(1)	Necessity for assessor by election	"There shall be elected at the spring election one assessor for each taxation district not subject to assessment by a county assessor under s. 70.99 if election of the assessor is provided."
	70.05(1)	Assessor to be certified	"No person may assume the office of town, village, or city assessor unless certified by the department of revenue as qualified to perform the functions of the office of assessor."
	Art. IV Sec. 28	Oath required	"all officers (this includes assessors) shall before they enter upon the duties of their respective offices, take and subscribe an oath or affirmation"
	19.01	Form of oath	State of Wisconsin
			County of
			I, the undersigned, who have been elected (or appointed) to the office of, but have not yet entered upon the duties thereof, swear (or affirm) that I will support the constitution of the United States and the constitution of the state of Wisconsin and will faithfully discharge the duties of said office to the best of my ability. So help me God
			(Signature)
			Subscribed and sworn to before me this day of
			(Signature)
	60.31(1) & (3) 61.21 62.09(4)	When taken	This oath must be taken within five days after appointment in towns and villages or within ten days of appointment in cities. Elected assessors in towns, villages, and cities must take and file the oath within five days of June 1. The clerk of the taxation district is empowered to administer the oath.

<sup>\*</sup> This list of events is not all-inclusive but identifies significant primary deadlines and timeframes.

PERIOD OR DATE	STATUTORY REFERENCE	SUBJECT	LAW OR COMMENT
	73.03(2a) 70.32(1) 70.34	Assessor shall utilize and defer to the WPAM in conducting all facets of the assessment function including application of the law, complying with statutory and administrative rules and procedures; and applying appraisal/assessment techniques and practices that reflect industry standards.	"To prepare, have published and distribute to each property tax assessor and to others who so request assessment manuals [which] discuss and illustrate accepted assessment methods, techniques, and practices with a view to more nearly uniform and more consistent assessments of property at the local level. The manual shall be amended by the department from time to time to reflect advances in the science of assessment, court decisions concerning assessment practices, costs, and statistical and other information deemed valuable to local assessors by the department."
	70.32(1)	Assessor to obtain knowledge of real property values	"Real property shall be valued by the assessor in the manner specified in the Wisconsin property assessment manualfrom actual view or from the best information that the assessor can practicably obtain, at the full value which could ordinarily be obtained therefore at private sale.
Prior to January 1	70.34	of personal property	"personal property shall, as far as practicable, be valued at their true cash value in the manner specified in the Wisconsin property assessment manual."
	70.345	Uniformity between real and personal property	"The assessor shall exercise particular care so that personal property as a class on the assessment rolls bears the same relation to statutory value as real property as a class. To assist the assessor in determining the true relationship between real estate and personal property the department of revenue shall make available to local assessors information including figures indicating the relationship between personal property and real property on the last assessment rolls."
	70.10	When to make assessments	The assessor should begin work as soon as possible after June 1 or completion of the Board of Review, whichever is later, to assess all the real and personal property as of the close of January 1 each year.
(Usually held in November)	73.06(1)	Attend annual school for assessors sponsored by the Bureau of Property Tax	"The department of revenue shall annually at the time which in its judgment is best calculated to obtain the ends sought, call a meeting of all such local assessors for conference and instruction relative to their duties in the valuation and assessment of property."
	69.63	Receive sales transfer returns from Bureau of Property Tax for posting of assessed values	It shall be the duty of the department of revenue to collect from time to time statistics of recorded sales of real estate in each county and of the assessed valuation of the lands included in such sales."
	77.265	Confidentiality of sales transfer returns	Real Estate Transfer forms are privileged information.

PERIOD OR DATE	STATUTORY REFERENCE	SUBJECT	LAW OR COMMENT
	70.09(3)	Receive tax forms and necessary supplies from Local Government Services and other agencies	"(a) The department of revenue shall prescribe basic uniform forms of assessment rolls, tax rolls, tax bills, tax receipts, tax roll settlement sheets and all other forms required for the assessment and collection of general property taxes throughout the state, and shall furnish each county designee a sample of the uniform forms."
			"(c) If any county has reason to use forms for assessment and collection of taxes in addition to those prescribed under par. (a), the county real property lister and treasurer jointly may prescribe such additional forms for use in their county, upon approval of the department of revenue."
			"(d) Each county designee who requires the forms prescribed in pars. (a) and (c) shall procure them at county expense and shall furnish such forms to the assessors, clerks and treasurers of the taxation districts within the county, as needed in the discharge of their duties."
February 1	70.41(2)	Assessor to receive statement of property, subject to occupational	From:Grain elevator and warehouse operations
	70.42(2)	tax Manufacturing and Utility Assessment	Coal dock operators
	70.421(2)		Crude oil refinery operators
Prior to February 15	70.995(6)	Department of Revenue (Bureau of Property Tax) notifies local assessor what property will be assessed as manufacturing property	"Prior to February 15 of each year the department of revenue shall notify each municipal assessor of the manufacturing property within the taxation district that will be assessed by the department during the current assessment year."
January- April	70.32(2)	Assessor to enter values in assessment roll	"The assessor having fixed a value, shall enter the same opposite the proper tract or lot in the assessment roll, following the instruction prescribed therein."
	70.30	In the personal property assessment roll	"Every assessor shall ascertain and set down in separate columns prepared for that purpose on the assessment roll and opposite to the names of all persons assessed for personal property the number and value of the following named items of personal property assessed to such person, which shall constitute the assessed valuation of the several items of property therein described"

PERIOD OR DATE	STATUTORY REFERENCE	SUBJECT	LAW OR COMMENT
	70.43(2) 70.43(4)	Make corrections for errors of preceding year	"If the assessor discovers a palpable error in the assessment of a tract of real estate or an item of personal property that results in the tract or property having an inaccurate assessment for the preceding year, the assessor shall correct that error by adding to or subtracting from the assessment for the preceding year. The result shall be the true assessed value of the property for the preceding year. The assessor shall make a marginal note of the correction on that year's assessment roll. As soon as practicable, the assessor shall provide written notice of the correction to the person assessed. That notice shall include information regarding that person's appeal rights to the board of review."
	70.44(1) 70.44(3)	Assess property of 2 next previous omitted years	"Real or personal property omitted from assessment in any of the 2 next previous years unless previously reassessed for the same year or years, shall be entered once additionally for each previous year of such omission, designating each such additional entry as omitted for the year of omission and affixing a just valuation to each entry for a former year as the same should then have been assessed according to the assessor's best judgment, and taxes shall be apportioned, using the net tax rate as provided in s. 70.43, and collected on the tax roll for such entry. As soon as practicable, the assessor shall provide written notice concerning that person's appeal rights to the board of review to the owner of the property."
	70.32(2) 70.09(3)	Keep assessment records as work progresses	In other parts of this manual are shown accepted assessment methods, records, and record systems, etc. which are essential to a good assessment and an adequate defense.
	70.35(1)	Question owners of personal property on amount and value of taxable and property exempt under s. 70.11(39) or (39m)	"To determine the amount and value of any personal property for which any person, firm or corporation should be assessed, any assessor may examine such person or the managing agent or officer of any firm or corporation under oath as to all such items of personal property and the taxable value thereof as defined in section 70.34 if the property is taxable and the fair market value if the property is exempt under 70.11(39) or (39m)."
January- April	70.35(1) 70.35(2)	or distribute personal property returns	"In the alternative the assessor may require such person, firm or corporation to submit a return of such personal property and of the taxable value thereof. There shall be annexed the declaration of such person or of the managing agent or officer of such firm or corporation that the statements therein contained are true."
			"The return shall be made and all the information therein requested given by such person department of revenue which shall provide suitable schedules for such information bearing on value as the department deems necessary to enable the assessors to determine the true cash value of the taxable personal property, and of the personal property that is exempt under s. 70.11 (39) or (39m), that is owned or in the possession of such person on January 1 as provided in s. 70.10."

PERIOD OR DATE	STATUTORY REFERENCE	SUBJECT	LAW OR COMMENT
March 1	70.35(3)	When personal property returns are to be filed with the assessor	"Each return shall be filed with the assessor on or before March 1 of the year in which the assessment provided by s. 70.10 is made. The assessor, for good cause, may allow a reasonable extension of time for filing such return. All returns filed under this section shall be the confidential records of the assessor's office, except that the returns shall be available for use before the board of review as provided in this chapter. No return required under this section is controlling on the assessor in any respect in the assessment of any property."
	70.995(12)(a)(b)	Manufacturers Property forms	"The Department on or before March 1 . allow an extension to April 1."
	70.365	Mail notices of changed real property Assessments	"When the assessor assesses any taxable real property, or any improvements taxed as personal property under s. 77.84 (1), and arrives at a different total than the assessment of it for the previous year, the assessor shall notify the person assessed if the address of the person is known to the assessor, otherwise the occupant of the property. The notice shall be in writing and shall be sent by ordinary mail at least 15 days before the meeting of the board of review or before the meeting of the board of assessors in 1st class cities and in 2nd class cities that have a board of assessors under s. 70.075 and shall contain the amount of the changed assessment and the time, date and place of the meeting of the local board of review or of the board of assessors. However, if the assessment roll is not complete, the notice shall be sent by ordinary mail at least 15 days prior to the date to which the board of review has adjourned. The assessor shall attach to the assessment roll a statement that the notices required by this section have been mailed and failure to receive the notice shall not affect the validity of the changed assessment, the resulting changed tax, the procedures of the board of review or of the board of assessors or the enforcement of delinquent taxes by statutory means. The secretary of revenue shall by rule prescribe the form of the notice required under this section. The form shall include information notifying the taxpayer of the procedures to be used to object to the assessment."
First Monday in April	70.10	When assessment is to be completed	"Except in cities of the 1 <sup>st</sup> class and 2 <sup>nd</sup> class cities that have a board of assessors under s. 70.075, the assessment shall be finally completed before the first Monday in April."
	70.50	County assessor to deliver assessment rolls to municipal clerks	"On or before the first Monday in April, a county assessor under s. 70.99 shall deliver the completed assessment roll and all sworn statements and valuations of personal property to clerks of the towns, cities & villages in the county who shall file and preserve them in the clerk's office.
Second Monday of April	70.47(3)(a)	County Board of Review	"With respect to the assessment rolls of taxing districts prepared by a county assessor, the board of review as constituted under s. 70.99(10) shall schedule meetings in each taxing district on specific dates beginning with the 2 <sup>nd</sup> Monday of April."

PERIOD OR DATE	STATUTORY REFERENCE	SUBJECT	LAW OR COMMENT
April, May, June	70.995(8)(b)	Notification of full value manufacturing assessments to owners and to respective municipalities	"The department of revenue shall annually notify each manufacturer assessed under this section and the municipality in which the manufacturing property is located of the full value of all real and personal property owned by the manufacturer."
May, June, July, August	70.995(8)(c)(d)	Objection to manufacturing valuation to be filed with State Board of Assessors with-in 60 days of issuance of assessment	"All objections to the amount, valuation, taxability" "A municipality may file an objection with the state board of assessors to the amount, valuation, or taxability under this section or to the change from assessment under this section of a specific property having a situs in the municipality, whether or not the owner of the specific property in question has filed an objection. Objection shall be made on a form prescribed by the department and filed with the board within 60 days of the date of the issuance of the assessment in question."
On or before May 1	79.095	Report value of computers that are exempt	"Each municipality shall report to the department of revenue a) On or before May, the value of the computers that are exempt under s. 70.11(39) in each taxing jurisdiction for which the municipality assesses property."
May and on- going	70.995(8)(a)	The Board of Assessors to investigate manufacturing assessment objections and notify owners and municipality	"The state board of assessors shall investigate any objections filed under par. (c) or (d) The state board of assessors, after having made the investigation, shall notify the person assessed and the appropriate municipality of its determination by 1 <sup>st</sup> class mail."
May and ongoing	70.995(8)(a)	Manufacturing appeals from the Board of Assessors filed with the Tax Appeals Commission	"The person assessed or the municipality having been notified of the determination of the state board of assessors shall be deemed to have accepted such determination unless the person or municipality files a petition for review with the clerk of the tax appeals com-mission as provided in s. 73.01(5) and the rules of practice promulgated by the commission. If an assessment is reduced by the state board of assessors, the municipality affected may file an appeal seeking review of the reduction before the tax appeals commission even though the municipality did not file an objection to the assessment with the board."
May	73.03(5)	Mail the following reports to the supervisor of equalization	1. Municipal Assessment Report * (if Report can't be finished by May, an estimate should be provided)

4-13 Revised 12/10

PERIOD OR DATE	STATUTORY REFERENCE	SUBJECT	LAW OR COMMENT
May	70.45	Delivery of assessment roll to clerk for open examination	"When the assessment rolls have been completed in cities of the 1 <sup>st</sup> class, they shall be delivered to the commissioner of assessments, in all other cities to the city clerk, in villages to the village clerk and in towns to the town clerk. These officials shall have published a class 1 notice, if applicable, or posted notice under Chapter 985, in anticipation of the roll delivery as provided in Sec. 70.50, that on certain days, therein named, the assessment rolls will be open for examination by the taxable inhabitants, which notice may assign a day or days for each ward, where there are separate assessment rolls for wards, for the inspection of rolls. On examination, the commissioner of assessments, assessor or assessors may make changes that are necessary to perfect the assessment roll or rolls, and after the corrections are made the roll or rolls shall be submitted by the commissioner of assessments or clerk of the municipality to the board of review."
First Monday of May	70.50	Delivery of assessment roll to clerk	"Except in counties that have a county assessment system under s. 70.99 and in cities of the 1 <sup>st</sup> class and in 2 <sup>nd</sup> class cities that have a board of assessors under s. 70.075 the assessor shall, on or before the first Monday in May, deliver the completed assessment roll and all sworn statements and valuations of personal property to the clerk of the town, city or village, who shall file and preserve them in the clerk's office."
May	70.52	Clerk to examine roll and make necessary corrections	"Upon receiving assessment roll the said clerk shall carefully examine it. The clerk shall correct all double assessments, imperfect descriptions and other errors apparent upon the face of the roll, and strike off all parcels of real property not liable to taxation. The clerk shall add to the roll any parcel of real or personal property omitted by the assessors and immediately notify them thereof; and such assessors shall forthwith view and value the same and certify such valuation to said clerk, who shall enter it upon the roll, and such valuation shall be final. To enable such clerk to properly correct defective descriptions the clerk may request aid when necessary, from the county surveyor, whose fees for the services rendered shall be paid by the town, city or village."

PERIOD OR DATE	STATUTORY REFERENCE	SUBJECT	LAW OR COMMENT
	70.49(1)	Assessor to sign affidavit in assessment roll	"The assessors shall annex to the completed assessment roll, before the meeting of the board of review, their affidavits, to be made and certified substantially in the following form:
			County, ss. I,
May	70.365	Assessor to attach statement regarding notices of changed assessment	"The assessor shall attach to the assessment roll a statement that the notices required by this section have been mailed"
During the 30-day period beginning on the Second Monday of May	70.47(1)	Board of review: time and place of meeting	"The board of review shall meet annually at any time during the 30-day period beginning on the second Monday of May. In towns and villages the board shall meet at the town or village hall or some place designated by the town or village board. If there is no such hall, it shall meet at the clerk's office, or in towns at the place where the last annual town meeting was held. In cities the board shall meet at the council chamber or some place designated by the council and in cities of the first class in some place designated by the commissioner of assessments of such cities."
	70.47(3)	Board of review to receive assessment roll at first session	Shall receive the assessment roll and sworn statements from the clerk.
			Shall be in session at least 2 hours for taxpayers to appear and examine the assessment roll and other assessment data.
			If the assessment roll is not completed at the time of the first meeting, the board shall adjourn for the time necessary to complete the roll, and shall post a written notice on the outer door of the place of meeting stating the time to which the meeting is adjourned.
	70.47(3)(ag)	Assessor to attend first session of Board of review	The assessor shall be present at the first meeting of the board or review.

PERIOD OR DATE	STATUTORY REFERENCE	SUBJECT	LAW OR COMMENT
	70.48	Assessor to attend board of review	"The assessor or the assessor's authorized representative shall attend without order or subpoena all hearings before the board of review and under oath submit to examination and fully disclose to the board such information as the assessor may have touching the assessment and any other matters pertinent to the inquiry being made."
May	70.48	Clerk to make corrections ordered by board of review	"The clerk shall make all corrections to the assessment roll ordered by the board of review, including all changes in the valuation of real property. When any valuation of real property is changed the clerk shall enter the valuation fixed by the board in red ink in the proper class above the figures of the assessor, and the figures of the assessor shall be crossed out with red ink. The clerk shall also enter upon the assessment roll, in the proper place, the names of all persons found liable to taxation on personal property by the board of review, setting opposite such names respectively the aggregate valuation of such property as determined by the assessor, after deducting exemptions and making such corrections as the board has ordered. All changes in valuation of personal property made by the board of review shall be made in the same manner as changes in real estate."
May	70.47(12)	Board of Review to send notice of decision; clerk to prepare affidavit of mailing	"Prior to final adjournment, the board of review shall provide the objector by personal delivery or notice by mail, return receipt required, of the amount of the assessment as finalized by the board and an explanation of appeal rights and procedures Upon delivering or mailing the notice under this subsection, the clerk of the board of review shall prepare an affidavit specifying the date when that notice was delivered or mailed."
	70.53	Clerk to prepare aggregate statement of assessments	"Upon the correction of the assessment roll as provided in s. 70.52, the clerks shall prepare and, on or before the 2 <sup>nd</sup> Monday in June, transmit to the department of revenue a detailed statement of the aggregate of each of the several items of taxable property specified in s. 70.30, a detailed statement of each of the several classes of taxable real estate, entering land and improvements separately, as prescribed in s. 70.32(2), the aggregate of all taxable property by elementary and high school district and by vocational, technical and adult education district, and a detailed statement of the aggregate of each of the several items of exempt real property as specified by the department of revenue, entering land and improvements separately, and shall make available to the department of revenue at its request a copy of the corrected assessment roll from which the detailed statement is prepared. Failure to comply subjects the taxation district to the penalty provisions under s. 73.03(6).  The department of revenue shall review and correct the statement. Every county clerk shall, at the expense of the county, annually procure and furnish to each town, city and village clerk blanks for such statements, the form of which shall be prescribed by the department of revenue."

PERIOD OR DATE	STATUTORY REFERENCE	SUBJECT	LAW OR COMMENT
	70.65	Clerk to transcribe listings and valuations into tax rolls	"Annually the clerk of the taxation district shall prepare a tax roll. The clerk shall begin preparation of the tax roll at a time sufficient to permit timely delivery of the tax roll under s.74.03. The format of the tax roll shall be prescribed by the department of revenue under s. 70.09(3)."
After Board of Review	70.73(1m)	Discovery of palpable errors after Board of Review has adjourned	If a town, village or city clerk or treasurer discovers a palpable error, as described under s. 74.33 (1), in the assessment roll after the board of review has adjourned for the year under s. 70.47 (4), the clerk or treasurer shall correct the assessment roll before calculating the property taxes that are due on the property related to the error and notify the Department of Revenue of the correction under s. 74.41.
Second Monday of June	66.1105(6)(a)	Clerk & Assessor to submit TID Report	"The department of revenue may authorize allocation of tax increments only if the city clerk and assessor annually submit to the department all required information on or before the second Monday in June"
August 15	70.57(1)	Determination of full values of each county, city, village, and town of the state by Dept. of Revenue (Bureau of Property Tax)	"The department of revenue before August 15 of each year shall complete the valuation of the property of each county and taxation districts of the state. From all the sources of information accessible to it the department shall determine and assess by class the value of all property subject to general property taxation in each county and taxation district. It shall set down a list of all the counties and taxation districts, and opposite to the name of each county and taxation district, the valuation determined by the department, which shall be the full value according to its best judgment. There shall also be prepared a list of all the counties of the state, with opposite the name of each county the valuation determined, which shall be certified by the secretary of revenue as the assessment of the counties of the state made by the department, and be delivered to the department of administration.
August 15	70.57(1m)	Department of Revenue (Bureau of Property Tax) notifies each county and taxation district of its equalized value	"On August 15 the department of revenue shall notify each county and taxation district of its equalized value. The department of revenue shall make available to each taxation district a list of sales within the taxation district and shall indicate whether or not those sales were used or rejected in establishing equalized value. If insufficient residential and agricultural sales in a equalized taxation district require the department to use sales from other taxation districts in establishing value the department shall so notify the affected taxation district and, upon written request from that taxation district, shall make available to the taxation district the sales information from other taxation districts and other information used to establish the equalized value. Upon resolution by the governing body of a county or taxation district, the department shall review the equalized value established for the county or taxation district."
	70.575	Full value state assessment by Department of Revenue (Bureau of	"The department, not later than August 15 in each year, shall total the assessments of counties made by the department of revenue under section 70.57, and the

PERIOD OR DATE	STATUTORY REFERENCE	SUBJECT	LAW OR COMMENT
		Property Tax)	total shall be known as the state assessment and shall be the full market value of all general property of the state liable to state, county and local taxes in the then present year. The department shall enter upon its records such state assessment."
On or before 4 <sup>th</sup> Monday in August	70.60(1)	Apportionment of state tax to counties by department of administration	The department of administration shall compute the state tax chargeable against each county basing such computation upon the valuation of the taxable property of the county as determined by the department of revenue pursuant to s. 70.57. On or before the 4 <sup>th</sup> Monday of August in each year the department of administration shall certify to the county clerk of each county the amount of the taxes apportioned to and levied upon the county, and all special charges which the county clerk is required by law to make in any year to any such county to be collected with the state tax. The county clerk shall then charge to each county the whole amount of such taxes and charges, and the same shall be paid into the state treasury as provided by law."
15 days prior to annual county board meeting	73.06(5)	Department of Revenue (Bureau of Property Tax) makes separate report to county board in regard to relative value of property in each taxation district	"The department of revenue through its supervisor of equalization shall make a report to the county board of each county showing in detail the assessors to comply with the law, the relative assessed and full value of property in each taxation district, and all information and statistics that may be obtained. Such report shall be filed with the county clerk at least 15 days before the annual meeting of the county board."
Annual county board meeting	70.62(1)	Determination of county tax to be levied for the year	"The county board shall also, at such meeting, determine by resolution the amount of taxes to be levied in their county for the year.
10 days after county board meeting	70.63(1)	Apportionment of county and state taxes to towns, villages, and cities within the county	"The county clerk shall apportion the county tax, and the whole amount of state taxes and charges levied upon the county, as certified by the department of administration, among the towns, cities and villages of the county, according and in proportion to the valuation thereof as determined by the Department of Revenue. The county clerk shall carry out in the record book opposite the name of each in separate columns, the amount of state taxes and charges and the amount of county taxes so apportioned thereto, and the amount of all other special taxes or charges apportioned or ordered, or which the county clerk is required by law to make in any year to any town, city or village, to be collected with the annual taxes. The clerk shall certify to the clerk of, and charge to each town, city and village, except in cities of the 1st class, the amount of all such taxes so apportioned to and levied upon it, and shall, at the same time, file with the county treasurer a certified copy of the apportionment."

PERIOD OR DATE	STATUTORY REFERENCE	SUBJECT	LAW OR COMMENT
On or Before October 15	70.64(3)	Equalized Value appeals from county or taxation district	"To accomplish an appeal there shall be filed with the tax appeals commission on or before October 15 an appeal in writing setting forth:
			(a) That the county or taxation district, naming the same, appeals to the tax appeals commission from the assessment made by the department of revenue under s. 70.57, specifying the date of such assessment. (b) Whether the appeal is to obtain a review and redetermination of the assessment of all the taxation districts of the county or of particular districts only, therein specified. (c)Whether review and redetermination is desired as to real estate, or personal property, or both. (d) That the appeal has been authorized by an order or resolution of the county board or governing body of the taxation district in whose behalf the appeal is taken. (e) A plain and concise statement, without unnecessary repetition, of the facts constituting the grievance sought to be remedied upon appeal, which shall specifically allege in what respects the assessment in error.
			(f) The appeal shall be verified by a member of the governing body of the county or taxation district authorizing the appeal in the manner that pleadings in courts of record are verified. When 2 or more taxation districts join in taking such appeal the verification may be made by the proper officer of any one of them."
October and November	70.56(1)	Lost assessment roll and new assessment	"Whenever the assessment roll of any assessment district shall be lost or destroyed before the second Monday of October in any year and before the tax roll there from has been completed the assessor of such district shall immediately prepare a new roll and as soon thereafter as practicable make a new assessment of the property in the assessor's district. If the board of review for such district shall have adjourned without day before such new assessment is completed such board shall again meet at a time fixed by the clerk of the town, city or village, not later than the fourth Monday in October and like proceedings shall be had, as near as may be, in reference to such new assessment and assessment roll as in case of other assessments, and such clerk shall give notice of the time and place of such meeting of the board of review as is provided in s. 70.47(2). Such new assessment and assessment roll of such assessment district to all intents and purposes. In case the assessor shall fail to make such new assessment or the board of review shall fail to meet and review the same, or any assessment roll is lost or destroyed after the second Monday in October in any year and before the tax roll there from is completed, or both the assessment roll and tax roll are lost or destroyed, then the county clerk shall make out and deliver a tax roll in the manner and with like effect as provided ins. 70.71."

PERIOD OR DATE	STATUTORY REFERENCE	SUBJECT	LAW OR COMMENT
October and November	70.56 (2)	Lost tax roll	"Whenever a tax roll in any town, city or village shall be lost of destroyed before it has been returned by the treasurer of sheriff holding the same, a new roll shall be prepared in like manner as the first, and delivered to such treasurer or sheriff, who shall complete the collection of the taxes and return such new tax roll in the manner provided for the original tax roll."
November	69.62	County clerk to file statement of taxes and indebtedness with Department of Revenue	"The county clerk of each county shall, immediately upon the receipt from the department of revenue of the blanks and instructions necessary for carrying out the provisions of s. 69.61, by town, village and city officers, distribute the same to such officers at the expense of the county, and shall annually, on or before November 30, make out and transmit to the department of revenue, a statement in detail of all county taxes levied on taxable property in the county revenue levied during the preceding year, and the purposes for which the same were levied and expended. Any county clerk failing to make the statement herein provided for, and within the time above provided, shall be liable to the county for all damages caused by the delinquency."
November 1 and on-going	70.995(8)(e)	Bureau of Property Tax equated manufacturing assessment roll delivered to local clerk	"Upon completion of and review by the tax appeals commission and receipt of the statement of assessments required under s. 70.53, the department of revenue shall be responsible for equating all full-value manufacturing property assessments entered in the manufacturing property assessment roll to the general level of assessment of all other property within the individual taxation district. Thereafter, the manufacturing property assessment roll shall be delivered to the municipal clerk and annexed to the municipal assessment roll containing all other property."
December 1	79.10	Clerks to receive notification of tax credit from the Local Government Services	On or before December 1 of the year preceding the distribution under sub. $(7m)(a)$ , or before the department of revenue shall notify the clerk of each town, village and city of the amount to be distributed to it under sub. $(7m)(a)$ , on the following Monday in July. The anticipated receipt of such distribution shall not be taken into consideration in determining the tax rate of the municipality but shall be applied as tax credits."
December	70.73(1)	Correction of tax roll and assessment roll before delivery to treasurer	Whenever it shall be discovered by any town, village or city clerk or treasurer that any parcel of land has been erroneously described on the tax roll the clerk or treasurer shall correct such description [and when discovered] that personal property has been assessed to the wrong person, or two or more parcels of land belonging to different individuals or corporations have been erroneously assessed together on the tax roll, the clerk or treasurer shall notify the assessor and all parties interested, if residents of the county, by notice in writing to appear at the clerk's office at some time, not less than five days thereafter, to correct the assessment roll, at which time and place the assessment roll shall be corrected by entering the names of persons liable to assessment thereon, both as to real and personal property, describing each parcel of

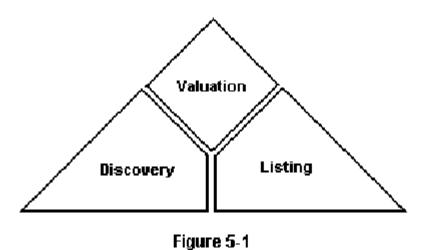
PERIOD OR DATE	STATUTORY REFERENCE	SUBJECT	LAW OR COMMENT
			land and giving its proper valuation to each parcel separately owned; but the valuation so given to separate tracts of real estate shall not together exceed nor be less than the valuation given to the same property when the several parcels were assessed together. Such valuation of parcels of land or correction of names of persons assessed with personal property may be made at any time before the tax roll shall be returned to the county treasurer for the year in which such tax is levied. Such valuation or correction of names, when so made, shall be held just and correct and be final and conclusive."
Third Monday of December or before	70.65(5), 74.03	Clerk to deliver tax roll to treasurer	"The clerk of the taxation district shall transfer the tax roll, prepared under s. 70.65, to the treasurer of the taxation district on or before the 3rd Monday in December."
December	70.73(3)	Correction of tax and assessment roll after delivery to treasurer	"When the assessment roll shall have been so corrected the clerk shall enter a marginal note on the roll stating when the correction was made by the assessor; and if the taxes shall have been extended against the property previously the clerk shall correct the tax roll in the same manner that the assessment roll was corrected, and extend against each tract the proper amount of tax to be collected."
	69.60	Clerk to file statement of taxes and indebtedness with county clerk	"The clerk of each town, city, and village shall annually, at the time required by law to deliver the tax roll to the town, city or village treasurer, make out and transmit to the county treasurer, on blanks furnished by the department of revenue, a statement showing the total a-mount of all taxes levied therein by said town, city or village for the current year."
December	69.61	and with Department of Revenue	"Annually, or before the 3rd Monday of December, a statement in detail of all taxes levied in each town, village and city during the year, shall be made and filed by the clerk thereof, with the department of revenue. Any such clerk failing to make the statement herein provided for, and within the time above provided, shall be liable to the town, village and city for all damages caused by the delinquency. The department of revenue shall prepare and furnish the blanks for such statement, as well as for the statement mentioned in s. 69.62."

# END OF ASSESSMENT YEAR

4-21 Revised 12/09

# CHAPTER 5 REAL PROPERTY ASSESSMENT-GENERAL

The assessment process consists of the three basic procedures of discovery, listing, and valuation as illustrated in the diagram below. Often the assessment process is thought of only in terms of valuation, but an assessment cannot even begin until it is known that certain assessable property exists (discovery) and it is made a matter of record (listing). Therefore, discovery and listing form the foundation upon which all assessed values rest.



## DISCOVERY OF REALTY

Property owners are not required by law to report their holdings to the assessor; therefore, the responsibility of discovering assessable real estate rests entirely with the assessor.

### **MAPPING**

Since land is the starting point for the discovery of real estate, maps and plats are indispensable to the assessor. It is not possible to properly assess a town, village, or city without accurate and up-to-date maps of all area within the taxing district. Maps aid in the location of property and show the size and shape of each parcel and other relevant features affecting value. In addition, they provide a documented, visual record of all real property while accounting for every square foot of property in the district.

The combined information of various types of maps greatly simplifies the job of the local assessor. There is a continual need for plat maps, road maps, topographic maps, soil maps, and aerial photos in locating, grading, and valuing land within the districts. Maps are of different types, and usually each map is better suited for one particular purpose than any other. Maps that are of use to the assessor are:

- 1. BASE MAPS have sufficient points of reference, such as township or section lines, and other selected physical features to allow the plotting of other pertinent data upon the map such as sales, ownership lines, etc.
- 2. CADASTRAL MAPS show the name of each property owner, shape and size of each parcel, location of roads, rivers, lakes, and farm sets or houses. Maps shown in commercially published plat books are cadastral maps.

5-1 Revised 12/04

- **3. CONTOUR MAPS** show the configuration of a surface by means of contour lines representing regular intervals of elevation.
- **4. PLAT MAPS** are of a specific area, such as subdivision, indicating the location and boundaries of individual properties.
- 5. SOIL ASSOCIATION MAPS show the general patterns of the soil throughout the county and are helpful in studying the soil of a county in general. These maps do not give a detailed analysis of each property. They are a useful tool if a detailed soil survey has not been completed. Each soil association contains several different soils arranged in a characteristic pattern. In most places the pattern is related to the nature of the soil materials and to the shape of the land surface.
- **6. SOIL SURVEY MAPS** describe the soil types, show their location on a map, and tell what their productivity will be under different kinds of management. These maps are an invaluable tool in the classification of agricultural land.
- 7. TAX MAPS show each separately owned parcel along with parcel numbers, acreages, lot and block numbers, subdivision names, dimensions, and street and road names.
- **8. TOPOGRAPHIC MAPS** show a graphic representation of selected man-made and natural features of a part of the earth's surface plotted to a definite scale. The distinguishing characteristic of a topographic map is a portrayal of the shape and elevation of the terrain. They show the location and shape of mountains, valleys and plains, the network of streams and rivers, and principal man-made works such as highways, railroads, etc.

For sources of maps, refer to the appendix at the end of this chapter.

The value of good maps cannot be over emphasized. The maps should be a coordinated system, prepared in accordance with certain standards. The purpose of this section is to outline the basic requirements and specifications for a tax mapping system that will aid the assessor in performing the assessments and preparing a complete, accurate, and equitable assessment roll.

### TAX MAPPING

A base tax mapping system is achieved by dividing the district into geographical areas following the established and recognized permanent boundary lines of the Rectangular Survey System, i.e., township and range lines, section and quarter section lines. The use of these permanent divisions in the organization of the mapping and parcel numbering system creates parcel numbers that are in themselves a partial legal description identifying the township, section, and quarter section of each parcel. Also, by using fixed survey boundaries, the map boundaries become permanent. The base maps must be prepared to show in full detail all property, both subdivided and metes and bounds, and they must be based on complete research of the county deed records relating to real property.

The following outlines the basic requirements, planning, preparation, and maintenance of tax maps on a county-wide basis. Individual municipalities or counties desiring more detailed information on mapping and aerial photography specifications, contracting for mapping services, equipment and personnel suggestions, and so forth, should contact the Department of Revenue, Office of Assessment Practices.

# **BASIC TAX MAP UNITS**

The standard map system recommended by the Department of Revenue contains the following units:

- 1. A COUNTY INDEX MAP showing the survey townships, township and range lines, and locations of cities and villages for the entire county (See Figure 5-2).
- 2. A TOWNSHIP INDEX MAP for each township area. These maps should be of sufficient scale to show all streets, railroads, lakes and rivers, as well as section lines and numbers. The map should show the area covered and page number of the detailed maps. City and school district boundaries may also be shown on these maps if desired (See Figure 5-3).

- **3. DETAILED TAX MAPS** these maps are prepared at the appropriate scales and coverage to show all property in the detail necessary to properly identify each parcel. Parcel numbers, acreages, lot and block numbers, subdivision names, dimensions, and street and road names are shown. These maps are to be prepared so as to be suitable for both office and field use (See Figure 5-4).
- **4. COUNTY SUBDIVISION INDEX** there should be an alphabetical subdivision index for all recorded subdivisions in the county. The index should list the map book and pages where located, and also recording information of such subdivision.
- **5. COUNTY CERTIFIED SURVEY INDEX** there should be an index for all certified surveys in the county. This index should list the map book and pages where located.

## PREPARATION OF MAPS

The installation of a standard map system requires the compiling and coordinating of all the existing survey and property data into the final maps so they will be as accurate as possible. The system for the preparation of the maps can be best accomplished by the following method:

# **Planning**

The first step is to analyze each area of the county to determine the scale at which it should be mapped. A county map should be marked to indicate the areas to be mapped at each scale. The following scales for maps are prescribed by the Department:

Map sheet size should be 15" by 20"

Map Scales: Suburban - 1" = 200' Urban - 1" = 100' Rural - 1" = 400'

This layout should be considered preliminary and may need revision as areas are actually mapped. A map drawn at too small a scale for the purpose it was intended will never be completely satisfactory.

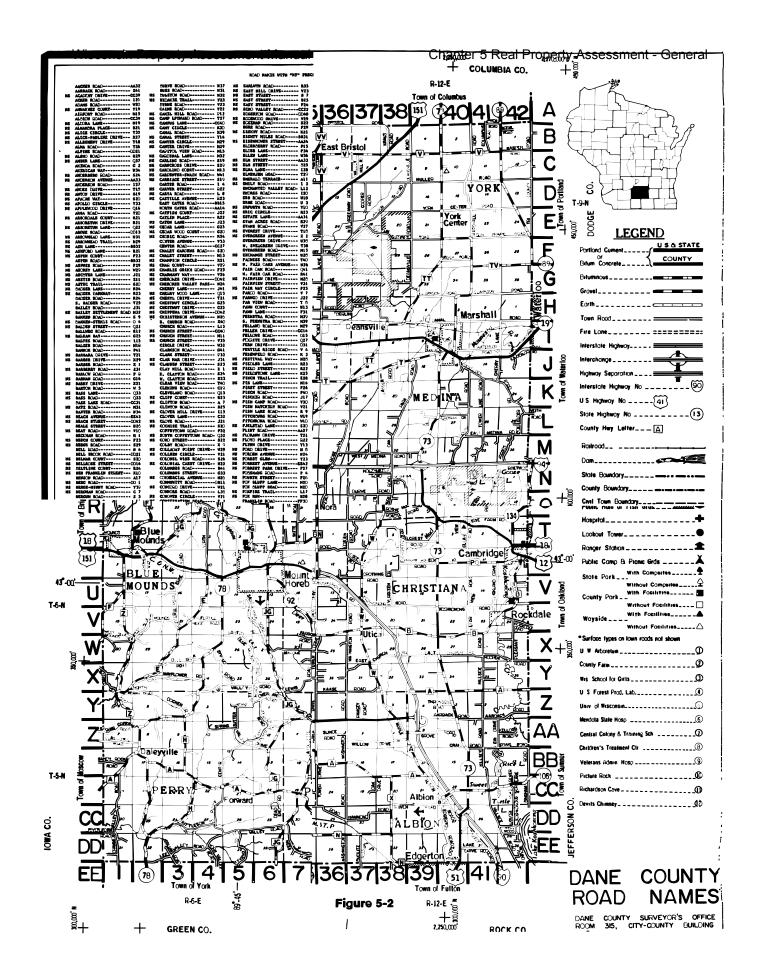
### Collection of Source Data

Under this step all descriptive data should be obtained. Some sources are: county highway maps, U.S. Geological Survey quadrangle maps, U.S. Public Land Survey maps, Department of Transportation county and township highway maps, recorded subdivision plats, plats of certified surveys, railroad right-of-way maps, and city, village, or commercial publications. One of the most important single sources of information for preparing base maps are current, enlarged aerial photographs. Aerial photographs are relatively inexpensive and should be available in every assessor's office. While aerial photos do not offer the same degree of precision as actual ground surveys, they readily provide data on parcel size, location, land use, and surface cover such as forest, etc.

# Information to be Shown on the Maps

As a minimum the maps should depict the following detail:

- 1. Each established parcel and its boundaries
- 2. Dimensions of the property
- 3. Acreage



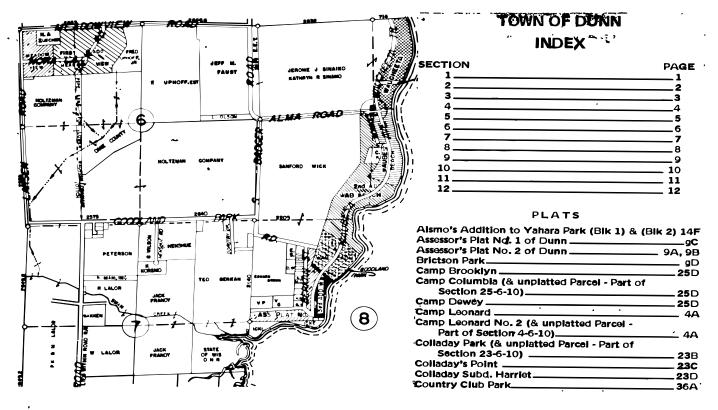


Figure 5-3

# TOWNSHIP OF DUNN

N.W. 1/4, S.W. 1/4, SECTION 16, T. 6 N. R. 10 E.

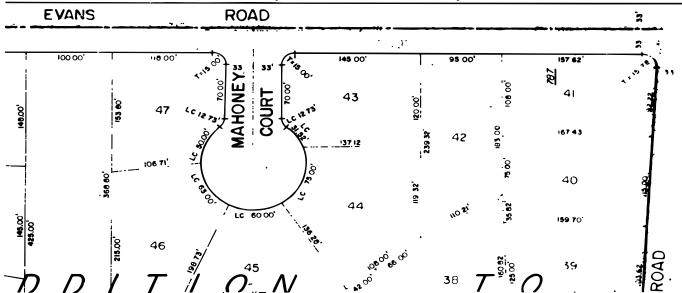


Figure 5-4

- 4. Parcel numbers
- 5. Name of subdivision; tract number; section, township, range number; lot and block number; government lot numbers
- 6. Title and page number
- 7. Streets, railroads, rivers, lakes, streams, and their names
- 8. Major utility lines, churches, schools, cemeteries, airports, government lands, etc.
- 9. Scale
- 10. North line
- 11. Adjoining page number references

# Layout of the Map

This step consists of carefully plotting at the proper scale all of the Rectangular Survey data. This is a difficult task as much of the data can be inaccurate and does not readily fit together; however, properly enlarged aerial photos are a great aid at this stage. It will be possible to trace the section corners and lines, streams, lakes, rivers, roads, railroads, and many property lines from aerials while checking against the available data for accuracy. Conflicts in property descriptions and boundaries should be noted for further research.

# **Parceling**

After the base layouts have been prepared as accurately as possible, parcel lines for metes and bounds descriptions should be platted and the acreage calculated. Each description from the assessment rolls must be checked and laid out to account for each parcel of land in the county. Parcel numbers can now be assigned by block and individual parcel, then recorded and applied to the assessment roll and property record cards.

# Checking

Upon completion, each map should be checked in every detail. Every word, figure, number, title, page number reference, and dimension should be carefully checked against the source data for accuracy and completeness. Maps needing correction are returned to the draftsman and re-checked after completion of the corrections.

# **Printing**

After all corrections have been made, copies of the maps should be made for the Supervisor of Equalization and the assessors throughout the county. The copies should be punched and bound with hard covers and screw posts. Each book should be assembled to cover a township and contain the following items:

- 1. County subdivision index
- 2. County index map
- 3. Township index map
- 4. Detailed tax maps at appropriate scales
- 5. Outside label indicating contents

# **FILING AND CARE OF MAPS**

Tax maps are official records of assessment data and are subject to constant use. County and city offices, title and abstract people, real estate brokers, surveyors, engineers, and taxpayers are interested in this information. Therefore, it is desirable that a set of maps be made accessible to the public at a place where they can use the maps without interfering with office work. The master maps should be used only to reproduce additional copies or when they are being brought up-to-date by the draftsman and should be stored in a fireproof location. The masters represent a considerable investment of time and money and if damaged, lost, or destroyed would seriously hamper the work of the assessor. It may be a good idea to have a copy of the master map put on microfilm or microfiche. The Department of Revenue makes available specifications for micro-film/fiche records and should be contacted for further information in this regard.

# **MAINTENANCE OF TAX MAPS**

Once installed, the tax maps and all other assessment records must be kept current. This requires constant vigilance on the part of the assessor and the real property lister. All types of assessment records soon become out-of-date and the original value and investment are lost unless all changes and corrections are made. It is desirable to make changes as they occur, but if time does not permit this, changes should be made at least once a year.

Maintenance consists of two general phases. The first phase consists of indicating new property boundaries where an owner in the selling of one or more parcels of property subdivides property or by the filing of recorded subdivisions. This phase would also include the cutting up of property and changes necessitated by new highways or by changes in highways or other public works.

The second phase of the maintenance is the constant correction and improvement of the maps from new and more accurate survey data. Surveys may be made for many purposes and whenever new surveys are made they supply basic information for the correction of the maps. Such survey information should be used and the map books corrected accordingly.

The first phase will necessitate the assigning of new parcel numbers, while the second phase will generally not change any parcel numbers, but improve the accuracy of the maps and may give a more complete and accurate description of the property on the master map. In many counties the real property lister maintains the maps on a regular basis; however, the assessor should still be involved in the process and report any changes and corrections to the real property lister so the maps can be updated accordingly.

The sources of data for maintenance are the following:

- 1. Recorded deeds
- 2. Recorded subdivisions
- 3. Recorded certified surveys and other recorded maps
- 4. Highway and road surveys, other government surveys, and miscellaneous types of surveys
- 5. Records of relocation and monumentation of section corners (s. 59.635(8), Stats.)

# **COMPUTER ASSISTED MAPPING**

In counties or municipalities with access to a computer, a computer assisted mapping system is a possibility. Through the use of a computer, all geographic information can be stored in a machine-readable (digital) database. The geographic information stored in the computer would include all data that is usually stored and used in map form. This information can then be used to actually produce maps.

A computer assisted mapping system allows large volumes of data to be easily stored and organized for ready reference. Printed reports can be produced as needed, and when maps are desired they can be rapidly and accurately prepared. When all geographic data is stored on a computer, the content of the maps is very flexible. The user can specify the type of map wanted, and the features to be included. The system makes it much easier to maintain current land data and maps.

When a complete set of tax maps is properly maintained, the assessor is provided with an accurate base for the assessment of property. These maps form the foundation for a permanent parcel numbering system and are essential for correct legal descriptions.

## **LEGAL DESCRIPTIONS**

It is important that every assessor have a thorough knowledge of the fundamentals involved in formulating and understanding legal descriptions. The purpose of a legal description is to establish a parcel's size and shape and to identify its location. Legal descriptions must be accurate, that is, they must describe the property intended. This is particularly important since real estate taxes represent a lien upon the property on which they are levied. *This lien is held against the legal description*.

## HISTORICAL BACKGROUND

The oldest method of describing property is by metes and bounds, which means literally the "measurement and boundaries" of a tract of land. A metes and bounds description defines a parcel by describing the courses (directions) and distances of its boundary lines. This system was originally used in surveying the original thirteen colonies as well as Maine, Vermont, West Virginia, Kentucky, Tennessee, Texas, and Hawaii. Because many of the original land grants in the United States were of irregular shape, it was considered sufficient if lands were described as bounded by natural or artificial features or monuments of the terrain, and if the names of adjacent property owners were given in the deeds. Rivers, lakes, rocks, trees, fences, ditches, posts, or any other identifying characteristics along the boundary of a property were used as monuments. While such descriptions were adequate at the time, they lacked permanency. Destruction or removal of monuments would make a resurvey of the property nearly impossible. This lack of permanency, combined with the failure of surveyors to make their survey notes a matter of public record, and the lack of uniformity in the surveying of large and irregular tracts of land gave rise to frequent boundary disputes and land litigation. It then became general practice to determine the lengths and directions of land boundaries by measurement with the link chain and surveyor's compass and to fix the corners with permanent monuments. Metes and bounds descriptions are still used today to describe parcels that are irregular in shape and cannot be located except by describing the courses and distances of their boundaries.

After the close of the American Revolution and the adoption of the Federal Constitution, much of the land in this country became the property of the federal government through trades, purchase, or treaty. The federal government found itself with enormous tracts of undeveloped and uninhabited land, with few natural characteristics suitable for use as monuments in metes and bounds descriptions; therefore, it became necessary to devise some standard system of describing land that would be permanent and also make it possible to readily locate parcels. To meet this need, a committee headed by Thomas Jefferson developed a plan for dividing the land into a series of rectangles which became known as the U.S. Rectangular Survey System and was first authorized by the Continental Congress in the Land Ordinance of 1785. The Land Act of 1796 followed and was the first law relative to land surveys passed under the Constitution. This act made radical changes in the methods of survey as originally conceived. Congress amended the Land Act in 1800 and again in 1805, and by that time, the system was firmly established. A number of general instructions were issued during the period from 1805 to 1855 to the government surveyors and the general instructions of 1851 to 1855 set the general pattern of present day surveys.

## THE RECTANGULAR SURVEY SYSTEM

Under the Rectangular Survey System it was necessary for the government surveyors to find an *initial point* from which a survey of a particular area could start. These points were established whenever necessary under special instructions prescribed by the Commissioner of the U.S. General Land Office. In selecting an initial point, it was important to ensure prominence and easy identification of that point; therefore, surveyors generally selected some substantial landmark, such as the mouth of a river, as an initial point. The location of the initial point was then fixed astronomically. This means that an instrument reading established its position, which is based on observation of heavenly bodies, such as the sun, moon, or planets. The instrument reading was expressed in degrees, minutes, and seconds north or south of the equator and east or west of the Meridian of Greenwich.

After the initial point was established, a true meridian was run through that point, either north or south, or in both directions, as conditions required. A **true meridian** is a due north-south line, extending from the North Pole to the South Pole. A meridian that passes through an initial point are designated the principal meridian for that particular state or area. As additional areas were surveyed by the government, additional principal meridians were established. There are 35 principal meridians in the United States, and these meridians have been either named or numbered. The Fourth Principal Meridian, which lies about 50 miles west of Madison, controls descriptions of land in Wisconsin and is fixed astronomically at 90 degrees, 25 minutes, and 42.5 seconds west of the Meridian of Greenwich.

Once the principal meridian for a particular area was fixed, the surveyors then extended a due east and west line from the initial point at right angles to the meridian. This line was then designated as the **base line** for that particular area. As new areas were surveyed, additional base lines were established, or in some cases, an existing base line was extended to form the base line for the new area to be surveyed. There are 32 base lines in the country. The base line established for the Fourth Principal Meridian is fixed astronomically at 42 degrees, 30 minutes north of the equator and is the boundary line separating Wisconsin and Illinois.

After the principal meridian and base line were established, it was then possible to use the point of intersection of the principal meridian and base line as the starting point for all surveys in that area. The initial point, then, represents the point from which the lines of the public surveys are extended.

In surveying the principal meridian and base line, permanent quarter section and section corners were established and monumented on each line at intervals of 40 chains (1/2 mile) and regular township corners were placed at intervals of 480 chains (6 miles). These corners are referred to as **standard corners**.

In performing the survey, government surveyors used the chain, which is four rods, or 66 feet in length. Independent linear measurements were taken either by two sets of chain men, or when this was not possible, by the duplication of each measurement by one set of chain men. Whenever a survey was performed, there were errors in measurement caused by such factors as curvature of the earth, surveying over a rough terrain, or measuring up or down a slope. To ensure the accuracy of the survey, allowable limits of error were established. When the discrepancy between two sets of measurements taken in the prescribed manner exceeded 20 links (13 feet) per mile, it was required that the line be remeasured to reduce the difference. The corners were then set at the mean distance. When successive independent tests of alignment, as determined by astronomical observations, indicated that the line had departed from the true meridian by more than three minutes, it was required that the necessary correction be made to reduce the angle of the error.

Next, **standard parallels**, which are also called "correction lines" were extended east and west, parallel to the base line, following the same procedure used in running the base line (see Figure 5-5). In Wisconsin, the first four standard parallels were run at intervals of 60 miles and the fifth standard parallel was run 36 miles north of the fourth standard parallel. A definite 24-mile spacing of these lines was adopted in 1855; however, in many of the early surveys they were not placed at regular intervals. The survey of Wisconsin began in 1831, which accounts for the irregular spacing of Wisconsin's correction lines.

Once the standard parallels were established, **range lines** were then extended north from the standard township corners that were established at six-mile intervals along the base line and standard parallels (see Figure 5-6). These lines run true north, and as such, they converge progressing north, due to the curvature of the earth. Because of this convergence, when a range line was extended from a standard township corner, it did not intercept the next standard corner to the north. To compensate for this, instead of running a range line continuously due north, allowing the convergence to progressively increase, the range lines were terminated at the points of their intersection with the standard parallels. At this point of intersection a **closing corner** (also called a correction corner) was established (see Figure 5-7). The next segment of the range line was then run true north from the standard township corner that it would have theoretically intercepted had there been no convergence. As a result, range lines are broken lines, each segment being theoretically 60 miles long, except between the 4th and 5th standard parallels where they would be 36 miles long. The spaces between range lines are called ranges, and are described as east or west of the principal meridian and are consecutively numbered from that line.

Figure 5-5

2nd Standard Parallel North

State of Wisconsin

1st Standard Parallel North

1st Standard Parallel North

Base Line

State of Illinois

Figure 5-6

2nd Standard Parallel North

Range Lines

NACIDAN

Initial Point

Base Line

Figure 5-6

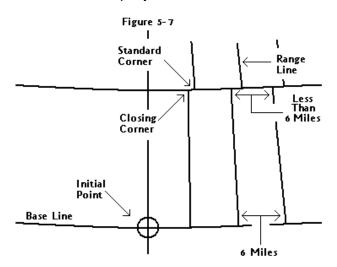
2nd Standard Parallel North

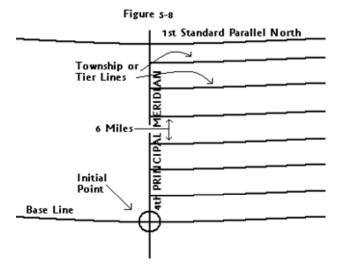
Range Lines

NACIDAN

Base Line

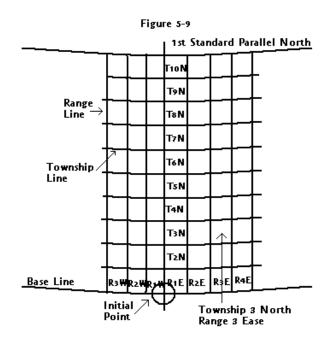
6 Miles





Next, **township lines** were extended east and west off the Fourth Principal Meridian at six-mile intervals, parallel with the base line (see Figure 5-8). The spaces between these lines are known as **tiers**, and they are numbered consecutively from the base line, and described as being north or south of the base line. Usually, for purposes of description, the word township is substituted for "tier".

The six-mile square tracts created by the range lines and township lines are known as **congressional townships.** A congressional township is not to be confused with a **civil township**, which is the unit of local government that governs a town. The number of its tier and range, and the name of the principal meridian designate a congressional township. For example, T 3 N, R 3 E, (read township three north, range three east) designates a township in the third tier north of the base line and the third range east of the principal meridian. If this township were located in Wisconsin, its description would be referenced to the initial point of the Fourth Principal Meridian and would be completely described as T 3 N, R 3 E of the Fourth Principal Meridian (see Figure 5-9).



Congressional townships contain as near as possible 23,040 acres and are further subdivided into thirty-six tracts called sections (see Figure 5-10). **Sections** contain as near as possible 640 acres. The thirty-six sections into which a township is subdivided are numbered, beginning with number one at the northeast corner of the township and proceeding west to number six, dropping south to number 7 and then proceeding east to number twelve, and so on until they number to thirty six in the southeast corner (see Figure 5-11). A section is legally described by giving its number, tier, range, and name of the principal meridian.

Figure 5-10
Sections of Townships

T6N

T5N

T4N

T3N

T2N

T1N

T1N

R1E R2E R3E Base Line

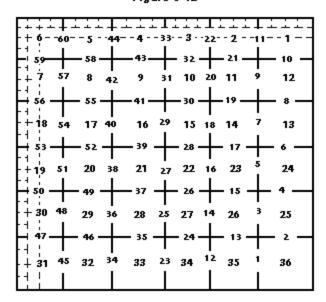
Township Section Numbering Ó 

Figure 5-11

In subdividing townships into sections, the south and east boundaries of the township were the governing lines. The subdivisional survey was begun on the south boundary of the township at the section corner between sections 35 and 36. The line between sections 35 and 36 was run in a northerly direction, parallel to the east boundary of the township, with the quarter-section corner between sections 35 and 36 being set at 40 chains (1/2 mile), and the section corner common to sections 25, 26, 35, and 36, set at 80 chains (1 mile). From this corner a line was run eastward on a course calculated to be parallel with the south boundary of section 36 and a temporary quarter section corner was set at 40 chains. If this line intersected the east boundary of the township exactly at the corner of sections 25 and 36, it was marked and established as the true line. If the linear error of closure was within the allowable limits, the temporary quarter-section was made permanent by shifting it to a position midway between adjacent section corners. The limit of error for closure of a section is 66 feet. This process was repeated for the sections along the eastern side of the township until the western boundary of section one was established. Then the survey continued from the southern boundary of the township between sections 34 and 35 and progressed north in the same manner as described. This process was repeated for the remaining sections in the order shown in Figure 5-12.

5-12

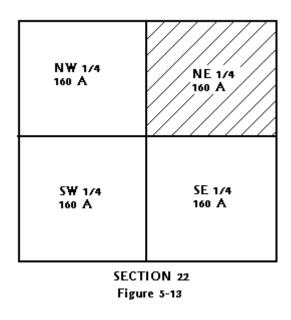
Figure 5-12

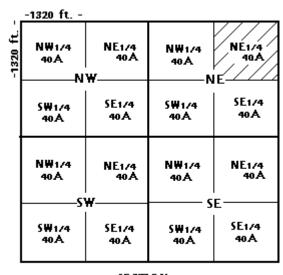


Due to the curvature of the earth and errors of measurement, all sections cannot contain exactly 640 acres. To compensate for this discrepancy, and still have as many uniform sections of 640 acres as possible, any excess or shortage occurring in the measurements from south to north was placed in the northern portion of those sections bordering the north line of the township, and any excess or shortage occurring in the east to west measurements was added to or deducted from the row of sections at the west side of the township. Because these sections contain an irregular number of acres, they are known as "fractional sections". A township will generally contain 25 full sections and 11 fractional sections. The 11 fractional sections are sections 1 through 6 along the north side of the township and sections 7, 18, 19, 30, and 31 along the west side of the township.

The surveys discussed to this point were all performed by United States Surveyors; however, the further subdivision of sections into quarter sections and quarter-quarter sections was generally performed by surveyors in private practice. The **quarter section**, or 160-acre unit, was the most common subdivision. Quarter sections are designated as northeast, northwest, southwest, and southeast quarters of the section, in the order named; thus, each quarter section is uniquely described by denoting its direction from the center of the section. In describing the northeast quarter of Section 22, for example, its description becomes NE 1/4, Sec. 22, T 7 N, R 9 E of the Fourth Principal Meridian (see Figure 5-13). The lines that divide a section into quarters are sometimes referred to as quarter lines.

The further division of each quarter section into **quarter-quarter sections** of 40 acres each creates the most basic unit of land measurement and description reference in the rectangular survey system of land description. Each forty is indicated by its direction from the center of the quarter section, in the same order as the quarter sections, beginning with the northeast quarter of the northeast quarter of the section. In describing the crosshatched forty in Figure 5-14, the description now becomes NE 1/4 of the NE 1/4, Sec. 22, T 7 N, R 9 E of the Fourth Principal Meridian. The lines that divide quarter sections into quarter-quarter sections are sometimes referred to as 1/16 lines.



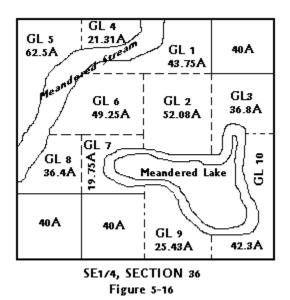


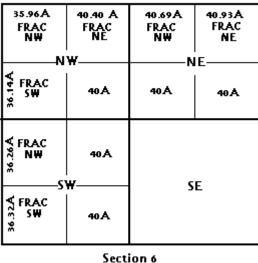
SECTION 22 Figure 5-14

Fractional sections (sections 1 through 6, 7, 18, 19, 30, and 31) may contain more or less than 640 acres; their subdivision is treated somewhat differently than the subdivision of a standard section. For sections 1 through 6, each section is surveyed to make 320 acres in the south half. The north half is then divided so that the south half of the northeast quarter and the south half of the northwest quarter will each contain 80 acres. The remaining strip of land along the north side of the section is then divided into four fractional forties, the acreage of each always being 40 acres, more or less.

In fractional sections 6, 7, 18, 19, 30, and 31, the procedure is much the same except that the surplus or deficit acreage is placed in the west half of the section along the west line of the township and divided in the same manner as though it were along the north line of the township. Section 6, lying in the extreme northwest corner of the township would, therefore, contain fractional forties both along the north side and the west side. The fractional forties of fractional section 6 are illustrated in Figure 5-15.

On township maps, lands bordering on streams and bodies of water will be seen designated as government lots. In these government lots the water line of the stream or body of water has been meandered in the original government survey and the exact acreage of the lot to the water line set down. In the process of subdivision, the regular section lines are run to an intersection with the mean high-water mark of such a body of water, at which intersection corners called meander corners are established.





Section 6 Figure 5-15

The traverse, which is run between meander corners, approximately following the margin of a permanent body of water is called a **meander line**, and the process of establishing such lines is called **meandering**. Meander lines are not ownership boundaries, but are lines run for the purpose of locating water boundaries approximately. Although the official plats show fractional lots as bounded in part by meander lines, ownership does not stop at such boundaries. Meander lines are run in surveying fractional portions of the public lands bordering on navigable waters to determine the quantity of land in the fraction. The acreages of government lots are listed on the section map, and the government lot number given to that parcel of land is the legal description of that parcel. Figure 5-16 illustrates meandered government lots.

While the Rectangular Survey System may seem confusing, it's a matter of knowing the portion of a section and the township and range designated from the Principal Meridian and Base Line to locate a specific property. Take, for example, the description "The NE 1/4 of the SE 1/4 of the SW 1/4 of Section 22, T 7 N, R 9 E of the Fourth Principal Meridian." It is important to remember that the first unit of land mentioned (in this case the NE 1/4) is the property of primary interest, all subsequent quarter sections described relate only to the divisions necessary to locate the property. The key to locating the property described above is to read the description backwards, progressively narrowing its location first by section, then quarter section, etc. Figure 5-17 demonstrates this procedure.

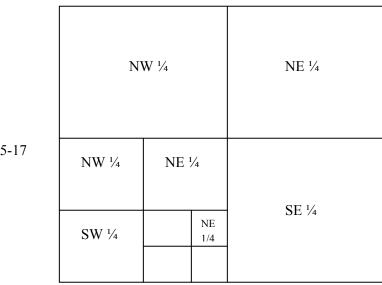


Fig. 5-17

5-15 R. EFF 1/09

There are many possibilities of land division and resulting descriptions see Figure 5-18 for some examples.

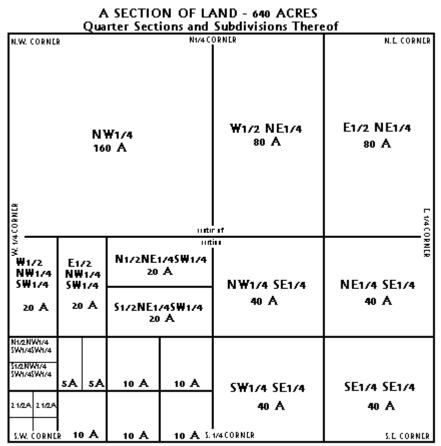


Figure 5-18

## METES AND BOUNDS DESCRIPTIONS

Metes and bounds descriptions are used to describe parcels that are irregular in shape and cannot be located with certainty except by description of their boundaries. In describing property by metes and bounds, it is important that the description begin at some known point that can be readily identified and relocated with certainty; it must give the direction, known as the course or bearing, and the distance of each boundary line; and it must follow the outer boundaries of the parcel until returning to the point of beginning. If the boundary of the parcel follows a prominent feature such as a river or stream, this should be stated in the description. The area or size of the parcel should also be stated.

A **known point** is any point that has a definite location which surveyors can locate with certainty. It is given at the beginning of a metes and bounds description so surveyors can locate that point and then proceed to the location of the parcel based upon the description given. Typical known points for rural land descriptions are section corners or quarter corners. The typical known points for platted areas are lot corners. Corners are permanently recorded and can readily be relocated if obliterated; therefore, when used as the known point in a description, they can help to make it more permanent and eliminate uncertainty concerning a parcel's boundaries.

The **point of beginning** is where the description of the parcel itself begins. The point of beginning is established in relation to the known point and should be completely described so a surveyor, having located the known point, can readily identify the point of beginning.

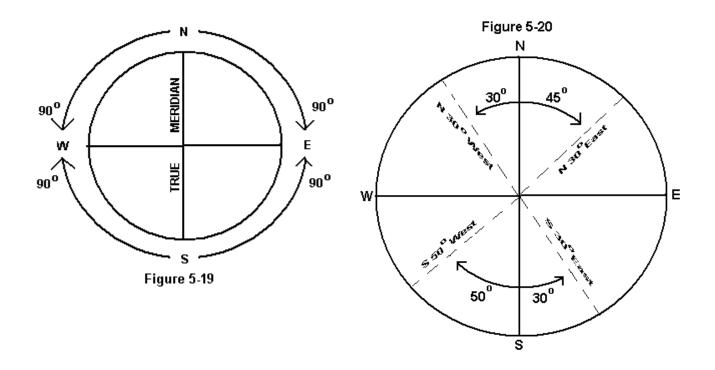
The **course or bearing** of each boundary line indicates the direction that the line runs from a given point. Boundary lines do not always run due north and south or due east and west, therefore the bearing is expressed by its angular relationship to each reference point and is given in the number of degrees, minutes, and seconds the boundary line varies to the east or west of a due north and south line. A circle is composed of 360 degrees, each degree is made up of 60 minutes, and each minute is com-posed of 60 seconds. A true north-south line (meridian) and a true east-west line divide a circle into four equal quadrants, each of which contain 90 degrees (see Figure 5-19). The bearing of a line is indicated by the quadrant in which the line falls and the acute angle (lying between 0 and 90 degrees) which the line makes with the north-south meridian in that quadrant as illustrated in Figure 5-20. For example, a line with a course of north 30 degrees West would lie in the northwest quadrant and would be 30 degrees west of the north-south meridian.

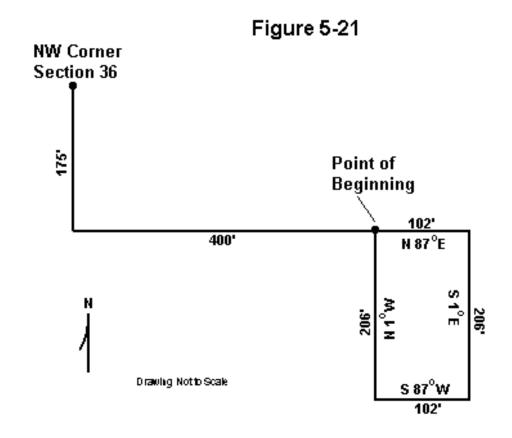
The distance of each boundary is given in linear measurements such as rods, chains, feet, and inches. Surveyors today generally give distances in feet; however, older descriptions can still be found which give distances in chains, links, rods, or furlongs. Some of the more commonly used measurements are as follows:

1 mile = 8 furlongs; 80 chains; 320 rods; 5,280 feet 1 furlong = 1/8 mile; 10 chains; 40 rods; 660 feet 1 chain = 4 rods; 66 feet; 100 links 1 rod = 25 links; 16 - 1/2 feet 1 link = 1/100 chain; 7.92 inches

The following is a typical metes and bounds description that meets all of the above described criteria. It describes a nearly rectangular parcel measuring approximately 100 feet by 200 feet (Figure 5-21). The description begins at a section corner (the known point) and the first two distances are given to tie the parcel description into that known point so surveyors can locate it in later surveys.

A parcel of land in Section 36, T 7 N, R 9 E, Dane County, Wisconsin, more particularly described as follows: Commencing at the northwest corner of said section, thence southerly along the west line of said section 175 feet; thence east 400 feet to the point of beginning of this description; thence north 87° east, 102 feet; thence south 1 east, 206 feet; thence south 87° west, 102 feet, thence north 1° west, 206 feet to the point of beginning.





When a parcel of land borders on a lake, river, stream, highway etc., it is common for the description to be abbreviated by referencing known lines such as the centerline of a highway, or the irregular boundary of a body of water. Descriptions of land along public highways are generally interpreted to extend to the center of the highway unless the description specifically states otherwise.

For parcels abutting streams or rivers, the description is usually interpreted to mean that the boundary line is at the thread of the stream. The thread of a stream is the line midway between the two shorelines when the water is in its natural stage. In locating the thread of a stream, no account is taken of the main channel or current. For navigable lakes the boundary line extends to the edge of the lake, since the state is considered to hold title to the submerged portion. The following is an example of a description that uses a highway and creek as boundaries in describing a parcel of land.

"Commencing at a point on the highway between the City of Stevens and Eisen, which point is 250 feet west of the northeast corner of Section 30, Town 29 North, Range 4 East, thence along highway in a southwesterly direction 400 feet to the creek, thence southerly along the creek 275 feet, thence northeasterly parallel with the highway a distance of 400 feet, thence northerly 275 feet to the place of beginning."

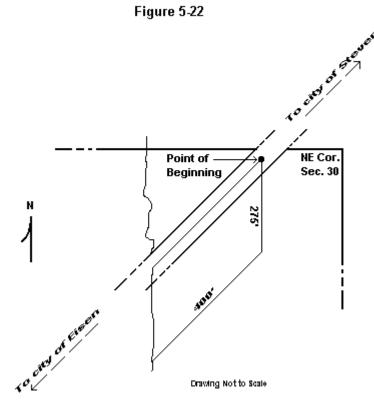
The description is illustrated in Figure 5-22.

In order to understand and work with metes and bounds descriptions, the user must be familiar with the various terms used in descriptions, the measurements for both distance and area, and the dimension of the usual subdivision of a section. The appendix to this chapter contains definitions; information for computing area and acreage of parcels; and a listing of abbreviations used in condensing descriptions; all of which will aid the user in preparing, sketching, and computing the area of metes and bounds descriptions.

To prepare a metes and bounds description, it is essential to know how to correctly measure bearings. In Figures 5-23 and 5-24 assume that line NS (north-south line) represents a true meridian. In order to determine the bearings of lines OA and OB, the base of a protractor must rest on the north-south line with the curved side of the protractor facing east (see Figure 5-23); for lines OC and OD the base of the protractor again rests on line NS, but the curved side faces west (see Figure 5-24).

5-19 R EFF 1/09

Wisconsin Pro ssment - General



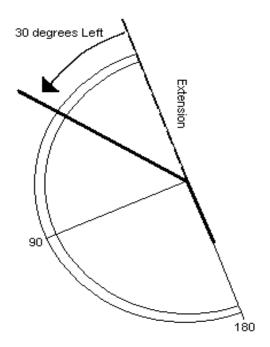


Figure 5-25

Remember that each bearing angle is acute, lying between 0 and 90 degrees, and is measured in terms of the angle it forms with line NS. The line OA is in the northeast quadrant and forms an angle of 75 degrees with line NS. The bearing of the line is read as north 75 degrees east and is written N 75° E. The bearings of lines OB, OC, and OD are respectively: S 30° E, S 86 W, and N 45° W. If the direction of the line is parallel with the meridian and north, it is written as N 0° or due north; if perpendicular to the meridian and east, it is written as N 90° E or due east.

In preparing a map of a metes and bounds description it is helpful to keep in mind that when reading compass bearings, the primary direction is always the first direction given, the secondary direction is always the last direction given, and the angle given moves from the first direction to the second direction through the given angle. Always remember to place the base of the protractor north and south to measure the degrees to the east or to the west of the north and south meridian. This practice ensures greater uniformity and avoids confusion that would result if some courses were measured north or south of an east and west true line.

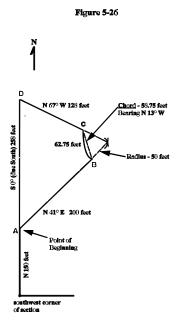
The only exception to the above rule is when the description calls for the angle to be measured from an extension (prolongation) of the preceding line in the description; for example, "thence north 30 degrees to the left of an extension of the last described line". In such a case, draw a dotted extension of the last described line; lay the protractor so that its center point rests at the end of the last described line, and the base line of the protractor rests exactly on the line and the dotted extension. Then count off 30 degrees to the left, place a pencil dot and connect it with the end of the last described line (see Figure 5-25).

Frequently metes and bounds descriptions will describe a curved line and will therefore make reference to arcs and chords. The following is such a description with instructions for drawing a sketch of the tract of land described.

"Commencing at a point on the west line of said quarter section 150 feet north of the southwest corner of said quarter section; thence north 41 degrees east 200 feet to the point of a curve whose arc is 63 feet, having a radius of 50 feet lying to the east and a chord bearing north 14 degrees west 57 feet; thence north 67 degrees west 125 feet to a point on the west line of said quarter section; thence south 0 degrees (due south) on said west line 263 feet to the point of beginning."

Before sketching the description, the scale to be used must be determined. The scale will be dependent upon the size of the parcel described, and the size of the paper on which it is to be sketched. For the purposes of this example, a scale of 1" = 100' will be used. The general direction, which the tract will extend, must also be found so it can be determined whether to begin the sketch at the top of the page or at the bottom of the page. In reviewing the above description, it can be seen that the parcel lies north and east of the point of beginning, so the sketch will begin at the bottom left of the page.

To draw this description (see Figure 5-26), it must be considered one boundary at a time. Since the description begins at a point on the west line of the quarter section, 150 feet north of the southwest corner, first draw a part of the south quarter section line, and then draw part of the west quarter section line. Next proceed along the west section line 1 1/2 inches (representing 150 feet) north of the south quarter section line to the point of beginning (point A).



The next part of the description, "thence north 41 degrees east 200 feet" is actually the beginning of the land to be described. The information given prior to this was necessary in order to locate the tract. To continue, place a protractor with the rounded portion facing east so that its base line is due north and south with the center of the base line on the point of beginning. Then measure off 41 degrees to the east and make a mark to indicate the direction of the course. Now, with a ruler, draw a line from the point of beginning a distance representing 200 feet toward that mark.

The description then proceeds along "a curve whose arc is 63 feet having a radius of 50 feet, lying to the east and a chord bearing north 14 degrees west, 57 feet." This portion of the description describes a curved line. When the chord bearing and length and the radius length of the arc are known, it is possible to construct the arc. To do this, place a protractor with the rounded portion facing west so that its base line is due north and south and the center of the base line is on the end of the last line drawn (point B). Then measure off 14 degrees to the west of an imaginary north and south meridian drawn through point B and make a mark indicating that direction. Then, with a ruler, draw a line from point B a distance representing 57 feet toward that mark. This line represents the chord. Next, set a compass to scale with a radius of 50 feet. Place the point end of the compass on point B and draw an arc in the area where the central angle will fall (to the northeast of point B), then repeat the procedure from point C. The intersection of these two arcs is the center of the circle which contains the arc described in this legal description. Set the pointed end of the compass at this point, and then draw the arc from point B to point C.

The description then moves "north 67 degrees west 125 feet to a point on the west line of said quarter section." Again, it is necessary to use a protractor, with the curved side facing west and the base line due north and south, with the center of the base line resting on point C. Then measure off 67 degrees to the west

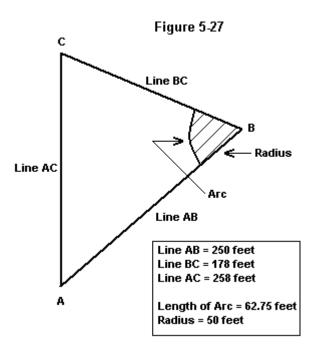
of an imaginary north and south meridian drawn through point C, making a mark to indicate the direction of the line. Then, using a ruler, extend the line in the direction marked, a distance representing 128 feet.

From that point (point D) the description proceeds "south 0 degrees (due south) on said west line 258 feet to the point of beginning." All that remains to complete the sketch is to extend the boundary line due south to the point of beginning.

Using the same example, it is now possible to compute the acreage of the description. While the parcel is irregular in shape, it can easily be converted to a triangle by simply extending lines AB and DC along the radius of the arc a distance of 50 feet. By doing this, we have now formed a triangle (see Figure 5-27). To determine the acreage of the parcel, compute the area of the triangle and then deduct the area of the sector (the pie shaped shaded area), which is not a part of the parcel.

The formula for computing the acreage of a triangle when the length of each of the three sides is known is found in the appendix to this chapter and is as follows:

let s = the perimeter of the triangle divided by 2 or



$$\frac{(a+b+c)}{2}$$

(a, b, and c represent the length of each of the sides of the triangle).

$$area = \sqrt{s(s-a)(s-b)(s-c)}$$

To compute the area then, we must first determine the value of s, which would be derived as follows:

$$s = \frac{250' + 178' + 258'}{2}$$
$$s = 343$$

Once s is known, it is then possible to calculate the area of the triangle using the above formula.

$$area = \sqrt{343(343 - 250)(343 - 178)(343 - 258)}$$

$$= \sqrt{343(93)(165)(85)}$$

$$= \sqrt{447,383,475}$$

$$= 21,151.44 \quad square \quad feet$$

The area of the triangle, including the sector, which is not a part of the legal description, is 21,039.19 square feet.

Next compute the area of the sector as follows:

```
area of a sector = length of arc x 1/2 radius
= 62.8' x 25'
= 1,570 square feet
```

The 1,570 square foot area of the sector is then deducted from the area of the triangle, which leaves the area of the parcel.

```
21,151.44 - 1,570 = 19,581.44 \text{ sq. feet}
```

The acreage of the parcel can easily be calculated by dividing the area by 43,560 square feet (1 acre):

By knowing how to sketch and compute the acreage of legal descriptions, the assessor is able to test questionable descriptions and determine whether they are ambiguous or incomplete. It is then possible to correct any errors or discrepancies that are found to exist.

# OTHER METHODS OF DESCRIBING PROPERTY

# **Recorded Subdivisions**

Under the rectangular survey system land is broken down into basic units of 40 acres; however, when a land owner desires to split a large acreage tract of land into lots for building sites, it becomes necessary to further subdivide the tract. Chapter 236 of the Wisconsin Statutes regulates the subdivision of land and establishes stringent survey standards. A subdivision is any division of land where five or more parcels of 1 1/2 acres or less are created at once, or by successive divisions within a five-year period.

Subdivision is accomplished by surveying the tract and preparing a plat, dividing the tract into blocks separated by streets, and then dividing the blocks into lots. The blocks are numbered consecutively and the lots within each block are likewise numbered or lettered in consecutive order.

There are stringent surveying requirements for subdivision. The law provides that external boundaries of a subdivision be monumented at all corners, curves, and angles along the boundary line. The internal boundaries must be monumented at all block corners, curves, and angles in any line. In addition, all lot corners and lot lines that extend to lakes or streams must be monumented. A land surveyor registered in this state must perform the survey and the error margin for closure of the survey must be less than 1:3,000. The law also establishes guidelines for minimum lot width and area, minimum street width, and public access to lakes and stream shore plats.

Statutes also provide that the name, location, and position of the plat be printed on the plat map and that the plat name not be a duplicate of any plat previously recorded in the same county or municipality. Among the data to be included is the exact location of the plat by distances and bearings with reference to corners established in the U.S. Public Land Survey, and also the government lot, recorded private claim, quarter section, section, township, range, and county. The final plat must also show the exterior boundaries of the subdivided land; all monuments erected, corners, and other points established in the field; the exact length and bearing of the exterior boundaries; and the boundary lines of all blocks, public grounds, streets, alleys, lots, and easements.

All subdivision plats must be approved by the municipal governing body, and in some cases, the county planning agency. Before submitting a final plat, the subdivider may be required by the approving authority to submit a preliminary plat in order to determine whether the final plat will meet layout requirements. The approving authority must then take action on the preliminary plat within 90 days of its submission. Failure of the approving authority to take action on the plat within that time constitutes approval of the preliminary plat. Once the preliminary plat has been approved, the final plat must be submitted within 6 months. The approving authority then has 60 days to approve or reject the final plat. If no action is taken on the plat during that time, it is automatically deemed to be approved.

When a plat is submitted for approval, copies are submitted by the approving authority to the Department of Administration, Plat Review Program and to the County Planning Agency. These agencies have 20 days to review the plat and either approve it or notify the subdivider and approving authority of objections to the plat. Approval of a plat is contingent upon its compliance with local ordinances, state laws, and other rules relating to health, safety, public improvements, utilities, etc.

Once prepared and approved, the plat is recorded in the Register of Deeds office. While the plat actually contains a metes and bounds description of the property surveyed, it is much simpler to identify a particular lot by referring to the lot, block, and subdivision name rather than describing the property by metes and bounds.

Section 236.28, Stats., provides that once a final plat has been recorded, the lots in that plat are described for all purposes by the name of the plat, and the lot and block within that plat.

If a detailed description of a particular lot is needed, it can easily be obtained by referring to the recorded subdivision in the Register of Deeds Office, which gives the description of each lot and block by survey. Maps of recorded subdivisions can be obtained from the Register of Deeds Office or from the County Surveyor's Office.

In summary, the requirements for the subdivision and subsequent development of land are very strict. In addition to the statutory requirements, there are very tight municipal regulations and controls governing subdivision. Most municipalities require that the subdivider construct roads, provide grading and erosion control, and install utilities before subdivided land can be sold. As a result, the subdivision process is time consuming and costly. This has perhaps contributed to the increasing use of certified surveys.

# **Certified Surveys**

A certified survey can be used to divide land into not more than four parcels. Because certified surveys apply to only four parcels or less, they are not subject to the stringent controls that governs subdivisions, and are not as costly. This fact is evident by the increasing number of certified surveys being recorded.

Section 236.34, Stats., regulates the surveying, mapping, and recording of certified surveys. For a certified survey to be recorded, the requirements of this section must be met. Among the information to be included on the certified survey map are the external boundaries of the parcel surveyed, including the length and bearings; all monuments, corners or other points established in the field; all lots, consecutively numbered; the exact width of all easements; and all lake or stream shore meander lines.

When completed, certified survey maps are numbered consecutively and recorded by the Register of Deeds. Once recorded, the parcels of land included in the certified survey may be described by reference to the survey number, the volume and page of the recording, and the name of the county. Such a description is sufficient for all purposes, including assessment, taxation, and conveyance. If a more detailed description of a certified survey is needed, it can be found by referring to the volume and page of the recording in the Register of Deeds Office. The assessor should have copies of all certified survey maps. They can be obtained through the Register of Deeds Office or the County Surveyor's Office.

## **Assessor's Plats**

In addition to plats prepared for purposes of developing a tract of land, s. 70.27 Stats., gives the local governing body the authority to order an assessor's plat to be prepared.

"Whenever any area of platted or unplatted land is owned by 2 or more persons in severalty, and when in the judgment of the governing body having jurisdiction, the description of one or more of the different parcels thereof cannot be made sufficiently certain and accurate for the purposes of assessment, taxation or tax title procedures without noting the correct metes and bounds of the same, or when such gross errors exist in lot measurements or locations that difficulty is encountered in locating new structures, public utilities or streets, such governing body may cause a plat to be made for such purposes."

In preparing an assessor's plat, the surveyor lays out the boundaries of each parcel, street, alley, lane, roadway, and dedication to public or special use according to the records of the Register of Deeds, in the chronological order of their conveyance. A map is then prepared, and owners of the land included in the plat may view it and make known any disagreements with the boundaries. It is the duty of the surveyor making the plat to reconcile any discrepancies that may be revealed. When the boundary lines between adjacent parcels are mutually agreed upon in writing by the owners, the lines become the permanent boundaries, even though they may vary from the metes and bounds descriptions previously recorded. Such written agreements are recorded in the office of the Register of Deeds.

When completed, the assessor's plat is filed with the clerk of the governing body that ordered the plat. Within two days after the plat is filed, it is transmitted to the Plat Review Program where it is reviewed to ensure that it complies with the requirements of Chapter 236 of the Statutes. After the Department of Administration, Plat Review Program has certified the plat, it remains on file in the clerk's office for 30 days. During that time any person or public body having an interest in the plat may bring a suit to have the plat corrected. At the end of that time the plat is approved by the governing body and recorded in the office of the Register of Deeds. The costs incurred in preparing an assessor's plat may be charged to the land platted and collected as a special assessment on the land only.

Amendments or corrections to an assessor's plat may be made at any time by the governing body by recording with the Register of Deeds a plat of the area affected by the amendment or correction. Such an amendment must be made and authenticated in the same manner as an assessor's plat. When referring to a parcel which is described in an amendment to an assessor's plat, it is not necessary to refer to the specific amendment since any parcel described as being part of a plat refers to the plat along with all of its amendments.

Section 70.27(3), Stats., provides that once the assessor's plat has been recorded, reference to any land by lots and blocks as it appears on the plat is sufficient for purposes of assessment and taxation. Conveyances of lands included in an assessor's plat must be made by reference to the plat and are as effective to pass title to the land as if described by metes and bounds. If a more detailed description is needed, it can be obtained by referring to the recorded plat in the Register of Deeds Office.

# **Volume and Page**

The law allows some leniency in the description of land on the assessment roll. Section 70.25, Stats., provides that in all assessment and tax rolls, and in all advertisement certificates, papers, conveyance, or proceedings for the assessment and collection of taxes, any description of land which indicates the land

intended with ordinary and reasonable certainty and which would be sufficient between grantor and grantee in an ordinary conveyance shall be sufficient.

Where a more complete description may not be practical, an abbreviated description including the volume and page where recorded, and the section, village, or city where the property is situated shall be sufficient. While the law allows reference to the volume and page of county records where the deed to a parcel is recorded, this method should be used in only the most difficult cases. The chance for error in copying difficult descriptions may be greater than in copying the volume and page, but when a mistake is made in the volume and page, the description is almost always completely destroyed. A volume and page description in the assessment roll does not tell the assessor anything about the land parcel involved, except where to find it in the Register of Deeds Office. Such descriptions should only be used to supplement to some form of abbreviated description of the land parcel even if the accompanying description is only an approximation of the size of the parcel involved. The entire accurate description should always be kept in the assessor's working file.

# **Wisconsin Plane Coordinate System**

Legal descriptions which are based on metes and bounds, the rectangular survey system, and lots and blocks are all tied into marks or monuments, which may be destroyed, moved, or obliterated. The state plane coordinate system provides a permanent method of identifying points and minimizes errors resulting from curvature of the earth.

Chapter 236.18 of the Wisconsin Statutes adopts a coordinate system as a supplemental method for defining and stating the positions or locations of points within Wisconsin. This system is known as the Wisconsin Coordinate System and is tied to the United States Coast and Geodetic Survey (USCGS) system of triangulation, which was established in 1807. (Since that time the USCGS has been renamed the National Oceanic and Atmospheric Administration.) Triangulation is a method of surveying based upon the trigonometric proposition that if three parts of a triangle are known (such as measurements of one side and two angles) the other three parts may be obtained through computation. The USCGS system of triangulation is a nation-wide system of monuments that serve as the basis for all geodetic land measurement in the United States. The monuments are arranged in a series of triangles, the angles and sides of which have been precisely measured. Through triangulation the USCGS has established thousands of these monuments for which position data and coordinates have been established. If a monument is obliterated or lost, its location can be redetermined through geodetic surveying.

Geodetic surveying, which takes into account the spherical shape of the earth, is highly specialized, requiring the use of special expensive equipment and complex mathematical calculations and reductions in which the ordinary land surveyor is not trained. In order to make the geodetic data of the national survey readily available to land surveyors, and to ensure that the locations of the monuments from the original land survey were permanently recorded, the USCGS developed State Coordinate Systems for each state.

The State Coordinate System eliminates many computation problems for local surveyors because it mathematically converts a spherical area (called a zone) into a flat surface. This is known as projection because it is accomplished by geometrically projecting corresponding points from a sphere to a plane surface. There are various types of projections, which are used for transforming a sphere to a plane; however, in Wisconsin a Lambert conic projection is used. Through the use of a Lambert projection, strips of the earth's surface 158 miles wide and of indefinite length (known as a zone), can be represented on a single plane projection, and errors of scale will not exceed the prescribed maximum error of one foot per 10,000, which is about one foot every two miles.

Because the size of each zone must be limited in order to remain within the allowable error limits, Wisconsin has three zones, the "North Zone," "Central Zone," and "South Zone." Any descriptions using the coordinate system in Wisconsin must designate the zone.

In setting up a state plane coordinate system, an origin must be specified to which all points in the zone can be referenced. Two perpendicular reference lines are established for each zone, and the intersection is known as the "origin of coordinates." The origin of coordinates in Wisconsin is at the intersection of the X and Y-axes for each zone. The Y axis for all three zones is the meridian 90° 00' West Greenwich (which is the Fourth Principal Meridian), and the X axis is the parallel 45° 10' north latitude, 43° 50' north latitude, and

 $42^{\circ}$  00' north latitude for the north, central, and south zones respectively. The point of origin is given the coordinates x = 2,000,000 feet and y = 0 feet.

All points in the triangulation network are marked with monuments and described in relation to the "origin of coordinates" so that the monuments may be readily recovered and used as starting points for local surveys. These monuments or stations usually consist of concrete shafts, four or five feet long, set nearly flush with the ground, with bronze disks in their tops to identify them and a small hole representing the exact position. Buried under each shaft is a short cylinder of concrete with another disk set in direct vertical lines with the surface disk.

Surveyors who desire to make use of these monuments may do so by using their plane coordinates, which are published by the USCGS. In practice, after obtaining plane coordinates, the land surveyor locates and uses one of the monuments as the known point of the survey. From this point a traverse is run to the nearest or most conveniently located corner of the land which is to be surveyed (the point of beginning) and the process is continued around the land back to its initial corner. Computations are made in much the same way as they would have been made had there been no station with state coordinates available, but with this difference: the survey starts with a known, not assumed, position and bearing, and takes account of each extra or additional traverse which was needed to connect the land survey to the state coordinate system. When completed, the survey and its computation has a state coordinated position for each of the corners of the land, and is keyed to the national geodetic survey. Land surveyors who tie their work into the geodetic survey by defining the positions of their land corners using plane coordinates provide indisputable evidence for the accurate restoration of their corners should they ever be destroyed.

The State Plane Coordinate System, while in existence for many years, has not been widely used. There are several reasons for this. Law requires that monuments be within 1/2 mile of the point of beginning of the land to be surveyed. While Wisconsin has a higher number of triangulation monuments than other states, they are located on the average, fifteen to twenty miles apart. This problem is compounded by the fact that installation of the monuments is not an easy task. It is necessary that 40' high towers be set up at each monument in order for the monuments to be established with precision. In addition, the computations required to transform the spherical distance to the plane coordinate system are very complex and would limit the number of surveyors willing and able to perform the surveys. Due to the limited number of surveyors available to work within the State Plane Coordinate System, and also the high degree of precision required, considerable time and expense would be necessary to restore or establish a sufficient number of monuments to make the system readily available at the local level.

## ABANDONMENT OF RAILROAD LINES

In the process of discovering assessable real estate, one area that has been a problem to assessors is the abandonment of railroad lines. Numerous questions have arisen as to when railroad property is considered legally abandoned, and to whom it becomes assessable upon abandonment. It is important to have a basic understanding of the process involved in abandonment of a railroad line by a railroad company because of the numerous possibilities involving ownership of these lands.

The process begins when a railroad indicates that it intends to abandon one or more of its lines. This is done by the railroad filing, as required by federal law, a map known as a "system diagram map" that indicates rail lines in the process of abandonment, rail lines the railroad expects to abandon, and the rail lines that are under study by the railroad for possible abandonment in the future. For purposes of assessment, railroad or railway property shall be deemed abandoned if:

- 1. A certificate or approval of abandonment has been issued by the Interstate Commerce Commission or any other federal or state agency having jurisdiction over the abandonment of such property and operations have been terminated in accordance with the certificate or approval; or
- 2. Such certificate or approval of abandonment is not required and the use of such property for railroad or railway purposes has been discontinued with the intent not to resume. Intent not to resume may be inferred from circumstances including, but not limited to, the following:

- a. If the property is not used for railroad purposes for two consecutive years.
- b. If the facilities on the property are removed or rendered unfit for service.
- c. If the property is used for other than railroad purposes.

The Department of Transportation, has been designated by s. 85.09, Stats., as the lead agency to determine on behalf of all state and local government whether railroad property has been abandoned, and whether it is in the best interest of the state to acquire such property. This legislation is commonly known as the "first right to acquire law." The Department of Transportation, acting on behalf of itself or on behalf of other state and local agencies, shall have the first right to acquire, for present or future transportation, recreation or scenic purposes, any property used in operating a railroad or railway, including rights-of-way and rails, ties, switches, trestles, bridges, and the like located thereon, which have been abandoned. Acquisition may be by gift, purchase, or condemnation in accordance with the procedures under s. 32.05, Stats.

After the railroad has indicated that it will proceed with its abandonment intentions, the Wisconsin Department of Transportation will make a study, which includes a financial analysis, economic and environmental impact studies, and benefit/cost ratio comparisons of the subject rail line being abandoned. This is done so that the Wisconsin Department of Transportation can take a representative position at the Interstate Commerce Commission hearings, either to oppose, support, or remain neutral with regard to the proposed abandonment.

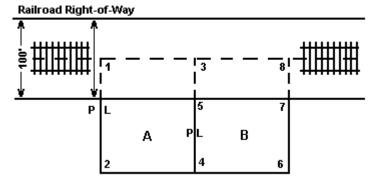
If the Interstate Commerce Commission decides to grant the request to abandon the railroad, it issues an appropriate notice by publication of this in the Federal Register. At this point the Wisconsin Department of Transportation, or any financially responsible party has 15 days to submit an offer to acquire the line to both the owner of the railroad and to the Interstate Commerce Commission. Assuming no offers to acquire the abandoned lines are made, the Interstate Commerce Commission will then issue a final certificate of abandonment. It is at this point that certain other claims of ownership to the property could come into play.

The railroad company is not always the owner to fee title of all the land upon which it operates its railroad. Often it operates over land by rights of easement only, or in other situations operates over the land only by rights adversely obtained. The adverse possession situations involve those lands where there is no record of title of any right being conveyed to the railroad company.

The Wisconsin Department of Transportation has taken the position that the rights of ownership to realty which the railroad operated over only by rights of easement or adverse possession reverts upon abandonment to the original owner, its heirs, successors, or assigns.

In Figure 5-28, property owner A's legal description defines the area labeled 1-2-3-4, which includes the 50 feet of railroad right-of-way. The original legal conveyance, conveying rights to the railroad when it was originally constructed, may have stated that the area could be used for railroad purposes but reverts back to the owner or successors upon the discontinuance of this rail purpose. Property owner B's description defines area 3-4-8-6. An examination of record title reveals that nothing can be found to show where anyone has conveyed any interest to the railroad. The Wisconsin Department of Transportation has taken the position that property owner B also owns the area 3-5-7-8 upon abandonment. Another situation may occur where the property description of property owner B may read 4-5-6-7. No record can be found to show that area 3-5-7-8 was ever conveyed to the railroad. The failure to have the latter area included in B's description may have been the result of an error in recording title through various sales and transfers over the past 100 years. The Department of Transportation has taken the position that property owner B has a claim on title even though there is a deficiency in the legal description. The burden of proof on a claim of ownership would lie with the railroad.

Figure 5-28



In summary, since the Interstate Commerce Commission issues a certificate of abandonment as a usual instrument in the railroad abandonment of rights-of-way, the railroad property is taxed for ad valorem purposes under Chapter 76 of the Wisconsin Statutes until this certificate is issued. Once a certification of abandonment is granted however, several subsequent conditions may prevail with the corresponding state/local taxing jurisdictional effects as noted in Figure 5-29.

# Figure 5-29

	Condition as of January 1	State Utility Assessment Under Chapter 70	Local Assessment Under Chapter 70
#1	Acquired by D.N.R. for recreational purposes	No	No
#2	Acquired by state for possible future rail use	No	No
#3	Acquired for use by short line railroad under various ownership & operating agreements	May be taxable depending upon situation of new ICC license	No
#4	Become non-operating property of a railroad	No	Yes
#5	Reverts to adjoining land owner	No	Yes, unless it comes within exemption provisions of Chapter 70 such as church, school, etc.

#### LISTING

After real property is discovered, the next step is to list the property. This involves collecting data on each parcel using property record cards and recording assessment information in the assessment roll. The Department of Revenue prescribes the forms required for the assessment and collection of general property taxes and furnishes each county designee with a sample of the forms. The county designee obtains the forms at county expense and furnishes them to the assessors, clerks, and treasurers.

## PROPERTY RECORD CARD REQUIREMENTS

Section 70.32, Wis. Stats., specifies that real property shall be valued "... from actual view or from the best information that the assessor can practicably obtain ..." Toward this end, a property record card must be maintained for every parcel of property.

The quality of any assessment hinges on the accuracy of the parcel data. The assessor must therefore make reasonable attempts to obtain and verify the data in each field. This includes sending a request by certified mail to the property owner for a physical inspection of the interior, if unable to gain entry during the normal course of field verification. In addition, when a property sells, the assessor must make reasonable attempts to verify the sale and property characteristics at the time of sale through an interview of the grantor and grantee and physical inspection of the property. If these attempts are successful, the assessor must send inquiries to the appropriate parties by mail in order to obtain the necessary information for completing the property record card and/or evaluating the property characteristics at the time of sale. Only when both a physical inspection and mail inquiry are unsuccessful, may the assessor resort to information that is available in the public domain, including MLS data and data on the internet

In order to develop accurate and equitable assessments and provide a sustainable defense, it is beneficial to complete the property record card in its entirety. Minimally, the property record card must contain the following information. Please refer to Volume 2 of the Wisconsin Property Assessment Manual for detailed property record card specifications.

5-30 R. EFF. 1/09

#### Parcel.

- Parcel Number
- Legal Description
- Owner Name & Address
- Number of Acres by Class (if less than one acre, then area and/or dimensions)
- Total Acres for the Parcel
- Land Value by Class and Subclass, if appropriate
- Total Land Value for the Parcel
- Improvement Value by Class
- Total Improvement Value for the Parcel
- Total Value for Parcel (must agree with assessment roll)
- Document how the final value was determined, with a level of detail comparable to the pricing ladder on the State Prescribed Property Record Card (PA-500)
- Land sketch or parcel identified on parcel map

## Major Buildings:

- Story Height
- Building Type/Style
- Exterior Wall Construction
- Age
- Basement
- Heating/Air Conditioning
- Living Accommodations

#### Major Buildings, cont.:

- Physical Condition Interior
- Physical Condition Exterior
- Other Features, for example:
  - o Residential: fireplaces, plumbing features, built in garages, etc.
  - o Commercial: sprinklers, elevators, fire proofing, roof type, etc.
- Quality of Construction
- Attachments
- Square Footage/Living Areas
- Building sketch with dimensions
- Land improvements
- Date of most recent interior inspection and identification of person who conducted inspection
- Date of most recent exterior inspection and identification of person who conducted inspection

#### **Other Building Improvements:**

- Structure Type
- Construction Type
- Size
- Quality
- Age
- Modifications, as provided for in Volume 2
- Condition

In order to maintain accurate property record cards, the assessor must complete the following on an annual basis and update the records as appropriate.

- Physically inspect new construction, annexed properties, and exempt status changes.
- Physically inspect properties affected by demolitions, fire, or remodeling and major building changes which typically require a building permit.
- Re-inspect improved properties under construction over a period of years.
- Re-inspect and review all sales, legal description changes, e.g. splits, and zoning changes to update parcel attributes and ensure a fair assessment.
- Review all classifications to determine eligibility for agricultural classification, agricultural forest land classification, and undeveloped land classification.

While the Department of Revenue does not prescribe a commercial property record card, the assessor may employ the PA-500 and PA-703 as these forms provide fields for capturing the aforementioned data that is required for all classifications. Nationally recognized commercial valuation firms, including those mentioned in the Appendix, will often specify commercial listing procedures and forms that may assist the assessor with further development of a commercial property record card.

Assessment offices that maintain property data records electronically must be able to generate a paper property record card. Paper property records are crucial for providing information to the public. When providing a property record card, every data field shall be provided along with all computations and adjustments that result in the final assessment. Ownership and retention of assessment records is discussed in Chapter 17.

Electronically produced property record cards need not duplicate the layout of state prescribed forms, which includes the PA-500, the PA-501, and the PA-703. However, electronic systems must allow for collection of each data field identified in the state prescribed forms. If there is a question of whether a computer generated

5-31 R EFF 1/10

record meets state requirements, the assessor should consult with the Bureau of Assessment Practices. The assessor will find additional information on electronic parcel data in chapter 17 of this manual.

Whether property record cards are maintained electronically or on paper, all assessment data for an assessment year must be identified, benchmarked, and provided to the municipality. When a property's characteristics change, the assessor must clearly identify when the change occurred and the assessment year impacted. Furthermore, assessments must be documented at each point in the assessment cycle that includes the following.

- The assessment upon issuance of the notice of assessment.
- The assessment upon conclusion of the open book.
- The assessment upon conclusion of the board of review.

The finalized assessment information must then be provided to the municipality on an annual basis when the assessor signs the assessor's affidavit that is attached to the assessment roll.

# **Real Property Lister**

Counties may provide for a county real property lister to prepare and maintain accurate ownership and description information for all real property parcels in the county. That information may include the following:

- Parcel numbers
- The owner's name and an accurate legal description as shown on the latest records of the office of the Register of Deeds
- The owner's mailing address
- The number of acres in the parcel if it contains more than one acre
- School district and special purpose codes

The real property lister provides this information for the use of municipal assessors, clerks, and treasurers, county offices, and any other person requiring that information. The real property lister also serves as the coordinator between the county and the municipalities for assessment and taxation purposes.

Because of the specialized nature of maintaining accurate, up-to-date maps and records, this function is best carried out at the county level. This allows the lister to make efficient use of the computers and other equipment, have ready access to documents and deeds recorded with the Register of Deeds, and provide a central location for real property records in the county.

#### PARCEL NUMBERING

To more efficiently use assessment records, it is convenient to organize the assessment roll and other assessment files by parcel number (sometimes referred to as tax key numbers). A parcel numbering system is simply a method of referencing land parcels using a sequence of numbers and/or letters instead of complete legal descriptions. Just as a tax map is a graphic representation of a legal description, a parcel number is a simple numeric/alphabetic reference to the same legal description. The correlation of tax maps and the individual property records require that permanent numbers be assigned to all parcels within the district, whether taxable or exempt. These numbers are used on all tax maps, property record cards, assessment and tax rolls, tax bills, and other tax records. When all assessment and tax records are indexed according to permanent parcel numbers, an efficient, coordinated reference system results. The assessor is responsible for entering parcels on the assessment roll under section 70.23(1), Wis. Stats.

There are certain requirements, which must be met, in any good parcel numbering system. Desirable characteristics include (1) Uniqueness, (2) Permanence, (3) Simplicity, (4) Ease of Maintenance, (5) Convenience of Use, and (6) Reference to Geographic Location.

5-32 R EFF 1/10

**Uniqueness.** The number assigned to identify a particular parcel should be unique to that parcel and no other, and each parcel should have only one parcel number assigned to it.

**Permanence.** Parcel numbers should be permanent, and change only when the boundaries of the parcel itself are changed. Changing parcel boundaries is generally handled either through the use of hyphen-suffix systems, or through retiring number systems. Under the hyphen-suffix system, the combination of parcels will result in a hyphenated parcel number. When a parcel is split, the new parcel is assigned the original number with an alphabetic or numeric suffix added. Under a retiring number system, whenever a parcel boundary changes, the parcel number is retired from use and a new parcel number assigned. Due to the inherent maintenance problems and the confusion, which may result from the use of hyphenated or suffixed numbers, the retiring system is generally considered to be the better system. It is important that the parcel number be as permanent as possible; however, it must be flexible enough to adapt to future needs and advancing technology.

**Simplicity.** The parcel number should be easily understood and easy to use. The number of digits should be minimized and each digit should be numeric rather than a combination of numbers and letters. This makes it easier to generate the parcel number, particularly in districts utilizing data processing equipment. A parcel number that is uncomplicated and easily understood will help to reduce errors in its use.

**Ease of Maintenance.** Any parcel numbering system must be kept up-to-date if it is to be useful. The ease of that maintenance is largely dependent upon the simplicity and permanence of the system. When the parcel numbering system cannot efficiently accommodate changes such as subdivision and consolidation of parcels, maintenance can become difficult.

**Convenience of Use.** The parcel numbering system must serve as a convenience in both field and office operations. In the office, access to property records and files should be facilitated through the use of the parcel number. To accomplish this, the parcel numbers must be in some type of logical and sequential order. In the field, the parcel number should be in geographical order, allowing for systematic valuation procedures.

**Reference to Geographic Location.** A parcel numbering system, which is based on geographic location, makes it possible to describe and accurately locate a specific parcel using the parcel number alone. Such a system simplifies the handling of property records by replacing long, cumbersome legal descriptions with a parcel number.

With the advent of computer assisted assessment systems, it is becoming increasingly important that the parcel numbering system be suitable for both computerized systems and manual operations. In addition to the criteria previously discussed, to meet data processing requirements, the parcel number must also be capable of being sorted into a logical sequential order, and all numbers must have a uniform number of digits. The parcel number should also be composed of numeric characters since alphabetic characters and other symbols result in some loss in efficiency.

#### PARCEL SYSTEMS

There are basically four different types of parcel numbering systems, all of which vary in terms of meeting the above criteria. They are: (1) Consecutive numbering systems (2) Map-page systems, (3) Coordinate systems and (4) Government survey systems.

## **Consecutive Numbering Systems**

This type of system is the most basic and is characterized by the use of a continuous, consecutive series of parcel numbers throughout the district. Under this system, land splits and consolidations are either handled through the use of suffixes and hyphenated numbers, or the old parcel number is retired and an entirely new number assigned. Because the system is simple, it is easily understood and easy to use; however, maintenance problems and confusion can result from the use of hyphenated/suffixed numbers. Hyphenated/suffixed numbers will also cause many problems when the system is computerized. In addition, a consecutive parcel number by itself makes no reference to the geographic location of the parcel, and the system often violates the criteria of permanence and uniqueness.

5-33 R EFF 1/09

# **Map-Page Systems**

Like the consecutive numbering system, a map-page system is relatively simple and easily used. Under this system, the assessment map itself is incorporated into the parcel number. The parcel number consists of a map book, page, and parcel identifier. A parcel number under this system would have a number such as 2-32-16, where 2 represents the book of maps where the parcel is found, 32 indicates the page in the book, and 16 identifies the parcel on that page. Map-page parcel numbers do reference a geographic area somewhat, and are convenient in the field when used in conjunction with the tax maps. Problems may arise in this system where extensive development is occurring, requiring remapping and the assignment of new parcel numbers; however, in stable areas, this system appears to be satisfactory.

# **Coordinate Systems**

The coordinate system is a method of locating a point on the earth's surface based on its distance from each of two intersecting grid lines known as x and y axes. A coordinate parcel number is composed of the x and y coordinates and describes a parcel's distance east or west along the x axis and the distance north or south along the y axis. Parcel numbers under this system are composed of the coordinates for a single point, usually the approximate center of the parcel. Since the parcel number generally refers to the center of the parcel it describes, the geographic location of a parcel can be readily determined from the parcel number alone. This system tends to be somewhat complex and an understanding of coordinate systems is needed in order to fully utilize it. Once an understanding is achieved, however, the system is relatively simple to use and maintain. It also meets the criteria of uniqueness and permanence. This system also lends itself particularly well to automated systems since computers can be programmed to prepare maps and compute parcel numbers based upon coordinates.

# **Government Survey Based Systems**

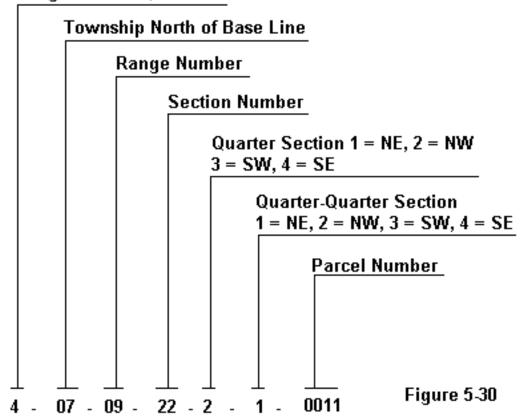
This system of parcel numbering is based on the Rectangular Survey System. Parcel numbers under the Rectangular Survey System are developed utilizing the township, range, section, quarter section, and quarter-quarter section numbers, along with individual parcel numbers which are assigned to each tract, and they readily provide the geographical location of each parcel. Parcel numbering systems based on the Government Rectangular Survey System are relatively easy to understand and maintain, meet the criteria of uniqueness, and are fairly permanent.

## RECOMMENDED SYSTEM

Under Section 16.967, Stats., the Wisconsin Land Information Board has developed a standard parcel numbering system based on the Rectangular Survey System. The system contains 13 digits, which combine the township number, range number, section number, quarter section number, quarter-quarter section number and a parcel number. Figure 5-30 illustrates the parcel numbering system.

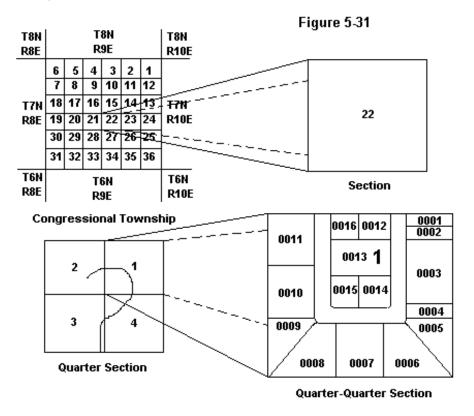
- The first digit identifies whether parcels lie east or west of the Fourth Principal Meridian. The number 4 identify parcels east of the Meridian and the number 2 identify parcels west of it.
- The second and third digits identify how far north of the Base Line the township is located.
- The fourth and fifth digits identify the range num-ber from the Fourth Principal Meridian.
- The sixth and seventh digits identify the section number. A 0 must precede sections 1 through 9.
- The eighth digit identifies the quarter section with 1 = Northeast, 2 = Northwest, 3 = Southwest, and 4 = Southeast.
- The ninth digit identifies the quarter-quarter section with 1 = Northeast, 2 = Northwest, 3 = Southwest, and 4 = Southeast.
- The last four digits identify the individual parcel.

# Range West is 2, East is 4



5-35 R. EFF. 1/09

Figure 5-31 identifies the parcel number 4-07-09-22-2-1-0011. The number 4 shows that the parcel is east of the Fourth Principal Meridian. The numbers 07-09 identify Township 7 North Range 9 East. The number 22 identify Section 22, the number 2 identify the northwest quarter section, and the number 1 identifies the northeast quarter-quarter section. The quarter-quarter section is subdivided into 16 lots, thus the last 4 numbers, 0011, identify lot 11.



The two-digit county and three digit municipality codes can be used at the beginning of the parcel number. While these codes may not be necessary for use within the municipality, they must be used when data is shared over several municipalities, such as in a Geographic Information System (GIS).

School district numbers are not part of the parcel numbering system because school district boundaries change rapidly and would require frequent changes to the parcel number. This defeats the permanency requirement and makes system maintenance difficult.

Parcels located in more than one-quarter section or quarter-quarter sections are numbered with the quarter section, or quarter-quarter section, containing the greater portion of the parcel. If part of the parcel is sold or subdivided, and the new parcel is located wholly within one-quarter section, or quarter-quarter section, a new parcel number is assigned to identify the location.

When parcels are combined or split, the old parcel numbers are retired and new parcel numbers created, since using the old parcel number causes confusion as to whether it identifies the old parcel or the new parcel.

A cross-reference list of retired parcel numbers must be maintained to provide an historical record for the municipality and for other purposes such as title searches.

The recommended parcel numbering system contains all of the requirements of uniqueness, permanence, simplicity, ease of maintenance, convenience of use, and reference to geographic location mentioned earlier in this chapter.

#### PREPARATION OF THE ASSESSMENT ROLL

Although the duties for real property listing are defined in s. 70.09, Stats., the responsibility for preparing a complete and accurate assessment roll lies with the assessor. Before entering new construction on the assessment roll, the assessor needs to equate the value to the level of assessment.

## WHERE REAL PROPERTY ASSESSED

Section 70.12, Stats., provides that "Except in cities of the first class, all real property not expressly exempt from taxation shall be entered upon the assessment roll in the assessment district where it lies." Cities of the first class have been excluded from this section because the commissioner of assessments has the authority to divide the city into smaller administrative or assessment districts and also to direct that the assessments of real property be made without regard to the boundaries of the districts.

# TO WHOM REAL PROPERTY ASSESSABLE

Section 70.23, Stats., requires that the assessor enter upon the assessment roll opposite the name of the person to whom assessed a correct and pertinent description of each parcel of real property. Since the tax roll is prepared from the assessment roll, it is important that the correct name appear in the assessment roll whenever possible.

Section 70.17, Stats., outlines how the name listing is handled for a variety of situations. It states that real property shall be entered in the name of:

- 1. The owner, if known to the assessor,
- 2. Otherwise, to the occupant thereof if ascertainable,
- 3. And, otherwise, without any name.
- 4. The person holding the contract or certificate of sale of any real property contracted to be sold by the state but not conveyed (by Jan.1st) shall be deemed the owner for such purpose.
- 5. The undivided real estate of any deceased person may be entered to the heirs of such person without designating them by name.
- 6. The real estate of an incorporated company shall be entered in the same manner as that of an individual. Improvements on leased lands may be assessed either as real or personal property.

# **DESCRIPTION OF PROPERTY**

Section 70.23(1), Stats., says that "The assessor shall enter upon the assessment roll...a correct and pertinent description of each parcel of real property in the assessment district..." Every assessment requires a legal description of the property sufficient to convey title to a grantee in a tax deed. This is necessary to protect the local district from having a non-collectable tax charged back by the county. Only correct descriptions should appear on the assessment roll to ensure that taxpayers pay taxes on their property alone.

# PROCEDURE FOR ENTERING DESCRIPTIONS IN THE ASSESSMENT ROLL Unplatted Property

Regular government descriptions of land should be entered in the assessment roll opposite the name of the person to who assessed. The preferred order in locating quarter sections is counter clockwise as follows: northeast quarter, northwest quarter, southwest quarter, and southeast quarter. Parts of the quarter section are described observing the same order as illustrated in Figure 5-32.

Not more than one section should be put on one page of the assessment roll. Where a government forty is subdivided and owned by two or more persons, the several parts should be entered in regular order following the proper position in the assessment roll. In other words, each part of the forty should be described and entered on the roll before proceeding to enter the description of the following forty. If an individual owns several forties, list each forty on a line in the assessment roll giving the appropriate description for each forty.

When a portion of a forty is subdivision, a listing should be made in the forty giving the name of the subdivision and the acreage taken by it. A typical listing could simply be "Sunnyside Subdivision- 16.5 acres." Listings such as these merely serve to account for the full acres within each forty. Without such listings completing the inventory of the full acreage of a forty, property could be left off the roll because it is assumed to be accounted for in some other place.

Irregular descriptions such as government lots or metes and bounds should be listed in the same order as indicated above for regular government forties. The number of acres in each parcel should be entered after each description, and the total number of acres in the section should be checked with the known actual amount. The acreage for town roads and older county trunks and state highways should be included in each parcel so the acreage will total correctly. However, the land upon which the new county trunks, state highways and interstate highways are being built is being acquired in fee ownership by the county and State of Wisconsin and must be deducted. In cases where land is owned to the centerline of a town, county, or state road, assessors should assess land that is located between the right-of-way boundary and the centerline of a road as undeveloped unless such land is being used as productive (tillable or pasture) farmland as of the assessment date.

Figure 5-32 NE NE NW NE SW NE 40 Acres SE NE 40 Acres NW NF NW 160 Acres NW NW SW NW SW NE SW NE 40 Acres 40 Acres SE NW NE SW NW SW SW SW SE SW NE SE SW NW SE 160 Acres 160 Acres SW SE SE SE

# **Platted Property**

Plats of lands of an unincorporated village, lying within any town, shall be entered in one part of the roll in alphabetical order by subdivision name and in regular order within each subdivision as to lots and blocks. Each block in the subdivision should be entered in order, beginning with Block 1 or A. All lots in such blocks should be entered in order before any lot in another block. The same rule applies to cities and villages. Assessment rolls should be indexed to show the page on which each subdivision is entered.

Descriptions referring to certified survey maps by volume and page should also list the forty or government lot, section, town and range in which the map is located as a bare minimum. A more desirable listing would also include a brief indication of the size of the parcel involved. Whenever a description has been split by a certified survey map, an entry should follow that description in the assessment roll listing the number of the certified survey map and the acreage taken up by the survey map from the forty, government lot or outlot. This also applies to subdivisions where a lot or parcel of the subdivision has been divided by a certified survey map.

# **Exempt Property**

The assessor should list every description of exempt real property and its acreage in the assessment roll. This property is not subject to the regular property tax; however, some exempt property is subject to special taxation.

Private forest cropland is privately owned forest land which is exempt from the general property tax because it is part of a special state forestry program. The assessor must value this property, but only for the record, not for current taxation purposes. Under certain circumstances these values could be used in the future to calculate taxes on property withdrawn from the program. All other exempt property is not valued.

# **Simplified System of Description**

Section 70.86, Stats., provides that, "The common council or other governing body of any city in this state may at its option adopt a simplified system of describing real property in either the assessment roll or the tax roll or in both the assessment roll and tax roll of such city, and may likewise from time to time amend or change such simplified system." In 1932, 21 Opinion of Attorney General 92 interpreted this to authorize a simplified system of describing real estate in assessment or tax rolls if the descriptions indicate the real estate intended with ordinary and reasonable certainty. Before any simplified system of describing real property is established, it is recommended that the municipality coordinate its system with the county real property lister and the county treasurer.

# **Combining Descriptions**

There are times when it is convenient for the assessor to combine descriptions of parcels, making one assessment rather than several. The law establishes guidelines for the combining of descriptions.

Section 70.23(2), Stats., says that when two or more tracts owned by the same person are improved or occupied with buildings so that they are practically incapable of separate valuation, they may be entered in the assessment roll as one parcel. In some municipalities, the legal descriptions have been combined so that all contiguous parcels in a section which are owned by the same person, are described in one legal description. When property is described in this manner, the assessor may have several 40's described in one legal description on the assessment roll. Such legal descriptions should be broken down by 40's on the property record cards to be sure that all property has been accounted for, and to allow taxpayers to more readily compare assessments if they wish to do so.

Section 70.28, Stats., provides that no assessment of real property shall be held invalid for the reason that several contiguous parcels are assessed together as one parcel when owned by the same person at the time of the assessment.

# **NUMBER OF ACRES**

Section 70.23(1), Stats., requires that the assessor enter upon the assessment roll, along with the name and description, the number of acres in each tract containing more than one acre. It is a good practice to enter the acreage of all parcels, even if less than one-acre. This helps the assessor to account for all the land in the district and helps to eliminate omitted property.

#### CLASSIFICATION OF REAL PROPERTY

Sections 70.32(2) and (3), Stats., provide for the classification of real property according to its use. Land use classification is required in a form that will allow comparability between localities and regions, and that will also permit the study of trends over time in individual areas. In order to achieve these goals, it is essential that land use classification be uniform within and between individual municipalities. The statutory land use classification established in Wisconsin provides for a uniform system of use classification which, when adhered to properly, helps to achieve comparability in property tax land use statistics.

For purposes of land use classification, the following definitions of parcel are provided. These combined definitions apply to the narrative throughout this manual, including the expanded definitions of use classification that follow. The instructions to clerks and assessors in the assessment roll prescribed by the Wisconsin Department of Revenue also use the combined definitions to define a parcel for the purpose of preparing a parcel count of real property.

A parcel is a contiguous area of land described in a single description in a deed or as one of a number of lots on a plat; separately owned, either publicly or privately; and capable of being separately conveyed. For ease of listing data, a segment of a street, highway, railroad right-of-way, pipeline, or other utility easement may be treated as though it were a parcel.

Another definition of parcel, as derived from s. 70.25, Stats., is "any description of land which shall indicate the land intended with ordinary and reasonable certainty and which would be sufficient between grantor and grantee in an ordinary conveyance. . . ."

A parcel may also be described as two or more legal parcels (as previously defined) whose descriptions have been consolidated by the assessor into a single description. This definition is established by s. 70.28, Stats., which states that "No assessment of real property which has been or shall be made shall be held invalid or irregular for the reason that several lots, tracts, or parcels of land have been assessed and valued together as one parcel and not separately where the same are contiguous and owned by the same person at the time of assessment." It is common for a person or a corporation to acquire title to two or more contiguous parcels and then to operate or develop them as a single establishment. If use classification is properly administered within the given definitions of a parcel there should be no problem with record keeping. The overall use of the various single parcels in such an operating "establishment" will control the classification of the separate deed parts.

Assessment rolls in rural areas assembled by 40's (the quarter-quarter section of the Rectangular Survey System) are good examples of an establishment (farm) being divided into separate descriptions for record keeping purposes. These separate descriptions, however, do not change the use classification.

Following the definitions of a parcel and of an establishment previously given, and in keeping with ss. 70.25 and 70.28, Stats., the assessor must first determine the predominate use, or determine if there are multiple uses which can be individually identified and separated. If a predominate use is determined, the parcel is entered in the assessment roll as a single entry with one overall use classification. If multiple uses are identified, separate use classifications are entered in the roll for each use, or in some cases, separate use classifications and descriptions may be warranted for each of the various uses.

If the recorded description does not fit the above determinations, the assessor may either combine recorded descriptions (s. 70.28, Stats.), or create separate descriptions and calculate their acreages (s. 70.25, Stats).

In each county a real property lister is available to assist in the preparation of descriptions for parcels. For the determination of proper use classification the statutory assessor is solely responsible, subject to the guidelines presented here.

To assist assessors in uniform listing of individual land parcels into the proper land use classes, the following expanded definitions for each of the eight classes of real property are provided. The annual determination of use for property tax classification is controlled by the use as found as of the assessment date, January 1.

Class 1 = Residential
Class 2 = Commercial
Class 3 = Manufacturing
Class 4 = Agricultural
Class 5 = Undeveloped Land
Class 5m = Agricultural Forest
Class 6 = Productive Forest

Class 7 = Other

# Residential Classification (Class 1)

The residential class includes any parcel or part of a parcel of untilled land that is not suitable for the production of row crops, on which a dwelling or other form of human abode is located. It also includes vacant land in cities and villages where the most likely use would be for residential development. Mobile homes assessed as real property are classified as residential. Apartment buildings of up to three units are also classified as residential.

Apartment buildings of four or more units, hotels, summer resorts, and mobile home courts should be classified as commercial property.

Wherever possible, a single classification should be used, depending upon the predominate use of the property. There will be times when the assessor may find it helpful to split a parcel when classifying multiple use establishments. Examples are: a farm with a full set of buildings and an "extra" house not needed in the operation of the farm (agricultural and residential parcels, but only if the extra house is situated as to be feasible to break it away from the rest of the farm operation with a separate legal description); a forty acre wooded parcel with a house and yard (forest and residential); a gas station and garage with a separate dwelling unit (commercial and residential).

# **Commercial Classification (Class 2)**

The commercial classification includes all land and improvements primarily devoted to buying and reselling goods for a profit. It also includes the providing of services in support of residential, agricultural, manufacturing, and forest uses. Whenever possible, the discussions of the various use classifications have identified situations which involve the providing of services, and state when such should be classified as commercial.

The following types of properties should be classified as commercial:

- 1. Apartments of four or more units.
- 2. Non-operating quarries and pits which are not depleted. (Depleted quarries and pits should be included in Class 5-Undeveloped Land.)
- 3. Mobile home parks and courts.
- 4. Stores with apartments above the store(s).
- 5. Hunting and fishing clubs, camping and picnic areas when clearly operated as a commercial enterprise or as a club for members only.
- 6. Flooded lands behind dams when defined by definite project boundaries.
- 7. Golf courses.
- 8. Commercial Greenhouses.

In situations where mixed commercial and manufacturing operations are involved the state manufacturing assessors will determine whether the property is to be classed as manufacturing and will provide the municipal assessor with a description of the property so classified.

# **Manufacturing Classification (Class 3)**

Section 70.995, Stats., State assessment of manufacturing property.

- (1) Applicability.
  - (a) In this section "manufacturing property" includes all lands, building, structures and other real property used in manufacturing, assembling, processing, fabricating, making, or milling tangible personal property for profit. Manufacturing property also includes warehouses, storage facilities or offices in support of the manufacturing property, and all personal property owned or used by any person engaged in this state in any of the activities mentioned, and used in such activity, including raw materials, supplies, machinery, equipment, work in process, and finished inventory when located at the site of such activity. Establishments engaged in assembling component parts of manufactured

products are considered manufacturing establishments if the new product is neither a structure nor other fixed improvement. Materials processed by a manufacturing establishment include products of agriculture, forestry, fishing, mining and quarrying. For the purposes of this section, establishments engaged in mining metalliferous minerals are considered manufacturing establishments.

- (b) Materials used by a manufacturing establishment may be purchased directly from producers, obtained through customary trade channels or secured without recourse to the market by transfer from one establishment to another under the same ownership. Manufacturing production is usually carried on for the wholesale market, for interplant transfer or to order for industrial users rather than for direct sale to a domestic consumer.
- (c) Manufacturing shall not include the following agricultural activities:
  - 1. Processing on farms if the raw materials are grown on the farm

  - Custom gristmilling
     Threshing and cotton ginning
- (d) Except for the activities under sub. (2), activities not classified as Manufacturing in the Standard Industrial Classification Manual, 1987 edition, published by the U.S. Office of Management and Budget are not Manufacturing for this section.
- (2) Further Classification. In addition to the criteria set forth in sub. (1), Stats., property shall be deemed prima facie manufacturing property and eligible for assessment under this section if it is included in one of the following major group classifications set forth in the standard industrial classification manual, 1987 edition, published by the U.S. printing office. For the purposes of this section any other property described in this subsection shall also be deemed manufacturing property and eligible for assessment under this section:
- (a) 10 Metal mining
- (b) 14 Mining and quarrying of non-metallic minerals, except fuels
- (c) 20 Food and kindred products
- (d) 21 Tobacco manufacturers
- (e) 22 Textile mill products
- (f) 23 Apparel and other finished products made from fabrics and similar materials
- (g) 24 Lumber & wood products, except furniture
- (h) 25 Furniture and fixtures
- (i) 26 Paper and allied products
- (i) 27 Printing, publishing and allied industries
- (k) 28 Chemicals and allied products
- (1) 29 Petroleum refining and related industries
- (m) 30 Rubber and miscellaneous plastic products
- (n) 31 Leather and leather products
- (o) 32 Stone, clay, glass and concrete products
- (p) 33 Primary metal industries
- (q) 34 Fabricated metal products, machinery and transportation equipment
- (r) 35 Machinery, except electrical
- (s) 36 Electrical & electronic machinery, equipment and supplies.
- (t) 37 Transportation equipment
- (u) 38- Measuring, analyzing and controlling instruments; photographic, medical and optical goods; watches and clocks
- (v) 39 Miscellaneous manufacturing industries
- (w) 7395 Photofinishing laboratories
- (x) Scrap processors using large machines processing iron, steel or nonferrous scrap metal and whose principal product is scrap iron and steel or nonferrous scrap metal for sale for remelting purposes
- (y) Processors of waste paper, fibers or plastics using large machines for recycling purposes.
- (z) Hazardous waste treatment facility, as defined in s. 144.61(14), unless exempt under s. 70.11(21).

- (3) For purposes of subs. (1) and (2), Stats., "manufacturing, assembling, processing, fabricating, making, or milling" includes the entire productive process and includes such activities as the storage of raw materials, the movement thereof to the first operation thereon, and the packaging, bottling, crating, or similar preparation of products for shipment.
- (4) Whenever real property or tangible personal property is used for one, or some combination of the processes mentioned in subs. (3), Stats., and also for other purposes, the Department of Revenue, if satisfied that there is substantial use in one or some combination of such processes, may assess the property under this section. For all purposes of this section the Department of Revenue shall have sole discretion for the determination of what is substantial use and what description of real property or what unit of tangible personal property shall constitute "the property" to be included for assessment purposes, and, in connection herewith, the department may include in a real property unit, real property owned by different persons. Vacant property designed for use in manufacturing, assembling, processing, fabricating, making, or milling tangible personal property for profit may be assessed under this section or under s. 70.32, Stats., and the period of vacancy may not be the sole ground for making that determination. In those specific instances where a portion of a description of real property includes manufacturing property rented or leased and operated by a separate person which does not satisfy the substantial use qualification for the entire property, the local assessor shall assess the entire real property description and all personal property not exempt under s. 70.11(27), Stats. The manufacturing machinery and equipment shall be valued by the Department of Revenue under subs. (7) (c), Stats., and shall qualify for exemption under s. 70.11(27), Stats. The applicable portions of the standard manufacturing property report form under subs. (12), Stats., as they relate to manufacturing machinery and equipment shall be submitted by such person.

Further information on businesses, activities, and property that are and are not classified as manufacturing is provided in Chapter 10.

Prior to January 1 the Department of Revenue notifies each assessor of the manufacturing property within the municipality that will be assessed by the Department that year. The legal descriptions for manufacturing properties are still listed in the assessment roll; however, this is done to account for all property in the municipality. Following the legal description, manufacturing properties are coded "3. State Assessed Manuf." The local assessor does not assess these parcels.

# **Agricultural Classification (Class 4)**

This classification includes land devoted primarily to agricultural use. In 1995, significant statutory revisions were made that changed the classification and assessment of agricultural land. Land classified as agricultural cannot include buildings or improvements.

Effective January 1, 2003, Wisconsin Act 109 amended section 70.32(2)(c)1, defining agricultural land as "land exclusive of buildings and improvements and the land necessary for their location and convenience, that is devoted primarily to agricultural use as defined by rule." This statute does not change the current definition of agricultural land, but clarifies that the land under agricultural buildings is excluded from Class 4

Class 7, "Other," includes the buildings and improvements and the land necessary for their location and convenience. Specific discussion on agricultural classification and valuation can be found in Chapter 11.

The classification of agricultural production covers land (farms, ranches, dairies, nurseries, orchards, cranberry bogs, etc.) devoted primarily to the production of crops, plants, vines, or trees (excluding forestry operations); and in keeping, grazing, or feeding of livestock for the sale of livestock or livestock products (excluding serums), for livestock increase, or for value increase. Livestock as used here includes cattle, sheep, goats, hogs, and poultry. Also included are animal specialties such as horses, rabbits, bees, pets, and fur-bearing animals in captivity, and fish in captivity. Agricultural production also includes sod farms, mushroom cellars, medicinal plants growing under sash or lath, and the production of bulbs, flower and vegetable seeds, vegetables, melons, berry crops, and grapes. The buildings and dwellings associated with growing, production, and associated services enumerated above are classified as "Other" (Class 7).

Farms are utilized for agricultural production. A farm may consist of a single tract of land, or a number of separate tracts, which may be held under different tenures. For example, the farmer may own one tract and another rented. It may be operated by the owner or with the assistance of members of the household or hired employees, or it may be operated by a partnership, corporation, or other type of organization. When a landowner has one or more tenants, renters, croppers, or managers, the lands operated by each are considered a farm.

A farmer is a person whose primary occupation is the cultivation of the soil to produce a crop. The income derived from the sale of crops and products is not as a merchant, since the farmer does not buy and sell the same for the purpose of obtaining income, nor as a manufacturer, since raw materials are not worked into wares suitable for use. A farmer is a grower.

Where two distinct uses are present, two classifications are needed. For example, someone purchases 40 acres and builds a new home or remodels an existing home for residential use and farms or rents out the land. The house, outbuildings, and land necessary for location and convenience of buildings should be classified as "Other" (Class 7), and the balance of the acreage classified as agricultural, agricultural forest, forest, or undeveloped as the case may be.

# **Undeveloped Land (Class 5)**

The 2003 Wisconsin Act 33 changed the name of class 5 to Undeveloped. Swampland or wasteland is defined by statute to include bog, marsh, lowland brush, uncultivated land zoned as shoreland under s. 59.692, Stats., and shown as a wetland on a final map under s. 23.32, Stats., or other nonproductive land not elsewhere classified. This class also includes land which because of soil or site conditions does not produce and is not capable of producing; such as rock outcropping, borrow pits, abandoned, depleted quarries, and other land not used and with no potential for use. In a few areas of central Wisconsin certain swamp lands produce a species of moss which grows in the wild state, is harvested and has a commercial use. This crop is very slow growing, is not cultivated, and is not regarded as an agricultural pursuit. Such lands should be classified as Undeveloped Land.

Lakebeds of natural occurring, navigable waters are owned by the state and are considered undeveloped land even though the acreage may be listed in the deed of property owned by individuals.

Revision of Section 70.32(2)(a), Stats., excludes buildings and improvements from undeveloped lands.

# Agricultural Forest (Class 5m)

Sec. 70.32(2)(c)1d, which defines the "agricultural forest" class of property, was amended by 2003 Wisconsin Act 230. The following definition of "agricultural forest" is effective January 1, 2005.

Sec. 70.32(2)(c)1d defines "agricultural forest" as "land that is producing or is capable of producing commercial forest products, if the land satisfies any of the following conditions: a. It is contiguous to a parcel that has been classified in whole as agricultural land under this subsection, if the contiguous parcel is owned by the same person that owns the land that is producing or is capable of producing commercial forest products. In this subdivision, 'contiguous' includes separated only by a road. b. It is located on a parcel that contains land that is classified as agricultural land in the property tax assessment on January 1, 2004, and on January 1 of the year of assessment. c. It is located on a parcel at least 50 percent of which, by acreage, was converted to land that is classified as agricultural land in the property tax assessment on January 1, 2005, or thereafter."

"Agricultural forest" classification examples are provided in Appendix 11-D, Agricultural Forest.

**NOTE:** The 2004 assessment roll needs to be kept to meet the requirement in Section 70.32(2)(c)1d.

# Forest Lands (Class 6)

This class includes land, which is producing, or capable of producing commercial forest products. Forest land can no longer include buildings and improvements.

Productive forest lands and related services in this classification are determined primarily on the use of the land. It is recognized that other activities, e.g., recreation, hunting, fishing, and limited occasional grazing of livestock may also be taking place within these forested areas. These types of activities are considered secondary in nature and not controlling.

Forest lands include those forested areas which are being managed or set aside to grow tree crops for "industrial wood" or to obtain tree products such as sap, bark, or seeds. Forested areas with no commercial use made of the trees, including cutover are also to be included in this classification. Cherry orchards, apple orchards, and Christmas tree plantations are classified as agricultural property.

Lands designated Forest Crop Land and Managed Forest Land by entry order of the Department of Natural Resources are entered separately in the assessment roll (See Chapter 6 - Real Property Assessment-Special). Improvements on Forest Crop Lands and Managed Forest Land are to be listed as personal property (s. 77.04(1), Stats. and s. 77.84, Stats.).

Small, vacant tracts with trees are seldom considered to have forestry use as they are rarely held for timber production. These small acreage parcels better lend themselves to residential land values and use.

Establishments primarily engaged in performing services related to timber production, wood technology, forest economics and marketing, and other forestry services such as cruising timber, fire fighting, pest control, and reforestation, should be classified as commercial. The lands and buildings associated with these forestry services should be separately described in the listing process and entered upon the roll in their proper use classification.

Forested areas primarily held for hunting, trapping, or in the operation of game preserves, should be classified as forest unless clearly operated as a commercial enterprise or exempt.

# Other Classification (Class 7)

Effective January 1, 2003 Wisconsin Act 109 created sec. 70.32(2)(c)1m defining "Other." 70.32(2)(c)1m. states "'Other,' as it relates to par. (a) 7., means buildings and improvements; including any residence for the farm operator's spouse, children, parents, or grandparents; and the land necessary for the location and convenience of those buildings and improvements."

This statute change provides that residences located directly on land that is part of the farm operator's farm operations are to be classed as "Other." Residences of the farm operator's spouse, children, parents or grandparents are eligible. Land and improvements classified "Other" are valued at their market value.

Chapter 11 contains definitions and examples of how "Other" is applied.

## SCHOOL DISTRICT

The Department of Revenue under its duties of prescribing assessment roll forms as provided in s. 70.09(3), Stats., requires the assessor to fill in on the assessment roll the number of the school district in which each description lies. Since the tax roll is prepared from the assessment roll, this is helpful to the clerk, who is required to enter on the tax roll the school district in which each property is located.

#### CORRECTION OF ASSESSMENT ROLL

Errors occurring on the assessment roll include valuation errors, palpable errors and omitted property. The statutes provide several opportunities for the examination of the roll by municipal officials and the public and the correction of the roll by officials. Section 70.43, Stats., permits the assessor to correct any palpable errors discovered on the previous year's assessment roll. Section 70.44, Stats., directs the assessor to add any property omitted during the two previous years to the current roll. The assessment roll is available for open examination under s. 70.45, Stats., and changes are made "to perfect the assessment roll". The assessor's affidavit is then affixed and the roll delivered to the clerk. Section 70.52, Stats., directs the clerk to examine the roll and "correct all double assessments, imperfect descriptions and other errors apparent upon the face of the roll, and strike off all parcels of real property not liable to taxation". That section also directs the clerk to "add to the roll any parcel of real or personal property omitted by the assessors". Section 70.47(6), Stats., directs the Board of Review to "correct all apparent errors in description or computation, and shall add all omitted property". With the preparation of the tax roll, s. 70.73, Stats., directs that if the clerk or treasurer discover personalty assessed to the wrong person or parcels belonging to multiple owners assessed together as one parcel "the assessment roll shall be corrected." Section 74.05, Stats., permits the correction of the tax roll "resulting from a palpably erroneous entry in the assessment roll."

The assessor can correct any palpable error discovered and acknowledged by the assessor on the current assessment roll prior to the signing of the affidavit. Valuation errors discovered after the affidavit (s. 70.49, Stats.) has been signed can only be corrected at the Board of Review.

# The Correction of Palpable Errors

Valuation errors are not palpable errors and can not be "corrected" under s. 70.43. Palpable errors as listed in s. 74.33, Stats., include:

- (1) a clerical error in the description of the property or the computation of the tax
- (2) an assessment which included real property improvements that did not exist on the assessment date;
- (3) the assessment of exempt property;
- (4) the assessment of property which was not located in the taxation district;
- (5) a double assessment;
- (6) an arithmetic, transpositional or similar error.

A palpable error occurring on the previous year's assessment roll, found prior to this year's Board of Review, can be corrected. A sample of the form for correcting s. 70.43 palpable errors is included in Chapter 17. The prior assessment, corrected assessment and amount of the adjustment are noted on the form. The Board of Review certifies the adjustment amounts and the s. 70.43 corrections become a separate section of the current assessment roll. A marginal note describing the correction is made on the previous roll. The tax to be collected or refunded is determined from the previous year's net tax rate taking into account credits issued under s. 79.10, Stats. Notice of appeal rights to the Board of Review is sent to the property owner.

The Board of Review cannot meet until the assessment roll is prepared (usually denoted by signing of the affidavit); and, the s. 70.43 palpable errors section is not part of the assessment roll until the adjustment amounts are certified by the Board; therefore, the assessor has until the first meeting of the Board of Review to prepare any palpable errors found on last year's roll for correction under s. 70.43, Stats. Examples of the s. 70.43 corrections are included with the sample form in Chapter 17.

# **Omitted Property**

The assessor cannot intentionally omit taxable property from the assessment roll. However, on occasion, a property is inadvertently omitted from assessment because it is assumed to be exempt or is completely missed. Real or personal property omitted from assessment in either of the two prior years may be added to and valued on the current assessment roll. Any property discovered to have been omitted for 2010 after the Board of Review has adjourned, will be assessed and taxed in 2011 as "omitted for 2010".

An assessor enters omitted property on the current roll once for each year the property was omitted from assessment. Each entry shall include a designation that the property was "omitted for the year 20\_\_ (giving year of omission)." The omitted property is valued "according to the assessor's best judgment." The tax to be collected is determined from the previous year's net tax rate taking into account credits issued under s. 79.10, Stats. Notice of appeal rights to the Board of Review is sent to the property owner.

Section 70.44, Stats., does not permit correction of errors in valuation. Only this statute covers those situations in which the assessor inadvertently omits real or personal property from assessment. Further discussion of omitted property is included in the Real Property and Personal Property sections (21.3 and 21.4) of the Legal Reference chapter of this manual.

#### SUMMARY

The actual listing of property consists of making the following entries on the property record cards and assessment roll:

Name of owner School district in which each tract lies Statutory classification of each tract according to its use Legal description of tract and number of acres

# STATUTORY PROVISIONS ARE DIRECTORY

Section 70.555, Stats., states that "directions herein given for the assessing of lands and personal property and levying and collecting taxes shall be deemed directory only, and no error or informality in the proceedings of any of the officers entrusted with the same, not affecting the substantial justice of the tax, shall vitiate or in anywise affect the validity of such tax or assessment." In 38 Opinion of Attorney General 600 (1949) it was held that errors in descriptions in the tax roll were considered as not affecting the substantial justice of the tax and were subject to correction under s. 74.61, Stats., or cancellation action by the county board with charge back of tax under s. 75.25, Stats.

#### Sources

Almy, Richard R. "Assessment Mapping and Parcel Identification Systems," in <u>Assessor's Journal</u>, International Association of Assessing Officers, December 1975, p. 15-50.

Hoag, John S. <u>Fundamentals of Land Measurement</u>. Chicago Title Insurance Company. Chicago, Illinois, 1977.

Illinois Property Tax Mapping Manual. Department of Local Government Affairs. Springfield, Illinois.

International Association of Assessing Officers. <u>Improving Real Property Assessment, A Reference Manual.</u> Chicago, Illinois, 1978.

International Association of Assessing Officers, Property Assessment Valuation, Chicago, Illinois, 1977.

International Association of Assessing Officers. "Standards on Assessment Maps and Parcel Identifiers," Assessment Standards Committee, July, 1976.

Moyer, David D. and Fisher, Kenneth Paul. <u>Land Parcel Identifiers for Information</u> Systems. American Bar Foundation, 1973.

North American Institute for Modernization of Land Data Systems. <u>Land Data Systems Now: Proceedings of the Second MOLDS Conference</u>. American Congress on Surveying and Mapping, 1979.

Schenkel, William M. Modern Real Estate Principles. Dallas, Texas: Business Publications, Inc. 1977.

# **APPENDIX TO CHAPTER 5**

Sources of Maps	5-49
Definitions of Terms Used in Surveys and Descriptions	5-50
Table of Measures	5-52
Scale Conversions	5-53
Computing Acreage	5-53
Subdivision Possibilities of an Acre of Land into Lots	5-53
Areas of Plane Surfaces	5-54
Abbreviations and Terms Used in Condensing Descriptions	5-55

#### SOURCES OF MAPS USEFUL TO THE ASSESSOR

## **Aerial Photographs:**

United States Department of Agriculture Agricultural Stabilization and Conservation Service (There is an ASCS office in each county in the state)

Special Services Wisconsin Department of Transportation P.O. Box 7916 Madison, Wisconsin 53707

Regional and/or County Planning or Zoning Office

#### **Base or Section Maps:**

County Clerk's Office County Real Property Lister County Surveyor's Office Regional and/or County Planning or Zoning Office

## **Computerized Mapping Information:**

State Cartographer's Office 144 Science Hall University of Wisconsin Madison. Wisconsin 53706

#### **Contour Maps:**

University of Wisconsin Geological and Natural History Survey Madison, Wisconsin 53706

#### **Certified Surveys:**

County Register of Deeds Office County Surveyor's Office

## **Government Surveys:**

Commissioners of Public Lands 110 E. Main Street Madison, Wisconsin 53703

# **Plat Books:**

Commercial Mapping Companies County Clerk's Office County Real Property Lister

#### **Recorded Subdivisions:**

County Surveyor's Office County Register of Deeds Office

# **Soil Association Maps:**

United States Department of Agriculture Soil Conservation Service (There is an SCS office in each county in the state.)

University of Wisconsin Geological and Natural History Survey Madison, Wisconsin 53706

#### **Soil Survey Maps:**

United States Department of Agriculture Agricultural Stabilization and Conservation Service Soil Conservation Service (There is an ASCS and SCS office in each county in the state)

University of Wisconsin Soil Science Department Madison, Wisconsin 53706

University of Wisconsin Extension Services County Office

# **Topographic Maps**:

University of Wisconsin Geological and Natural History Survey Madison, Wisconsin 53706

# Wetland Maps:

United States Department of Agriculture Soil Conservation Service (There is an SCS office in each county in the state.)

#### DEFINITION OF TERMS USED IN SURVEYS AND DESCRIPTIONS

A MAGNETIC MERIDIAN is the direction in the horizontal plane taken by a magnetized needle when it comes to rest in the earth's magnetic field.

A TRUE MERIDIAN is that meridian through a given point joining the north and south poles of the earth's axis.

An **ASSUMED MERIDIAN** is the direction chosen by consideration of convenience for any particular survey, locality, or purpose.

The **DECLINATION** of the needle is the angle, which that line makes with its reference meridian, whether the meridian be a true, magnetic or assumed meridian.

The **BEARING** of a line is the angle, which that line makes with its reference meridian, whether the meridian be a true, magnetic, or assumed meridian.

The **MAGNETIC BEARING** of a line is the acute angle that it makes with the magnetic meridian.

The **TRUE BEARING** of a line is the acute angle that it makes with the true meridian.

The **AZIMUTH** of a line is the clockwise angle that it makes with the north end of a true or assumed meridian.

The sum of the interior angles of any closed figure is always 360 degrees.

Each **DEGREE** consists of 60 minutes.

Each MINUTE consists of 60 seconds.

A **CIRCLE** is that set of all points a given distance from a given point.

The given point of a circle is called the **CENTER** of the circle.

The **RADIUS** of a circle is a straight line drawn from the center of the circle to any given point on the circle.

The **CIRCUMFERENCE** of a circle is the length of the circle, or the distance around the circle.

A **CHORD** of a circle is a straight line whose end points lie on the circle. (If the line also passes through the center of the circle, the common reference is then diameter.)

An ARC is that part of a circle measured between two given points on the circle.

A CENTRAL ANGLE of a circle is an angle whose vertex is the center of the circle and whose sides contain two radii.

A **SECANT** is a straight line that extends beyond the circle but intersects the circle at two points.

A **TANGENT** is a straight line that intersects a circle at only one point.

The **POINT OF TANGENCY** is that point at which a tangent intersects a circle.

An INTERIOR ANGLE is an angle formed by two lines which angle is enclosed by the other sides of a closed figure.

An **EXTERIOR ANGLE** is an angle formed by two lines which angle is not enclosed by the other sides of a closed figure.

A **DEFLECTION ANGLE** is that angle which any line makes with the proceeding line, if the proceeding line were extended. A deflection angle may be to the right or to the left and any reference to the deflection of an angle must indicate whether it is to the right or left. This is indicated by use of the letter R or L.

An **ANGLE TO THE RIGHT** is the clockwise angle at any vertex between the back line and the forward line.

A line that is drawn **PERPENDICULAR** to another line is one which forms an exact angle of 90 degrees with its reference line.

Two lines that are PARALLEL to each other remain the same distance apart for their entire length.

On the drawing of a circle,

Point O is the center of the circle.

Point T is the point of tangency of the tangent line ATG.

Line DOT is the diameter of the circle.

Line RO is a radius of the circle.

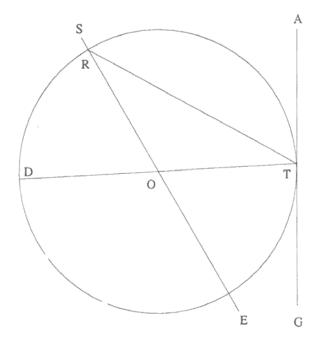
Line SROE is a secant of the circle.

Line ATG is a tangent of the circle.

Line RT is a chord of the circle.

The distance from R to point T measured on the circle is an arc of the circle.

The angle formed by the intersection of the lines RO and OD is a central angle of the circle.



# **TABLE OF MEASURES**

# **Linear Measure**

1 yard	3 feet or 36 inches
1 rod	
1 furlong	
1 mile	
Surveyor's Linear Measure	
	25 links
1 chain	
1 mile	8 furlongs or 80 chains or 320 rods
<b>Square Measure</b>	
1 square foot	144 square inches
1 square vards	9 square feet or 1 296 square inches
1 square rod	9 square feet or 1,296 square inches
1 square chain	16 square rods
1 acre	10 square chains or 160 square rods or 4,840 square yards or 43,560 square feet or
1 square mile	640 acres
Cubic Measure	
1 cubic foot	1,728 inches
1 cord of wood	8 cord feet or 128 cubic feet
1 perch of stone or masonry	
Angles and Arcs	
1 right angle	90 degrees
	90 degrees
1 circumference	
Other Measurements	
1 span	9 inches
1 hand	4 inches
	6,086 feet
	······································

# **SCALE CONVERSIONS**

# **SCALE CONVERSION FORMULAS**

Scales	Ft./Inch	Miles/Inch	Acres/Sq. In.	Ft./In. =	Scale 12	Mi./In. =	Scale 63,360	
1:20,000	1,666.667	0.316	63.769					
1:24,000	2,000.00	0.379	91.827	In./Mi. =	63,360	Ac./Sq.In.	$(Scale)^2$	
1:31,680	2,640.00	0.500	160.00		Scale	= -	43,560	X
1:48,000	4,000.00	0.758	367.309				144	
1:62,500	5,208.33	0.986	622.744					
1:125,000	10,416.667	1.973	2,490.980	Meters/In.	= Ft./In. x	0.3408		
1:250,000	20,833.333	3.946	9,963.907					
1:500,000	41,666.667	7.891	39,855.627					
1:1,000,000	83,333.333	15.783	159,422.507					

# **COMPUTING ACREAGE**

In computing acreage there are several formulas that can be used.

- 1. Multiply the length by width and divide the answer by 43,560 (square feet in one acre). That gives the number of acres in a parcel.
- 2. If a legal description is in acreage and one dimension of the property is known: multiply the number of acres by 43,560; divide by the known dimension to get the second dimension of the parcel.
- 2. If dimensions of a parcel are both in chains, multi-ply length by width and divide by 10 for number of acres.
- 4. If dimensions of a parcel are both in rods; multiply length by width and divide by 160 for number of acres.

# SUBDIVISION POSSIBILITIES OF AN ACRE OF LAND INTO LOTS

	Width of	Width of	Length of	Number of	Percent
Size of Lot in Feet	Street	Alley	Block	Lot	of Area
	in Feet	in Feet	In feet	Per Acres	Saleable
25 x 100	40	12	350	12.37	71
25 x 100	60	20	300	10.64	61
25 x 125	66	16	594	9.44	68
30 x 110	45	12	360	9.3	70
33 x 132	50	12	330	7.0	70
37 ½ x 125	50	12	375	6.57	70
40 x 140	50	12	320	5.5	70
40 x 140	60	12	320	5.12	66
50 x 150	50	12	400	4.18	72
50 x 150	60	12	400	4.07	70
55 x 165	55	12	385	3.49	72
66 x 198	50	No	462	2.67	80

# AREAS OF PLANE SURFACES

#### Nomenclature

a, b, c, d - Lengths of Sides

A — Area

d, d., d. - Diameters

e, f - Lengths of Diagonals

h — Vertical Height or Altitude

l, l, l - Length of Arc

L - Lateral Length or Slant Height

n - Number of Sides

Number of Degrees of Arc

p - Perimeter

r, r, r, R — Radii

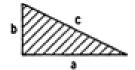
## RIGHT TRIANGLE

$$p=a+b+c$$

$$c^{2} = a^{2} + b^{2}$$

$$b = \sqrt{c^{2} - a^{2}}$$

$$A = \frac{ab}{2}$$



#### **EQUILATERAL TRIANGLE**

$$p = 3a$$

$$h = \frac{a}{3}\sqrt{3} = .866$$

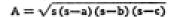
$$A = a^2 \frac{\sqrt{3}}{4} = .433 a^2$$



#### GENERAL TRIANGLE

$$p = a + b + c$$
  
 $b = {}^{2}\sqrt{s(s-a)(s-b)(s-c)}$ 





#### SOUARE

$$a = b$$

$$A = a^2 = .5e^2$$

$$e = a \sqrt{2} = 1.414 a$$



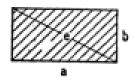
#### RECTANGLE

$$p=2\left(a+b\right)$$

$$e = \sqrt{a^3 + b^3}$$

$$b = \sqrt{e^t - a^t}$$

$$A = ab$$



#### GENERAL PARALLELOGRAM OR RHOMBOID; AND RHOMBUS

Rhomboid-opposite sides parallel

$$p \equiv 2 (a + b)$$

$$e^{a} + f^{a} = 2 (a^{a} + b^{a})$$

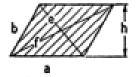
$$A = ah$$

Rhombus—opposite sides parallel and all sides equal

a = b

$$e^2 + f^2 = 4a^2$$

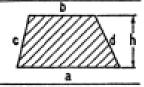
$$A = ah = \frac{ef}{2}$$



#### TRAPEZOID

$$p = a + b + c + d$$

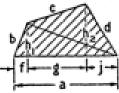
$$A = \frac{(a+b)}{2}h$$



#### TRAPEZIUM

$$p = a + b + c + d$$

$$A = \frac{(h_1 + h_2)g + fh_1 + jh_2}{2}$$



#### REGULAR POLYGON

Let n = number of sides

$$p = ns$$

$$a=2\sqrt{\mathbb{R}^2-r^2}$$

$$A = \frac{nar}{2} = \frac{na}{2} \sqrt{R^2 - \frac{a^2}{4}}$$

= n × Area of each triangle



#### CIRCLE

$$p = 2\pi r = \pi d = 3.1416d$$

$$A = \pi r^2 = \frac{\pi d^2}{4} = .7854d^2$$

$$=\frac{p^{1}}{4\nu}=.07958p^{4}$$



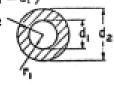
## HOLLOW CIRCLE or ANNULUS

$$A = \frac{v}{4}(d_1v - d_1v) = .7854(d_1v - d_1v)$$

$$= \pi (r_1! - r_1!)$$

$$= \pi \frac{d_1 + d_2}{(r_2 - r_1)}$$

$$= r(r_1 + r_2)(r_2 - r_3)$$



# ABBREVIATIONS AND TERMS USED IN CONDENSING DESCRIPTIONS

ABANDON	ABND		
ABOUT	ABT	CERTAIN	CERT
ABOVE DESCRIBED	ABV DESC	CERTIFICATE	CTF
ABSTRACT	ABS	CERTIFICATE OF DESCENT	CTF DES
ACORDING TO THE REC. PLAT		CERTIFIED	
ACRE		CERTIFIED SURVEY	
ADDITION	,	CHAIN	
ADDITIONAL		CHAINS	
ADJACENT		CHORD	
ADJOINING		CITY	
ADMINISTRATOR		COMMENCE	
ADMINISTRATOR'S DEED	ADMR D	COMMENCING	
AGREEMENT		COMMENCING AT A POINT	
AHEAD		COMMERCIAL	
ALONG		COMMON	
AMOUNT		COMPANY	
AND OTHERS		COMPUTED	
AND WIFE		CONCAVE	
ANGLE		CONCRETE	
ANGLE POINT		CONDITION	
ANNEXED		CONSIDERATION	
APPROVED		CONSTRUCTION	
ARBITRARY		CONTAIN OR CONTAINED	
ASSESSOR'S PLAT		CONTAINS	
ASSUMED		CONTAINING	
AT	· /	CONTINUE	
AUXILIARY REFERENCE LINE	~	CONTINUING	
AVENUE		CONVEY	
AZIMUTH		CORNER	
AZIWO III	AL	CORNERS	
BAN	$\mathbf{p}_{V}$	CORPORATION	
BASE LINE		CORRECTION	
BEARING LONG CHORD		CORRECTION DEED	
BEARING TREE		COUNTY	
BEFORE		COUNTY AND CITY	
BEGIN OR BEGINNING		COUNTY SURVEYOR	
BEGINNING AT A POINT		COUNTY TRUNK HIGHWAY	
BEGINNING OF CURVE		COURT	
BEING		COVER OR COVERING	
RETWEEN		CREEK	
BET WEET COMMENT	BET OR BET W	CIGER	
BLOCK BOARD		CURVE	COK
BOOK		DECREE	DEC
BOULEVARD		DEDICATED OR DEDICATION	
BOUND		DEED	
		DEEDS	
BOUNDARY			
BOUNDARIES		DEGREE OF CURVE	
BOUNDED			D
BROOK		DESCRIBE, DESCRIPTION,	DEGG
BUILDINGS	BLDG8	DESCRIBED	
CEMETEDY	CEM	DESCRIBED AS FOLLOWS	
CEMETERY DEED		DISTANT	
CEMETERY DEED		DISTRICT	
CEMETERY PLAT		DITCH	
CENTER ANGLE		DIVISION	
CENTER ANGLE		DOCUMENT	
CENTER LINE		DRIVE	
CENTER OF SECTION	CEN/S	DRIVEWAY	DWY

# ABBREVIATIONS AND TERMS USED IN CONDENSING DESCRIPTIONS

		INSTRUMENT	INSTR
EACH	FΔ	INTEREST	
EASEMENT		INTERSECTION	
EAST		INTERSECTION ANGEL	
EASTERLY		INTERSECTION WITH	1
EGRESS		INTERSTATE HIGHWAY	INTER/W
ELEVATION		INTERSTATE HIGHWAY	
ENTITLED		IRON PIN, IRON PIPE	
ESCROW		IKOIVI IIV, IKOIVI II E	11
ESTABLISH		JOINT	ΙΤ
ESTATE		JOINTLY	
EXCEPT,EXCEPTING,	251	JOINT TENANCY	
EXCEPTION	EX	JUDGEMENT	
EXECUTOR		JUNCTION	
EXECUTRIX		JUNCTURE	
EXISTING		JOINGTOIL	
EXTENDED		KNOWN	KN
EXTENSION		KNOWN AS	
		III (O WI ( I I I I I I I I I I I I I I I I I	
FEDERAL AID PROJECT	FAP	LAND	LD
FEET, FOOT		LAND CONTRACT	
FILED		LATITUDE	
FINAL DEGREE		ASSIGNMENT LAND CONTRACT	
FOLLOWING		LEASE	
FOREST CROP LAND		LEFT	
FOUNDATION		LENGTH OF CURVE	
FOURTH		LESSEE	
FRACTION		LICENSED SURVEYOR	
FRACTIONAL		LIMITED HIGHWAY EASEMENT	
FROM		LINE	
11001		LINK	
GENERAL LAND OFFICE SURVEY	GLO	LIS PENDES	
GOVERNMENT		LOCATION MONUMENT	
GOVERNMENT LOT		LONG CHORD	
GRANT DEED		LONGITUDE	
GRANTED		LOT	
GRANTEE		LYING	
GRANTOR		LYING AND BEING	
GUARANTEE		211.011.2 221.0	272 & 51.10
GUIDE MERIDIAN		MAGNETIC	MAG
	0.11	MAN HOLE	
HALF	1/2	MANUFACTURED	
HAVING		MAXIMUM	
HEREIN DESCRIBED		MARKED	
HERETOFORE		MEANDER CORNER	
HEREUNTO		MEASURED	
HIGHWAY		MEMORANDUM	( )
HIGHWAY CONVEYANCE		MENTIONED	
HORIZONTAL		MERIDIAN	
110112011112	1010	METES & BOUNDS	
IMPROVEMENT	IMP	MILE	
INCH		MILE CORNER	
INCHES		MINIMUM	
INCLUDE, INCLUDED, INCLUDING		MINERAL SURVEY	
INCLUSIVE		MINUTES	
INCORPORATED		MISCELLANEOUS	
INFORMATION		MONTH	
INGRESS		MONUMENT	
INSTRUCTION		MORE OR LESS	
1131K0C110N	11011X	MORE OR LEGO	

# ABBREVIATIONS AND TERMS USED IN CONDENSING DESCRIPTIONS

MORTEL	MORE PARTICULARLY	MP	PROPERTY	PROP
MUNICIPAL   MCPL	MORTGAGE	MTG	PROPERTY LINE	PL
NOECESSARY	MOTEL	MO	PUBLIC	PUB
NORTHEAST	MUNICIPAL	MCPL	PUBLIC LAND	PL
NORTHEAST				
NORTHEAST   NE	NECESSARY	NEC	QUARTER	1/4
NORTHEAST   NE	NORTH	N		
NORTHEASTERLY			OUARTER OUARTER	1/4 1/4
NORTHWEST	NORTHEASTERLY	NELY		
NORTHWESTERLY   NWLY				
NORTHWESTERLY   NOW   NOW   NOW				
NUMBER   NO				•
RADIUS			QOTT CEPTIVI BEED	QСБ
OFFICIAL         OFCL         RAILWAD         RR           OFFICIAL RECORDS         OR         RAILWAY         RY OR RWY           OFFICE OF REGISTER OF DEEDS         ORD         RANGE         R           ORIGINAL         ORIG         RANGE INE         R.I.           OTHIER         OTH         RANGE INE         R.I.           OTHER PROPERTY         OP         REAL ESTATE         REST           OUTLOT         OL         RECORD OS SURVEY         R. GE           PAGE         P         REFERENCE LINE         REFL           PAGE         PD         REFERENCE LINE         REFL           PAGE         PD         REFERENCE LINE         REFL           PARALLEL         PRI         REGARDING         RE           PARALLEL         PRI         REGARDING         RE           PARALLEL DY         PW         RELOCATED         RE           PARALLEL DY         PW         RELOCATED         RE           PARALLEL DY         PW         RELOCATED         RE           PARALLEL DY         PW         REGULAR         REG           PARALLEL DY         PR         REPLAT         RE           PARTILLAL DYL         RESTATE	NOMBER	110	RADIUS	R OR RAD
OFFICE OF REGISTER OF DEEDS         OR         RAILWAY         RY OR RWY           OFFICE OF REGISTER OF DEEDS         ORD         RANGE         R           ORIGINAL         ORIG         RANGE LINE         RI           OTHER         OTH         RANGES         RS           OTHER PROPERTY         OP         REAL ESTATE         REST           OUTLOT         OL         RECORD OF SURVEY         R OF S           RECORD OF SURVEY         R OF S         RECORD OF SURVEY         R OF S           PAGE         P         REFERENCE LINE         REFL           PAGE         P         REFERENCE MONUMENT         RM           PARALLE         PRI         REGRANDING         RE           PARALLEL WITH         PW         RELOCATED         RE           PARALLEL WITH         PW         RELOCATED         REL           PARCEL         PCL         REPLAT         REP           PARTIAL         PTI         REPORT         REEP           PARTIAL         PTI         REPORT         RESP           PARTIAL         PTI         REPORT         RESP           PARTIAL         PTI         REPORT         RESP           PARTIAL         PTI<	OFFICIAL	OFCI		
OFTICE OF REGISTER OF DEEDS         ORD         RANGE         R           ORIGINAL         ORIG         RANGE LINE         R/L           OTHER         OTH         RANGES         RS           OTHER         OTH         RANGES         RS           OTHER PROPERTY         OP         REAL ESTATE         REST           OULOT         OL         RECORD         REC           PAGE         P         REFCRENCE LINE         REF           PAGE         PD         REFERENCE LINE         REF           PARALLEL         PRI         REGARDING         RE           PARALLEL TO         -         REGULAR         REG           PARALLEL WITH         P/W         RELOCATED         RE           PARALLEL WITH         P/W         RELOCATED         RE           PARATIC         PT         REFORT         REE           PARALLEL WITH         P/W         RELOCATED         RE           PARTICULARLY         PART         REPORT         REE           PARTICULARLY         PART         REPORT         RES           PARTICULARLY         PART         RESERVATION         RES           PARTICULARLY         PART         RESERVATION				
ORIGINAL         ORIG         RANGE LINE         R/L           OTHIER         OTH         RANGES         RS           OTHER PROPERTY         OP         REAL ESTATE         REST           OUTLOT         OL         RECORD         REC           PAGE         RECORD OF SURVEY         R OF S           PAGE         P         REFERENCE MONUMENT         RM           PARALLEL         PRI         REGARDING         RE           PARALLEL         PRI         REGARDING         RE           PARALLEL WITH         PW         RELOCATED         RE           PARALLEL WITH         PW         RELOCATED         REL           PARATIC         PT         REPORT         REE           PARTIC         PT         REPORT         REEP           PARTI         PT         REPORT         REEP           PARTICAL         PT         RESCREVE         RES           PARTICAL         PT         RESERVATION         RESV           PARTICAL         PT         RESERVATION         RESVN           PARTICAL         PTY         RESOLUTION         RESOL           PARTICAL         PTY         RESOLUTION         REST				
OTHER         OTH         RANGES.         RS           OTHER PROPERTY         OP         REAL ESTATE         REST           OUTLOT         OL         RECORD         REC           OUTLOT         OL         RECORD         REC           PACE         P         RECORD OF SURVEY.         R OF S           PAGE         P         REFERENCE LINE         RET           PARALLE         PD         REFERENCE MONUMENT         RM           PARALLEL         PRI         REGARDING         RE           PARALLEL WITH         P/W         REGARDING         RE           PARALLEL WITH         P/W         RELOCATED         REL           PARCEL         PCL         REPLAT         REF           PARCEL         PCL         REPLAT         REF           PARTICULARLY         PART         REPORT         REEP           PARTICULARLY         PART         RESOUTH         RCD           PARTICULARLY         PART         RESERVE         RES           PARTICULARLY         PART         RESERVE         RES           PARTICULARLY         PART         RESERVE         RES           PARTICULARLY         PART         RESERVE				
OTHER PROPERTY         OP         REAL ESTATE         REST           OUTLOT         OL         RECORD D         REC           PAGE         P         RECORD OF SURVEY         ROF S           PAGE         P         REFERENCE LINE         REF/L           PAID         PD         REFERENCE MONUMENT         RM           PARALLEL         PRL         REGARDING         RE           PARALLEL TO         =         REGULAR         REG           PARALLE WITH         P/W         RELOCATED         RE           PARCEL         PCL         REPLAT         REP           PARTALLE WITH         P/W         RELOCATED         RE           PARTALLE WITH         P/W         RESOLATED         RESOLATED           PARTALLE WITH         PRESEWE<				
OUTLOT         OL         RECORD         REC           PAGE         P         REFERENCE LINE         REFT           PAID         PD         REFERENCE LINE         REFT           PAID         PD         REFERENCE LINE         REFT           PARALLEL         PRL         REGARDING         RE           PARALLEL WITH         PW         REGULAR         REG           PARALLEL WITH         P/W         RELOCATED         REL           PARCEL         PCL         REPLAT         REP           PART         PREORT         REEP           PARTIAL         PT         REPORT         REEP           PARTIAL         PTI         REGULAR         RES           PARTIAL         PTI         RESERVATION         RES           PARTIAL         PTI         RESERVATION         RES           PARTITION         PRIN         RESIDENTIAL         RES           PARTITION         PRIN         RESIDENTIAL         RES           PAYEMENT         PYMT         RESOLUTION         REST           PAYEMENT         PYMT         RESOLUTION         REST           PERMANENT         PEST         RESUBDIVISION         REV <tr< td=""><td></td><td></td><td></td><td></td></tr<>				
RECORD OF SURVEY				
PAGE         P         REFERENCE LINE         REF/L           PAID         PD         REFERENCE MONUMENT         RM           PARALLEL         PRI         REGARDING         RE           PARALLEL TO         =         REGULAR         REG           PARALLEL WITH         PW         RELOCATED         REL           PARCEL         PCL         REPLAT         REP           PART         PT         REPORT         REEP           PARTIAL         PTL         REQUIRED         RQD           PARTIAL         PTL         RESERVE         RES           PARTIAL         PTL         RESERVE         RES           PARTISS         PTIES         RESERVATION         RES           PARTISS         PTIES         RESERVATION         RES           PARTIS         PRTN         RESIDENTIAL         RES           PARTIS         PTY         RESOLUTION         RESOL           PARTIS         PPTY         RESOLUTION         REST           PARTIS         PPTY         RESOLUTION         REST           PAYEMENT         PPT         RESOLUTION         REST           PEST         RESUBDIVISION         REST	OUTLOT	OL		
PAID         PD         REFERENCE MONUMENT         RM           PARALLEL         PRL         REGARDING         RE           PARALLEL TO         =         REGULAR         REG           PARALLEL WITH         P/W         RELOCATED         REL           PARCEL         PCL         REPLAT         REP           PART         PART         REPORT         REEP           PARTIAL         PTL         REQUIRED         RQD           PARTIGULARLY         PART         RESERVE         RES           PARTIES         PARTIES         RES         RESCRYE           PARTIES         PTIES         RESERVATION         RESVN           PARTITION         PRIN         RESIDENTIAL         RES           PARTITION         PRIN         RESIDENTIAL         RES           PARTITION         PRIN         RESIDENTIAL         RES           PARTITION         PRIN         RESOLUTION         RESVN           PARTITION         PRIN         RESOLUTION         RESOL           PARTITION         PRIN         RESOLUTION         RESOL           PARTITION         PRIN         RESOLUTION         RESOL           PARTITION         PRESOLUTION		_		
PARALLEL         PRI         REGARDING         RE           PARALLEL TO         =         REGULAR         REG           PARALLEL WITH         .P/W         RELOCATED         .REL           PARCEL         .PCL         .REPLAT         .REP           PART         .PT         .REPORT         .REFP           PARTIAL         .PTL         .REQUIRED         .RQD           PARTIAL         .PTL         .RESURED         .RQD           PARTILES         .PART         .RESERVE         .RES           PARTIES         .PTIES         .RESERVATION         .RESVN           PARTITION         .PRIN         .RESIDENTIAL         .RES           PARTY         .PTY         .RESUDEUTION         .RESON           PARTY         .PTY         .RESUDEUTION         .REST           PARTY         .PYMT         .RESIDENTIAL         .RES           PARTY         .PYMT         .RESIDENTIAL         .REST           PARTY         .PYMT         .RESIDENTIAL         .REST           PARTY         .PYMT         .RESIDENTIAL         .REST           PERMANENT         .PERM         .RESTRUCT         .REST           PERMANENT         .PEST				
PARALLEL TO = REGULAR REG PARALLEL WITH P/W RELOCATED REL PARCEL PCL REPLAT REP PART REP PART PT REPORT REFP PARTIAL PTL REQUIRED RQD PARTICULARLY PART RESERVE RES PARTIES PTIES RESERVATION RESVN PARTITION PRIN RESIDENTIAL RES PARTY PTY RESOLUTION RESOL PAVEMENT PVMT RESTRICT RESTRICT RESUB PERMANENT PERM RESTRICT RESUB PLACE PL REVERSION REV PLAT PLAT RIGHT OF WAY ROW OR RW POINT OF COMMENCEMENT POC RIGHT ANGLES RA POINT OF CURVATURE PC POINT OF TANGENCY PT POINT OF TRESECTION PI POINT OF REVERSE CURVE PC PORTION POR SAID RUNNING RUN REV POINT OF REVERSE CURVE PC PORTION POR SAID SAITARY PRIN RES REV PREMINERY PREM RESTRICT RESTRICT RESTRICT RESTRICT RESUB PRINT POINT PT RIGHT OF WAY ROW OR RW POINT OF CORMENCEMENT POC RIGHT ANGLES RA POINT OF CURVATURE PC RIVER RIGHT ANGLES RA POINT OF TANGENCY PT POINT OF TANGENCY PT ROAD RD POINT OF REVERSE CURVE PC RODS RDS POINT OF REVERSE CURVE PC RODS ROB POINT OF REVERSE CURVE PRC RUNNING RUN OR RUN OR RUN POINT ON CURVE PC PORTION POR SAID SCALED (S) PREMISES PREM SCHOOL SCH PRINCIPAL PRIN SECOND "OR SOR 2ND PRINCIPAL MERIDIAN PRIN MER SECTION SOR SEC PRIVATE PVT SECTION CORNER SCL PRIVATE PVT SECTION CORNER SCL PROJECT PROJECT SECTION SECTION SOR SEC				
PARALLEL WITH P/W RELOCATED REL PARCEL PCL REPLAT REP PART REP PART PT REPORT REEP PARTIAL PTL REQUIRED RQD PARTIAL PTL REQUIRED RQD PARTICULARLY PART RESERVE RES PARTIES PTIES RESERVATION RESVN PARTITION PRIN RESIDENTIAL RES PARTY PTY RESOLUTION RESOLUTION RESOL PAVEMENT PVMT RESTAURANT REST PERMANENT PERM RESTRUCT REST PERMANENT PERM RESUBDIVISION RESU PLACE PL REVERSION REV PLAT PLT RIGHT RT POINT PT RIGHT RT POINT PT RIGHT RAT POINT OF COMMENCEMENT POC RIGHT ANGLES RA POINT OF TANGENCY PT ROAD RD POINT OF TANGENCY PT ROAD RD POINT OF TRISECTION PI ROAD RD POINT OF TRISECTION PI ROAD RD POINT OF REVERSE CURVE PRC POINT OF REVERSE CURVE PRC POSSESSION POSN SAID RUNNING RUN OR RUN POINT ON CURVE POC PORTION POR SAID SCHOOL SCH PRINCIPAL PRIN RECOND SOR SEC PRINCIPAL PRIN RECOND SOR SEC PRINCIPAL PRIN SECOND SOR SEC PRINCIPAL PRIN SCHOOL SCH PRINCIPAL PRIN SCHOOL	PARALLEL	PRL	REGARDING	RE
PARCEL         PCL         REPLAT         REP           PART         PT         REPORT         REP           PARTIAL         PTL         REPORT         RQD           PARTIAL         PTL         REQUIRED         RQD           PARTIES         PART         RESERVE         RES           PARTIES         PTIES         RESERVATION         RESVN           PARTITION         PRIN         RESIDENTIAL         RES           PARTY         PTY         RESOLUTION         RESOL           PARTY         PTY         RESOLUTION         REST           PAVEMENT         PVMT         RESTAURANT         REST           PERMANENT         PERM         RESTRICT         RESTR           PERSONAL ESTATE         PEST         RESUBDIVISION         RESUR           PERSONAL ESTATE         PEST         RESUBDIVISION         RESUR           PERSONAL ESTATE         PEST         RESUBDIVISION         RESUR           PERACE         PL         REVERSION         REV           PLACE         PL         REVERSION         REV           PLAT         PLT         RIGHT ANGLES         RA           POINT OF EBGINNING         POB         RI				
PART         PT         REPORT         REEP           PARTIAL         PTL         REQUIRED         RQD           PARTICULARLY         PART         RESERVE         RES           PARTIES         PTIES         RESERVATION         RESVN           PARTITION         PRTN         RESIDENTIAL         RES           PARTY         PTY         RESOLUTION         RESOL           PAVEMENT         PVMT         RESTRICT         REST           PERMANENT         PERM         RESTRICT         RESTR           PERMANENT         PERM         RESTRICT         RESTR           PERSONAL ESTATE         PEST         RESUBDIVISION         RESUB           PERSONAL ESTATE         PEST         RESUBDIVISION         RESUB           PLACE         PL         REVERSION         REV           PLACE         PL         REVERSION         REV           PLAT         PLT         RIGHT         RY           POINT         PT         RIGHT         MY         ROWOR R/W           POINT OF DEGINNING         POB         RIGHT ANGLES         RA           POINT OF COMMENCEMENT         POC         RIGHT ANGLES         RA           POINT OF TANGENCY </td <td>PARALLEL WITH</td> <td>P/W</td> <td></td> <td></td>	PARALLEL WITH	P/W		
PARTIAL         PTL         REQUIRED         RQD           PARTICULARLY         PART         RESERVE         RES           PARTIES         PTIES         RESERVATION         RESVN           PARTITION         PRTN         RESIDENTIAL         RES           PARTY         PTY         RESOLUTION         RESOL           PAVEMENT         PVMT         RESTAURANT         REST           PERMANENT         PERM         RESTRICT         RESTR           PERSONAL ESTATE         P EST         RESUBIDIVISION         RESUB           PLACE         PL         REVERSION         REV           PLAT         PLT         RIGHT         RT           POINT         PT         RIGHT OF WAY         ROW OR R/W           POINT OF BEGINNING         POB         RIGHT ANGLES         RA           POINT OF COMMENCEMENT         POC         RIGHT ANGLES TO         R/A           POINT OF TANGENCY         PT         ROAD         RD           POINT OF INTERSECTION         PI         ROADWAY         RDWY           POINT OF REVERSE CURVE         PRC         RUNNING         RUN OR RUNG           POINT ON CURVE         POC         ROADWAY         SA	PARCEL	PCL	REPLAT	REP
PARTICULARLY PART RESERVE RES PARTIES PTIES RESERVATION RESVN PARTITION PRIN RESIDENTIAL RES PARTY PARTITION PRIN RESIDENTIAL RES PARTY PTY RESOLUTION RESOL PAVEMENT PVMT RESTAURANT REST PERMANENT PERM RESTRICT RESTR PERSONAL ESTATE PEST RESUBDIVISION RESUB PLACE PL REVERSION REV PLAT PLT RIGHT RT POINT PT RIGHT RT POINT PT RIGHT ANGLES RA POINT OF COMMENCEMENT POC RIGHT ANGLES RA POINT OF COMMENCEMENT POC RIGHT ANGLES RIV POINT OF INTERSECTION PI ROAD RD POINT OF INTERSECTION PI ROAD RD POINT OF COMPOUND CURVE PCC RODS RDS POINT OF COMPOUND CURVE PCC RODS RDS POINT OF REVERSE CURVE PRC PORTION POSN SANITARY SAN PRELIMINARY PRELIM SCALED SI PRELIMINARY PRELIM SCALED SCHOOL SCH PRINCIPAL PRIN SECOND "OR SOR SEC PRINCIPAL MERIDIAN PRIN MER PRINCIPAL MERIDIAN PRIN MER PRINCIPAL MERIDIAN PRIN SECOND "OR SOR SEC PRINCIPAL MERIDIAN PRIN SECOND "OR SOR SEC PRINCIPAL MERIDIAN PRIN MER PROLONG PROJ SERIES SER PROLONG PROJ SERIES SER	PART	PT	REPORT	REEP
PARTIES PTIES RESERVATION RESVN PARTITION PRIN RESIDENTIAL RES PARTY PTY RESOLUTION RESOL PAVEMENT POWT RESTAURANT REST PERMANENT PERM RESTRICT RESTR PERSONAL ESTATE PERM RESTRICT RESUB PLACE PL REVERSION REV PLAT PLT RIGHT RIGHT RIT POINT PT RIGHT OF WAY ROW OR R/W POINT OF BEGINNING POB RIGHT ANGLES RA POINT OF COMMENCEMENT POC RIGHT ANGLES TO R/A POINT OF TANGENCY PT ROAD RID RID ROW OF RIV POINT OF TANGENCY PT ROAD RID ROB	PARTIAL	PTL	REQUIRED	RQD
PARTITION PRTN RESIDENTIAL RES PARTY PTY RESOLUTION RESOL PAVEMENT PYMT RESTAURANT REST PERMANENT PERM RESTRICT RESTR PERSONAL ESTATE PEST RESUBUIVSION RESUB PLACE PL REVERSION REV PLAT PLT RIGHT RT POINT PT RIGHT RAGLES RA POINT OF EGINNING POB RIGHT ANGLES RA POINT OF COMMENCEMENT POC RIGHT ANGLES RIV POINT OF TANGENCY PT ROAD RD POINT OF INTERSECTION PI ROAD RD POINT OF INTERSECTION PI ROAD RD POINT OF REVERSE CURVE PRC RUNNING RUN OR RUN POINT OF REVERSE CURVE PRC POCTOR PORTION POR SAID SANITARY SAN PRELIMINARY PRELIM SCALED (S) PREMISES PREM SCHOOL SCH PRINCIPAL MERIDIAN PRIN MER PRINCIPAL MERIDIAN PRIN MER PRINCIPAL MERIDIAN PRIN MER PRINCIPAL MERIDIAN PRIN MER PROLONG PROL PRINCIPAL MERIDIAN PRIN MER PROLONG PROL PROL PROLONG PROL PROL PROLONG PROL PROL PROL PROL PROL PROL PROL PROL	PARTICULARLY	PART	RESERVE	RES
PARTY PTY RESOLUTION RESOL PAVEMENT PVMT RESTAURANT REST PERMANENT PERM RESTRICT RESTR PERSONAL ESTATE PEST RESUBDIVISION RESUB PLACE PL REVERSION REV PLAT PLT RIGHT RT POINT PT RIGHT OF WAY ROW OR R/W POINT OF BEGINNING POB RIGHT ANGLES RA POINT OF COMMENCEMENT POC RIGHT ANGLES ROW POINT OF TANGENCY PT ROAD RD POINT OF INTERSECTION PI ROAD RD POINT OF REVERSE CURVE PC RUNNING RUNNING RUN OR RUN POINT OF REVERSE CURVE PC PORTION POR SAID SD POSSESSION POSN SANITARY SAN PRELIMINARY PRELIM SCALED (S) PREMISES PREM SCHOOL SCH PRINCIPAL PRIN SECOND "OR SOR SCE PRIVATE POP PRINCIPAL PRIN SECOND SOR SCE PRIVATE PRO PRINCIPAL PRIN SECOND SOR SCE PRIVATE PRIVATE SECTION SOR SCE PROJECT PROJ SERIES SER	PARTIES	PTIES	RESERVATION	RESVN
PAVEMENT PVMT RESTAURANT REST PERMANENT PERM RESTRICT RESURP PERSONAL ESTATE PEST RESUBDIVISION RESUB PLACE PL REVERSION REV PLAT PLT RIGHT RT POINT PT RIGHT OF WAY ROW OR R/W POINT OF BEGINNING POB RIGHT ANGLES RA POINT OF COMMENCEMENT POC RIGHT ANGLES TO R/A POINT OF TANGENCY PT ROAD RD POINT OF INTERSECTION PI ROAD RD POINT OF REVERSE CURVE PCC RODS RDS POINT OF REVERSE CURVE PRC RUNNING RUN OR RUN OR RUN POINT OF REVERSE CURVE PCC RODS ROBS RDS POSSESSION POSN SAID SAID SD POSSESSION POSN SAID SAID SCHEDE PORTION PRELIM SCALED (S) PREMISES PREM SCHOOL SCH PRINCIPAL PRIN SECOND "OR SOR SCH PRINCIPAL PRIN SECOND "OR SOR SCH PRINCIPAL PRIN SECOND "OR SOR SCH PRINCIPAL PRIN SECOND SOR SCC PRIVATE PVT SECTION SOR SC PROJECT PROJ SERIES SER PROJONG PROJ SERIES SER	PARTITION	PRTN	RESIDENTIAL	RES
PERMANENT PERM RESTRICT RESTR  PERSONAL ESTATE PEST RESUBDIVISION RESUB  PLACE PL REVERSION REV  PLAT PLT RIGHT RT  POINT PT RIGHT OF WAY ROW OR R/W  POINT OF BEGINNING POB RIGHT ANGLES RA  POINT OF COMMENCEMENT POC RIGHT ANGLES TO RIA  POINT OF TANGENCY PT ROAD RD  POINT OF INTERSECTION PI ROADWAY RDWY  POINT OF COMPOUND CURVE PCC RODS RDS  POINT OF REVERSE CURVE PRC RUNNING RUN OR RELIMINARY PRELIM SCALED (S)  PREMISES PREM SCHOOL SCH  PRINCIPAL PRIN SECOND TOR SOR SECHED  PRINCIPAL PRIN SECOND TOR SOR SECHED  PRINCIPAL PRIN SECOND TOR SOR SOR SECHED  PRINCIPAL PRIN SECOND SOR SECHED  PRINCIPAL PRIN SECTION CORNER S/C  PROJECT PROJ SERIES SER  PROLONG PROL SHERIFFS DEED SD	PARTY	PTY	RESOLUTION	RESOL
PERMANENT PERM RESTRICT RESTR  PERSONAL ESTATE PEST RESUBDIVISION RESUB  PLACE PL REVERSION REV  PLAT PLT RIGHT RT  POINT PT RIGHT OF WAY ROW OR R/W  POINT OF BEGINNING POB RIGHT ANGLES RA  POINT OF COMMENCEMENT POC RIGHT ANGLES TO RIA  POINT OF TANGENCY PT ROAD RD  POINT OF INTERSECTION PI ROADWAY RDWY  POINT OF COMPOUND CURVE PCC RODS RDS  POINT OF REVERSE CURVE PRC RUNNING RUN OR RELIMINARY PRELIM SCALED (S)  PREMISES PREM SCHOOL SCH  PRINCIPAL PRIN SECOND TOR SOR SECHED  PRINCIPAL PRIN SECOND TOR SOR SECHED  PRINCIPAL PRIN SECOND TOR SOR SOR SECHED  PRINCIPAL PRIN SECOND SOR SECHED  PRINCIPAL PRIN SECTION CORNER S/C  PROJECT PROJ SERIES SER  PROLONG PROL SHERIFFS DEED SD	PAVEMENT	PVMT		
PLACE PL REVERSION REV PLAT PLT RIGHT RT POINT PT RIGHT OF WAY ROW OR R/W POINT OF BEGINNING POB RIGHT ANGLES RA POINT OF COMMENCEMENT POC RIGHT ANGLES TO R/A POINT OF CURVATURE PC RIVER RIV POINT OF INTERSECTION PI ROAD RD POINT OF TANGENCY PT ROAD RD POINT OF COMPOUND CURVE PCC RODS RDS POINT OF REVERSE CURVE PRC RUNNING RUN OR RUNG POINT ON CURVE POC PORTION POR SAID SD POSSESSION POSN SANITARY SAN PRELIMINARY PRELIM SCALED (S) PREMISES PREM SCHOOL SCH PRINCIPAL PRIN SECOND "OR SOR SEC PRINCIPAL PRIN SECOND "OR SOR SEC PRIVATE PRO SECTION SOR SEC PRIVATE PRO SECTION SOR SEC PRIVATE PRIVATE POS SECTION SOR SEC PRIVATE PRIVATE PRIVATE SECTION SOR SEC PRIVATE PRIVATE PRIVATE SECTION SOR SEC PRIVATE PRIVATE PRIVATE SECTION SOR SEC PRIVATE PRIVATE PRO SECTION SECOND SCH PRIVATE PRIVATE PRO SECTION SOR SEC PROJECT PROJ SERIES SER			RESTRICT	RESTR
PLACE PL REVERSION REV PLAT PLT RIGHT RT POINT PT RIGHT OF WAY ROW OR R/W POINT OF BEGINNING POB RIGHT ANGLES RA POINT OF COMMENCEMENT POC RIGHT ANGLES TO R/A POINT OF CURVATURE PC RIVER RIV POINT OF INTERSECTION PI ROAD RD POINT OF TANGENCY PT ROAD RD POINT OF COMPOUND CURVE PCC RODS RDS POINT OF REVERSE CURVE PRC RUNNING RUN OR RUNG POINT ON CURVE POC PORTION POR SAID SD POSSESSION POSN SANITARY SAN PRELIMINARY PRELIM SCALED (S) PREMISES PREM SCHOOL SCH PRINCIPAL PRIN SECOND "OR SOR SEC PRINCIPAL PRIN SECOND "OR SOR SEC PRIVATE PRO SECTION SOR SEC PRIVATE PRO SECTION SOR SEC PRIVATE PRIVATE POS SECTION SOR SEC PRIVATE PRIVATE PRIVATE SECTION SOR SEC PRIVATE PRIVATE PRIVATE SECTION SOR SEC PRIVATE PRIVATE PRIVATE SECTION SOR SEC PRIVATE PRIVATE PRO SECTION SECOND SCH PRIVATE PRIVATE PRO SECTION SOR SEC PROJECT PROJ SERIES SER	PERSONAL ESTATE	PEST	RESUBDIVISION	RESUB
PLAT PLT RIGHT RT POINT PT RIGHT OF WAY ROW OR R/W POINT OF BEGINNING POB RIGHT ANGLES RA POINT OF COMMENCEMENT POC RIGHT ANGLES TO R/A POINT OF CURVATURE PC RIVER RIV POINT OF TANGENCY PT ROAD RD POINT OF INTERSECTION PI ROADWAY RDWY POINT OF COMPOUND CURVE PCC RODS RDS POINT OF REVERSE CURVE PRC RUNNING RUN OR RUN OR RUN OR RUN OR POINT ON CURVE POC PORTION POR SAID SD POSSESSION POSN SANITARY SAN PRELIMINARY PRELIM SCALED (S) PREMISES PREM SCHOOL SCH PRINCIPAL PRIN SECOND "OR SOR 2ND PRINCIPAL PRIN SECOND SCH PRINCIPAL PRIN SECTION SOR SEC PRIVATE DRIVE PD SECTION LINE S/L PRIVATE PVT SECTION CORNER S/C PROJECT PROJ SERIES SER				
POINT PT RIGHT OF WAY ROW OR R/W POINT OF BEGINNING POB RIGHT ANGLES RA POINT OF COMMENCEMENT POC RIGHT ANGLES TO R/A POINT OF CURVATURE PC RIVER RIV POINT OF TANGENCY PT ROAD RD POINT OF INTERSECTION PI ROADWAY RDWY POINT OF COMPOUND CURVE PCC RODS RDS POINT OF REVERSE CURVE PRC RUNNING RUN OR RUN OR RUN OR POINT ON CURVE POC PORTION POR SAID SANITARY SAN PRELIMINARY PRELIM SCALED (S) PREMISES PREM SCHOOL SCH PRINCIPAL PRIN SECOND "OR S OR 2ND PRINCIPAL PRIN SECOND "OR S OR 2ND PRINCIPAL PRIN SECOND "OR S OR 2ND PRINCIPAL PRIN SECOND SOR SEC PRIVATE DRIVE PD SECTION CORNER S/C PROJECT PROJ SERIES SER PROLONG PROJ SERIES SER	PLAT	PLT		
POINT OF BEGINNING. POB RIGHT ANGLES. RA POINT OF COMMENCEMENT POC RIGHT ANGLES TO. R/A POINT OF COMMENCEMENT POC RIGHT ANGLES TO. R/A POINT OF CURVATURE PC RIVER RIV POINT OF TANGENCY PT ROAD RD POINT OF INTERSECTION PI ROADWAY RDWY POINT OF COMPOUND CURVE PCC RODS RDS POINT OF REVERSE CURVE PRC RUNNING. RUN OR RUNG POINT ON CURVE POC PORTION POR SAID SD POSSESSION POSN SANITARY SAN PRELIMINARY PRELIM SCALED (S) PREMISES PREM SCHOOL SCH PRINCIPAL PRIN SECOND "OR SOR 2ND PRINCIPAL PRIN SECOND "OR SOR 2ND PRINCIPAL PRIN SECTION SOR SEC PRIVATE DRIVE PD SECTION LINE S/L PRIVATE PVT SECTION CORNER S/C PROJECT PROJ SERIES SER PROLONG PROL SHERIFF'S DEED SD				
POINT OF COMMENCEMENT POC RIGHT ANGLES TO R/A POINT OF CURVATURE PC RIVER RIV POINT OF TANGENCY PT ROAD RD POINT OF INTERSECTION PI ROADWAY RDWY POINT OF COMPOUND CURVE PCC RODS RDS POINT OF REVERSE CURVE PRC RUNNING RUN OR RUNG POINT ON CURVE POC PORTION POR SAID SD POSSESSION POSN SANITARY SAN PRELIMINARY PRELIM SCALED (S) PREMISES PREM SCHOOL SCH PRINCIPAL PRIN SECOND "OR SOR SEC PRIVATE DRIVE PD SECTION LINE S/L PRIVATE DRIVE PD SECTION CORNER S/C PROJECT PROJ SERIES SER PROLONG PROJ	10111		140111 01 11111	
POINT OF CURVATURE PC RIVER RIVER POINT OF TANGENCY PT ROAD RD POINT OF INTERSECTION PI ROADWAY RDWY POINT OF INTERSECTION PI ROADWAY RDWY POINT OF COMPOUND CURVE PCC RODS RDS POINT OF REVERSE CURVE PRC RUNNING RUN OR R				
POINT OF TANGENCY PT ROAD RD POINT OF INTERSECTION PI ROADWAY RDWY POINT OF COMPOUND CURVE PCC RODS RDS POINT OF REVERSE CURVE PRC RUNNING RUN OR RUN				
POINT OF INTERSECTIONPIROADWAYRDWYPOINT OF COMPOUND CURVEPCCRODSRDSPOINT OF REVERSE CURVEPRCRUNNINGRUN OR RUNGPOINT ON CURVEPOCPORTIONPORSAIDSDPOSSESSIONPOSNSANITARYSANPRELIMINARYPRELIMSCALED(S)PREMISESPREMSCHOOLSCHPRINCIPALPRINSECOND"OR S OR 2NDPRINCIPAL MERIDIANPRIN MERSECTIONS OR SECPRIVATE DRIVEPDSECTION LINES/LPRIVATEPVTSECTION CORNERS/CPROJECTPROJSERIESSERPROLONGPROLSHERIFF'S DEEDSD				
POINT OF COMPOUND CURVE PCC RODS RUNNING RUN OR RUNG POINT OF REVERSE CURVE PRC RUNNING RUNG POINT ON CURVE POC  PORTION POR SAID SD  POSSESSION POSN SANITARY SAN  PRELIMINARY PRELIM SCALED (S)  PREMISES PREM SCHOOL SCH  PRINCIPAL PRIN SECOND "OR SOR 2ND  PRINCIPAL MERIDIAN PRIN MER SECTION SOR SEC  PRIVATE DRIVE PD SECTION LINE S/L  PRIVATE DRIVE PVT SECTION CORNER S/C  PROJECT PROJ SERIES SER  PROLONG PROL SHERIF'S DEED SD				
POINT OF REVERSE CURVE         PRC         RUNNING         RUN OR RUNG           POINT ON CURVE         POC         PORTION         SAID         SD           PORTION         POR         SAID         SD           POSSESSION         POSN         SANITARY         SAN           PRELIMINARY         PRELIM         SCALED         (S)           PREMISES         PREM         SCHOOL         SCH           PRINCIPAL         PRIN         SECOND         " OR S OR 2ND           PRINCIPAL MERIDIAN         PRIN MER         SECTION         S OR SEC           PRIVATE DRIVE         PD         SECTION LINE         S/L           PRIVATE         PVT         SECTION CORNER         S/C           PROJECT         PROJ         SERIES         SER           PROLONG         PROL         SHERIFF'S DEED         SD				
POINT ON CURVE         POC           PORTION         POR         SAID         SD           POSSESSION         POSN         SANITARY         SAN           PRELIMINARY         PRELIM         SCALED         (S)           PREMISES         PREM         SCHOOL         SCH           PRINCIPAL         PRIN         SECOND         " OR S OR 2ND           PRINCIPAL MERIDIAN         PRIN MER         SECTION         S OR SEC           PRIVATE DRIVE         PD         SECTION LINE         S/L           PRIVATE         PVT         SECTION CORNER         S/C           PROJECT         PROJ         SERIES         SER           PROLONG         PROL         SHERIFF'S DEED         SD				
PORTION         POR         SAID         SD           POSSESSION         POSN         SANITARY         SAN           PRELIMINARY         PRELIM         SCALED         (S)           PREMISES         PREM         SCHOOL         SCH           PRINCIPAL         PRIN         SECOND         " OR S OR 2ND           PRINCIPAL MERIDIAN         PRIN MER         SECTION         S OR SEC           PRIVATE DRIVE         PD         SECTION LINE         S/L           PRIVATE         PVT         SECTION CORNER         S/C           PROJECT         PROJ         SERIES         SER           PROLONG         PROL         SHERIFF'S DEED         SD			RUNNING	RUN OR RUNG
POSSESSION         POSN         SANITARY         SAN           PRELIMINARY         PRELIM         SCALED         (S)           PREMISES         PREM         SCHOOL         SCH           PRINCIPAL         PRIN         SECOND         " OR S OR 2ND           PRINCIPAL MERIDIAN         PRIN MER         SECTION         S OR SEC           PRIVATE DRIVE         PD         SECTION LINE         S/L           PRIVATE         PVT         SECTION CORNER         S/C           PROJECT         PROJ         SERIES         SER           PROLONG         PROL         SHERIFF'S DEED         SD			GAVD.	an-
PRELIMINARY         PRELIM         SCALED         (S)           PREMISES         PREM         SCHOOL         SCH           PRINCIPAL         PRIN         SECOND         " OR S OR 2ND           PRINCIPAL MERIDIAN         PRIN MER         SECTION         S OR SEC           PRIVATE DRIVE         PD         SECTION LINE         S/L           PRIVATE         PVT         SECTION CORNER         S/C           PROJECT         PROJ         SERIES         SER           PROLONG         PROL         SHERIFF'S DEED         SD				
PREMISESPREMSCHOOLSCHPRINCIPALPRINSECOND"OR S OR 2NDPRINCIPAL MERIDIANPRIN MERSECTIONS OR SECPRIVATE DRIVEPDSECTION LINES/LPRIVATEPVTSECTION CORNERS/CPROJECTPROJSERIESSERPROLONGPROLSHERIFF'S DEEDSD				
PRINCIPALPRINSECOND" OR S OR 2NDPRINCIPAL MERIDIANPRIN MERSECTIONS OR SECPRIVATE DRIVEPDSECTION LINES/LPRIVATEPVTSECTION CORNERS/CPROJECTPROJSERIESSERPROLONGPROLSHERIFF'S DEEDSD				· /
PRINCIPAL MERIDIANPRIN MERSECTIONS OR SECPRIVATE DRIVEPDSECTION LINES/LPRIVATEPVTSECTION CORNERS/CPROJECTPROJSERIESSERPROLONGPROLSHERIFF'S DEEDSD				
PRIVATE DRIVE PD SECTION LINE S/L PRIVATE PVT SECTION CORNER S/C PROJECT PROJ SERIES SER PROLONG PROL SHERIFF'S DEED SD				
PRIVATEPVTSECTION CORNERS/CPROJECTPROJSERIESSERPROLONGPROLSHERIFF'S DEEDSD				
PROJECT PROJ SERIES SER PROLONG PROL SHERIFF'S DEED SD	PRIVATE DRIVE	PD		
PROLONG	PRIVATE	PVT	SECTION CORNER	S/C
	PROJECT	PROJ		
PROLONGATIONPR OL SIGNATURESIG	PROLONG	PROL	SHERIFF'S DEED	SD
	PROLONGATION	PR OL	SIGNATURE	SIG

# ABBREVIATIONS AND TERMS USED IN CONDENSING DESCRIPTIONS

SIXTEENTH SECTION	1/16
SOUTH	S
SOUTHEAST	
SOUTHEASTERLY	
SOUTHERLY	
SOUTHWESTERLY	SWLY
SPECIAL MEANDER CORNER	SMC
SQUARE	SO
STAKE	•
STAMPS	
STANDARD	
STANDARD PARALLEL	STAN PAR
STARTING	STG
STATE TRUNK HIGHWAY	STH
STATION	STA
STREET	
SUBDIVISION	
SUBJECT	SUBJ
SUPERVISOR	SUPER
TANGENT	TAN
TANGENT LENGTH OF CURVE	
TAX DEED	
TAX EXEMPT	TX
TAX SALE	TXS
TEMPORARY	TEMP
TERMINATE	
TERMINATION OF JOINT TENANCY	
TERMINATION OF LIFE ESTATE	T LEST
mrvmv v om	
THENCE	TH
THEREOF	
THEREOF	THRF
THEREOF	THRF THON
THEREOF THEREON THEREFORE	THRF THON THFRE
THEREOF THEREON THEREFORE THROUGH	THRF THON THFRE THRU
THEREOF THEREON THEREFORE	THRF THON THFRE THRU
THEREOF THEREON THEREFORE THROUGH	THRF THON THFRE THRU TOG
THEREOF THEREON THEREFORE THROUGH TOGETHER.	THRFTHONTHFRETHRUTOG
THEREOF THEREON THEREFORE THROUGH TOGETHER TOGETHER WITH TOWN	THRFTHONTHFRETHRUTOGTOG/WIT OR TN
THEREOF	THRFTHONTHFRETHRUTOGTOG/WIT OR TNT OR TP OR TWP
THEREOF THEREON THEREFORE THROUGH TOGETHER TOGETHER WITH TOWN TOWNSHIP TRACT	THRFTHONTHFRETHRUTOGTOG/WIT OR TNT OR TP OR TWP
THEREOF THEREON THEREFORE THROUGH TOGETHER TOGETHER WITH TOWN TOWNSHIP TRACT TRIANGULATION	THRFTHONTHFRETHRUTOGTOG/WIT OR TNT OR TP OR TWPTRTRI
THEREOF THEREON THEREFORE THROUGH TOGETHER TOGETHER WITH TOWN TOWNSHIP TRACT	THRFTHONTHFRETHRUTOGTOG/WIT OR TNT OR TP OR TWPTRTRI
THEREOF THEREON THEREFORE THROUGH TOGETHER TOGETHER WITH TOWN TOWNSHIP TRACT TRIANGULATION	THRFTHONTHFRETHRUTOGTOG/WIT OR TNT OR TP OR TWPTRTRI
THEREOF THEREON THEREFORE THROUGH TOGETHER TOGETHER WITH TOWN TOWNSHIP TRACT TRIANGULATION	THRFTHONTHFRETHRUTOGTOG/WIT OR TNT OR TP OR TWPTRTRITRI
THEREOF THEREON THEREFORE THROUGH TOGETHER TOGETHER WITH TOWN TOWNSHIP TRACT TRIANGULATION TRUST DEED UNDER	THRFTHONTHFRETHRUTOGTOG/WIT OR TNT OR TP OR TWPTRTRITD
THEREOF THEREON THEREFORE THROUGH TOGETHER TOGETHER WITH TOWN TOWNSHIP TRACT TRIANGULATION TRUST DEED UNDER UNDIVIDED	THRFTHONTHFRETHRUTOGTOG/WIT OR TNT OR TP OR TWPTRTRITD
THEREOF THEREON THEREFORE THROUGH TOGETHER TOGETHER WITH TOWN TOWNSHIP TRACT TRIANGULATION TRUST DEED UNDER UNDER UNDIVIDED UNINCORPORATED	THRFTHONTHFRETHRUTOGTOG/WIT OR TNT OR TP OR TWPTRTRITD
THEREOF THEREON THEREFORE THROUGH TOGETHER TOGETHER WITH TOWN TOWNSHIP TRACT TRIANGULATION TRUST DEED  UNDER UNDER UNDIVIDED UNINCORPORATED UNITED STATES COAST &	THRFTHONTHFRETHRUTOGTOG/WIT OR TNT OR TP OR TWPTRTRITD
THEREOF THEREON THEREFORE THROUGH TOGETHER TOGETHER WITH TOWN TOWNSHIP TRACT TRIANGULATION TRUST DEED  UNDER UNDER UNDIVIDED UNINCORPORATED UNITED STATES COAST & GEODETIC SURVEY	THRFTHONTHFRETHRUTOGTOG/WIT OR TNT OR TP OR TWPTRTRITD
THEREOF THEREON THEREFORE THROUGH TOGETHER TOGETHER WITH TOWN TOWNSHIP TRACT TRIANGULATION TRUST DEED  UNDER UNDER UNDIVIDED UNINCORPORATED UNITED STATES COAST &	THRFTHONTHFRETHRUTOGTOG/WIT OR TNT OR TP OR TWPTRTRITD
THEREOF THEREON THEREFORE THROUGH TOGETHER TOGETHER WITH TOWN TOWNSHIP TRACT TRIANGULATION TRUST DEED  UNDER UNDER UNDIVIDED UNINCORPORATED UNITED STATES COAST & GEODETIC SURVEY	THRFTHONTHFRETHRUTOGTOG/WIT OR TNT OR TP OR TWPTRTRITDUNDUNDUNDUNINCUSC & GS
THEREOF THEREON THEREFORE THROUGH TOGETHER TOGETHER WITH TOWN TOWNSHIP TRACT TRIANGULATION TRUST DEED.  UNDER UNDER UNDIVIDED UNINCORPORATED UNITED STATES COAST & GEODETIC SURVEY UNITED STATES GEOLOGICAL SURVEY	THRFTHONTHFRETHRUTOGTOG/WIT OR TNT OR TP OR TWPTRTDUNDUNDUNDUNINCUSC & GS
THEREOF THEREON THEREFORE THROUGH TOGETHER TOGETHER WITH TOWN TOWNSHIP TRACT TRIANGULATION TRUST DEED.  UNDER UNDER UNDIVIDED UNINCORPORATED UNITED STATES COAST & GEODETIC SURVEY UNITED STATES GEOLOGICAL	THRFTHONTHFRETHRUTOGTOG/WIT OR TNT OR TP OR TWPTRTDUNDUNDUNDUNINCUSC & GS
THEREOF THEREON THEREFORE THROUGH TOGETHER TOGETHER WITH TOWN TOWNSHIP TRACT TRIANGULATION TRUST DEED  UNDER UNDIVIDED UNINCORPORATED UNITED STATES COAST & GEODETIC SURVEY UNITED STATES GEOLOGICAL SURVEY UNITED STATES HIGHWAY	THRFTHONTHFRETHRUTOGTOG/WIT OR TNT OR TP OR TWPTRTDUNDUNDUNINCUSC & GSUSGSUS HWY
THEREOF THEREON THEREFORE THROUGH TOGETHER TOGETHER WITH TOWN TOWNSHIP TRACT TRIANGULATION TRUST DEED  UNDER UNDER UNDIVIDED UNINCORPORATED UNITED STATES COAST & GEODETIC SURVEY UNITED STATES GEOLOGICAL SURVEY UNITED STATES HIGHWAY	THRFTHONTHFRETHRUTOGTOG/WIT OR TNT OR TP OR TWPTRTRITDUNDUNDUNDUNINCUSC & GSUSGSUSGS
THEREOF THEREON THEREON THEREFORE THROUGH TOGETHER TOGETHER WITH TOWN TOWNSHIP TRACT TRIANGULATION TRUST DEED UNDER UNDER UNDIVIDED UNINCORPORATED UNITED STATES COAST & GEODETIC SURVEY UNITED STATES GEOLOGICAL SURVEY UNITED STATES HIGHWAY VACATED VARIATION	THRFTHONTHFRETHRUTOGTOG/WIT OR TNT OR TP OR TWPTRTDUNDUNDUNDUNINCUSC & GSUSGSUSGSUSGSUSGSUVAR
THEREOF THEREON THEREFORE THROUGH TOGETHER TOGETHER WITH TOWN TOWNSHIP TRACT TRIANGULATION TRUST DEED  UNDER UNDER UNDIVIDED UNINCORPORATED UNITED STATES COAST & GEODETIC SURVEY UNITED STATES GEOLOGICAL SURVEY UNITED STATES HIGHWAY	THRFTHONTHFRETHRUTOGTOG/WIT OR TNT OR TP OR TWPTRTDUNDUNDUNDUNINCUSC & GSUSGSUSGSUSGSUSGSUVAR
THEREOF THEREON THEREON THEREFORE THROUGH TOGETHER TOGETHER WITH TOWN TOWNSHIP TRACT TRIANGULATION TRUST DEED UNDER UNDER UNDIVIDED UNINCORPORATED UNITED STATES COAST & GEODETIC SURVEY UNITED STATES GEOLOGICAL SURVEY UNITED STATES HIGHWAY VACATED VARIATION	THRFTHONTHFRETHRUTOGTOG/WIT OR TNT OR TP OR TWPTRTRITDUNDUNDUNDCUNINCUSG & GSUSGSUS HWYVACVARVDE
THEREOF THEREON THEREFORE THROUGH TOGETHER TOGETHER WITH TOWN TOWNSHIP TRACT TRIANGULATION TRUST DEED  UNDER UNDER UNDIVIDED UNINCORPORATED UNITED STATES COAST & GEODETIC SURVEY UNITED STATES GEOLOGICAL SURVEY UNITED STATES HIGHWAY  VACATED VARIATION VENDEE	THRFTHONTHFRETHRUTOGTOG/WIT OR TNT OR TP OR TWPTRTDUNDUNDUNDUNINCUSC & GSUSGSUS HWYVACVARVDEVDR
THEREOF THEREON THEREFORE THROUGH TOGETHER TOGETHER WITH TOWN TOWNSHIP TRACT TRIANGULATION TRUST DEED  UNDER UNDIVIDED UNINCORPORATED UNITED STATES COAST & GEODETIC SURVEY UNITED STATES GEOLOGICAL SURVEY UNITED STATES HIGHWAY  VACATED VARIATION VENDEE VENDOR VILLAGE	THRFTHONTHFRETHRUTOGTOG/WIT OR TNT OR TP OR TWPTRTDUNDUNDUNDUNINCUSC & GSUSGSUS HWYVACVARVDEVURVIL
THEREOF THEREON THEREFORE THROUGH TOGETHER TOGETHER WITH TOWN TOWNSHIP TRACT TRIANGULATION TRUST DEED  UNDER UNDIVIDED UNINCORPORATED UNITED STATES COAST & GEODETIC SURVEY UNITED STATES GEOLOGICAL SURVEY UNITED STATES HIGHWAY  VACATED VARIATION VENDEE VENDOR	THRFTHONTHFRETHRUTOGTOG/WIT OR TNT OR TP OR TWPTRTDUNDUNDUNDUNINCUSC & GSUSGSUS HWYVACVARVDEVURVIL
THEREOF THEREON THEREFORE THROUGH TOGETHER TOGETHER WITH TOWN TOWNSHIP TRACT TRIANGULATION TRUST DEED  UNDER UNDIVIDED UNINCORPORATED UNITED STATES COAST & GEODETIC SURVEY UNITED STATES GEOLOGICAL SURVEY UNITED STATES HIGHWAY  VACATED VARIATION VENDEE VENDOR VILLAGE	THRFTHONTHFRETHRUTOGTOG/WIT OR TNT OR TP OR TWPTRTDUNDUNDUNDUNINCUSC & GSUSGSUS HWYVACVARVDEVDRVVIL

WES1	W
WESTERLY	WLY
WHICH OR WHENCE	WH
WITH	WI
WITNESS CORNER	WC
WITNESS POINT	WP
YARD	YD
YEAR	YR
N 1/4 CORNER	N1/4C
S 1/4 CORNER	S1/4C
E 1/4 CORNER	E1/4C
W 1/4 CORNER	W1/4C

5-58 REVISED 12/06

# CHAPTER 6 REAL PROPERTY ASSESSMENT-SPECIAL

The items included in this section are taxed or assessed differently than real property that is subject to the general tax rate.

While the cardinal rule of taxation under the Wisconsin Constitution is uniformity, exceptions have been made by the legislature. Some exceptions, such as the taxation of forest lands, are specifically mentioned in the Constitution.

The purpose of this section is to bring to the assessor's attention the special laws that affect the taxation or assessment of special property. Since most of these laws are quite detailed, only a brief discussion will be given in the following pages. The assessor should contact the Supervisor of Equalization if there are any problems involving these areas.

#### **FOREST LANDS**

Forest land can be taxed under one of two programs: Forest Crop Law or Managed Forest Law. Forest Crop Law applies to land entered under the program prior to January 1, 1986. All lands in the program will continue to be taxed under the program until their contracts expire or are withdrawn or converted. As of January 1, 1986, all new applications for taxation of forest land are subject to the Managed Forest Land.

Questions regarding the qualification of forest land under any of these programs should be directed to:

Department of Natural Resources Forest Tax Section P.O. Box 7963 Madison, Wisconsin 53707 608-266-3545 or 608-266-8019

#### **FOREST CROP LAW**

The Forest Crop Law was passed in 1927 to encourage sound forestry practices and to stimulate the economies of the northern counties. Prior to 1927, forest land was assessed on the value of the land plus the value of the standing timber crop. This method encouraged premature cutting of timber and discouraged long-term investment in forestry. Under the Forest Crop Law (ss. 77.01 to 77.14, Stats.), forest land which has been entered under the law is taxed at a constant annual rate while the timber is taxed according to its value when harvested.

In order to be classified as forest cropland the property owner must petition the Department of Natural Resources and the following requirements must be met:

- 1. The land must be an entire quarter-quarter section, fractional lot, or government lot as determined by the U.S. Government survey plat.
- 2. The highest and best use of the land must be for growing timber and other forest crops.
- 3. Any improvements must be minimal and must be related to forestry use. NOTE: Buildings on forest cropland are assessed as personal property.
- 4. Non-productive land cannot exceed 20% of the total area, except under unusual circumstances.
- 5. All persons holding encumbrances upon the land must join in the petition to have the land classed as forest cropland.

6_	_1	1	Revised 12/0	14
D-	- 1	· <b> </b>	Reviseu 12/0	J <del>4</del>

The Department of Natural Resources will investigate the petition. If all the requirements are met, the petition is granted on the condition, that all unpaid taxes against the property are paid within 30 days. If the taxes are not paid within the 30 days, the request is denied. All orders issued by the Department of Natural Resources on or before November 20 of any year take effect on January 1 of the following calendar year.

The granting of the petition creates a contract between the Department of Natural Resources and the owner with the following conditions:

- 1. The contract runs for 25 or 50 years at the option of the owner, at the time the petition is filed.
- 2. The contract remains in force if the land ownership changes.
- 3. The owner agrees to allow the public to hunt and fish on the land subject to regulations of the Department of Natural Resources; to practice sound forest management; to file a notice of intent to harvest timber at least 30 days prior to cutting; and to file a report of products harvested within 30 days of completion of cutting.

The owner may voluntarily withdraw the land from the program; however, if the owner fails to honor the contract, the Department of Natural Resources may cancel the contract. In either case, the owner must pay back taxes on the land. The back taxes are determined by the Department of Revenue based on what the taxes would have been if the property had been subject to general property taxes. This is why the assessor must value the forest cropland property each year on the assessment roll. When any forest cropland is withdrawn, the property is subsequently assessed and taxed as if the property had never been under this category.

The assessor is notified of the orders of entry and withdrawal of forest cropland by the Department of Natural Resources. It is only after receiving the order that the assessor can reclassify forest cropland. There are three classifications of land under this law:

# Regular Classification (10 cents per acre)

This classification includes land entered into forest cropland prior to January 1, 1972. The land must be located within a forest protection district, meet the requirements of the law, and be 40 or more acres of forest land. The owner pays a tax of 10 cents per acre each year to the taxation district treasurer. The Department of Natural Resources pays 20 cents per acre annually to the taxation district treasurer. In addition, the owner pays a tax of 10 percent of the stumpage value of the timber (when it is cut) to the Department of Natural Resources, which is shared with the town and county.

There is a column in the assessment roll for Private Forest Croplands. The assessor enters code 1 for land entered prior to 1972, the number of acres, and the value of this acreage.

#### Regular Classification (83 cents per acre)

This classification includes land entered in forest cropland after December 31, 1971. The land must meet the same requirements as the land taxed at 10 cents per acre. Currently, the owner pays a tax of 83 cents per acre each year to the taxation district treasurer. The 83-cent figure can be recalculated every 10 years by the Department of Revenue to generate revenue more consistent with current conditions. The Department of Natural Resources pays 20 cents per acre annually to the taxation district treasurer. The owner pays a severance tax of 10 percent of the stumpage value of the harvested timber to the Department of Natural Resources which is shared with the town and county.

This land is entered on the assessment roll under Private Forest Croplands. The assessor enters code 2 for land entered after December 31, 1971, the number of acres, and the value of this acreage.

# Special Classification (20 cents per acre)

In 1949, the legislature created a special classification of forest cropland. This includes forest land that meets all the requirements of the law but is outside a forest protection district. The owner pays a tax of 20 cents per acre each year to the taxation district treasurer. The owner does not pay any tax for harvesting timber and the Department of Natural Resources does not pay any money to the town or village. No lands are currently being entered under this classification because all such land is now in a forest protection district. However, there are lands that are still under contract as special classification and must be taxed under this provision.

These lands are also entered on the assessment roll under Private Forest Croplands. The assessor enters these lands under code 3 for special classification, the number of acres, and the value of this acreage.

#### **MANAGED FOREST LAW**

The Managed Forest Law (ss. 77.80 to 77.91, Stats.) was created in 1985 to replace the Forest Crop and Woodland Tax laws. Existing Forest Crop and Woodland Tax contracts and taxation procedures will continue until expiration of the contracts. All new land or any land from expired contracts must be entered under the Managed Forest Law to receive special taxation. The land entered under the Managed Forest Law is taxed at a constant rate per acre. The owner pays a yield tax of 5 percent of the stumpage value of any harvested timber to the Department of Natural Resources.

In order to qualify for the Managed Forest Law, the land must meet the following conditions:

- 1. Be at least 10 contiguous acres in a single municipality.
- 2. At least 80 percent of the parcel must be producing or be capable of producing a minimum of 20 cubic feet of merchantable timber per acre per year.

A parcel that is developed for commercial recreation, industry, human residence, or any other use determined by the Department of Natural Resources to be incompatible with the practice of forestry is not eligible for taxation under this law. The Department of Natural Resources will investigate the application for land to be placed under the Managed Forest Law. Any order issued on or before November 20 is effective on January 1 of the following calendar year.

Managed Forest Land is open to public access for the purpose of hunting, fishing, hiking, sightseeing and cross-country skiing. The owner may choose to designate an area as closed to public access consisting of one of the following options:

- 1. A maximum of two quarter quarter sections, government lots, or fractional lots; or
- 2. A maximum of 80 acres per municipality. An owner may designate only one closed area in a municipality.

Some landowners were closing lands to the public, then leasing them to private individuals for recreations purposes which defeated the purpose of Managed Forest Laws, which intent was to provide public access to Wisconsin's forest resources. Effective January 1, 2008, the law does not allow closed lands under the MFL program to be leased for recreational activities. If lands are leased or other compensation is received for allowing recreational activities, the land is at risk of being removed from the Managed Forest Law program.

Non-profit organizations are exempt from this requirement if the lease has consideration or compensation solely for reasonable membership fees and is approved by the Department of Natural Resources.

**Note:** it is possible for a landowner to have additional closed land under special circumstances.

Although not subject to the general property tax on an annual basis, the assessor must value the land in the same manner as similar land. This valuation is subject to the same review as other property. The assessor enters the number of acres and the value in the assessment roll under Managed Forest Land. The assessor must split the land between open and closed in the assessment roll. Any buildings on Managed Forest Land

Wisconsin Property Assessment Manual

are assessed and taxed as personal property.

Currently, Managed Forest Land that is open to the public is taxed at \$.74 per acre. Managed Forest Land that is closed to the public is taxed at \$1.74 per acre. In 1997 and every fifth year thereafter, the taxation rate is redetermined by a statutory formula to reflect changing property tax rates.

The 2003 Wisconsin Act 228 revised the Managed Forest Law. The following Fact Sheet was prepared by the Department of Natural Resources.

# 2003 Wisconsin Act 228 Managed Forest Law Revision Fact Sheet

**2003 Wisconsin Act 228** was signed by Governor Doyle on April 13, 2004. This Act implements revisions to the Managed Forest Law (MFL) which came directly from recommendations made by the Governor's Council on Forestry's December 2002, Review of Wisconsin's Managed Forest Law report. Most of the changes included in the revision are effective immediately but some have a delayed effective date. These delays were provided to allow the department time to create the programs/process to go with the revisions or to plan for revenue changes in the forestry account.

The changes enacted in this Act are described below. They have been divided into sections based on the effective date of the change.

#### I. CHANGES EFFECTIVE IMMEDIATELY

- A.) New MFL Application Deadline set at July 1 (18 months prior to the effective date of entry) for owners of less than 1,000 acres. This deadline replaces the former January 31 deadline. All complete applications received by July 1 will be processed for entry effective the second January 1 (e.g., a complete application received by July 1, 2004 is eligible for entry effective January 1, 2006). There will be a second application date as well for landowners who submit their application with an approved management plan. See Section III. B.
- B.) MFL Application Fee raised to \$300. A \$300 fee must accompany the application. Complete applications submitted prior to publication with a \$100 application fee will be accepted as is. The application fee for applications submitted with an approvable management plan package remains at \$20. The application fee for additions remains at \$20 but there are other restrictions on additions covered below.
- C.) Deed(s) submitted with the application must be recorded. A copy of the recorded legal instrument (e.g., deed, land contract, etc.) showing ownership of the land applied for entry must accompany the application. Documents that have not been recorded will not be accepted as proof of ownership for entry.
- D.) Additions to NEW MFL entries (entered January 1, 2005 or later) will be allowed. The rules for these additions will be same as in the past (minimum of 3 acres, contiguous to the MFL entry, same ownership and municipality)

- E.) Additions to old MFL entries (entered prior to January 1, 2005) will not be allowed. Two provisions have been provided for cases when an owner was considering adding contiguous lands to an old MFL entry.
  - If the new land being considered for entry is 10 or more acres and meets the entry requirements for MFL it must be entered under a NEW and separate order.
  - 2) If the new land being considered for entry is less than 10 acres or it does not meet the entry requirements for MFL the owner has an option to withdraw the old entry and re-enter with the new land. The entire old MFL entry contiguous to the new parcel is withdrawn without penalty. Then the original acres along with the new acres would be entered under a NEW and separate order. All acres would be taxed under the new MFL tax rates described later in this fact sheet.
- F.) Closed Acreage allowed increased to 160 for new enrollees. Anyone entering land under managed forest law effective January 1, 2005 or later may have up to 160 acres closed to public access per municipality (city, town, village). No more than 80 of the 160 acres may have been entered in 2004 or earlier.
- G.) MFL Tax Rates are changing for NEW MFL entries. Beginning with MFL entries effective January 1, 2005 a new formula will be used to calculate MFL rates. The rates for use in 2005 2007 are listed below. Rates are scheduled to be recalculated for 2008 and every 5<sup>th</sup> year thereafter. The new formula sets the acreage share tax at 5% of the average statewide tax on forest land and the closed acreage fee at 20% of this average. Lands

designated as *open* to public access pay the acreage share tax and lands designated as *closed* pay the acreage share tax plus the closed acreage fee. The rates calculated for old MFL orders will continue to be calculated based on the old formula. All acreage share taxes are split between the municipality (80%) and county (20%) where the land is located.

Table 1: Old and New MFL Rates

	Current Rates	New rates
	Old entries	
Open Lands*	\$0.83	\$1.46
Closed Lands ŧ	\$1.95	\$7.28

- \* Rates on *open* lands = acreage share tax ‡ Rates for *closed* lands = acreage share tax plus
- t Rates for *closed* lands = acreage share tax plus closed acreage fee
- H.) The *open/closed* designation of MFL land may be modified up to 2 times. The designation of open and closed lands may be modified up to two times per MFL entry. This applies to all MFL entries (old and new). Any modifications to the open and closed designation must follow statutory and administrative code guidelines. The open and closed designation may be modified in conjunction with a transfer or withdrawal as well.
- I.) The Transfer Fee set at \$100. This is the fee required when land currently under the managed forest law is transferred to another ownership. The revised fee will be required on any transfer received after *April 27*, 2004.
- J.) \$300 Withdrawal Fee is created. The withdrawal fee will be added to the withdrawal tax assessed when land is removed from managed forest law designation early (before the 25 or 50 year order period is completed). The fee will be assessed on all withdrawals received after *April* 27, 2004.
- K.) \$250 non-compliance penalty provision is established. The non-compliance penalty will be assessed when an owner fails to carry out mandatory forestry practices covered in the MFL management plan. The penalty will be used to gain compliance when necessary and will be billed and collected by the municipality where the land is located. The penalty will be shared between the municipality (80%) and county (20%).
- L.) No Yield Tax in first 5 years of NEW MFL entries. The 5% yield tax assessed on timber harvested from MFL land will be waived for the first 5 years of NEW MFL orders. This 5-year waiver does not apply when an FCL contract is converted to MFL prior to the expiration of the contract or to renewals of expiring MFL orders.

- M.) Withdrawal for delinquent personal property tax. If the personal property tax assessed against a building on land designated as MFL is delinquent the land will be withdrawn from MFL designation. And a withdrawal tax and withdrawal fee will be assessed against it.
- N.) Qualifying forested lands with in a *city* are eligible for entry. Formerly only lands in towns or villages were eligible for entry.

#### **II. CHANGES EFFECTIVE July 1, 2004**

- A.) Change in the distribution of Yield Tax collections. Beginning July 1, 2004 100% of all yield taxes collected will be split between the municipality (80%) and the county (20%) where the MFL land is located. The state will no longer retain 50% of the yield tax.
- **B.)** Change in the distribution of Withdrawal Tax collections. Beginning July 1, 2004 100% of all withdrawal taxes collected will be split between the municipality (80%) and the county (20%) where the MFL land is located. The state will no longer retain 50% of the withdrawal tax.

#### III. CHANGES EFFECTIVE (in 18 months)

- A.) All management plans must be prepared by a Certified Plan Writer or the DNR Forester. Beginning November 1, 2005 all MFL plans must be prepared by a plan writer certified by the department. The delayed effective date of this provision was provided to allow the department time to establish a certified plan writer process.
- B.) Second application deadline created May 15, (7 ½ months prior to effective date of entry). Beginning in 2006 there will be a second deadline for filing MFL applications. Complete applications submitted with a completed management plan package by May 15 will be considered for entry effective the first January 1 (e.g., completed application with completed plan received May 15, 2006 is eligible for entry January 1, 2007.) This provision does not eliminate the July 1 deadline; it merely provides an opportunity for landowners to have a shorter period between the application deadline and the effective date of the entry if they can supply a completed management plan package. The management plan package must include, on department forms, 1) forest stand data, 2) map(s) of land being entered. 3) legal description and acreage information for land being entered, and 4) a written plan. The written plan must be prepared by a Certified Plan Writer (provision above) and be approved by the department before submission with the application.

#### TAX INCREMENTAL FINANCE

Tax Incremental Finance (TIF) is an economic development tool used to expand the tax base by providing public improvements necessary to promote development. It was approved by the Wisconsin Legislature in 1975 as a financial tool cities and villages could use to promote tax base expansion targeting eliminating blighted areas, rehabilitating areas declining in value, and promoting industrial development. The Legislature made changes in the years that followed and then more substantial changes in March 2004. In 1997, TIF was expanded to include Environmental Remediation Tax Incremental Finance (ER TIF) which specifically deals with cleanup of environmental contamination parcels by towns, villages, cities, and counties. In 2004, TIF was expanded to include specific projects for Towns, as well as targeting mixed-use development and many other changes to the Regular TID law.

When creating a Tax Incremental District (TID), numerous conditions must be met and are distinctive to the specific kind of TID and the type of targeted area. Procedures for creating TID's are described in three separate Wisconsin Statutes - Regular TID's in s. 66.1105; ER TID's in 66.1106; and town TID's in 60.85. The Department of Revenue is in the process of developing three separate manuals for each of these. The procedures include holding public hearings, adopting a project plan, getting local legislative and joint review board approval, and gathering any information necessary for establishing the TID. There are also specific equalization valuation and area type limitations.

The appendix in this manual contains a supplemental TID Criteria Matrix, which identifies the criteria for Regular 66.1105 TID's, and Town 60.85 TID's, but not the ER TID's.

When a tax incremental district is created a "Tax Incremental Base" is determined. This base is the total value of all taxable property within the TIF district on the date the TID was created as equalized by the Department of Revenue. All Taxing Jurisdictions (municipality, special district, school, county, VTAE) continue to receive their share of the tax levy on the base value. As the Property Value over time increases, the growth above the "Base Value" is called "Incremental Value". The TIF receives taxes on the increment value at the combined rate of all taxing jurisdictions. These taxes must be retained in a separate TID fund. The mill rates are exactly the same for all property regardless of whether in the TID or not. TIF is not a tax freeze or a tax increase, but a special allocation method for taxes collected on property value increases within the district.

The TIF district continues to collect taxes on the incremental value until all the TID eligible project costs have been repaid or the maximum life of the TIF has been met, whichever comes first. After that time the incremental equalized value goes back to be shared with all the overlying taxing jurisdictions to complete the partnership promotion of expansion of the tax base.

#### ASSESSOR'S DUTIES

In the assessment roll, the assessor must identify all real estate parcels and personal property accounts in the tax incremental district by the name and number of the TID. Some businesses may have part of its personal property within the TID and part outside the district. In this case, a separate assessment must be created on the roll that includes only the personal property located in the TID.

If the municipality has a TID, the assessor must also file an electronic TID Municipal Assessment Report. The report includes the total assessed value of all real and personal property within the tax incremental district, by school district and any other special districts that may exist. The TID assessed values must also be included in the Municipal Assessment Report for the municipality. Property within the TID is assessed in the same manner as all other taxable property in the municipality.

Procedures described in section 66.46(4), Wis. Stats., are to be followed in creating a tax incremental district. The procedures include holding public hearings, adopting a project plan, getting local legislative and joint review board approval, and gathering any information necessary for establishing the TID.

# TAX INCREMENTAL DISTRICT (TID) CRITERIA MATRIX

The most recent TID matrix, along with instructions and contact information, can be found on DOR's internet site at <a href="http://www.revenue.wi.gov/pubs/slf/tif/tif-trix.pdf">http://www.revenue.wi.gov/pubs/slf/tif/tif-trix.pdf</a>

#### WASTE TREATMENT FACILITY

Certain facilities used for the treatment of waste are exempt from property taxes under s. 70.11(21), Stats. Recent legislation included in the 2001 Wisconsin Act 16 changed the exemption approval process of industrial waste treatment property under s.70.11(21) Wis. Stats. effective January 1, 2002. A waste treatment facility is property (land, land improvements, building, machinery) used for the treatment of industrial waste or air contaminants as defined in s. 281.01(5) and s. 285.01(1).

The formal Department of Revenue approval process and the PA-008 Application for Exemption of Waste Treatment Facility has been eliminated for non-utility waste treatment property.

A company classified and assessed as a "manufacturer" by the Department of Revenue under s. 70.995 Wis. Stats. will report waste treatment property on the manufacturing self-reporting forms. Waste treatment personal property costs must be reported on the M-P Wisconsin Manufacturing Personal Property Return, Schedule Y-P line 23. Real estate costs related to waste treatment must be reported on the M-R Wisconsin Manufacturing Real Estate Return, Schedule Y-R, Part 1 line 6 and on Schedule R-6. Owners must retain a listing of assets classified as exempt waste treatment on these forms at their place of business for inspection by the Department of Revenue.

#### **DEFINITIONS**

- "Waste" means, that which is left over as superfluous, discarded, or fugitive material.
- "Industrial waste" is defined by reference to s. 281.01(5), Stats., as liquid or other waste, resulting from any process of industry, manufacture, trade, business, or the development of any natural resource. Section 70.11(21) (a), Stats., includes under industrial waste "... wood chips, sawdust and other wood residue from the paper and wood products manufacturing process that can be used as fuel and would otherwise be considered superfluous, discarded, or fugitive material."
- "Air contaminant" is defined by reference to s. 285.01(1), Stats., as dust, fumes, mist, liquid, smoke, other particulate matter, vapor, gas, odorous substances, or any combination thereof but shall not include uncombined water vapor.
- "Treatment" means removing, altering, or storing waste.
- "Facility" means tangible property that is built, constructed, or installed as a unit so as to be readily identifiable as directly performing a waste treatment function.
- "Waste Treatment Facility" means tangible property that is built, constructed, or installed as a unit so as to be readily identifiable as directly removing, altering, or storing leftover, superfluous, discarded, or fugitive material.

#### **EXCEPTIONS**

This exemption does not extend to the following:

- 1. "Unnecessary siltation resulting from operations such as washing of vegetables or raw food products, gravel washing, stripping of lands for development of subdivisions, highways, quarries and gravel pits, mine drainage, cleaning of vehicles or barges, or gross neglect of land erosion."
- 2. Conversion of an industrial furnace from one type of fuel to another type of fuel.

6-8 Revised 12/08

- 3. Increasing the height of a smokestack to diffuse emissions over a wide area.
- 4. Monitoring equipment that is not a component or integral part of a waste treatment facility.
- 5. Property used to grow agricultural products for sale.

# **Locally Administered Waste Treatment Exemption**

Wisconsin Statutes Section 70.11 (21) (a) All property purchased or constructed as a waste treatment facility used for the treatment of industrial wastes as defined in s.281.01 (5), or air contaminants, as defined in s. 285.01 (1), but not for other wastes as defined in 281.01 (7), for the purpose of abating or eliminating pollution of surface waters, the air, or waters of the state if that property is not used to grow agricultural products for sale and if the property's owner is taxed under chapter 76 if the property is approved by the department of revenue. For the purposes of this subsection, "industrial waste" also includes wood chips, sawdust, and other wood residue from the paper and wood products manufacturing process that can be used as fuel and would otherwise be considered superfluous, discarded, or fugitive material. The department of natural resources and department of health and family services shall make recommendations upon request to the department of revenue regarding such property. All property purchased or upon which construction began prior to July 31, 1975, shall be subject to s. 70.11 (21), 1973 stats.

# Common Locally Administered Waste Treatment Exemption Property

This list serves as a guide for determining waste treatment facilities.

#### Land

#### Land used to:

- Spread treated wastewater if the land is not used to grow agriculture products for sale. If the cover crop is given away or not harvested at all, the land would qualify for the exemption as long as the rest of the statutory requirements are met.
- Collect wastewater such as detention ponds.
- Store industrial waste.

#### **Land Improvements**

Land Improvements used to:

• Hold wastewater such as ridge & furrow systems.

# **Building Structures**

Building structures used to:

• Exclusively house equipment performing a waste treatment process. Note: buildings with mixed use of any kind do <u>not</u> qualify.

#### Equipment

#### Equipment used to:

- Treat waste from plating and etching operations.
- Recover gasoline vapor. This equipment is commonly found in gas stations.

6-9 Revised 12/08

- Clean air contaminants from spray painting stations or booths. Note: paint heaters are taxable.
- Recover and recycle freon.
- Eliminate contaminates like grease and oil.
- Provide for groundwater remediation. This includes such items as telemetry systems, soil vapor extraction units, ground water aeration units, granular activated carbon units & recovery, injection wells, air stripping units, and liquid phase carbon units.
- Crush oil filters.
- Recover waste oil.
- Burn gasses produced by industrial landfill operations. This includes such items as turbines and compressors.
- Remove and store contaminated liquids such as transfer pumps and tanks.
- Treat drained contaminants such as radiator fluid.
- Treat fly ash such as a precipitator and handling system.
- Gasify wood waste.
- Control emissions.
- Remove and store waste such as electrical, piping, and tanks.
- · Collect dust.
- Control fumes such as fume hoods.
- Treat contaminated water before released into ground water—commonly referred to as remediation systems.
- Clean and sanitize medical re-useable waste containers.
- Spread treated waste over land.
- Extract and recycle radiator fluid.
- Vacuum asbestos.
- Chip and grind scrap wood into sawdust.
- Incinerate solid waste.
- Recycle paint thinner.
- Recover petroleum.
- Remove, recover, or reclaim chemicals.
- Pump sludge.
- Separate water from oil.
- De-ionize or filter water prior to using it in a process.

6-10 Revised 12/08

# **Supplies**

• Consumable supplies used in waste treatment facilities.

# **Property Specifically Excluded from Exemption**

#### Land

- Land used to dispose of industrial waste and used to grow agricultural products that are sold.
- Land used to store post-consumer waste, sewage treatment, and garbage handling such as municipal sanitary landfills.

#### **Land Improvements**

 Monitoring wells located around the perimeter of industrial landfills that monitor seepage from the landfill

# **Building Structures**

Building structures used to:

• House equipment performing non-waste treatment functions in addition to waste treatment operations.

# **Equipment**

Equipment used to:

- Convert a furnace for a different fuel type.
- Treat uncombined water vapor such as steam.
- Deal with siltation resulting from such things as washing of vegetables or raw food products, gravel washing, stripping of lands for development of subdivisions, highways, quarries and gravel pits, mine drainage, cleaning of vehicles or barges, or gross neglect of land erosion.
- Increase the height of a smokestack to diffuse emissions over a wider area.
- Monitor if it is not a component or integral part of a waste treatment facility (to be an integral or component part of a waste treatment facility, monitoring equipment must cause a reaction to take place).
- Monitor employee safety.
- Monitor the amount of discharge for reporting purpose or for charge backs such as the amount of wastewater flowing to municipal water treatment systems.
- Burn petroleum coke or tires including boilers.
- Reduce chlorine dioxide or chlorine.
- Crush, compact, or bale material for ease of transportation.
- Detect leaks.
- Replace PCB filled transformers with non-PCB units.
- De-ionize or filter water.

6-11 Revised 12/08

#### VALUATION OF PROPERTY WITH A CONTAMINATED WELL

Section 70.327, Stats., states: In determining the market value of real property with a contaminated well or water system, the assessor shall take into consideration the time and expense necessary to repair or replace the well or private water system in calculating the diminution of the market value of real property attributed to the contamination." This means that the market value should reflect the cost to cure the problem; that is, the cost to either repair or replace the well or private water system. Assume that the assessor is valuing a property with a contaminated well and it would cost \$3,000 to drill a new well. The assessor has analyzed sales of comparable new properties with good water supplies and determined that the subject property would sell for \$66,000 if it had a good water system. The assessor would then subtract the \$3,000 cost of the new well from the \$66,000 to arrive at a replacement cost new of \$63,000 for the subject property.

This reflects the action of purchasers in the marketplace. If a purchaser can purchase a comparable property for \$66,000, the purchaser will not spend \$66,000 for the subject property plus an additional \$3,000 for a new well. However, a purchaser could be expected to spend \$63,000 for the property and then pay \$3,000 to drill a new well.

**NOTE:** When dealing with other than new properties, an estimate of the effective age of the well and total property must be made and the dollar values added or subtracted accordingly. See Volume I, Chapter 7, for a more complete discussion of depreciation.

6-12 Revised 12/08

#### CHAPTER 7

# PART 1: REAL ESTATE CONCEPTS

Part I of this chapter provides a background in real estate terms and concepts that every assessor must know in order to accurately identify what is being valued.

The assessor will frequently encounter the terms "real estate" and "real property." In appraisal terms, real estate refers to the physical items; the land and any structures and improvements located on the land while real property is the rights, privileges, and benefits of owning the real estate. Section 70.03, Stats., states "The terms 'real property', 'real estate' . . .shall include not only the land itself but all buildings and improvements thereon, and all fixtures and rights and privileges appertaining thereto." Thus, for assessment purposes in the State of Wisconsin, the terms 'real property' and 'real estate' are synonymous

#### **BUNDLE OF RIGHTS**

In Section 70.03, Wis. Stats., the definition of real property includes "all fixtures and rights and privileges appertaining thereto." This means the assessor must not consider only the physical attributes of the land and improvements but the intangible benefits that are associated with them. These intangibles are collectively called the bundle of rights and include the following:

- The right to sell an interest
- The right to lease an interest and to occupy the property
- The right to mortgage an interest
- The right to give an interest away
- The right to do none or all of these things

It is possible to own all or just some of these rights. The extent of ownership of these rights determines what kind of estate, or interest, one has in the property.

When a property owner possesses all the bundle of rights, they have a fee simple ownership interest (or a fee simple estate) in the property. A fee simple ownership interest is the fullest form of private ownership subject only to certain government limitations. The estate has no time limit on its existence, is inheritable, and is freely transferable during the owner's life by gift or sale.

#### **Public Restrictions on Real Property**

The bundle of rights is subject to certain governmental limitations which may or may not affect the market value of property. These limitations include:

<u>Taxation</u> - the power to tax property to raise revenues to support government. Any unpaid property taxes represent a lien on property. That is, the property itself becomes security for the payment of the debt. Tax liens have priority over all other liens.

<u>Police Power</u> - the right to regulate the use of property for the public welfare. Examples of police power include zoning ordinances, housing and building codes, and subdivision controls.

**Escheat** - the power to take title to property if the owner dies without an heir.

**Eminent Domain** - the power to take property for public use provided the property owner receives just compensation. An example of eminent domain would be the condemnation of property for redevelopment. When the government takes or uses property without providing compensation, it is considered police power rather than eminent domain.

#### **Private Restrictions on Real Property**

A property owner's bundle of rights may also be subject to private limitations. These limitations may be created either voluntarily (by deed or contract) or involuntary. They may end at the time of transfer or go with land, in which case the sale of the property does not cancel these limitations. These may, or may not, affect the value of the property. Private restrictions can be divided into two major types: liens and encumbrances.

#### Liens

Liens are typically cases where another party holds a legal financial interest in the property. A lien may entitle the creditor to have the property sold to satisfy the debt. When this occurs, any liens on a property are paid off in the same sequence in which they are recorded, except for tax liens which have priority over all other liens. Examples of other liens include mortgages, home equity loans, and mechanics liens.

#### **Encumbrances**

<u>Deed Restrictions</u> - Deed restrictions are limitations incorporated into deeds. They are a form of private zoning and limit land use. Deed restrictions may control such things as minimum lot size, setback requirements, minimum building value, building type or size, etc.

<u>Easements</u> – An easement is an interest in real property that transfers use, but not ownership, of a portion of the owner's property. In most cases the easement designates a specific use and/or a specific portion of the property. An easement may be in the form of a surface, subsurface, or overhead easement. An example of a surface easement is a shared driveway; an easement for mineral rights is a subsurface easement; air rights are an example of an overhead easement. In the United States, most properties have utility easements granting utility companies access to the property for the purpose of running gas, electric, and other utility lines.

<u>Life Estate</u> - A life estate is an ownership interest in property that is not inheritable. It expires upon the death of the person against whose life it is measured. At that time it reverts to the owner who granted the estate (or the owner's heirs). An individual who is granted a life estate receives all rights to the property for his/her life, including the right to sell the property; however, the life estate would still expire upon the death of the individual to whom it was originally granted.

<u>Leases</u> - A lease is a contract between the property owner and tenant which transfers a portion of the bundle of rights in exchange for rent. When a property is sold, the rights of the tenant are usually not extinguished. The existing leases remain intact and must be honored by the new property owner.

**Encroachments** - An encroachment is the unauthorized use of the property by an individual who does not own it, such as a neighbor's fence or driveway extending over the property line. An encroachment can make the title to a property unmarketable unless this restriction on the title is clearly stated in the sales contract.

#### **OWNERSHIP INTERESTS**

Under most circumstances, the notion of fee simple ownership is hypothetical. The Appraisal of Real Estate, 13th Ed., ©2008 Appraisal Institute states, "The complexity of real property ownership in the United States today suggests that a true fee simple interest seldom exists because nearly all properties are encumbered to some degree by easements, reservations, or private restrictions. Although most appraisers define the interest being appraised as a fee simple interest, once a partial interest is created by a lease, a mortgage, or by any other restriction, the fee simple interest becomes largely theoretical".

So what is the assessor actually valuing? The short answer is that *the assessor values only those rights in the bundle that the owner is able to convey*, and only inasmuch as those rights have market value.

The assessor must consider what effects public restrictions (eg. zoning) might have on the value of the property. When the title to a property has an encumbrance against it (easements, life estates, leases, encroachments, etc), the assessor must consider how the encumbrance(s) affects market value and adjust the value accordingly. The assessor does not evaluate liens as these do not normally affect the market value of a property.

#### REAL ESTATE INSTRUMENTS

While a deed is the only legal instrument that transfers title (ownership) to property, contracts can be used to contract for the transfer of real estate. Title to the property does not pass, however, until the contract is fulfilled and a deed has been delivered to the buyer. The two main contracts that are used in regard to the sale of property are land contracts and option contracts.

A land contract is a contract between a seller and buyer in which the seller promises to convey the property to the buyer at a specified time in the future and the buyer is obligated to make installment payments to the seller. The seller retains title to the property until all of the terms of purchase have been met. The buyer receives title to the property upon satisfaction of the land contract.

With an option contract the property owner gives a prospective purchaser the right to buy a property at a specified price within a given period of time. An option contract binds the owner of the property for the period of the option; however, the prospective purchaser is not bound to purchase the property. If the option is accepted by the prospective purchaser during the option period, that person becomes the buyer and the option becomes a binding contract.

#### Deeds

A deed is used to transfer title from the seller to the buyer. The seller of real estate executes the deed and is called the grantor. The buyer, or recipient of the deed, is the grantee. All deeds are recorded in the office of the Register of Deeds.

There are numerous types of deeds used to transfer title. A warranty deed is the one preferred by buyers since it contains certain guarantees that the title has no defects. Other deeds, while not as desirable as a warranty deed, are commonly used and will be briefly discussed.

<u>Warranty Deed</u>. Under a warranty deed, the seller guarantees to the buyer that the title is free and clear of encumbrances except those mentioned expressly in the deed. The guarantees or warrants included in a warranty deed are the following:

- 1. The covenant of seizin This guarantees that the seller owns the property and has the right to transfer title.
- 2. The covenant of quiet enjoyment The seller guarantees that the buyer will not be disturbed by other persons claiming to have a right to the property.
- 3. Covenant against encumbrances This is a promise that there are no encumbrances on the property which have not been mentioned in the deed.
- 4. Covenant of further assurance The seller promises to obtain any further documentation as necessary to perfect the title.
- 5. Covenant of warranty forever The seller promises to defend the title against claims of persons contesting title even if it occurs after title is transferred to the buyer.

<u>Special warranty deed</u>. Similar to a warranty deed in that it too, contains certain promises or covenants that the title is free of defects. The difference is that with a special warranty deed the seller guarantees the title only against defects occurring during the time that the seller held title to the property.

<u>Quit-claim deed</u>. Does not guarantee or imply the existence, quantity, or quality of the seller's interest in the property. It simply passes all of the interest in the land that the grantor might have and can lawfully convey. Quit-claim deeds are typically used to clear up flaws in the title.

<u>Correction deed</u>. Corrects a previously recorded deed that may contain an error, such as an incorrect legal description, or a misspelled name.

**Sheriff's deed.** Used in cases where the sheriff acts as the grantor for the benefit of the public. A sheriff's deed may be used in cases of mortgage foreclosure, partition, or execution. A sheriff's deed contains no warranties on the title.

<u>Trustee's Deed</u>. Used when the property is sold that is held in a trust. The trustees of the trust need to sign the deed and guarantees the title only against acts by the trustees.

<u>Personal Representative's deed.</u> Used when property of an estate is sold, with the executor of the estate acting as the grantor. A Personal Representative's deed guarantees the title only against acts by the Personal Representative.

#### **Involuntary Transfer**

An involuntary transfer is one in which the title (ownership) to real estate is transferred without the consent of the property owner. Types of involuntary transfer include:

<u>Condemnation</u> - The government, through its power of eminent domain, takes title to property for a public purpose in exchange for just compensation by this process.

<u>Adverse Possession</u> - A person takes possession of another's land without that person's permission and acquires titles to the land. The person seeking to gain title must actually take possession of the land, and that possession must be hostile (without the owner's consent), open and notorious, and continuous for twenty years. A title based on adverse possession is not marketable in Wisconsin unless the adverse possessor takes legal action to "quiet the title." This is the process of having the court enter a judgment showing the title of record to be in the adverse possessor.

<u>Foreclosure Sale</u> - This is an involuntary sale of a debtor's property with the proceeds used to pay unpaid obligations. When property is used as security for a debt, foreclosure is the creditor's means of collecting the debt if the financial obligations are not met.

<u>Partition Sale</u> - A person having an interest in real property jointly or in common with others (as in the case of a tenancy in common or joint tenancy), may petition the court to partition or separate the various interests. If the property cannot be physically divided, the court may order a sale of the property and division of the proceeds among the joint owners.

<u>Accretion</u> - A person may acquire title to a portion of another person's land when accretion occurs. Accretion is the gradual adding of soil to land by natural deposits. This can occur by either reliction or alluvion. Reliction is the gradual uncovering of land caused by the recession of a body of water. Alluvion is the process by which the washing of a body of water causes sand or soil to be deposited upon land, forming additional land

**Escheat** - The state acquires title to property when the owner dies without a will or heirs.

#### **Voluntary Transfer**

When a property owner transfers the title to property of his or her own accord the transfer is voluntary. Methods of transfer which are considered voluntary include:

<u>Sale</u> - The right to sell property is part of the bundle of rights. Any property owner may voluntarily sell his or her property, limited by only governmental requirements for transfer of ownership.

<u>Gift</u> - A property owner may give away the title to property to a private individual or to government. When property is given to the government as a gift, it is referred to as a dedication.

<u>Will</u> - Title to property may be passed to a property owner's heir(s) by will. The process of transferring title by will is known as devise.

**<u>Descent</u>** - When a person dies "intestate" (without leaving a will) he or she has voluntarily agreed to allow the state to distribute the estate to the heir(s) according to the statute of descent and distribution. State laws prescribe the person(s) to inherit title to property when an individual dies intestate.

<u>Patents</u> - A private individual may voluntarily take title to public lands by patent. A patent is the legal document used to transfer title to public (state owned) lands and is only issued upon full payment of the purchase money, and any taxes and interest due on the property.

<u>Transfer-in-Effect</u> – While not a legal term, this applies to situations where a lease arrangement provides the lessee with control of the real estate to the point where the lessee becomes the 'beneficial owner'.

<u>Deferred Like-Kind Exchange</u> - The sale of investment real estate is usually a taxable event. To postpone paying a capital gains tax due to an investment property sale; many property owners structure the sale as a deferred like-kind exchange. Section 1031 of the Internal Revenue Code contains detailed instructions about deferred like-kind exchanges. Essentially the owner sells one property (relinquished property) and purchases another one (replacement property) within certain time periods. To adhere to the IRS Code and postpone the gain, the transactions must follow strict rules and occur within inflexible time frames.

Generally, both the sale of the relinquished property and the purchase of the replacement property are separately negotiated transactions between different parties.

#### **DATA VALIDATION**

The real estate transfer return is the vehicle for collecting information about the transfer of real property in the State of Wisconsin. Not all of the transfers captured are valid for use in assessment functions. Validation is the process of examining each transaction to determine whether it's an arms length sale useable for modeling, appraisal, assessment, or ratio analysis. The assessor must review each transaction recorded in the real estate transfer return system and identify those that are valid sales. For each transaction that does not meet validation criteria, the assessor enters the appropriate rejection code into DOR's Provide Assessment Data (PAD) system. Typical reasons for rejecting sales, both arms-length and non-arms-length, are identified in the Rejection Criteria section of Chapter 14.

# PART 2: CONCEPTS OF VALUE

In simplest terms, an assessment is an opinion of value. This does not imply however, that one opinion is as good as another. There are valid and accurate assessments and there are invalid and inaccurate assessments. The validity of an assessment can be measured against the supporting evidence from which it was derived, and its accuracy against the very thing it is supposed to predict, the actual behavior of the market. Each is contingent upon the ability of the assessor to document adequate data and to interpret that data in developing an opinion of value.

Assessing real property, like the solving of any problem, is an exercise in reasoning. It is a discipline founded on fundamental economic and social principles. From these principles evolve certain techniques or approaches which, when applied to the valuation of property, serve to explain the interaction of the marketplace. This chapter concerns itself with those concepts, principles, and techniques basic to the evaluation process.

#### STANDARDS OF VALUE

The term 'value' can have different meanings depending on context and usage. Because the number associated with different standards of values can fluctuate, the assessor must know which value standard applies to the specific class of property, and the criteria for developing it.

At one time, statutes required all general property to be assessed using the same standard of value. The value standard was referred to as full cash value when applied to personal property and as market value when applied to real property. Full cash value and market value are considered one and the same.

In recent years, the state developed additional value standards in order to provide incentives to protect and preserve the state's agricultural lands and natural resources such as wetlands. The legislature has established value standards for each classification of property. They are:

ClassificationValue StandardResidentialmarket valueCommercialmarket valueManufacturingmarket valueAgriculturaluse value

Undeveloped Lands 50% of market value Agricultural Forest 50% of market value

Productive Forest market value
Other market value

Personal Property full cash value (same as market value)

<u>Market value</u> -- According the *Uniform Standards of Professional Appraisal Practice*, the definition of market value is the most probable price which a property should bring in a competitive and open market under all conditions requisite to a fair sale, the buyer and seller each acting prudently and knowledgeably, and assuming the price is not affected by undue stimulus. Implicit in this definition is the consummation of a sale as of a specified date and the passing of title from seller to buyer under conditions whereby:

- 1. Buyer and seller are typically motivated;
- 2. Both parties are well informed or well advised, and acting in what they consider their own best interests;
- 3. A reasonable time is allowed for exposure in the open market;
- 4. Payment is made in terms of cash in U.S. dollars or in terms of financial arrangements comparable thereto; and
- 5. The price represents the normal consideration for the property sold unaffected by special or creative financing or sales concessions granted by anyone associated with the sale.

<u>Use Value</u> is the value of a specific property based on a specified use. Use value focuses on the value the real estate contributes to the enterprise of which it is a part, without regard to the property's highest and best use or the monetary amount that might be realized upon its sale. If the current use is the highest and best use of the property, use value will equal market value.

<u>Investment Value</u> is the value of an investment to a particular investor based on his or her investment requirements. It is different than market value in that it is the value to an individual, not value in the marketplace. Investment value reflects that subjective relationship between a particular investor and a given investment. However if the investor's investment requirements are similar to the market's, investment value will equal market value.

<u>Going Concern Value</u> is the value of a proven property operation. It includes the incremental value associated with the business concern, which is distinct from the value of the real estate only. This value includes both real property and intangible personal property attributed to business value.

<u>Insurable Value</u> is based on the replacement and/or reproduction cost of physical items that are subject to loss from hazards. It is that portion of the value of an asset or asset group that is acknowledged or recognized under the provisions of an applicable loss insurance policy.

**<u>Full Value</u>** Throughout this manual this term means the value at 100% of the value standard. This is the value that should be applied in assessing the property per Wisconsin statutes.

#### **Use Value**

Wisconsin's standard for valuing agricultural lands is use-value. Use-value is based on the probable income that can be generated through use of the land. The process for valuing agricultural lands is discussed extensively in Chapter 11 and its appendices.

#### **Market Value**

The definition of market value is 'the most probable price paid by a willing buyer to a willing seller in an arms-length transaction'.

The basis for the assessor's valuation of real property is found in Section 70.32 (1) of the Wisconsin Statutes:

"Real property shall be valued by the assessor in the manner specified in the Wisconsin property assessment manual under Section 73.03(2a), Wis. Stats., from actual view or from the best information that the assessor can practicably obtain at the full value which could ordinarily be obtained therefore at private sale. In determining the value, the assessor shall consider recent arms-length sales of the property to be assessed if according to professionally accepted appraisal practices those sales conform to recent arm's-length sales of reasonably comparable property; recent arm's-length sales of recent comparable property; and all factors that, according to professionally acceptable appraisal practices, affect the value of the property to be assessed."

The scope of the assessor's valuation is defined in Section 70.03 Wis. Stats. which states "Real property...includes not only the land itself but all buildings and improvements thereon, and all fixtures and rights and privileges appertaining thereto...".

The goal of the assessor is to estimate the current market value of the bundle of rights for a particular property, considering only those rights and privileges that the owner, or beneficial owner, can transfer to a willing buyer in an arms-length transaction.

Wisconsin Courts have declared that, when applying the market value standard, the assessor must base the value of a property on the arms-length sale price of the subject property or the sales or reasonably comparable properties, if available. Therefore, the assessment of any property should reflect the arms-length sale price of the subject, or its probable selling price if no sale has occurred.

#### UNIFORMITY

Section 1, Article 8 of the Wisconsin Constitution states that "The rule of taxation shall be uniform...". This directive is woven throughout chapters 70 and 73 of Wisconsin Statutes in the structuring of the laws for the assessment and taxation of real property. Uniformity in taxation ensures equity among taxpayers and, through the equalization process, equity among jurisdictions across the state.

Uniformity occurs when all property is assessed at full value or when all classes of property are assessed at the same percentage of full value. Because appraising is not an exact science and is based on the 'typical buyer and typical seller' there will always be variances in individual properties. The ideal of every single property being valued at exactly 100% of its value, no more, no less, is a practical impossibility. The statutes have acknowledged this by allowing assessments to range from 90% to 110% of full value.

At a broader level, there is uniformity as applied across municipalities. This ensures that each community bears its fair share of the tax burden. This becomes uniformity at the state level. Equalization is the method used to achieve a high degree of uniformity (equity) across communities at the state level.

The primary source for the concept of uniformity in the Wisconsin assessment process comes to us directly from the Wisconsin Constitution. Section 1 of Article 8 reads as follows:

#### ARTICLE VIII. FINANCE.

"SECTION 1. [Rule of taxation uniform; income, privilege and occupation taxes.] The rule of taxation shall be uniform but the legislature may empower cities, villages or towns to collect and return taxes on real estate located therein by optional methods. Taxes shall be levied upon such property with such classifications as to forests and minerals including or separate or severed from the land, as the legislature shall prescribe. Taxation of agricultural land and undeveloped land, both as defined by law, need not be uniform with the taxation of each other nor with the taxation of other real property. Taxation of merchants' stock-in-trade, manufacturers' materials and finished products, and livestock need not be uniform with the taxation of real property and other personal property, but the taxation of all such merchants' stock-in-trade, manufacturers' materials and finished products and livestock shall be uniform, except that the legislature may provide that the value thereof shall be determined on an average basis. Taxes may also be imposed on incomes, privileges and occupations, which taxes may be graduated and progressive and reasonable exemptions may be provided."

This has become to be known as the Uniformity Clause.

There are three basic principles of uniformity which apply to each constitutional class of taxable property:

- 1. All property within the class must be taxed on the basis of equality so far as practicable and all property must bear its burden equally on the full value basis of the value standard for that statutory class (market value for personal property, residential, commercial, manufacturing, productive forest, and other; use value for agricultural; and 50% of market value for undeveloped and agricultural forest).
- 2. While there can be no classification of property for different rules or rates of property taxation, the legislature can classify as between property that is to be taxed and that which is to be wholly exempt, and the test of such classification is reasonableness.

3. There can be variations in the mechanics of the property assessment or tax imposition so long as the resulting taxation shall be borne with as nearly as practicable equality on a full value basis of the value standard for that statutory class with other taxable property.

Uniformity does not mean that the assessments must be at the full value of the statutory value standard. It does require that assessments be at the same percent or fraction of the full value upon which the statutory class is based. Uniformity is required for all property in a constitutional class, which includes all taxable property.

Uniformity does not require that the identical method or approach be used in determining what the assessed value should be. The ultimate goal is equality between the tax burden of each of the property owners, and that is achieved by using the most appropriate and effective approach or methodology for calculating the assessed value using the value standard for that statutory class. For example, it is incorrect to presume that all items classified as personal property should be valued using the year of acquisition times the annual factor shown in the schedules DOR provides. The assessor must recognize that in some instances the sales comparison method, or some other methodology, may yield a more reliable indicator of true cash (i.e. market) value. What is critical for uniformity is not the methodology used, but that the tax burden of each dollar's worth of one sort of property is liable for exactly the same tax as a dollar's worth of any other property in that statutory class.

There are circumstances where the assessment process has resulted in non-uniform treatment of properties on the roll. The uniformity clause is violated where the assessor has significant differences between assessment to full value ratios of statutory classes (residential as compared to commercial or personal property, for example), or strata within a statutory class (on water vs. off water residential; newer vs. older homes). Changing the values of properties in certain neighborhoods while not adjusting the values in other neighborhoods, particularly when sales activity shows relative values are changing, fails the uniformity test. Singling out specific properties as a result of a sale of the subject, while not addressing all properties, would be another arbitrary method of assessment resulting in non-uniform assessments.

#### **VALUATION PRINCIPLES**

Appraisal and assessment theory identify various principles to explain the actions of the real estate market. The interaction of these principles produces the actions of the real estate market. The application of these principles forms the basis of the techniques used by the assessor to arrive at the market value of a given property.

Assessors need skills in both mass appraisal and single-property appraisal. Both appraisal methods are based on the valuation principles discussed in this section.

# **Supply and Demand**

Market value is determined by the interaction of the forces of supply and demand. Demand is represented by buyers with similar desires and resources. Supply is represented by all of the properties that are similar in the eyes of those buyers. The greater the supply of a commodity, the lower its value; and conversely, if there is a scarcity of a commodity, its value will be greater. For example, if the population of an area increases without a corresponding increase in housing, the value of residential space would increase. On the other hand, if there were an increase in residential construction while the population remains stable or decreases, the market value of residential property would probably decrease. The assessor must be knowledgeable of the supply and demand factors and be able to analyze the effect of changes in either factor on market value.

#### **Highest and Best Use**

Highest and best use is defined as that use which over a period of time produces the greatest net return to the property owner. The possible uses of a property have a significant influence on its value. Because most properties could be put to a number of different uses, it is necessary to determine which of the possible uses is the highest and best use. There are a number of factors that influence the highest and best use of a property.

The contemplated use must be legal. That is, it must not violate any government regulations. This would include such items as zoning, building codes, health codes, criminal laws, and other regulations. For example, an office building may represent the greatest net return on a parcel of real estate; however, if this use is prohibited by zoning laws, it does not represent the highest and best use.

The use must be complementary. It must be in balance with the uses of the property around it. This is explained in the principle of conformity.

The highest and best use should not be a highly speculative use. The use should produce the greatest net return over a reasonable time period. An income stream of high return over a short time may not be as valuable as that use which generates a smaller income but over a longer period of time.

The highest and best use of a property can change over time. Changes in the economy, society, and neighborhood can result in new uses of properties. Therefore, the assessor should be periodically reviewing the data on highest and best use and change the conclusions if necessary.

It's important to recognize that the current use of a particular property does not necessarily represent the highest and best use or the full market value of the property. All of the available uses of the property should be considered. According to the book, Readings in Highest and Best Use, "The fact that a property is adaptable to secondary uses may be an important consideration to a prospective buyer and thus influence market value."

#### **Substitution**

Assuming that a property is replaceable, the market value is usually set by the cost of acquiring an equally desirable property. The premise of the principle of substitution is that a prudent purchaser will pay no more for a property than the cost of building an equivalent structure, or purchasing an existing property with similar utility or income generating capacity. This principle is the basis for the cost, income, and sales comparison approaches to value, which will be discussed later in this chapter.

While the principle of substitution is the basis for the three approaches to value, the terms "cost" and "sale price" may not always be synonymous with market value. Cost and sale price represent a historical figure for a specific property at a specific time. Cost and/or sale price is not always indicative of market value. For example, a buyer may be willing to pay more for an existing house than the cost of building it new because the new house would require waiting 4-6 months for construction to occur.

#### Contribution

This principle states that the value of an element or a component of a property is worth only what the element or component adds to, or subtracts from, the whole property value. The principle of contribution is the basis for the adjustment process of the comparable sales approach. In this approach, adjustments are made based on how much the presence or absence of an element affects the market value of a property. For example, a property owner may spend \$5000 to add a half-bath to his or her home; however, the value of the home may only increase by \$4000. Thus, the contribution of the half-bath to the overall value is \$4000.

#### **Increasing and Decreasing Returns**

This principle says that value increases as investment increases until a certain point is reached, at which point additional expenditures will result in decreasing returns. This principle can be likened to a farmer's use of fertilizer. As fertilizer is added, crop production increases to a point; after this point, the addition of fertilizer increases production at a decreasing rate until successive additions begin to decrease production by killing the crop.

An example of increasing and decreasing returns is a residential attached garage. If most homes in a neighborhood have a two car garage and sell for \$5,000 more than a house with no garage, then the owner can expect to increase the value of his residence \$5,000 if he builds a two car garage. This amounts to a return of \$2,500 per stall. If he builds a three stall garage, he will likely get \$2,500 each for the first two stalls but a lesser amount for the third stall. The typical buyer is happy with this additional amenity but it is more than he expects so he's not willing to pay as much for it as for the first two stalls. If the owner builds a 6 car garage the added investment may actually decrease the value of his property because the garage does not conform to the typical neighborhood house.

#### **Anticipation**

One definition of value is the present worth of anticipated future benefits. These future benefits can be the amenities of home ownership, the receipt of an income, a place to run a business, or any other benefits that may be projected. It is the conversion of anticipated future benefits into a present value that is the basis of the valuation of property in the income approach.

#### Change

The factors that affect market value are constantly changing. Not only are economic, social and government forces constantly changing, but the property itself is subject to change. Because change is constant, every opinion of value is meaningful only in the context of the date to which is applies. In Wisconsin, assessment values are always as of January 1. Any changes to the property, economy, or any other financial factors affecting value that occur after that date, are not considered until the following assessment cycle.

#### **Conformity and Balance**

The value of a property tends to increase when it conforms to the standards of the neighborhood. Conversely, value may decrease due to the presence of inharmonious use or conditions. For example, a residential property is likely to be at its highest value when it conforms to neighboring properties in age, size, condition, and construction quality. Zoning and land use planning are based on the principles of conformity and balance.

When a residential neighborhood has the necessary support facilities such as stores, schools, churches, and recreational area, it is said to be in balance, and barring any outside factors, values will probably be stable or increase. If a non-conforming use, such as a heavy industrial plant or truck terminal, were located in a residential neighborhood, values of residential property would probably decline.

The principle of conformity is one of the reasons for the growth of industrial parks. The plants can be separated from residential areas and, by being grouped in the same area, they lend support and uniformity to each other.

Another aspect of this principle concerns competition. A neighborhood or municipality can support only a certain number of restaurants, supermarkets, shopping centers, theaters, and so forth. When there is a greater number of one type of property than the area can support, this tends to depress the value of most, if not all, similar properties.

#### **VALUATION CONSIDERATIONS**

This section describes how to apply the previously discussed valuation principles and concepts to the valuation of real property. Application of the principles requires the assessor to understand the trends and factors that affect value in general and hence affect the value of an individual property. These valuation considerations apply to both individual appraisal and to mass assessment.

#### **Market Conditions**

Real property valuation does not exist in a vacuum. It is not enough for the assessor to apply the principles of valuation to a specific property. The assessor must also be aware of the trends and factors that occur on the international, national, and regional levels as well as those factors which have an influence at the neighborhood and municipal levels.

International, national, and regional forces affect the value of property indirectly. At this time, conditions are such that the world has become more interdependent. National and international events influence almost every municipality. The value of currencies, the price of oil, the rate of inflation, the unemployment level, changes in population, and shifts in demographics may all have an influence on property values.

#### **Neighborhood Analysis**

The assessor should consider those factors that have a direct and immediate impact on value in a neighborhood. The first step is to identify neighborhood boundaries. There are basically three types of boundaries: man-made, geographical, and political. Man-made boundaries include freeways, highways, railroad tracks, streets, and property use. Lakes, hills, rivers, swamps, and similar features are all examples of geographical boundaries. Political boundaries can be city limits, school districts, zoning areas, and aldermanic wards. Once the assessor has defined the various neighborhoods in the municipality, it is then possible to analyze each neighborhood in terms of the physical, economic, governmental, and social forces that affect it.

#### **Physical Factors**

<u>Location</u>. The most important physical factor is typically location. All real estate derives its value from its location.

<u>Appearance</u>. The physical appearance of a neighborhood affects all types of property. Well-maintained residential areas are more desirable than those that are dilapidated. This is also true of other property. Commercial areas of run down buildings, inadequate parking, poor lighting, and poor snow removal are not as desirable as those that are well-maintained.

<u>Traffic.</u> In residential areas curved streets, cul-de-sacs, and dead ends are desirable to keep out heavy traffic and to keep speeds down; however, in industrial and commercial areas the opposite is true. In such areas, roads capable of carrying heavy traffic are needed to facilitate the movement of customers and trucks.

<u>Soil and Subsoil Conditions</u>. This can determine the use of a property. For agricultural properties, soil conditions determine what crops can be grown. The supporting capabilities of the subsoil can also determine the size and type of structure that can be built.

#### **Economic Factors**

**Population.** Any growth, decline, or shift in the population can have an effect on value. People moving into an area increases the demand for housing and services.

<u>Property Use.</u> When the uses of property in a neighborhood are in balance, value is enhanced. Balance is achieved when the mix of property uses, generally achieved through zoning, results in property uses that support each other. Examples are adequate commercial, retail, parks, schools, and other amenities to support residential neighborhoods and easy access to highways to transport goods from industrial facilities.

<u>Assessment</u>. Assessments should be uniform not only within a neighborhood, but also between neighborhoods. If a neighborhood is not assessed uniformly, it can create an artificial competitive advantage or disadvantage.

#### **Governmental Factors**

<u>Municipal Services</u>. The availability and adequacy of such services as schools and fire and police protection will influence the desirability of a neighborhood.

<u>Planning and Zoning.</u> Good planning and zoning create a balance in a neighborhood (See economic factors above)

**Building Codes.** Building code requirements affect the cost of construction and remodeling.

#### **Social Factors**

Social factors include population trends, family size, education trends, crime rates, and age distribution. They also include the availability of recreational, social, and cultural facilities.

#### PROPERTY CONSIDERATIONS

The assessor must derive a land value for each parcel and, if improvements exist, the assessor must place a separate value on all improvements. These values are listed separately on the assessment roll according to Section 70.32 (2a). Stats. If a property has sold, the assessor must apportion the sales prices between land value and improvement value. This section discusses the various factors which affect land and improvement value.

#### Conservation Easements

Limitations or restrictions on use may be incorporated into deeds. Restrictive covenants or deed restrictions typically run with the land, regardless of the owner and may regulate land use, minimum lot areas, building setbacks, minimum building value and maximum building size. These types of private use restrictions on property may, or may not, affect the value of a parcel.

Conservation easements represent private land use restrictions and may be more or less stringent than zoning by the local government. However, Wisconsin Statutes Section 70.32(1g) states in part, "... the assessor shall consider the effect on the value of the property of any zoning ordinance under s. 59.692, 61.351 or 62.231, any conservation easement under s. 700.40, any conservation restriction under an agreement with the federal government and any restrictions under CH. 91."

Wisconsin Statutes Section 700.40(1)(a) defines conservation easements as "... a holder's nonpossessory interest in real property imposing any limitation or affirmative obligation the purpose of which includes retaining or protecting natural, scenic or open space values of real property, assuring the availability of real property for agricultural, forest, recreational or open space use, protecting natural resources, maintaining or enhancing air or water quality, preserving a burial site, as defined in s. 157.70 (1) (b), or preserving the historical, architectural, archaeological or cultural aspects of real property."

Conservation easements are usually established by a grant from the owner to a qualified government or charitable organization "holder." Section 700.40(1)(b) restricts holders of conservation easements to: "1) Any governmental body empowered to hold an interest in real property under the laws of this state or the United States or 2. Any charitable corporation, charitable association or charitable trust, the purposes or powers of which include retaining or protecting the natural, scenic or open space values of real property, assuring the availability of real property for agricultural, forest, recreational or open space use, protecting natural resources, maintaining or enhancing air or water quality, or preserving the historical, architectural, archaeological or cultural aspects of real property."

The holder may pay the landowner for the value of the conservation easement, or accept the interest as a donation. Conservation easements may only be obtained by qualified government bodies and charitable organizations and only in a recorded document. In order to qualify as a conservation easement, the recorded grant must include restrictions or obligations whose purpose is to protect one or more of the conservation objectives listed in Section 700.40(1)(a).

Government agencies including Wisconsin DNR and some local government bodies and the U.S. Departments of Agriculture and Interior all purchase conservation easements under the Knowles-Nelson Stewardship Program, the Federal Farmland Protection and Forest Legacy and other programs. Whether donated or purchased, a full narrative appraisal is often prepared to determine the value of these conservation easements. Determining the assessed value of property affected by conservation easements is a complex appraisal project. If an appraisal is available, the assessor may find the information helpful in determining the assessed value of the parcel.

Assessors should review each situation independently to determine the "bundle of rights" to be valued while considering:

- restrictions established by the easement
- potential uses
- duration of the recorded easement
- the property's location; and the boundary of the restricted land and its affect on the parcel and appurtenant parcels.

The restrictions of a conservation easement may result in a redistribution of value on the entire affected parcel. The impact of property restrictions on value is referenced in the "Private Limitations On Property" section at the beginning of this Chapter. The restrictions on the affected land may result in a change in value. The adjoining or adjacent property or portions of the subject parcel may also have a change in value due to the restrictions.

An assessor may not be aware of conservation easements since they are not separately indexed by the Register of Deeds and are not recorded with a Real Estate Transfer Tax Return. Assessors are not required to search public records to identify property within the jurisdiction that are subject to conservation easements. However, if the assessor has knowledge of a recorded conservation easement, the effect on the value on the affected property shall be considered.

It is in the property owner's best interest to provide the assessor or the municipality with the conservation easement and a qualified appraisal (if available) by January 1st of the assessment year. The assessor shall consider the information when determining the assessed value. Assessors should review and analyze the information contained in the appraisal. The appraisal will become part of the property record card file. The appraisal will provide information and an opinion regarding the impact of the conservation easement on the value of the property. When a conservation easement is discovered, the assessor should check to see if other parcels are subject to conservation easements.

The valuation of parcels subject to conservation easements should be valued at market value based upon the best information available to the assessor. The best evidence of market value is sale of the subject property or sale of a similar property. When sales data is available, the assessor can determine the impact on value based on the sales comparison approach. The impact on value can be found by comparing the sales price of properties with conservation easements with similar properties not subject to easements. Please see Chapter 9 for more information on the Sales Comparison Approach to value.

#### Zoning

Local zoning ordinances, and how strictly they are enforced, can greatly influence value. Zoning ordinances limit the permissible uses of the land. If land use is limited, the value may be affected by zoning unless the purchaser can easily get the zoning changed to permit other uses.

Limitations or restrictions on use may be incorporated into deeds. These restrictions represent "private" zoning or restrictive covenants and may be more or less stringent than zoning by government. Restrictive covenants, which are also referred to as deed restrictions, go with the land, regardless of the owner, and may control such things as minimum lot size, set back requirements, minimum building value, maximum building size, etc.

# **Special Zoning Restrictions**

Section 70.32(1g) requires the assessor to "consider the effect on the value of the property of any zoning ordinance under Section 59.971, 61.351 or 62.231, any conservation easement under Section 700.40, any conservation restriction under an agreement with the federal government and any restrictions under Chapter 91."

The assessor should work closely with county and municipal zoning authorities to ensure that property subject to the above conditions is properly identified. The assessor should also consult the Soil Conservation Service, the Department of Natural Resources, and the Department of Agriculture, Trade and Consumer Protection. They may have maps and other information that identifies property subject to the above conditions.

Sections 59.971, 61.351, and 62.231, Stats., refer to county, village, and city zoning of wetlands and shorelands. The purpose of the zoning is the efficient use, conservation, development and protection of the state's water resources. The assessor must check with appropriate zoning authority to find out the provisions of the specific zoning ordinance. The zoning ordinance will also specify the permitted and prohibited uses of the wetlands.

In general the ordinance prohibits the development of the wetlands for any use that alters the existing condition of the wetlands. For example, residential, commercial, or industrial development is not permitted without receiving a variance from the zoning authority. However, although zoning ordinances change the way property can be used, they usually allow the continuation of an existing use. For example, if the property is being used as a residence, this conforming use may continue. An enforced zoning ordinance can change a property's highest and best use. The assessor must monitor the zoning ordinances to be aware of any changes that affect the highest and best use and thus the value of the property.

Chapter 91 relates to Farmland Preservation. Farmland preservation agreements or transition area agreements are restrictive covenants running with the land, for a term of years, whereby the owner and the state agree to hold jointly the right to develop the land except as may be expressly reserved in the instrument.

#### Location

Location is a primary factor in the value of any particular property, though the factors associated with location may vary based its use. For example, most retail establishments place greater value on locations with visibility and access while residential property value may be influenced by proximity to parks or schools.

#### **Land Factors**

<u>Topography</u>. Topography can determine the type of construction, the location of improvements, and the potential uses of a property. It can also influence the cost of developing improvements. For example, if a property is lower than surrounding properties it may need fill to make it conform to the neighborhood, adding additional cost to building a residence.

<u>Soil Condition</u>. The condition of the soil and subsoil can influence what can be built on a site or what additional costs may be necessary to build. For example, swampy conditions may require heavier and deeper foundations, or permit only light construction. The soil type and condition also help to determine the productivity of agricultural land.

<u>Natural Features</u>. The natural features of a property can have a significant affect on its value. Woods, water frontage, and views are just a few of the features which can affect value. For example, a buyer may pay more for a site with an attractive view of a lake. The assessor should be aware of what natural features may affect value, both positively and negatively, when deriving the assessment. See Chapter 8 for a more detailed discussion of riparian property.

<u>Size</u>. The size or area of a parcel can influence value. The assessor must be aware of the useable area of a property. If a property includes a gully, ravine, or other disadvantage that would prohibit building or cultivation on that portion, the assessor should take that into consideration when deriving the assessment.

**Shape.** The shape of a parcel must be considered influences its utility which can significantly affect value. The shape, together with the area of the parcel, will affect what uses are possible and permissible under local zoning and private use restrictions.

**Frontage.** The distance which a property fronts a roadway, street, or body of water, will also have an effect on its value. Frontage is usually expressed in front feet, and generally in terms of a standard depth.

**<u>Depth.</u>** This is the distance from the front to the rear of the parcel. When a parcel is not of rectangular shape usually the two distances from the front to the corners are averaged to give an average depth. Depth has an influence on value.

<u>Water Influence</u>. Buyers frequently place greater value on property that has a water view or water frontage. The quality of beach, the extent and desirability of the view, the availability of access to the water, and the type of water (lake, stream, pond, etc) all affect the value of a property.

# **Improvement Factors**

To value property correctly, assessors must gather detailed information on the utility, condition, desirability, and thus the marketability of the improvements. This information is best obtained through an on-site inspection. An on site inspection allows the assessor to gather and record detailed data on any new construction, remodeling and other characteristics. This ensures that each parcel has an accurate and up to date property record card.

# **Physical Characteristics**

Physical characteristics such as age, condition, design, layout, quality of construction materials and workmanship all have an affect on the value of improvements. Again, the important characteristics vary between property types. For single family homes, the number of bedrooms or bathrooms may matter. For office space, handicap accessibility features, fenestration, and modularity may affect the value.

<u>Size</u>. The size of a building often influences value with smaller properties tending toward lower values when compared to larger properties. However, when comparing the property value per square foot, smaller properties may have higher per square foot values when compared to larger properties.

<u>Age</u>. The age of the building can have an impact on the value of the property. Typically, a property loses value as it gets older. This loss in value can be attributable to several factors including: the aging of the building components (e.g. furnace, roof, wiring) or the lack of up-to-date amenities. Historic properties may not lose as much value due to their unique property characteristics. Remodeling and regular maintenance can reduce the effects of actual age on value.

<u>Condition</u>. The condition of the building can have an impact on the value of the property. A property in excellent condition generally has a higher value than a similar property in poorer condition. Condition may be correlated with the age of the property. However, there can be newer properties in poor condition and older properties in excellent condition.

**Special Features.** The property's special features can have an impact on the value of the property. Special features can include fireplaces in residential buildings, or off-street parking in a commercial or industrial building.

# **Economic Characteristics**

The property's economic characteristics can have an impact on the value of commercial property because they have an affect on income. Characteristics which affect income include: operating expenses, quality of management, tenant mix, rent concessions, lease terms, lease expiration dates, renewal options, and lease provisions such as expense recovery clauses.

This is not an exhaustive list of the factors that can influence property value. The factors that influence value can also vary by property type.

# PART 3: OVERVIEW OF APPRAISAL PRACTICES

Single-property appraisal is the valuation of a particular property as of a given date; mass appraisal is the valuation of many properties as of a given date, using standard procedures and statistical testing. Both mass and single-property appraisals apply economic analysis. Both have logical, systematic methods for collecting, analyzing, and processing data to produce credible and reliable value estimates. Part III of this chapter provides an overview for appraising an individual property. An overview of mass appraisal can be found in Part IV.

#### SCOPE

The appraisal process consists of determining what property rights are to be appraised; collecting and validating data related to the property, the neighborhood, the market, and to comparable properties and sales; developing preliminary values based on the three approaches to value; then reconciling the results to determine the most probable market value. Each of these steps is briefly described below.

#### MARKET VALUE OF BUNDLE OF RIGHTS

The goal of the assessor is to estimate the current market value of the bundle of rights for a particular property, considering only those rights and privileges that the owner or beneficial owner can transfer to a willing buyer in an arms-length transaction. The first step in the appraisal process is to identify the bundle of rights associated with the individual property. All future steps in the process will require the assessor to keep these in mind when selecting sales and analyzing data to be sure that an apples-to-apples comparison is being made. In this way, equity among assessments (property owners) is enhanced.

#### **EFFECTIVE DATE OF ASSESSMENT**

Section 70.10, Wis. Stats., sets the statutory assessment date as the close of January 1 of each year. The assessment is based on the status of the property as of the close of that day.

In the case of partially completed improvements as of the statutory assessment date, the assessor must value those improvements as they exist on that date.

For example, assume a property is worth \$90,000 and the property owner has begun an addition. However, as of January 1, only the foundation has been laid. The property should be appraised at the \$90,000 plus the value of the foundation as of January 1. Having a single valuation date for all property throughout the state is one of the steps that assist in ensuring equitable assessments.

#### **DATA COLLECTION**

The characteristics of the property, including the land, site improvements, buildings, and any other improvements should be visually inspected where possible (Sec 70.32) and noted on the property record card. Building permits should be reviewed to determine any effects on value of a property.

The Real Estate Transfer Return serves as the primary source of sales data for the assessor. This automated system contains the name and address of the grantor and grantee, the date of the transaction, the legal description of the property, and the amount of consideration.

The assessor should collect and verify data from other sources such as real estate brokers, appraisers, lenders, newspapers, and multiple listing services. The assessor should be aware of asking prices, listing prices, and typical market exposure time for the area as these may indicate trends in the market.

When appropriate, information on leases, operating expenses, terms of sale, financing considerations, and other particulars related to the characteristics, condition, or sale of the property should be collected and verified.

#### **VALUATION TECHNIQUES: OVERVIEW OF THE 3 APPROACHES TO VALUE**

Having gathered data about the property, the neighborhood, and market conditions, the assessor analyzes the data and develops an opinion of value. There are three traditional approaches to developing the opinion of value: the sales comparison approach, the cost approach, and the income approach. Each is based on a different valuation model.

The sales comparison approach, sometimes referred to as the market comparison approach, is predicated on the principle of substitution; that the typical buyer will pay no more for a property than it would cost to buy a reasonably comparable property. The sales approach relies on recent market sales of similar properties to predict the probable market price of the subject. Where sales differ from the subject, they are adjusted up or down in an attempt to reflect how the market responds to the various differences. Examples of items that may be adjusted are differences in age, condition, construction quality, the date of sale, financing terms, amenities (number of bedrooms and baths, fireplaces, garages), and any other factors to which the typical buyer would assign a dollar value. The amount of adjustment must be reflected in sales data and not just a 'guess' on the part of the assessor. The adjustment process is discussed further in the Sales Comparison section of this chapter and more extensively in Chapter 8.

The **income approach** to value is based on the principle of anticipation. It is the calculation of present value based on anticipated future benefits. Typically these benefits are in terms of rents and other income that the property may produce either directly or indirectly. These are compared to the typical rents and expenses of similar property types in developing an opinion of value. The income approach relies on estimating the net rent that the subject property could generate, then capitalizing the rent by an appropriate rate.

The **cost approach** relies on determining either the reproduction or replacement cost of the improvements, subtracting all depreciation, then adding the value of the land.

Board of Review and court cases often decide if the assessor used the most appropriate approach. The assessor should carefully consider how the courts have ruled in specific cases described in Chapter 21. However, assessors should consider available assessment data as the most important guideline. Better to develop an approach and later discount it for legitimate reason than omit it entirely. Assessors should select a final estimate of value through the process of "reconciliation."

### **RECONCILIATION**

Reconciliation is the process by which the appraiser evaluates and selects from the alternative approaches to value. Keep in mind that the three approaches to value are designed to be economically "independent." That is, the foundation for each reflects independent methods and data, though all three methods require some correlation with sales data. For the sales comparison approach, all analysis is based on sales data. For the cost approach, its cost of construction material, cost of labor, and depreciation data are emphasized. For the income approach, lease information, operating expenses, and other financial considerations are emphasized.

The appraiser should consider all three approaches when estimating the value of a property. However, whether an approach is developed or not will depend on the availability of reliable data. For example, in most neighborhoods, single family dwellings are habited by the owners so there is little rental data available for developing the income approach. In some cases, the particular approach may not fit the characteristics of the property. For example, if the property is a private zoo, there may be no sales of private zoos with which to compare the subject.

Historically, the cost approach has not been a reliable indicator of value in older homes or in homes with a great deal of depreciation so the cost approach might not be developed in these situations unless the sales comparison and income approaches also lacked sufficient reliable data.

The assessor can employ only those approaches to value for which there is adequate data to develop an opinion of value. If more than one approach is developed in the appraisal, the individual value estimates must be reconciled into one final value estimate for the property giving greatest weight to the value derived by the approach that is most appropriate for the type of property, best reflects conditions in the market place, and has the greatest degree of reliability based on the quality of data.

For example, appraisers typically use the sales comparison approach in markets where adequate sales exist. They typically use the cost approach in cases of new or special purpose structures or where limited sales or rental data activity exist. Appraisers typically use the income approach for income-producing properties and when an active rental market exists. It is also important to understand which valuation approach buyers and sellers rely on when they interact in the marketplace. For example, buyers and sellers of income-producing property may place the most reliance on the income approach because it explicitly considers the net income of the property. Usually, more than one - and often all three - of the approaches apply to a given property. The only limiting factor: whether available and appropriate data exists to develop any and all approaches.

Given the data used and the type of property appraised, the appraiser must consider how well each method employed estimates the market value of the property. How does the appraiser determine which approach or approaches are most reliable? The best guidance that can be offered is to review market activity for the subject and determine the attributes by which the market uses to evaluate alternative real estate decisions. Generally, the greatest weight should be placed on the approach for which the greatest amount of reliable and appropriate data is available that will yield the highest degree of confidence.

The final value estimate may be the value estimate derived from one of the approaches or may be a careful reconciliation of the applicable approaches.

The remainder of Part III will examine the three approaches to value in greater detail.

#### SALES COMPARISON APPROACH

This approach is based on the premise that similar properties will sell for similar prices on the open market. Moreover, this approach embraces the principle of substitution that states a buyer will pay no more for a property than the cost of acquiring a substitute property of equal desirability and utility.

Wisconsin court cases have declared that the assessor must base the value of a property on the arm's-length sale price of the subject property (the property being valued) or the sales of reasonably comparable properties, if available per Section 70.32(1), Stats., which states "the assessor shall consider recent arm's-length sales of the property to be assessed if according to professionally acceptable appraisal practices those sales conform to recent arm's-length sales of reasonably comparable property; and all factors that, according to professionally acceptable appraisal practices, affect the value of the property to be assessed."

Comparable sales refer to properties that are similar to the subject property in age, condition, use, type of construction, location, design, physical features and economic characteristics. The more similar the sold property is to the subject, the more reliable is the sale price as an indicator of the value of the subject property.

Wisconsin Statutes require that assessors base market value based on comparables sales, if available. In order to be considered comparable, the sale must be an arms-length transaction. Sales that do not meet the definition of arms-length transactions may therefore not be used in developing market value assessments.

After the assessor eliminates those sales that are not valid arm's-length transactions or not valid for other reasons as identified in the above chart, the remaining sales are available for use in the sales comparison approach. The number of sales used should be sufficient to establish a defensible estimate of value. The important criterion is not the number of sales, but how comparable the sales are to the subject. One sale of a property that is almost identical to the subject and needs no adjustments is more valuable than 7 or 8 sales that are totally dissimilar to the subject and would require numerous adjustments to arrive at an estimate of value that would be suspect. Appraisers usually select 3 to 5 reasonably comparable sales for their estimate; more than that usually causes confusion and adds little to the strength of the value estimate.

This approach compares the subject property to recent sales of similar properties. Adjustments are made to the sale prices to reflect the differences between them and the subject to arrive at indicators of value for the subject property. The adjustments are made on the basis of what buyers in the marketplace consider when purchasing land parcels. Such factors could include time of sale, location, availability of sewer and water, the productivity of the soil for agricultural land, the number of bedrooms and bathrooms, or any number of other factors that influence the amount a typical buyer will pay for a property.

The sales comparison approach is the most commonly used method of estimating value for land as well as for improvements. In some cases, however, there will not be a sufficient number of sales to use this method and the assessor will be forced to rely upon other methods.

#### **Elements of Comparison**

In deciding what elements should be used for comparison the assessor should look to the actions of the marketplace. The items that the assessor uses for comparison should be the same ones that buyers consider when purchasing a property. The elements of comparison can differ depending on property type.

The following basic elements of comparison should be considered in the sales comparison approach. Examples in applying adjustments are illustrated. For a detailed discussion of important elements of comparison, refer to The Appraisal Institute's The Appraisal of Real Estate.

- 1. Real property rights conveyed
- 2. Financing terms
- 3. Time (market conditions)
- 4. Location
- 5. Physical characteristics (e.g. size, construction quality, age, condition, features)
- 6. Economic characteristics (e.g. operating expenses, lease terms, management, and tenant mix).

Real Property Rights Conveyed. A transaction price is always predicated on the real property rights conveyed. The assessor must identify the real property rights available to be conveyed in the subject as well as property rights actually conveyed in each sales transaction selected for analysis. Many types of real estate, especially income producing property, are sold subject to existing leases. The revenue generating potential is often fixed or limited by the terms of existing leases. Leases are part of the bundle of rights. The effect of long-term leases on the bundle of rights, inasmuch as the leases affect market value, should be reflected in the valuation of the property. The transaction price of a property sold subject to existing leases reflects the contract rent it will generate during the term of each lease and the market rent that will likely be achieved thereafter.

<u>Financing Terms</u>. Financing terms and conditions may influence the sale price of a property. If a sale involves the assumption of a below market interest rate mortgage, the sale price may need to be adjusted. Other financial terms and conditions that may need adjustment include: seller's points, blended mortgages, wrap-around mortgages, subsidized down payment, land contracts, and interest only mortgage payments. If the sale price includes personal property (e.g. boats, furniture, stocks, bonds, etc), it must be adjusted to remove the value of these items.

Some financing terms and conditions do not require price adjustments. These include: typical financing, closing costs, real estate commissions, income tax considerations, title insurance, and transfer fees. These items are discussed in detail in the Appendix under Cash Equivalent Financing.

<u>Time</u>. Because the real estate market is constantly changing, the value of real estate tends to vary over time. For example, inflation or a shortage of available housing due to rapid population growth, will generally result in a trend toward rising property values. The assessor can evaluate the extent of these changes by looking at sales data. Ideally, the assessor would extract compare the sale price of properties that have sold multiple times over the desired time period where there were no changes in the condition, amenities, or features of the property between the first and second time it sold.

Sale (1 year ago)	\$50,000
Sale of same property (present)	\$55,000
Increase over 12 months	\$ 5,000
$$5,000 \div $50,000 = 10\%$ increase	for one year.

The assessor should be aware that the adjustment for economic changes over time can vary by neighborhood. One part of a municipality may have a greater change in value than other areas due to changes in demand for properties in that area. For example, the building of a new plant hiring hundreds of employees may increase the demand (and prices) for housing in subdivisions closest to the new factory.

<u>Location</u>. Adjustments should be made to reflect differences in value resulting from the location of property. For example, the price of a home in one area may be higher than that of a similar home in another area because buyers view one location as more desirable than another.

Sale 1 (better location)	\$100,000
Sale 2 (poorer location)	-95,000
Difference due to location	\$ 5,000
$$5.000 \div $100.000 = 5\%$	

If Sale 1 were going to be used as a comparable for a property with a location similar to Sale 2, then a -5% adjustment would be made to Sale 1.

<u>Physical features</u>. This is the area in which most adjustments are made. This would include plus or minus adjustments for differences in number of bedrooms, number of bathrooms, size of garage, fireplaces, pools, layout of building, age, and any other physical features that would have an effect on the value as judged by the marketplace. An example of this would be the presence of a fireplace in one of two otherwise similar properties.

Sale 1 (with fireplace)	\$61,000
Sale 2 (without fireplace)	-\$59,500
Difference	\$ 1,500
$$5,000 \div $100,000 = 5\%$	

In this situation, if the subject has a fireplace \$1,500 would be added to Sale 2 to make it comparable to a subject property with a fireplace.

**Economic Characteristics.** Economic characteristics include income attributes of the property which are reflected in sales price. Sales comparison adjustment factors include such things as operating expenses, quality of management, tenant mix, rent concessions, lease terms, lease expiration dates, renewal options, and lease provisions such as expense recovery clauses.

## **The Adjustment Process**

Adjustments are based on the principle of contribution. That is, how much more or less a purchaser would typically pay for a property with or without a certain feature. For example, the adjustment for the presence of a fireplace is the additional amount that purchasers are paying for a home with a fireplace as opposed to a similar home without one. It is important to remember that the cost of an item does not necessarily indicate the amount of the adjustment to be made for the presence or lack of that item. It is the value added to the sales price by the presence of the item, or the loss in value caused by the lack of the item, that determines the adjustment, not the cost to install or remove the item.

When making adjustments, the assessor should remember that the value to be arrived at is the value of the subject. Therefore, all adjustments are made to the sale price of the comparable to indicate the value of the subject. For example, assume the subject property has a two-car garage and that the property sold has a one-car garage. Furthermore, buyers in the marketplace are paying more for a property with a two-car garage than a property with a one-car garage. The procedure for the assessor is to increase the value of the property that sold to reflect the fact that the subject is better than the comparable in the eyes of purchasers.

The last step in the use of the direct sales comparison approach is applying the adjustment procedure to the comparable sales in order to arrive at an indicated value for the subject property. It is in this step that the assessor puts together all of the market information that has been gathered and applies it to the subject property to arrive at a value estimate. This step will be outlined in detail in Chapters 8 and 9. By using similar properties, sales prices need fewer adjustments to arrive at an estimate of value for the subject property.

### **Land Valuation Methods**

### **Abstraction Method**

This method can be used when there is a lack of vacant land sales. Under this method, the assessor estimates the value of vacant land through the use of sales of improved property. From the sale price, the assessor subtracts the estimated market value of the improvements to arrive at a market value for the land. The problem with this method is determining the value of the improvements. Usually this is done by estimating the cost new of the improvements and deducting the accrued depreciation. Due to the difficulty in estimating accrued depreciation, this method is best utilized on newer properties with little or no depreciation. This method is most reliable when the building's contribution to the total property value is small and relatively easy to identify.

In developed areas, a building may be sold and subsequently demolished. The value of the land can be estimated by adding the demolition costs to the sale price.

### **Allocation Method**

This method is also known as the land ratio method. It is useful if there is a consistent overall relationship between land and improvement values. If there are few vacant land sales in a given area, the appraiser can look to comparable areas that have a sufficient number of land sales, determine the typical ratio of land value to total value, and apply the ratio to sales of improved parcels in the area in question.

# **Development Method**

This method can be used to value land when there is limited sales data available or when a large tract of land is being developed for residential or commercial use, or as an industrial park. Using this method, the assessor estimates the number of lots that can be developed from a tract of land, and multiplies that number by the price at which the lots can be expected to sell. From this figure is subtracted the estimated costs of development. Development costs could include the installation of utilities and streets, sales expense, profit, interest, and any other costs incurred to develop and sell the sites. The result after subtracting the development costs from the sales price is the value of the land in its present state.

Examples of the application of these methods can be found in Chapter 8-Residential Valuation.

## **Residual Method**

This method can be used to arrive at a land value in heavily built up areas where sales of vacant land can not be found or in situations where the property type is unique. When using the residual method a projection is made of the potential net income that a new building suited to the same use could produce. The income required by the building investment is deducted, leaving a residual income that is attributable to the land. This income is capitalized at the current market rate into an estimate of land value. The method is explained in more detail later in Chapter 9.

### **Capitalization of Ground Lease**

This method assumes the gross rental under a ground lease is the fair or economic rental for the property given current market conditions. Net rental after deduction of the owner's expenses (property tax, insurance, and management) is capitalized at an appropriate rate into an estimate of land value. An example is given in Chapter 9 in the section dealing with land value techniques.

### THE COST APPROACH

The cost approach is based on the principle of substitution. That is, that a well-informed buyer will pay no more for a property than the cost of constructing an equally desirable substitute property with like utility. The basic steps in the cost approach are:

- 1. Estimate the land value.
- 2. Estimate reproduction or replacement cost new of the structure.
- 3. Estimate accrued depreciation.
- 4. Subtract accrued depreciation from the estimated cost new to arrive at a present value for the improvements.
- 5. Add the present value of the improvements to the estimated land value to get total property value.

## Reproduction Cost vs. Replacement Cost

Step 2 above is to estimate either reproduction or replacement cost. Reproduction cost represents the cost of an exact replica of the structure using the same materials, design, and quality of workmanship. Replacement cost is the cost of a structure having the same utility but using current materials, design, and methods.

The major difference between reproduction and replacement cost is that reproduction cost can include replicating obsolete items such as high ceilings, ineffective layouts, and other functionally obsolete items or materials. When using reproduction cost, the assessor must remember to deduct the market value of functional obsolescence caused by these items when estimating depreciation. This is not necessary when using replacement cost because the functional obsolescence is eliminated by using current materials, design, and workmanship.

Replacement cost is most often used for those structures that it would not be physically or economically feasible to reproduce today. An example is a barn with a fieldstone foundation. Reproduction of a fieldstone foundation would be cost prohibitive today. The same is true when materials are available but the craftmanship for construction is no longer readily available. Using replacement costs allows utilization of modern materials and construction techniques at lower costs yet resulting in equal utility.

NOTE: The cost tables in WPAM Volume 2 provide for replacement of a structure with current materials. The method of estimating depreciation using Condition, Desirability and Usefulness (CDU) rating system against the costs provided in WPAM Volume 2 is further discussed in WPAM Volume 2 Chapter 6.

# **Estimating Cost**

There are many methods that may be employed to arrive at an estimate of the cost of a structure. The two most commonly used methods are unit-in-place and the model method.

## **Unit-In-Place Method**

This method is used by estimating the installed cost of each unit of material or component section. This cost includes labor, material, overhead, and profit. These unit and component costs are added together to produce a cost estimate.

#### Model Method

This method is an extension of the unit-in-place method. It involves developing the unit-in-place cost into a square foot cost for representative structures or models. The assessor selects the model most appropriate for the subject and then makes additions or deductions to the base cost of the model to arrive at a base cost for the property being valued.

Depreciation is defined as the decline in improvement value from all causes. To effectively estimate depreciation, the assessor must have an understanding of the terms of physical life, useful life, economic life, actual age, effective age, and remaining economic life.

**Physical life** is the length of time that an improvement can be expected to physically exist. Useful life is the length of time that a structure can be expected to perform the function for which it was intended. The useful life of an improvement may be lengthened through remodeling or renovation. Economic life is the length of time which an improvement can be expected to provide a positive contribution to the total property value, or the time period over which a prudent purchaser could be expected to receive a competitive net return from an improvement. The economic life of a structure is the time period over which its utility is measured.

The **actual age** of an improvement is the number of years from when the improvement was built until the date of valuation. Effective age is the age of the improvement with respect to its condition and utility compared to typical properties of that type. Effective age can be greater than, equal to, or less than the actual age of a structure. Above average maintenance and remodeling decrease the effective age of a structure, while properties that are poorly maintained will have an increased effective age.

**Remaining economic life** is the difference between the economic life and the effective age of a structure. Depreciation has the effect of reducing the remaining economic life of a structure through loss in utility.

# **Types of Depreciation**

There are three types of depreciation: physical, functional, and economic.

## **Physical Depreciation**

Physical depreciation is the loss in value due to deterioration through wear and tear, time, negligence, and the effects of nature or the elements. Physical depreciation is divided into two kinds: curable and incurable.

**Curable.** Curable items are those which are economically feasible to correct. The cost to cure the item is no greater than the value added to the property by the correction. Examples include broken windows, leaky faucets, for painting, or repairing a door.

**Incurable.** These are items which are not economically feasible to correct as of the date of valuation. This is further divided into short-lived and long-lived. Short-lived items are those items for which the cost to cure is greater than the addition in value at this time, even though the item will have to be replaced before the end of the structure's economic life. An example of this would be the roof on a 5-year-old home with a remaining economic life of 45 years. The roof will probably have to be replaced sometime before the end of the economic life of the structure even though it is not economically feasible to do so now. Long-lived items are those that cannot be replaced and last the life of the structure, including the foundation, framing, and subfloors.

### **Functional Obsolescence**

Functional obsolescence is the loss in value, due to a lack of or excessive utility. Functional obsolescence occurs over time because of changing needs, technology, design, promotion/marketing, and cost/construction. Functional obsolescence occurs with all types/classes of improved property. Functional obsolescence can also be divided into two types: curable and incurable.

**Curable.** Curable items are those which are economically feasible to correct. As with physically curable, the determinant is whether the cost to cure is at least equal to the value added by the correction. An example of this would be old-fashioned plumbing fixtures.

**Incurable.** Incurable items are those which are not physically or economically feasible to correct. Examples of this include poor room layout, excessive ceiling heights, and undesirable building shape.

Research on residential property obsolescence indicates that houses built in each period in the past had special characteristics, as do the homes of today. Comparing some of the features of today's homes with older homes illustrates the functional obsolescence that occurs over time in the market place.

The large farm house and urban home common in prior years, sheltered families, in-laws, cousins, aunts, and other relatives - as well as family employees and many visitors. The family home was almost the equivalent of a boarding house. By contrast, the modern house is almost exclusively a two-generation dwelling. Today's homes typically house only the immediate family. It rarely includes grandparents and other relatives.

Today's houses differ from those of prior years in other ways. The many rooms in older houses are not practical for today's living; they are functionally obsolete. Older houses had cellars and pantries for food storage; today's homes have refrigerators, freezers, and storage cabinets. In the past, people had front porches; now there may be a patio or deck on the back of the house for leisure use. The porch was usually adjacent to a parlor, the patio or deck is usually built in common with a sun room, family room, or recreational room. These changes created functional losses in value brought on by obsolescence of external (declining value of large porches) and internal (diminished value of food storage areas and parlors) components of homes. Most early houses were divided into specialized rooms such as dining room, kitchen, parlor, library, and music room. The modern house is more likely to have open space and multi-purpose rooms. For example, dining area, living area, and kitchen, may be one large open space (Great room).

Other indications of residential functional obsolescence are story heights greater than two or bathrooms only on the upper floor. The modern home is more likely to be on one level or split-levels. If two-storied, it usually has some sleeping space and bathroom(s) on the first floor.

Over time, the size of houses has decreased. However, the cost of housing has not been reduced because much more equipment is included in the homes of today. Homes now include upgraded electrical service to handle a large variety of equipment,, i.e., from dishwashers, air conditioning, to garage door openers. A house without adequate electrical service is not fully functional, it has obsolescence.

Even the placement and the type of windows and doors can cause obsolescence. Glass is one of the features of construction of the modern home. Recently constructed homes have large areas of glass which may open to the outside; glass doors to patios and decks are common. This results in a close relationship between outdoor and indoor space.

Comparing older homes with modern homes shows the following examples of functional obsolescence:

CURABLE	<b>CORRECTIVE ACTION</b>
Patio Or Deck	Build
Sliding Patio Doors	Add
Electrical	Upgrade
1st Floor Bath	Remodel/Build

# 

Revised 12/10

Story Height Greater Than Two \*

<sup>\*</sup> Not feasible to correct.

These types of relationships illustrate how functional obsolescence affects residential property. As previously mentioned, functional obsolescence occurs with all types and classes of improved property. Changing needs, technology, design, promotion and marketing, and cost and construction determine functional obsolescence in commercial property as well.

Research on commercial property establishes where curable and incurable obsolescence occurs.

Curable obsolescence in business and income producing property may be corrected with remodeling or modern equipment. However, obsolescence is not always curable. In cases where physical limitations or prohibitive cost prevent curing obsolescence, these buildings have incurable functional obsolescence.

Incurable obsolescence occurs because of limited convenient parking, marginal delivery access, and minimal frontage. These buildings have minimal standards for floor loads and bay sizes (column spacing). Building partitions may be permanent or load bearing, and the floor levels may be too high, too low, or uneven. In many cases multiple floor construction has also caused obsolescence.

Buildings with maximum functional utility, use modern components and building material advancements; such as lightweight materials for equipment, e.g., air conditioning and heating systems.

These buildings are also built with lighter weight and quickly fabricated components, e.g., prefabricated alloys and pre-stressed concrete used in framing and roof support.

As in residential construction, to calculate functional obsolescence - compare the subject building with modern functional buildings.

### **Economic Obsolescence**

Economic obsolescence is a loss in value due to factors outside the property. This would include changes in population and economic trends, encroachment of inharmonious uses, and inadequate government services. These factors are almost always beyond the owner's power to correct. This is also called locational obsolescence because the loss in value is a result of the property location.

# **Estimating Depreciation**

There are several methods that may be used to estimate depreciation. They are the age-life method, the engineering breakdown method, the comparative sales method, and the observed condition method.

## **Age-Life Method**

In utilizing this method the assessor estimates the effective age of a structure (economic life minus remaining economic life) which is expressed as a percentage of the total economic life of the structure. This percentage is then multiplied by the replacement cost new to obtain a figure that represents the total accrued depreciation of the structure.

Cost New \$100,000 Effective Age 20 years Economic Life 50 years Ratio 20 ÷ 50 .40 or 40%

Depreciation =\$100,000 x .40 = \$40,000

It should be remembered that the effective age of a structure may not equal its actual age because factors such as maintenance, remodeling, and location may increase or decrease the effective age.

## **Engineering Breakdown Method**

This is a more detailed version of the age-life method. Using this method, the assessor estimates the percent of remaining life for each building component. This percent is then multiplied by the cost of each component. The results are then added together to produce an estimate of the depreciated cost of the building.

## **Comparative Sales Method**

This method provides the assessor with a way of estimating depreciation from sales in the marketplace. The assessor estimates the cost new and site value of a property which has recently sold and is comparable to the subject. The site value should be based on comparable vacant land sales and is deducted from the sale price to give a depreciated value of the improvement. This figure is then deducted from the estimated cost new to give the accrued depreciation. The final step is to divide the accrued depreciation by the estimated cost new of the sale property. This percentage can then be applied to the estimated cost new of the subject.

Estimated replacement cost new of comparable		\$60,000
Sale price of comparable		50,000
Less land value		-20,000
Depreciated improvement value		30,000
Accrued depreciation (replacement cost new less	S	
depreciated improvement value)		\$30,000
% Depreciation = $$30,000 \div 60,000$	50%	

The percent of depreciation can then be applied to the cost new of the subject. This method requires the sales used be truly comparable to the subject property and requires an accurate estimate of the cost new. Its main advantage is that it provides a depreciation estimate based on the market and measures all forms of depreciation existing in the comparable.

## **Observed Condition Method**

Under this method, assessors estimate the amount of physical, functional, and economical depreciation. In addition, each type is further broken down into its various subcategories as follows.

**Physical Curable.** The amount of depreciation is the cost to cure the defect. If, for example, a house needs to be repainted at a cost of \$800, then \$800 is the amount of physical curable depreciation.

**Physical Incurable.** In estimating physical incurable depreciation the first step is to divide the items into short-lived and long-lived. In valuing each short-lived item the assessor multiplies each component cost times the percent of actual age to expected physical life for that component. For example, the roof on a 5-year-old home has an expected physical life of 20 years and costs \$2,000. The calculation for depreciation would be  $$2,000 \times 25\% = $500$ . Since long-lived items are expected to last as long as the building, the costs of the components can be added together and then multiplied by the percent of actual age to physical life for the structure.

<u>Functional Curable</u>. As in physical curable, the amount of curable functional obsolescence is the cost to cure the defect. Assume a home has old-fashioned plumbing fixtures that are undesirable in the eyes of potential buyers and that it would cost \$700 to replace the fixtures. The amount of curable functional obsolescence is the \$700 cost to replace the fixtures.

<u>Functional Incurable</u>. This type of obsolescence can be measured through an analysis of comparable sales. If, for example, a commercial building has excessive ceiling heights, through the analysis of comparable sales, the assessor may discover that properties of this type bring \$1,000 less than those without this defect. The amount of functional incurable obsolescence is then \$1,000.

**Economic.** This type of depreciation can be measured through the sales comparison approach by comparing sales similar to the subject, some of which are subject to the negative influence, and others which are not. The difference in the sales prices of the properties with the negative influence and those without it represents the amount of economic depreciation. Economic depreciation can also be measured through the application of gross rent multipliers. For example, a two-family residential building rents for \$1000 per month. Another similar property, due to a poorer location rents for \$950 per month. The assessor through an analysis of the market determines the monthly gross rent multiplier for these types of properties is 100. The amount of economic depreciation is calculated as follows:

Good location (monthly rental)	\$1,000
Poorer location (monthly rental)	<u>-950</u>
Rental difference	50
Times monthly G.R.M.	<u>x 100</u>
Economic obsolescence	\$ 5,000

Because the entire property is affected by economic obsolescence the assessor must allocate this type of depreciation between the land and building. The amount of economic depreciation that is attributable to the building can be determined through the use of the land to building ratio. Using the above example, if the building represents 80% of the total property value, then the economic obsolescence of the building is \$5,000 x 80% or \$4,000. If the land has been properly valued, it will not change since it will already reflect this obsolescence.

## **Depreciation Tables**

To make estimating depreciation easier and more consistent, tables have been developed to provide the average depreciation or residual (percent good) for different structure types. There are several factors the assessor should be aware of when using depreciation tables. First, most tables do not reflect all types of depreciation. The depreciation tables in Volume II reflect physical depreciation and functional obsolescence due to out-of-date materials and workmanship. The assessor must still estimate economic obsolescence and functional obsolescence due to such factors as design, style, or layout. Secondly, most depreciation tables represent average depreciation for the structure types. If the property being valued is in better or worse condition than average, the assessor must adjust the depreciation estimate to reflect this.

### THE INCOME APPROACH

A fee simple interest in real property can be divided into partial interests. A lease for rented space is a common situation in which a partial estate is created. If a property encumbered by leases is sold, only the owner's interest in the property (leased fee interest) is actually transferred to the buyer.

The market value of a leased fee interest in a rental property generally depends on how the contract rent relates to the market rent. If the contract rent is at the same level as the market, the leased fee interest has the same value as a fee simple interest. In this case, the leasehold interest has no value.

A leasehold interest may acquire value if the lease rate is below market. In this case, the leasehold interest has value due to the below market lease. Whenever a leasehold interest has value, the leased fee interest is reduced below that of the fee simple interest. Conversely, when the lease rate is above market rates, the leased fee interest may be more valuable than the fee simple interest.

## **Gross Rent Multiplier**

The gross rent multiplier (GRM) is used to provide a direct estimate of value based on the relationship between the gross income and sale prices of similar properties. This method can also be considered a type of income approach. The GRM is simply the sale price divided by the annual or monthly gross income. For example, if the sale price of a property is \$400,000 and the gross annual income is \$50,000 the annual GRM is the following:

$$\frac{\text{Sale Price}}{\text{Annual Income}} = \frac{\$400,000}{\$50,000} = 8 \text{ (GRM)}$$

After calculating the gross rent multipliers for a number of similar properties the assessor can determine which GRM is most appropriate for the subject. It is important for the assessor to use properties of a similar nature. By using comparable properties the assessor should be able to derive gross rent multipliers which fall into a narrow range (see Figure 7-1).

Figure 7-1

Sale	Sale Price	<b>Annual Income</b>	GRM
1	\$500,000	\$70,400	7.1
2	\$475,000	\$69,900	6.8
3	\$525,000	\$76,100	6.9
4	\$450,000	\$62,500	7.2

In the above example, after analyzing the sales and comparing them with the subject the assessor may decide that the appropriate GRM is 7. If the gross income is \$65,000 then the value of the subject is  $$65,000 \times 7 = $455,000$ .

The gross rent multiplier can also be applied to monthly rentals. The only difference is that the monthly GRM is 12 times the annual GRM. The advantage is that when an assessor is working with monthly rental figures it is easier to use a monthly GRM than to multiply the monthly figures by 12. The gross rent multiplier is often used as the income approach in valuing residential property and some apartment

buildings. This is because properties of this type are not usually sold on the basis of the income generated from rentals, and thus, the usual income approach is not applicable.

# Capitalization

Earlier in this chapter one definition of value was given as "the present worth of anticipated future benefits." The income approach is the conversion of anticipated future benefits (income) into an estimate of the present worth of a property. This process is called capitalization. The income approach can be useful in that it represents the way investors think when they buy and sell income property in the market. The gross rent multiplier (GRM) method can be considered a type of income approach. This method was discussed previously under the Sales Comparison Approach.

In applying the income approach there is one basic formula that is used to arrive at an estimate of market value. In this formula V = value, I = net income, and R = capitalization rate.

$$\frac{I}{R} = V$$

For example, if the net income from an apartment building is \$70,000, and the capitalization rate is 14% the value of the property is then the following:

$$\frac{\$70,000}{.14} = \$500,000$$

In using this method the assessor has to calculate two estimates. One is to arrive at an estimate of net income by deducting the appropriate expenses from an estimate of the market rent of the property. The other is the derivation of the capitalization rate.

To arrive at an estimate of net operating income, only typical operating expenses reflecting stabilized property operations should be subtracted from the property's revenues. Typical operating expenses can include management, repairs and maintenance, utilities, and building insurance. Property operating expenses should not include capital expenses, depreciation, mortgage interest or debt service. Other property expenses that may be considered are leasing commissions, replacement reserves and tenant improvements. A more detailed discussion of these items can be found in Chapter 9.

In addition to building rents, the estimated gross revenues may include income generated from parking or vending. If a vacancy rate is applied to the gross revenues, a stabilized rate should be used.

The capitalization rate is composed of a number of elements:

Discount Rate: the rate of return required by investors to compensate for the risk assumed, the non-liquidity of their investment, and the use of their money. Non-liquidity means that the investment cannot be as quickly converted into cash as can bonds, stocks, or savings accounts.

Recapture Rate: the annual rate of return that will provide the investor with a return of the depreciable portion of the investment over the remaining economic life of the asset.

Effective Tax Rate: the tax rate of a municipality is expressed as a percentage of each dollar of the market value of the property. The most appropriate effective tax rate to use is the current year's average net tax rate for all property in the municipality.

Recapture Rate: the annual rate of return that will provide the investor with a return of the depreciable portion of the investment over the remaining economic life of the asset.

Effective Tax Rate: the tax rate of a municipality is expressed as a percentage of each dollar of the market value of the property. The most appropriate effective tax rate to use is the current year's average net tax rate for all property in the municipality.

The process of arriving at these estimates can involve a great deal of time and effort. There are a number of procedures that the assessor can use to arrive at market value estimate utilizing this approach. Since the income approach is most often used in the valuation of commercial and manufacturing property, a more detailed explanation of the procedures will be given in the chapter on commercial valuation.

# PART 4: OVERVIEW OF MASS APPRAISAL

Definition: en masse: adv. In one group or body; all together.

Definition: mass: noun. 1. Done on a large scale; involving great numbers or large amounts. 2. Total; complete.

Mass appraisal is the systematic appraisal of groups of properties, as of a given date, using standardized procedures and statistical testing. In sharp contrast, single property or "fee" appraisal is the valuation of one particular property as of a given date. As noted earlier in this chapter, both approaches are similar, but market analysis, valuation, and quality control are handled differently.

The purpose of mass appraisal is the equitable and efficient appraisal of all property, in a jurisdiction, for ad valorem tax purposes. Mass appraisal is the underlying principle that Wisconsin assessors should be using to value properties in their respective jurisdictions. Wisconsin assessors must also consider Section 70.32, Stats.

The assessor needs skills in both mass appraisal and single property appraisal. Mass appraisal skills for producing initial values, whether during a reappraisal year or not, and single property appraisal skills to defend specific property values or to value special-purpose properties that do not lend themselves to mass appraisal techniques.

### PRINCIPLES AND CONCEPTS

Mass appraisal, unlike single property appraisal, requires the development of a valuation model capable of replicating the forces of supply and demand over a large area. Simply put, "the model" recreates mathematically, the changes in value and real estate activity happening in the particular town, village, or city being assessed. Appraisal judgments relate to groups of properties rather than single properties. The assessor must be able to develop, support, and explain standardized adjustments in a valuation model among use classes, construction types, neighborhoods, and other property groups.

Quality control is handled differently in mass appraisal. Statistical methods are used to gauge the accuracy and consistency of valuations. These statistical methods are mathematical equations applied to the "models" used to replicate the local market activity. Specific guidelines exist that allow assessors to compare their statistical measures against industry established standards. Statistical measures falling in line with prescribed guidelines reflect good assessment uniformity and practices. When values fall outside the guidelines, this should alert the assessor that review of values and adjustments may be necessary within the tax district in the near future. Wildly fluctuating statistical measures may be indicating that a jurisdiction wide valuation adjustment is necessary.

Managing a mass appraisal system is both a challenge and an opportunity. Effective mass appraisal requires an adequate staff, budget, and resources. While it is possible to practice mass appraisal techniques using a manual method, most assessors are assisted by modern technology, in the form of computers and Computer Assisted Mass Appraisal (CAMA) software systems. CAMA systems provide an opportunity to increase the efficiency and technical capabilities of the assessor's office. These systems also allow the assessor to produce more accurate and equitable valuations. Uniformity and equity is the force behind ad valorem taxation. The "assessment process" is used to distribute the tax burden fairly and equitably amongst all taxpayers in the jurisdiction. Also bear in mind that properly executed mass appraisal techniques allow the local assessor to satisfy all taxpayers that assessments are fair and equitable, as well as, all taxing bodies and regulatory agencies that assessments are at the legal level.

A mass appraisal system is comprised of four interdependent subsystems which are discussed briefly here and in detail in Chapter 14:

- Data management system
- Sales analysis system
- Valuation system
- Administrative system

## **Data Management System**

The data management system has components for collection, entry, editing, organization, conversion, and storage and security of property and ownership data. The data management system is the heart of the mass appraisal system, and as such, should be carefully planned and designed. Quality control is vital since the accuracy of values depends on the reliability of the data from which they are generated.

Property characteristics are used in the valuation system to conduct research and generate values, in the sales analysis system to stratify properties for ratio studies and to identify and list comparable sales. The property characteristics are also used in the administrative system.

System designers, and the assessor, need to decide what data elements need to be collected and maintained. Since data is expensive to collect and process the jurisdiction/assessor should capture those property characteristics that are important in the estimation of property values. Care should be taken to minimize redundant or insignificant data. However, certain data, seemingly insignificant, is sometimes captured and maintained because it helps the assessor explain values to taxpayers; e.g. number of bedrooms.

# Sales Analysis System

The sales analysis system has components for sales data collection, sales screening and processing, ratio studies, and sales reporting. Ratio studies, the primary product of this system, generally provide the best available measures of appraisal performance. They are a valuable tool for monitoring appraisal results, identifying reappraisal priorities, adjusting valuations for the market conditions, and assisting management in planning and scheduling. For a more detailed discussion of ratio studies and analysis please refer to Chapter 14 of this Manual.

## **The Valuation System**

The valuation system consists of mass appraisal applications of the sales comparison, cost, and income approaches to value.

Sales comparison applications include: multiple regression analysis, adaptive estimation procedure (AEP or feedback), and automated comparable sales analysis.

Cost approach requires maintenance of computerized cost schedules and equations, depreciation schedules derived from market analysis, and reconciliation of cost generated values with the market.

Income approach includes the development and use of income multipliers and overall rates.

Values produced by these three approaches should be reviewed and reconciled to select an appropriate value that most reflects the market, for assessment purposes.

The valuation system uses property characteristics from the data management system, and sales data and ratio study results from the sales system. Values produced by the valuation system are used in both the sales analysis and administrative system.

## **Administrative System**

The administrative system uses data from all three of the previously described systems to produce products that are helpful to the assessor. Some of those products include the assessment roll, assessment notices, tax bills, final reports, appeal processing and tracking, sales reports, ratio studies, and a wide variety of other useful reports.

# **FUNCTIONS OF MASS APPRAISAL**

There are three basic functions of a mass appraisal system: reappraisal, data maintenance, and value updates.

Reappraisal or revaluations are discussed in greater detail in Chapter 19 of this Manual.

Data maintenance is the process of keeping and updating data in the system. A good maintenance program has two components. The first element is new construction data from permit activity, new lots from subdivision plats and other land divisions are part of the first element.

The second element revolves around periodic reinspection of all properties in order to keep data up to date and accurate. Therefore, good data maintenance information comes from new sources, as the community grows and verification of existing data from existing properties.

Value updates are annual adjustments applied to properties between appraisals. Ratio studies and other market analyses can be used to assist the assessor in adjusting properties between jurisdiction wide reappraisals.

# **SUMMARY**

A good mass appraisal system uses market data to build models that replicate the market in order to value all properties in the jurisdiction at market, for ad valorem tax purposes. Accurately maintained property characteristics, verified sales, and the use of ratio studies and other reports for analysis purposes make a mass appraisal system a powerful tool in the hands of the assessor.

While the assessment process is relatively simple in theory, it is extraordinarily difficult in its application. A good mass appraisal system assists the assessor with this difficult, but important, task.

### **SOURCES**

American Institute of Real Estate Appraisers. The Appraisal of Real Estate. Chicago, Illinois, 1973.

American Institute of Real Estate Appraisers. Readings in Highest and best Use. Chicago, Illinois, 1981.

Ficek, Edmund F.; Henderson, Thomas P.; and Johnson. Ross H.; Real Estate Principles and Practices. Columbus, Ohio: Charles E. Merrill Publishing Company, 1976.

International Association of Assessing Officers. Property Appraisal and Assessment Administration. Chicago, Illinois, 1990.

International Association of Assessing Officers. Property Assessment Valuation. Chicago, Illinois, 1977.

Ring, Alfred A. The Valuation of Real Estate, Second Edition, Englewood-Cliffs, New Jersey: Prentice-Hall, Inc., 1970.

Shenkel, William M. Modern Real Estate Principles. Dallas, Texas: Business Publications, Inc., 1977.

Society of Real Estate Appraisers - American Institute of Real Estate Appraisers. Real Estate Appraisal Terminology. Cambridge, Massachusetts: Ballinger Publishing Company, 1975.

# Chapter 8 RESIDENTIAL PROPERTY VALUATION

According to Statute 70.32(c)(3) "Residential" includes any parcel or part of a parcel of untilled land that is not suitable for the production of row crops, on which a dwelling or other form of human abode is located and which is not otherwise classified under this subsection".

The assessor should consider the following guidelines to determine whether vacant should be classified as residential:

- Are the actions of the owner(s) consistent with an intent for residential use?
- Is the size of the parcel typical of residential or developing residential parcels in the area?
- Is the parcel zoned residential or is residential zoning likely to be allowed?
- Is the parcel located in a residential plat, subdivision, CSM or near other residential development?
- Does the parcel's topography or physical features allow for residential use?
- Is the parcel located in an urban or rapidly changing to urban area, as contrasted with a location distant from much residential activity
- Are there any other factors affecting the parcel which would indicate residential use is reasonably likely or imminent

In addition to certain vacant lands and parcels with traditional dwellings, the following are also considered residential (class 1) properties

- Mobile homes not in mobile home parks or courts
- Apartments with three or fewer units
- Condominiums and time-share units used for residential purposes

Apartment buildings of four or more units, hotels, motels, summer resorts, and mobile home courts should be classified as commercial property. Farm homes as part of an operating farm operation are classified as "Other." See Chapter 11 for the administrative rule definition of "Other."

The basic appraisal principles discussed in Chapter 7 apply when developing an opinion of the fair market value of residential property. This chapter will explore those principles in greater depth; discussing techniques for collecting data about the subject property and comparable sales, conducting property inspections, analyzing data, and utilizing the three approaches to value as they apply to properties in the residential class.

8-1 Revised 12/08

# Part I. VALUING LAND

In performing the assessments, the assessor must separate the value of the land and improvements for each parcel. If the land is an improved site, although the land and improvements are valued separately, their combined value must reflect the value of the property as a whole. Site differs from raw land in that a site is considered to be improved to the extent that it is ready to be used for the purpose for which it is intended, that is, as if it were cleared, filled, equipped with utilities, etc.

## SITE AND USE ANALYSIS

Before residential land can be valued, its significant features must be identified and their effect on the market value of the property determined. In analyzing the site, the assessor must properly identify the property location and size. This is accomplished through the use of maps and legal descriptions. Once this information is known, it is possible to analyze the property and determine its highest and best use.

There are four basic factors to be considered in site analysis: physical, economic, social, and legal-governmental.

- Physical factors include location, size, frontage, width, depth, natural features, shape, topography, and soil condition to name a few.
- Economic factors to be considered are the prices of comparable sites in the area, level of assessment, taxes, special assessments, and the cost of services in the area.
- Social factors include population trends, family size, education trends, crime rates, and age distribution.
- Legal-governmental factors can affect the use of a site and include zoning, municipal services, tax and assessment policies, and title data such as deed restrictions, liens, interest held, etc.

# **Highest and Best Use**

In determining the highest and best use of a property, the assessor must consider those uses which are physically possible for the site, those uses which are allowable according to zoning or other local ordinances, and feasible uses which will provide a net return to the owner. The use providing the highest net return to the owner is generally considered the highest and best use for the site.

A site is valued as if vacant and available to be put to its highest and best use, even if the property has improvements on it. The current improvements are not relevant when estimating the site value. However, the total property value (site and improvements) must take into consideration any existing improvements on the site.

# **Non-Conforming Use**

If a property has improvements that are not consistent with the site's highest and best use, the property is considered under-, over-improved, or non-conforming. If a current property use represents a non-conforming use, the difference between the total property value and the site value is assigned to the value of the improvements. Therefore, if the current improvements are not the highest and best use (if they represent a non-conforming use), it is the improvements that are assumed to suffer the loss in value, not the site.

For example, assume a site in a commercially developed and zoned area has a house on it. This current property use represents a non-conforming use in the sense that the residential usage does not represent the highest and best use of the site. The value of the site in such a case is not derived from the current use, but rather from the highest and best use.

In highest and best use analysis, it is necessary to determine to what use the typical informed purchaser would put the property. It is assumed that in this particular case, the highest and best use is commercial, therefore, the site would be valued at a rate similar to the rate determined for adjacent commercial sites. In this case, the residential use does not represent the optimum use of the site, and the improvement on the site, therefore, exhibits economic (or locational) obsolescence and will suffer any loss in value.

To estimate the value of this type of property, two separate value estimates must be made: a total property value and a site value. The total property value would take into account the current property characteristics and locational attributes. The site value would reflect the highest and best use of the site. The difference between the site value and the total property value is assigned to the improvements. In this case, the improvements may have little value.

### SALES COMPARISON APPROACH

The sales comparison method is generally the most appropriate method for the valuation of residential vacant land. There are certain conditions that must be met in order to use this method. There must be sufficient verified sales data available, the sales used must be truly comparable to the subject, there must be an active market for sites such as the subject, and the assessor must have a complete and detailed site description for not only the subject property, but each of the comparables as well.

All sales should be investigated and analyzed by the assessor and a written sales analysis prepared. Unless adjusted, only those sales which meet the definition of an arms-length transaction should be used. The analysis should show the relevant physical features of each sale property such as shape, size, frontage, natural features, width, depth, topography, utilities, and other significant factors which may have effected the sale price including location, zoning, market and economic conditions, and date and terms of each sale.

To use the information from properties that have sold to make the assessment of another property, it is important that a system of comparing one parcel with another be used. The residential property record card contains a checklist of the most common elements which have been found to affect the value of residential land. Location, size, depth, topography, natural features, neighborhood, zoning, and utilities available are some of the key elements. It is important that each of these factors should be considered in making comparisons, and that the assessor notes these elements on the property record card when viewing each parcel.

# **Units of Comparison**

When comparing sales data, it is desirable to reduce the sales price of each site to a per unit basis. This is particularly appropriate where there are minor variations between the sites being compared and where the sites are irregularly shaped. Common units used in analyzing residential land sales are the front foot, square foot, standard lot, and acre. The market will generally dictate the appropriate units to be used.

The **front foot** is generally used for lots with water frontage, and in built up areas where the lots are relatively small. A front foot is a strip of land one-foot wide with frontage on a street or body of water and extending to the rear of the parcel. Front footage is generally measured in terms of a standard depth, and it is therefore necessary to make adjustments for variances in lot depth using depth factor tables. The premise behind depth factors is that portion of the lot nearest the street, lake, river, or road is more valuable than the land which is in the rear of the lot and should be taken into consideration when the assessment is placed on the property. Examples of depth factor tables are found in the Appendix to Volume 2.

The **square foot** is an appropriate unit of comparison in areas where the lots are irregularly shaped and where frontage is not the primary factor contributing to the value of the site. This method is used where lots are found to be selling for an average price per square foot.

In analyzing sales, the assessor should determine the square foot values for the minimum square footage necessary for building, and for any excess land. This is done because when a lot is excessively large, the excess amount of land (the amount beyond the standard sized lot) will generally sell for less per square foot than the rest of the lot. For example, assume the minimum lot size required by zoning is 12,000 square feet. Sales indicate that lots in a specific area are selling for \$2.00 for the first 12,000 square feet and \$1.00 per

square foot for the excess land. If the assessor is determining the value of a lot with 16,000 square feet, the first 12,000 square feet would be valued at \$2.00 per square foot (12,000 x \$2.00 = \$24,000), and the excess 4,000 square feet would be valued at \$1.00 per square foot (4,000 x \$1.00 = \$4,000) for a total value of \$28,000 for the lot.

A **standard lot** value is appropriate in areas where land use is less intense and minor differences in lot sizes do not significantly affect value. This is likely to occur in suburban or rural areas and is becoming more common in subdivisions. An example of this would be in a subdivision where all lots are similar in size and shape and enjoy the same amenities. If lots are all selling for nearly the same amount with only slight variations, the standard lot value is the simplest unit of comparison when determining the value of a site in that subdivision. Local zoning will generally dictate the minimum size of the standard lot.

The **acre** is more commonly used as a unit of comparison in valuing raw land rather than a site; however, it may be used in the valuation of residential land in rural areas and on the fringe of a village or city. Such tracts of land are generally purchased on a per acre basis and are appropriately valued as such. Small residential sites will sell for more per acre than large acreage agricultural land, so the assessor must be certain that the sales used in determining the per acre value of a rural residential parcel are in fact comparable to the subject, i.e., the land sold must have been purchased for residential purposes, not for farming. Units of comparison allow the assessor to account for differences in size when comparing competitive properties; however, not all differences in size can be compensated for through the use of units of comparison. The differences must be relatively small, otherwise, the properties may not be truly comparable.

## **Developing Standard Unit Values**

When estimating the value of land, assessors may want to develop standard unit values for a given area or property type. The most common way to do this is by either using the base lot method or the comparative unit method. These methods establish land value "benchmarks" which can then be used to estimate the value of individual land parcels.

### **Base Lot Method**

Using the base lot method, the assessor selects a typical, centrally located lot and adjusts all of the sales in that neighborhood so the sale prices reflect the characteristics of the selected base lot. By establishing a standard unit value for the base lot, the assessor has a physical benchmark to use when appraising other land parcels in the area. It is easier to determine if a certain property should be assessed higher or lower than the standard unit value when there is actually a physical lot representing the standard against which other lots to be appraised can be compared.

## Comparative (Average) Unit Value

The average unit value method can be used in areas where the lots are very similar in size, shape, location, and other factors. Using this approach, the assessor determines an average value for each land unit (square foot, front foot, or standard lot) using the time adjusted unit sale prices. This method is easy to use since the only adjustments to the sale prices are for time; however, because it does not take into consideration variances in lot attributes, it is very important that the parcels be truly similar.

Land sale prices are stratified into categories by primary value factors (location, property use, etc.). The typical per unit value can be estimated by analyzing the available sales data for each land category. The typical per unit value could be the median or mean sale price per unit in a given category.

The assessor should be cautious deriving a median or mean per unit value if there are only a few sales to analyze in a given category or if the sale prices per unit vary considerably. If the sale prices per unit vary considerably in a given category, the assessor should check to see if the appropriate unit of comparison is being used. For example, when analyzing small apartment land sales, the sales prices per square foot may vary considerably while the sales prices per dwelling unit may be more consistent.

## **Benchmark Value Applications**

Once standard unit value ranges have been developed for neighborhoods, it is possible to determine unit values by block. When determining the various block unit values, it will be necessary for the assessor to evaluate each block in terms of its desirability in relation to the rest of the neighborhood. This is where the map that has been prepared, showing the sales and their unit values will be particularly helpful to the assessor. By reviewing the map, it will be possible for the assessor to detect value patterns throughout the neighborhood. In some cases, the same unit value may be appropriate for many of the individual blocks; however, there may be some blocks that are more or less desirable than others, warranting higher or lower unit values.

After the unit values have been established for each block, the assessor can determine land values for each individual parcel by multiplying the unit value by the number of units in each parcel. Further adjustment of the unit values may be required for individual parcels depending on shape, size, access, utilities, topography, or other factors which have been previously discussed.

# **The Adjustment Process**

Since no two properties are exactly alike, the assessor must make adjustments to account for differences between the subject and comparable sales. By modifying the sale prices of comparable properties to reflect the characteristics of the subject, the assessor can estimate the value of the subject property. It is important that each sale be adequately described so the assessor can readily identify major characteristics and compare them to the property being appraised. The assessor should consider only the pertinent characteristics of each sale, making adjustments which are based on the market.

The principle of contribution is the underlying principle in the adjustment process. The assessor must determine what a particular feature contributes to the value of the property as a whole, i.e., how much more or less would a purchaser typically pay for a property with or without a certain characteristic.

Any adjustments must be supported by the available market evidence. The assessor must determine the reaction of typical buyers to the lack of or presence of certain factors. Market reactions can be measured by comparing the sale prices of properties which are the same in every respect except for the presence or lack of the one factor in question. The difference in the sale prices indicates the amount of adjustment required to compensate for the particular factor under consideration.

When making adjustments, the subject property is the standard and all adjustments are made to the comparable sales, not the subject. In general, sales are first adjusted for time to reflect the sale price as of the appraisal date. All other adjustments are made to the time adjusted sale price. If the sale property is superior to the subject in some respect, a minus adjustment is made to the sale price of that property; or conversely, if the sale property is inferior to the subject, a positive adjustment is made. It is possible that the presence or absence of some factors will have no effect on the sale price of a property. In such cases, no adjustments should be made for those features.

Generally, at least three good comparables should be used. A sale must be truly comparable to the subject property if it is to provide a reliable value indication. Any sale requiring adjustments which exceed 15-20% of the total sale price may not be in the same market as the subject, and should not be relied upon in estimating the value of the subject property.

Characteristics for which adjustments are typically made include time of sale, location, and physical factors. Other adjustments may be warranted based upon analysis of the economic and legal-governmental factors affecting the subject and the comparable sales. One of the most common adjustments made to land is for size or depth. Larger parcels typically sell for less per unit then smaller parcels.

8-5 Revised 12/08

### **Depth Tables**

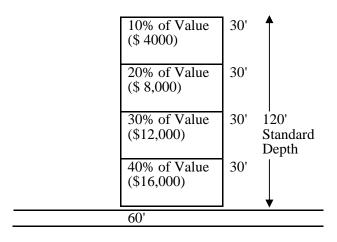
Depth tables provide a means for adjusting front-foot values for parcels of non-standard depth. Depth tables apply the principle of contribution, which states that the value of a characteristic is measured by its contribution to the value of the whole.

Depth tables can be used to assist in the measurement of changes in value caused by lot depth. The most easily understood basis for computing depth tables is the "4-3-2-1 rule." According to this rule the first 25 percent of a lot's depth is 40 percent of the total lot value, the second 25 percent equals 30 percent of value, the third 25 percent of depth represents 20 percent of value, and the fourth 25 percent of depth equals the remaining 10 percent of value. Figure 8-1 illustrates this principle.

The total estimate of value for the lot is \$40,000. The 4-3-2-1 rule allocates 40 percent of the total value or \$16,000 to the first 30 feet of the depth; the second 30 feet represents 30 percent of the value or \$12,000; the third 30 feet is 20 percent of the value or \$8,000; and the remaining 30 feet is worth the final 10 percent of value or \$4,000.

In order to make the calculation of the effect of depth on the value of a lot easier, depth tables have been developed. The tables can be found in the Appendix to Volume 2.

Figure 8-1 4-3-2-1- RULE



Front Foot Value = \$667 Total Lot Value = 60' x \$667 = \$40,000

# **Valuation Case Study**

The following example illustrates how adjustments can be made. The same technique can be used in any market comparison for all types of property. A rating grid is utilized, listing the comparable sales vertically. The units of comparison can be any factors that are found to have an effect on price. This displaying of data allows information to be categorized, viewed, and analyzed.

The adjustments in the following example are made in lump sum dollar amounts. Adjustments, however, can be applied in several ways:

- by adding/subtracting dollar amounts
- by adding/subtracting percentages
- by multiplying factors

To illustrate the difference between adding/subtracting and multiplying factors, say a property which sold for \$50,000 requires two adjustments: one for location (+10%) and one for access (-5%).

If these adjustments are summed, the net adjustment is +5%: 0.10 + (-.05) = +.05

The \$50,000 sale price is adjusted to \$52,500 (\$50,000 \* 1.05).

If the adjustments are multiplied, the net adjustment is +4.5%: (1+.10)\*(1-.05) = 1.045

The \$50,000 sale price is adjusted to \$52,250 (\$50,000 \* 1.045).

Example: The parcel of land to be valued is Lot 7, Block 12 of Peaceful Acres Subdivision. School and playground areas are 2 blocks north of the subject lot with a shopping area ½ mile down Major Boulevard. Recent sales in the area are shown in Figure 8-2.

Market Comparison Data Block 7 Current Sale-W.D. Sale No. 1 Lot 10 \$37,000 Sale No. 2 Lot 18 Block 11 \$27,000 One year ago-W.D. Sale No. 3 Lot 6 Block 12 \$29,000 Current Sale-W.D. Sale No. 4 Lot 13 Block 6 \$26,000 Two years ago-W.D. Sale No. 5 Lot 1 Block 13 \$36,000 Two years ago-W.D.

Figure 8-2

When the market comparison chart (Figure 8-3) is viewed, it becomes apparent that Sales 1 and 5 are not comparable to the subject property. Sale 1 is located on a hillside corner lot in an area of more expensive homes. Sale 5, although in an area of average homes, is not comparable because of lot size, shape, and corner location. Therefore, Sales 2, 3, and 4 are the most comparable physically. When the sale prices of these lots are viewed, they are seen to be appreciating at \$2,000 per year. The prices for the sales, which were not current, were adjusted on the chart accordingly.

Figure 8-3

Market Comparison Chart

	Subject	No. 1	No. 2	No. 3	No. 4	No. 5
Sale Price		\$37,000	\$27,000	\$29,000	\$26,000	\$36,000
Time Adj.	Now	Current	1 yr. +2,000	Current	2 yrs. +4,000	2 yrs. +4,000
Site Imp.	Curb, gutter sidewalks	Same	None +5,000	Same	None +5,000	Same
Lot Size	6,000 SF	12,000 SF	6,000 SF	6,000 SF	6,000 SF	15,000 SF
Location	middle of block	Hillside Corner lot	middle of block	middle of block	middle of block	corner lot
Neighborhood	Class C Homes	Class B Homes	Class C Homes	Class C Homes	Class C Homes	Class C Homes
Adj. Price		\$37,000	\$34,000	\$29,000	\$35,000	\$40,000

When the values of all the comparable lots are viewed, a value range of \$29,000 to \$34,000 is indicated for lots comparable to the subject. The assessor must determine which of the sales is actually the most comparable to the subject property. Those sales requiring the least adjustment are generally the most reliable indicators of value provided proper adjustments have been made. Based on the information given in the example, the assessor would probably select sale 3 as the most comparable sale, since it has the most comparable location, is the most current sale, and requires no adjustments. Using sale 3, a value estimate of \$29,000 is indicated for the subject lot.

### Land Valuation with Insufficient Sales

When there are not enough vacant land sales to reliably use the sales comparison approach, the appraiser must rely on other methods. These methods include abstraction, allocation, capitalization of ground rents and the development cost method. These methods tend to be less reliable than the sales comparison approach because they may not adequately reflect the actions of market participants. These methods also require analysis that is more complex and therefore require very careful research and judgement.

### **Abstraction Method**

Often, there will not be enough unimproved lot sales to determine residential land values. In such cases the assessor may have to rely upon sales of improved properties. Under this method the assessor arrives at a land value by subtracting the estimated market value of the improvements from the total sale price. To determine the amount of the total sale price that is attributable to the improvements, the assessor must estimate the replacement cost new, less accrued depreciation, for the improvements. The abstraction method (also known as the land residual method) relies upon the cost approach for the determination of the replacement cost new of improvements, and requires an accurate estimate of depreciation by the assessor. Because of the difficulty in estimating accrued depreciation on older improvements, this method is best used on newer properties with little depreciation.

The following example illustrates how this method works:

Sale Price of Property	\$150,000
Estimated Reproduction Cost New of Improvement as of Date of Sale	\$122,000
Estimated Accrued Depreciation of All Type \$	-2,000
Estimated Depreciated Cost of Improvement	\$120,000
Indicated Value of Site	\$ 30,000

Where there are several sales of improved properties in a neighborhood the assessor may begin to see a pattern in the values. For example, analysis of five different sales using this method may indicate that typical sites in a given neighborhood have a value of \$29,000 to \$31,000.

There are definite limitations to this method of land valuation since it relies heavily on accurate estimates of replacement cost new and depreciation. In addition, the sales used must be very similar to the subject under consideration. Even when these conditions can be met, the value estimate is not conclusive enough to be relied upon as the sole means of deriving value in most cases.

The abstraction method may be used in conjunction with the allocation method, described below.

### Allocation Method

The allocation method (also known as the land ratio method) is premised on the notion that there may be a consistent overall relationship between land and improvement values for certain property types or in certain areas.

Where there are a sufficient number of comparable improved sales, the assessor may find it helpful to break each sale down as described in the abstraction method above, and establish land to building ratios for particular neighborhoods or for particular property types. For example, after analyzing a number of comparable sales in one neighborhood, the assessor may find that sites represent about 20 percent of the total property value in that area, or a land to building ratio of 1:4. Therefore, if a property sold for \$150,000 and it

is known that sites represent approximately 20 percent of the total value, the site value would be \$30,000 ( $$150,000 \times .20 = $30,000$ ). Or, if a property has not sold, but the depreciated improvement value is known to be \$120,000 and the assessor has found the land to building ratio for that area to be 1:4, the site would be valued at \$30,000 ( $$120,000 \times 1/4 = $30,000$ ).

There are definite limitations to this method of land valuation since it relies heavily on accurate estimates of replacement cost new and depreciation. In addition, the sales used must be very similar to the subject under consideration. Even when these conditions can be met, the value estimate is seldom conclusive enough to be relied upon as the sole means of deriving value in most cases.

## **Capitalization of Ground Rents**

When land is rented or leased independently of the property improvements, capitalization of the ground lease (rent) payments is a reasonable method of determining land value. This method is usually only applicable to agricultural or commercial land that is typically leased on a triple net basis (the lessee is responsible for paying the property taxes and any other land-related operating expenses). To use this method reliably, the ground lease payment should be at current market levels.

For example, say a parcel of land has been recently leased for 10 years at \$10,000 per year, triple net. The appraiser determines that the appropriate capitalization rate is 10%. In this case, the land value is derived as follows:

\$10.000/0.10 = \$100.000.

Careful market analysis should be conducted to determine an appropriate capitalization rate. If the ground lease is not triple net, the appropriate operating expenses incurred by the landowner must be subtracted from the ground lease payment before it is capitalized.

## **Cost of Development Method**

The cost of development method can be used for land ripe for subdivision. The appraiser projects improvements to the land, estimates the total revenues and development costs, and calculates the value residual to the land after subtraction of all costs, expenses, and profit. The method is based on the principle of surplus productivity. Land value is calculated as a residual after the requirements of labor, capital, and management are satisfied.

For example, assume that the subject property is a 40-acre parcel zoned for residential use with four home sites allowed per acre. Developers are currently selling 1/4 acre lots in the area, with street improvements and utilities, for \$17,500 to \$22,000 (\$20,000 is typical). Site preparation, street improvements, and utilities will cost approximately \$140,000; planning, administrative, sales, and other overhead costs average 25 percent of gross sales in such projects; and a reasonable allowance for interest expenses, other holding costs, and profit is 40% of net income. The estimated value is calculated as follows:

Projected sale price of lo Site development costs:	ts: (160 * \$20,000)	\$3,200,000 -1,400,000
Total overhead costs	(25% of \$3,200,000)	- 800,000
Net income before holding Holding costs and profits		\$1,000,000 - 400,000
Indicated value of undev	\$ 600,000	

This method involves considerable speculation and should be used cautiously. The projected improvements must represent the most probable use of the land. Estimated costs should include the direct costs of site preparation, utility hookups, all indirect costs, and a reasonable allowance for profit. As long as the land is not subdivided, anticipated revenues and expenses should be discounted for time. (The above section is taken from IAAO Property Appraisal and Assessment Administration)

## **Land Valuation – Unplatted Areas**

Unplatted areas are primarily found in rural townships and on the fringes of villages and cities, and generally contain large dissimilar sized parcels. These properties often present a problem to the assessor because small residential tracts usually sell for a higher amount per acre than adjoining large acreage sold for agricultural purposes. Because land use will vary with frontage, width, depth, and overall area, these factors must be carefully considered in the valuation process. When analyzing sales in unplatted areas, the assessor must determine what adjustments may be required in the sale prices to account for variations in the relative utility value of the land due to excessive or insufficient frontage or size.

Figure 8-4 represents a typical unplatted area of residential property at the intersection of two highways and illustrates some of the factors to be considered by the assessor when valuing properties of this type.

Tracts 8 and 12 are each one-acre. It could be expected that Tract 8 would sell for more than Tract 12 for the reason that Tract 8 could be divided into two lots one-half acre each and a building located on each, while the back portion of Tract 12 would have no access to the highway.

Tracts 10 and 2 are comparable in size, location, and contour, and could be expected to sell for the same price. While Tract 1 contains four acres and is two times as large as Tracts 10 and 2, the owner would realize very little more for Tract 1 for the reason that the rear portion of the lot does not have access to the highway, and, therefore has little utility except for garden purposes.

Tract 3 could be expected to sell for the same amount per acre as Tracts 2 and 10. However, Tract 4 has greater exposure to the highway and would be worth more than Tract 3. When valuing larger Tracts 14 and 15, the assessor must realize that while Tract 14 is 10 times larger than Tracts 10 and 2, it may not bring 10 times more money; and Tract 15 being 20 times larger would not necessarily bring 20 times the money than Tracts 10 or 2.

The north 16 rods of Tracts 14 and 15, which are shown by the broken line in Figure 8-4, would bring considerably more per acre if offered for sale than the south 64 rods because it has access to the highway. The south 64 rods would be expected to sell for the approximate value of the land of a regularly operated farm in the area.

The purpose of the above discussion is to point out that, because Tract 10 containing two acres sold for \$5000, or \$2500 per acre, does not mean that tract 15 containing 40 acres would also sell for \$2500 per acre. It is possible that the 8 acres of Tract 15 near the highway would sell for approximately the same, but the south 32 acres might not bring in excess of \$500 per acre.

The above dollar amounts are used as an example only. The assessor must study the sales in the area to establish the unit value per acre to be used for assessment purposes.

In some instances, an individual will purchase a larger tract of land, construct a residence, and use it in the same manner as those owning smaller tracts. As an example someone might purchase 80 acres of forest land on which to build a home. In cases such as this, the only portion of the land that is being used for residential purposes is that portion which the home uses. It is suggested that the assessor consider one acre or more, as the case may be, as residential land. The land used for residential purposes should be valued according to its contributory value as a site to the entire parcel. The market value of the residential portion may be the same value as other comparable small tracts of residential land, depending on specific market conditions. The remaining 79 or less acres should be assessed and classified as forest lands at a value commensurate with the amount that could be obtained for the 79 acres if placed on the market as a unit and a value established which is comparable to the assessment on other similar forest lands.

In all cases, septic tanks, wells, sidewalks, driveways, fences, retaining walls, and other land improvements should be included with the value of the residential improvements.

Figure 8-4 Unplatted Area

Parcel No.	Dimension In Rods	Area							
1	8x80 RDS	= 4 Ac.							
2	8x40	= 2 Ac.	г	_					
2 3	16x40	= 4 Ac/							
	16x40	= 4 Ac.			5				
4 5 6	40x40	= 10 Ac.							
6	24x40	= 6 Ac.		$\vdash$	_	-		$\neg$	
7	8x40	= 3 Ac.	- I	1 2	3	4	6		
8 9	8x20	= 1 Ac.					7	$\dashv$	
9	8x40	= 2 Ac.					8 '		
10	8x40	= 2 Ac.							
11	24x20	= 6 Ac.					9	П	
12	8x20	= 1 Ac.					10	1 1	
13	40x40	= 10 Ac.			Г	12	11	_	
14	20x80	= 20 Ac.			L	12	F		
15	80x80	= 40 Ac.					13	14	15

### **Land Valuation – Platted Areas**

Platted parcels are usually those found in a recorded subdivision. They are characterized by orderly street layouts and are generally more densely utilized than unplatted areas. These areas are commonly found in cities and villages and along lake or river frontage. Assessors will usually value this type of property on either a standard lot size or a front foot basis. Because the lots may be of various sizes and shapes and with different amounts of frontage, good maps are essential for the assessor to accurately determine the size, shape, location, and relationship of one parcel to another.

Sales in some newly platted areas are for the bare lots without such items as septic tanks, wells, fences, etc. Through a study of the sales, the assessor can determine the value of the lots without the land improvements. The value to be added for land improvements can be determined from the study of the costs of such improvements and the study of the sale of improved lots.

If there are enough sales in each case, direct comparisons can be made with properties that have sold and those that have not. If the properties sold are not directly comparable, then the assessor must make adjustments to the selling prices in order to estimate the amount the subject property may be expected to bring if placed on the market.

In analyzing all of the sales data available, the sales prices should be adjusted to the January 1 assessment date and posted on a set of maps. This will enable the assessor to readily identify where the sales have occurred and to develop standard unit values for specific areas or neighborhoods.

### Land Valuation Case Study

The following example illustrates the adjustment of basic front foot values for depth and other variations in shape and location. While the example uses lakeshore lots for illustration, the same principles are also applicable to other platted areas.

Referring to the plat along the lakeshore shown as Figure 8-4, it will be noted that a road runs along the south side of the plat. There is also a road between lots 5 and 15 which serves lots 6 to 14, and a road between lots 19 and 21 which provides access to lot 20.

Lots 1 through 3 are individually owned and are all 120 feet deep and 100 feet in width with a good beach. After making a study of the sales of other comparable lakeshore lots in the municipality, it is determined that the ordinary market value would be \$2000 per front foot for a standard 120 foot lot. Any variances from the standard depth must be adjusted through the use of depth factors. Since the standard depth is 120 feet, the 120 Feet Standard Lot Depth Table, which is found in the Appendix to Volume 2, will be used to obtain the appropriate depth factor.

In computing the value of **Lot 1** that is 100 feet wide, the assessor will multiply the width by the \$2000 front foot value which results in a value estimate of \$200,000. Since the depth of lot 1 is the standard 120 feet, no adjustment for depth is required to the \$200,000 value indication.

Lots 2 and 3 are comparable to Lot 1, and the same method is used in determining their values.

**Lots 4 and 5** are owned by the town, and are used for a park. Lot 4 has a good beach for swimming, and also a public boat landing. Lots 4 and 5 are exempt; however, the assessor must determine if such public use has an effect on the value of adjacent lots.

**Lot 6** is 100 feet wide, 150 feet deep on the south side, and 110 feet deep on the north side. This presents a different problem. When valuing this lot, add the two sides and divide by two to obtain the average depth of 130 feet (110' + 150' = 260'/2 = 130'). Lots 6 through 10 have good sand beach suitable for swimming, and when these lots sell they bring \$3000 per front foot. To compute the value of lot 6 multiply the 100-foot width by the \$3000 front foot value resulting in a value of \$300,000. Since the average depth of 130 feet is not standard, it is necessary to refer to the depth factor chart in the Appendix of Volume 2 to obtain the factor to be used in modifying this value. The chart shows a factor of 104; therefore, the \$300,000 obtained above is multiplied by 104 percent to obtain a value of \$312,000  $(1.04 \times 300,000 = 312,000)$  for lot 6.

**Lot 7** is 100 feet wide and 110 feet deep. To determine the value of this lot, multiply the 100 foot width by the \$3000 front foot value for a standard lot value of \$300,000 (100'  $\times$  \$3000 = \$300,000). Since the lot is 110 feet deep, the assessor again refers to the depth factor tables and finds that a 110-foot lot represents 96 percent of the value of a 120-foot standard depth lot. The depth factor of 96 times \$\$300,000 indicates a value of \$288,000 for lot 7 (\$300,000  $\times$  .96 = \$288,000).

**Lot 8** is valued in the same manner as Lot 6.

Lot 9 is a triangular lot, which poses another problem. Because the lot is irregularly shaped and is not the standard depth, the front foot value must be adjusted to account for both the depth and shape of the lot, using the 65/35 rule in conjunction with the depth factor. The 65/35 rule is based on the premise that a right angle triangular shaped lot with frontage at its base has 65 percent of the value of a rectangular lot, and that a right angle triangular shaped lot with frontage at its apex has 35 percent of the value of a rectangular lot. Lot 9 is 75 feet deep with a width of 100 feet on the lake. The 100-foot width represents the base of the triangular lot. To calculate the value of this lot, the assessor must first multiply the 100 foot width of the lot by the front foot value of \$3000 for a value of \$300,000 (100' x \$3000 = \$300,000). This figure is then modified by the 75 foot depth factor, which is 79 percent for a value of \$237,000 ( $$300,000 \times .79 = $237,000$ ). This value, in turn, is multiplied by 65 percent to account for the triangular shape of the lot, which results in a value indication of \$154,050 ( $$237,000 \times .65 = $154,050$ ), which would be rounded to \$154,100. In this particular case we have made the assumption that the lot is not subject to flooding and that there are not stringent zoning requirements which would require minimum set-back for buildings on the lake. In practice, however, the assessor must be aware that there are many situations where it may not be appropriate to use the 65/35 rule for the valuation of triangular lots. For example, assume that every spring as the snow melts, the lake rises, flooding part of the lot. In such a case, it is possible that the lot could not be used for building since the widest part of the lot would be underwater each spring. If this were true, the lot would probably be more desirable if the water frontage were located at its apex rather than its base since it would still be possible to build a home on that portion of the lot away from the water. Set-back requirements must also be considered. For example, if local zoning required that all homes be situated at least 40 feet back from the lake, this particular lot would perhaps be less desirable than one with its apex on the lake, since the area on which a house could be built would be seriously reduced. As such, the 65/35 rule would not apply.

Lot 10 may be valued by considering it as two triangular lots. The procedure would then be similar to that used for Lot 9. The east half of lot 10 has 85 feet of frontage on the lake, and a depth of 124 feet. To value this lot the assessor would first multiply the 85-foot frontage by the front foot value of \$3000 for a value of \$255,000. The depth factor for a 125-foot lot is 102 percent, which is applied to the \$255,000 figure for a value of \$260,100. This figure is then adjusted to account for the triangular shape of the lot. Since the base of the lot is on the lake, the \$260,100 figure is multiplied by 65 percent for an adjusted value of \$169,065, which would be rounded to \$169,100. Since the west half of Lot 10 has the same dimensions as the east half, its value would be the same, and the total estimated value of Lot 10 would be \$338,200.

Lot 10 is unique in the area since it is on the point of a large peninsula. Usually such points have a considerable amount of frontage but limited or irregular depth. The limited depth (as opposed to a rectangular lot) may interfere with the placement of buildings or development of the rear of the lot. Such lots are sometimes considered to have excess frontage. On the other hand, points are desirable because of a wide angle view and somewhat greater privacy. There can be no arbitrary rule for the valuation of such lots, and after approaching the valuation problem from all reasonable alternatives the assessor must decide which is the most applicable and the most likely to be the best estimate of market value.

The value of **Lot 11** can be estimated in the same manner as Lot 9.

**Lots 12, 13, and 14** lack the sand beach, and the market value of similar lots has been found to be \$2000 per front foot. Using \$2000 as the front foot value, the same procedure that was used in valuing Lots 6, 7, and 8 would be used to value these lots. Lots 15 through 18 have a swampy shoreline. Similar lots have been found to be selling for \$1000 per front foot at a standard depth of 120 feet.

150" 125 <sup>125'</sup> 11 75 100 GOOD 8 12 SAND LAKE LAKE BEACH 110 75 13 GOOD BEACH 110 75 A D 6 14 20 GOOD BEACH 100 SWAMPY 100 150' 75 100 100 R TOWN PARK A 15 16 17 TOWN ROAD

Figure 8-5 Plat of Lake Shore Lots

**Lot 15** has only 25 feet of shoreline at \$1000 per front foot, this being the most valuable portion of the lot. The rest of the lot does not touch the lake; similar properties have been selling for \$400 per foot. The value of this lot would be calculated as follows:  $25' \times 1000 = 25,000$ ;  $75' \times 400 = 30,000$ ; 25,000 + 30,000 = 55,000. Since the lot is the standard depth, no depth adjustment is required; therefore, the indicated value of Lot 15 is 55,000.

**Lots 16, 17, and 18** are similar with 100 feet of frontage and a standard depth of 120 feet. Each of these lots would be valued at \$1000 per front foot for a total value estimate of \$100,000 per lot. No adjustment is required for depth.

Lot 19 is similar to Lot 15, and would be valued in the same manner.

Lot 20 is a small peninsula with 225 feet of good frontage, 100 feet maximum depth due north and south, and 75 feet average width east and west. Since the most useful depth of a frontage lot is the depth measured at a right angle to the frontage, Lot 20 could be considered as the equivalent of two lots each having about 112 ½ feet of frontage and an average depth of 37 ½ feet (½ of 75'). Since sales indicate that this is \$2000 frontage, the calculation would be as follows: 112 ½ x \$2,000 = \$225,000. The depth factor for a 37 ½ foot lot is 56 ½ percent, which when applied to the value estimate of \$225,000 indicates an adjusted value of \$127,125 for one half of Lot 20, or a total value of \$254,250 which would be rounded to \$254,300. However, two such lots placed back to back would appear to have more utility than is reflected by the sum of the parts and the assessor may wish to add an additional amount. The amount to be added will depend upon the total width of the peninsula and the increased freedom of locating buildings, etc., which the combined depth of 75 feet will allow. Other factors such as the unique location of the lot would also have to be taken into consideration.

### **Lot 21** would be valued in the same manner as Lots 19 and 15.

The above computations are based mainly on front foot of lakeshore assuming the lots are comparable except for the type of lakeshore and depth or shape. If other factors are prevalent which are likely to affect the market value of the lots, the assessor will have to make further adjustments.

The values established are for lakeshore lots without land improvements. The assessor would add an additional amount for land improvements to the improvement value.

# Part II. VALUING IMPROVEMENTS

The objective of improvement analysis is to determine the highest and best use of the improved property and to estimate that portion of the total property value, which is attributable to the improvements. In performing improvement analysis, the assessor must make a thorough, detailed, and objective inspection of each property, noting relevant characteristics as they relate to physical condition, effective age, and functional utility. This is best done through the use of the Property Record Card (PRC) (form PA-500) which is prescribed by the Department of Revenue and available from the County Designee.

The PRC is a valuable tool for the assessor. Its main use is that of a listing document. It provides space to list in detail all of the pertinent characteristics of the subject property that contribute to value. It is essential that the assessor have a detailed description of each property in order to find market comparables, establish a basis for adjustments using the market approach, to accurately estimate replacement cost new and depreciation, and to better defend the final value estimate.

## **DATA COLLECTION: - FIELD INSPECTION**

Before beginning field work, it is important that the assessor become familiar with Volume 2 of the *Assessment Manual* and the Property Record Card. This will ensure that sufficient data is obtained in the field and will help to minimize errors.

The PRC is a four-sided folder card, which is used to list residential and agricultural properties. The front side is used to enter property identification data such as the parcel number, name and address of owner, legal description, etc. The area is large enough to incorporate pre-printed labels if so desired.

The second side provides an area for a detailed listing of building characteristics, an area to sketch the building, and a pricing ladder to compute the value of the building using the cost approach to value.

Other features and additional attachments are listed on the third side of the property record card. An area is provided to list other minor buildings and apartments, and a blank space is provided to attach a photograph and make notations.

The fourth side provides space for all land listing data and computations, including a sketch of the parcel, property identifiers such as parcel number and property location, sales data, building permit records, and Municipal Assessment Report information. It is important that proper consideration be given to the various factors affecting land value and that these factors be documented. Use, depth, influence factors, topography, utilities, type of street or road, dwelling setback, fronting traffic, and zoning should all be indicated on the card. By showing these factors, differences in land assessments can be readily explained.

The PRC should be studied to determine exactly what information is needed and how it will be recorded. It is important to develop a system of recording data, which will be uniformly applied throughout the district. Because the information contained on the PRC is the basis for the final value estimate, it is essential that it is field verified and accurate. Certain assessment districts using computerized assessment software may use a system generated data collection form to gather this information.

The quality of construction will have a significant effect on the value of a dwelling; therefore, it is important that the assessor become familiar with the various grade classifications used in the *Manual* and the specifications of each grade. The four principal quality grade classifications used in Volume 2 are as follows:

Grade A	<b>Excellent Quality</b>
Grade B	Good Quality
Grade C	Average Quality
Grade D	Fair Quality

To cover the entire range of construction quality, two additional quality grade classifications have been established: "AA" grade, which incorporates the very best quality of materials and workmanship, and "E" grade, which incorporates the least expensive and inferior quality of materials and workmanship.

These six grades cover the entire range of dwelling construction from the least expensive to the finest of quality. Since each of the various grades have design and construction features unique to that grade, the assessor should thoroughly examine and become familiar with the specifications of each grade as outlined in Volume 2 of the *Manual*.

To aid the assessor in estimating depreciation, the *Assessment Manual* provides a CDU (condition, desirability, and usefulness) Rating Guide. The guide establishes eight rating classifications ranging from excellent to unsound, with accompanying definitions of the observed physical condition of the building, and its degree of desirability and usefulness for its age and type. A residual table (Basic Percent Good Table), which is used in conjunction with the CDU Rating Guide, is also provided. This will indicate the appropriate residual for a structure, based upon its condition, desirability, and usefulness as observed by the assessor. To properly use the tables, the assessor should study the CDU rating system with its definitions, keeping in mind that the tables are only guides and the true measure of depreciation must be obtained from market studies. However, with valuation experience, the tables can be refined to give adequate residual, or percent good estimates. When listing a large volume of properties, the assessor will find these tables extremely useful for being consistent in depreciation considerations.

Upon entering the field, the assessor should be concerned with the following points:

- 1. Proper identification of the parcel
- 2. Property owner interview
- 3. Measuring improvements and interior inspection
- 4. Proper classification and depreciation estimates
- 5. Land value factors

Proper identification of each parcel is essential. The assessor should verify each legal description to ensure that it accurately describes the parcel being assessed. Any incorrect legal descriptions should be researched as necessary and corrected. The record cards should also be labeled with the property owner's name and address, the parcel number, and the size of the parcel when available.

The property owner interview is a means of receiving additional information on a property and establishes good public relations. For many property owners, this is the primary contact with the assessor's office. The assessor should have proper identification and state the purpose of the inspection. Any questions pertaining to the assessment process should be answered and data should be collected in the most efficient manner possible. The assessor can obtain construction costs, ages of buildings, and sales information from the property owner. At this time sales can also be verified, and a check made for any changes to the improvements since the date of purchase. If the occupant is a tenant, the amount of rent paid should also be obtained. Follow-up for any unanswered questions is also very important. An important question to ask but often overlooked is "Do you know of any factors that might affect the value of your property?" These factors range from special easements to unusual soil conditions. Many times peculiar situations are overlooked until the assessed value is disputed by the owner. Before leaving the assessor should advise the owner when information relevant to the current assessment will be available. Improvement inspection and measuring pertains to collecting and recording complete data regarding the physical characteristics of the improvements to be assessed. This includes properly completing the property record card to show the style, age, size, quality of construction, condition, and other relevant physical features. To be sure that nothing is overlooked during the inspection, many assessors set up a routine. For instance, the interior inspection may begin with the basement and continue on to the last level needing inspection. The lister completes the property record card while inspecting the house. Upon leaving the property, the card is checked to be sure that adequate information has been collected.

Since building area serves as a basis for making comparisons using the market approach and gross rent multiplier analysis, and is important in estimating replacement cost using the cost approach, special attention should be given to the measurement and sketching of improvements. Each item requiring an area should be measured to the nearest foot. The dimensions should be written on a preliminary sketch and later transferred to the record card. This sketch should contain dimensions, story heights, and labeling.

The final sketch drawn on the record card should be neat and to scale. Dimensions should be properly placed so that areas are correctly calculated and the labeling should be legible and complete. Detached garages and miscellaneous detached sheds need not be sketched since their dimensions are listed elsewhere on the property record card.

Once the assessor has collected sufficient interior and exterior information, it is possible to subjectively consider the improvements and determine the proper grade. Grading the house becomes relatively simple since the inspection will show the design, planning, materials, workmanship, and aesthetic features present. As each class has varying degrees of these characteristics, a tentative grade can be chosen. A quick comparison of the information recorded on the record card with the specifications in Volume 2 of the assessment *Manual* will show if a different grade is indicated. The assessor must exercise caution not to confuse the concepts of quality and condition when selecting the proper grade. This is especially applicable to older buildings where a deteriorated condition can have a noticeable effect on physical appearance. A building will always retain its initial grade of construction regardless of its existing deteriorated condition. The grade ultimately selected must reflect that original built-in quality, and the selection of that grade cannot be influenced in any way by the physical condition of the building.

Physical condition does; however, bear a direct relationship to the desirability, usefulness, and therefore, marketability of a structure and it is important that it be carefully evaluated when estimating depreciation. In evaluating the condition of a structure, the assessor must consider age, adequacy of equipment, types of repairs needed, and types of repairs already made. Consideration must also be given to whether or not it is functionally adequate. By using information obtained from market analysis and guides such as the CDU Rating Guide and Basic Percent Good Table found in Volume 2, depreciation estimates can be made quickly and accurately.

## SALES COMPARISON APPROACH

The method of valuation, which most nearly conforms to the statutory requirement of market value, is the sales comparison or market approach. This approach is based on the principle of substitution which presumes that an informed purchaser will pay no more for a property than the cost of acquiring a substitute property currently on the market with the same utility as the subject property. The general procedure using this approach is the same as was previously discussed for the valuation of land using the comparable sales approach. That is, after collecting and analyzing data on each property sold, a comparison chart is set up with the sales listed horizontally and the comparison factors listed vertically. The sale prices are then adjusted to reflect the amount that each property would have brought on the market if it had the same characteristics as the subject. The following example illustrates this technique. (The lot is also included in this comparison.)

The subject to be assessed is a one-story, three bedroom, one-bath, single-family residence which is five years old. It has an attached double garage, an average woodburning fireplace, and central air conditioning. A study of the market indicates that there are five sales in the neighborhood which are similar to the subject in age, quality of construction, and amenities.

**Sale 1** is a four-bedroom, one-story, two-bath residence with an attached double garage. It has a large fireplace, central air conditioning and sold for \$150,000 one year ago.

**Sale 2** is a three-bedroom, one-bath residence with no fireplace or air conditioning. It has an attached single car garage and sold for \$148,000 recently.

**Sale 3** is a three-bedroom, two-bath residence with an average fireplace, attached double garage, and central air conditioning. It sold recently for \$162,500.

**Sale 4** is a three-bedroom, two-bath residence with a single car garage. It has central air conditioning and a large fireplace. In addition, there is surplus land included in the sale with an estimated value of \$16,000. It recently sold for a total of \$178,000.

**Sale 5** is a four-bedroom, two-bath residence with an attached double garage. It has central air conditioning and a large fireplace. The sale price included personal property worth \$3,200. It sold for a total price of \$173,500.

For purposes of this analysis, assume the following relationships as demonstrated by the market: the average woodburning fireplace has a value of \$4,000; a large, better quality fireplace has a value of \$5,600; a double garage will bring \$5,000 more than a single one; a fourth bedroom will command an additional \$4,000; and a second bath will bring an additional \$3,000; central air conditioning is worth an additional \$2,500; and property values in this particular neighborhood are increasing at 10% per year.

## **Case Study**

Under the column entitled "subject," the property characteristics or factors affecting the value of the subject property are listed for ready reference. Sale price, of course, is the unknown that is being sought; therefore, that section of the comparison chart has not been completed. Since the subject property has not recently sold, the date of sale section of the chart has also been left blank. The subject has a fireplace and central air conditioning and this has been noted in Figure 8-5. The other items have been listed on the market comparison chart in the same manner.

Sale 1 also has a large fireplace while the subject has only an average one. An adjustment must be made to correct for this difference in the two properties. The specifications listed the value of a large fireplace at \$5,600 and an average woodburning fireplace at \$4,000, or a difference of \$1,600. In order to make the sale comparable to the subject, \$1,600 must be subtracted from the sale price.

This sale has central air conditioning and an attached double garage. Since the subject also has these features, there is no dollar adjustment made for these items.

There are two baths in Sale 1 while the subject has only one. The value of the extra bath is indicated at \$3,000; therefore, this amount must be subtracted from the sale price to make it comparable to the subject. Sale 1 has four bedrooms while the subject has three. The value of the extra bedroom is indicated at \$4,000.

This amount is subtracted from the sale price to compensate for the fourth bedroom.

The lots of Sale 1 and the subject are both comparable and there was no personal property included in the sale; therefore, no dollar adjustment is required for these items.

When all of the adjustments to the selling price of Sale 1 are totaled, they amount to a plus adjustment of \$6,400. This amount is added to the sale price of \$150,000 to give an indicated market value of \$156,400 for the subject property based on the adjusted sale price of comparable 1.

The same technique is used for the remaining comparable sales. Upon viewing the market comparison chart, it can be seen that Sale 3 is the most comparable to the subject property and required only one adjustment. Based upon this sale, the indicated value of the property is \$159,500.

Appraisal is not an exact science. It is not possible to estimate market value with a precision that would yield a figure in exact dollars and cents; therefore, value estimates are generally rounded to the nearest hundred dollars. In this particular example, no rounding was necessary; however, had the value estimate been \$159,485, for example, it would have been rounded to \$159,500.

It is obviously not feasible to develop a market comparison chart for every property in a municipality. Therefore, it is important that some type of sale listing be prepared for use in defending value estimates whether they are derived directly from the market, or from using the cost or gross rent multiplier approaches. In preparing the listing, sales should be stratified by primary value factors such as neighborhood, quality or grade, size, or age. This will enable the assessor to quickly locate comparable sales for a specific property. Figure 8-7 illustrates a sales listing chart with some of the main value factors that should be included to make it as useful as possible.

Figure 8-6
Market Comparison Chart

Sale	Subject	No. 1	No. 2	No. 3	No. 4	No. 5
Sale Price	?	\$150,000	\$148,000	\$162,500	\$178,000	\$173,500
Date of Sale	_	1 yr.				
		+15,000	Recent	Recent	Recent	Recent
Fireplace	Average	Large	None	Average	Large	Large
	Woodburning	-1,600	+4,000	Woodburning	-1600	-1600
Air	Central	Central	None	Central	Central	Central
Conditioning			+2,500			
Garage	Attached	Attached	Attached	Attached	Attached	Attached
· ·	Double	Double	Single	Double	Single	Double
			+5,000	_	+5,000	_
Bath	One	Two	One	Two	Two	Two
	bath	bath	bath	bath	bath	bath
		-3,000	_	-3,000	-3,000	-3,000
Bedrooms	Three	Four	Three	Three	Three	Four
		-4,000	_	_	_	-4,000
Lot	Average	Average	Average	Average	Larger	Average
	· ·	_	_	_	-16,000	_
Personal	None	None	None	None	None	Est. worth
Property		_	_	_	_	-3,200
Total	_	+6,400	+11,500	-3,000	-15,600	-11,800
Adjustment		•	•		•	•
Indicated	\$159,500	\$156,400	\$159,500	\$159,500	\$162,400	\$161,700
Market Value	,	. ,	. ,	. ,	,	. ,

NOTE: The above values and unit prices are for illustration purposes only and are not meant to be a standard or average value.

Figure 8-7
SALES LISTING, WILLOW BROOK SUBDIVISION

Parcel Number	Address	Grade	eSize	Year Built	Beds	Baths		Central A/C	Garage	Exterior Walls	Lot Size	Land- scape	Sale Price	Sale Date	Time Adj. Sale Price
75326682	201 Oak	C+	1580	1978	4	2	Yes	Yes	2 car	Frame	66x120	Good	\$159,900	7/97	\$162,900
75465437	452 Maple	C+	1600	1978	4	2	Yes	Yes	2 car	Alum.	66x120	Good	163,000	1/98	163,000
75465439	456 Maple	C+	1600	1976	3	2	Yes	Yes	2 car	Alum.	66x120	Good	157,000	6/97	159,900
75465248	911 Elm	C+	1640	1979	4	2	Yes	Yes	2 car	Frame	66x120	Good	161,000	10/97	162,000
75465298	546 Ash	C+	1760	1975	3	1	Yes	No	2 car	Brick	66x120	Ave.	154,000	4/97	157,600
75465764	995 Jackson	C+	1800	1977	4	2	Yes	Yes	2 car	Frame	80x120	Good	166,000	1/98	166,000

## **COST APPROACH**

If the highest and best use of a property is its present use and the improvement is relatively new, a valid indication of value may be derived using the cost approach. The cost approach is based on the principle of substitution, that is, that a well-informed buyer will pay no more for a property than the cost of purchasing an equally desirable substitute property with like utility. The basic steps in the cost approach are as follows:

- 1. Estimate the value of the site as if vacant and available to be put to its highest and best use.
- 2. Estimate replacement cost new of the structure.
- 3. Estimate accrued depreciation from all sources.
- 4. Subtract the accrued depreciation estimate from the estimate of cost new to arrive at a present value for the improvements.
- 5. Add the present value of the improvements to the estimated land value for a total property value.

At this point, it must be noted that cost is not the same as, nor does it necessarily create, value. The assessor must continually analyze sales that have occurred to determine the relationship between replacement cost and market value, and to develop sound judgment regarding observed condition, the market's reaction to the market place, and accrued depreciation.

## **Replacement Cost**

Replacement cost is the current cost of producing an improvement of equal utility to the subject property; it may or may not be the cost of reproducing a replica property. The distinction being drawn is one between replacement cost, which refers to a substitute property of equal utility, as opposed to reproduction cost, which refers to a substitute replica property. In a particular situation the two concepts may be interchangeable, but they are not necessarily so. They both, however, have application in the cost approach to value, the difference being reconciled in the consideration of depreciation allowances.

In actual practice, developers and builders for obvious economic reasons generally replace buildings, not reproduce them. It logically follows that if an appraiser's job is to measure the actions of knowledgeable persons in the marketplace, the use of proper replacement costs should provide an accurate point of beginning in the valuation of most improvements.

The replacement cost includes the total cost of construction incurred by the builder whether preliminary to, during the course of, or after completion of the construction of a particular building. Among these are material, labor, all subcontracts, builder's overhead and profit, architectural and engineering fees, consultation fees, survey and permit fees, legal fees, taxes, insurance, and the cost of interim financing.

There are various methods that may be employed to estimate replacement cost new. The methods widely used in the appraisal field are the unit-in-place or component part-in-place method, the model method and occasionally the quantity survey method.

The **Unit-In-Place Method** is employed by establishing in-place cost estimates (including material, labor, overhead, and profit) for various structural components. The prices established for the specified components are related to their most common units of measurement such as cost per yard of excavation, cost per linear foot of footings, and cost per square foot of floor covering.

The unit prices can then be multiplied by the respective quantities of each as they are found in the composition of the subject building to derive the whole dollar component cost, the sum of which is equal to the estimated cost of the entire building, providing of course, that due consideration is given to all other indirect costs which may be applicable. This method of using basic units can also be extended to establish prices for larger components in-place such as complete structural floors (including the finish flooring, subfloor, joists, and framing) which are likely to re-occur repeatedly in a number of buildings.

The **Model Method** is still a further extension, in that unit-in-place costs are used to develop base unit square foot or cubic foot costs for total specified representative structures in place, which may then serve as "models" to derive the base unit cost of comparable structures to be appraised. The base unit cost of the model most representative of the subject building is applied to the subject building and appropriate tables of

additions and deductions are used to adjust the base cost of the subject to account for any significant variations between it and the model.

The **Quantity-Survey** Method involves a detailed itemized estimate of the quantities of various materials used, labor and equipment requirements, architect and engineering fees, contractor's overhead and profit, and other related costs. This method is primarily used by contractors and cost estimators for bidding and budgetary purposes and is much too laborious and costly to be effective in everyday appraisal work, especially in the mass appraisal field. The method, however, does have its place, in that it is used to develop certain unit-in-place costs, which can be more readily applied to estimating for appraisal purposes.

Pricing schedules and related cost tables are included in Volume 2 of this *Manual* to assist the appraiser in arriving at an accurate estimate of replacement cost new. They have been developed by applying unit-in-place costs to the construction of specified hypothetical or model buildings. Application of the schedules involves the selection of the model in terms of components construction which most nearly resembles the subject building and adjusting its price to compensate for all significant variations. The schedules and tables have been developed to be used primarily in assessment environments. As such, they have been designed to provide the assessor with an uncomplicated, fast and effective method of arriving at an accurate estimate of replacement costs. While the costs provide for replacement using modern materials, they do not account for functional obsolescence caused by design, style, layout, etc. Therefore, the assessor must still account for this in the depreciation estimate. In addition, the cost figures do not include secondary costs such as closing costs, interior decorating, final grading, landscaping, etc., which account for the difference between the new construction cost and a higher sale price.

While the cost tables, in conjunction with the local modifiers have been prepared in a manner which will reflect construction costs in the various parts of the state, actual known costs of construction should be compared with the costs as estimated by the tables whenever possible. Such comparisons will help to build the assessor's confidence in the validity of the cost tables, and provide the basis for warranted adjustments to the local modifier.

Applied properly, this cost information will assist the assessor in arriving at valid and accurate estimates of replacement cost new as of a given time. The difference between the replacement cost new and the present value of a structure is depreciation. The final step in completing the cost approach is to estimate the amount of accrued depreciation and deduct that amount from the replacement cost new.

#### **Depreciation**

Depreciation can be simply defined as "a loss in value from all causes." As applied to real estate, it represents the loss in value between market value and the sum of the replacement cost new of the improvements as of a given time. The causes for the loss in value may be divided into three broad classifications: Physical Deterioration, Functional and Economic Obsolescence.

**Physical Deterioration** pertains to the wearing out of the various building components, referring to both short-life and long-life items, through the action of the elements, age, and use. The condition may be considered either "curable" or "incurable," depending upon whether it may or may not be practical and economically feasible to cure the deficiency by repair and replacement.

**Functional Obsolescence** is a condition caused by either inadequacies or overadequacies in design, style, composition, or arrangement inherent to the structure itself which tend to lessen its usefulness. Like physical deterioration, the condition may be considered either curable or incurable. Some of the more common examples of functional obsolescence are excessive wall and ceiling heights, excessive structural construction, surplus capacity, ineffective layouts, and inadequate building services.

**Economic Obsolescence** is a condition caused by factors extraneous to the property itself, such as changes in population characteristics and economic trends, encroachment of inharmonious land uses, and governmental restrictions. The condition is generally incurable in that the causes lie outside the property owner's realm of control.

Once depreciation from all causes has been estimated, that amount is deducted from the replacement cost new, yielding a final value estimate for the improvement. While it is true that a close relationship between cost of replacement and the ordinary market value concept can usually be found for the average or typical residence, the assessor must always be aware that cost less an average amount for depreciation is not necessarily equivalent to ordinary market value in every case. Each property is unique and must be given individual consideration regarding observed physical deterioration and the various types of obsolescence.

There are limitations to the use of the cost approach to valuation. Depreciation is a critical factor when using this approach. Since the value of a structure may vary substantially depending on the depreciation estimate, it is essential that the depreciation estimate be accurate. In general, when an improvement suffers a substantial loss in utility, it is more difficult to accurately estimate depreciation and, therefore, the cost approach becomes less reliable. Examples where the cost approach may not be entirely reliable are properties with very old or poorly maintained improvements and properties where the improvement does not represent the highest and best use of the site.

#### **GROSS RENT MULTIPLIERS**

Residential property generally is not purchased for investment income; therefore, net income is not customarily used in estimating the value of residential property. However, residential property is often rented, and there is a method by which an indication of value can be obtained from rental information. This is through the use of the gross rent multiplier, which is a simple-to-use method of making comparisons between the subject property and comparable properties which have been sold where rents are available. The gross rent multiplier is used to express the relationship between gross rent and the value of a property and is derived by dividing the selling price of a property by the gross rental income at the time of the sale:

<u>Sale Price</u> = Gross Rent Multiplier Rental Income

For example, the gross rent multiplier for a property with an annual rental income of \$7,800 and a sale price of \$82,000 would be computed as follows:

 $\frac{\$82,000}{7,800}$ = 10.5

It is also possible to compute a monthly gross rent multiplier by using the monthly rental, rather than annual rental income:

Sale Price = Monthly Gross Rent Monthly Rental Multiplier Income

Using the same example with monthly, rather than annual rental income, the monthly gross rent multiplier is calculated as follows:

\$82,000= 126.2

The gross rent multiplier, when applied to the market rental for the subject property, will provide an estimate of value for the subject. Market rent is the amount of rental income that a property will bring on the open market. It is indicated by the rent that is currently being paid for properties comparable to the subject property. In estimating market rental for the subject, it is important that the rental properties used as comparables be in the same market as the subject and that the rents are current.

Once the market rental and the gross rent multiplier have been estimated, it is possible to estimate the value of the subject by multiplying the market rental by the gross rent multiplier (value = market rental x gross rent multiplier). For example, if the annual market rental of the subject is \$7,900 and the gross rent multiplier is determined to be 10.5, the value of the subject would be estimated as follows:

$$7,900 \times 10.5 = 82,950$$

which would be rounded to \$83,000. If the sales used for gross rent multiplier analysis are truly comparable to the subject, their multipliers should be grouped within a close range. Where there are a large number of sales, sample statistics can be used to estimate the gross rent multiplier. That is, the mean, median, and mode for the multipliers can be computed for use in selecting the appropriate gross rent multiplier. If there are too few sales to rely upon the use of sample statistics, the assessor must select the multiplier based upon judgment and analysis of the data available.

For example, the assessor may have only four sales of rental properties that are truly comparable to the subject. The monthly gross rent multipliers are shown in Figure 8-8.

Figure 8-8
Monthly Gross Rent Multipliers

	Sale Price	<b>Monthly Rentals</b>	Monthly GRM
Sale 1	\$91,500	\$750	122.0
Sale 2	\$99,600	\$800	124.5
Sale 3	\$96,800	\$770	125.7
Sale 4	\$96,000	\$760	126. 3

It is the assessor's judgment that the subject is better than Sale 2, but not quite as desirable as Sale 3. The gross rent multiplier for the subject would probably lie somewhere between 124.5 and 125.7. In this case, the assessor would probably use 125 as the gross rent multiplier.

While gross rent multipliers are simple to use in estimating value, to be effective they must be based on a sufficient number of truly comparable arm's-length sales on which verified, unfurnished rentals have been obtained. It is important that the sale properties be similar to the subject in area, number of rooms, functional utility, condition, quality of construction, value range, and neighborhood. Because gross rent multipliers will vary depending on these factors, it is not possible to establish a "standard" gross rent multiplier for use throughout a municipality; it must continually be recalculated from current sales and rental incomes for various types of properties.

# Part III SPECIAL RESIDENTIAL PROPERTIES

### **HIGH END RESIDENCES**

### **Unique Custom Built**

The recently constructed expensive home can cause some difficulty when making the assessment. Some smaller municipalities may have no comparable sales to serve as a basis for estimating the ordinary market value of this type of home. The fact that a home in a district has never sold for greater than a specified amount does not limit the value to be used for the assessment on this type of home. The homes that have sold are not comparable and, therefore, cannot be expected to control the value established on a recently constructed luxury type residence.

A home costing considerably more than the average home has a limited number of financially capable purchasers. When put up for sale, such a home will often require a longer period of time on the market before a sale occurs. Where no comparable homes have been sold to establish a market value, the assessor will necessarily have to resort to, and place considerable reliance on, the cost of construction less accrued depreciation as a guide to arrive at the ordinary market value of the property.

The fact is that the owner did purchase the materials used in construction as well as the services of laborers, contractors, and architects at the time the home was constructed, and the home was built in accordance with the owner's specifications. The assumption can be made that had an identical structure been available, the taxpayer would have been willing to pay the same amount or more, thus eliminating the trouble of overseeing its construction and the delay of occupancy. When viewing this class of residence, the assessor may find certain items that may have been of considerable importance to the original owner and excessively expensive to construct, but may not enhance the value of the property to a subsequent prospective buyer. If this is true, the assessor will have to rely on judgment to make the necessary functional obsolescence adjustments in a cost approach to arrive at the market value of the property.

## **Older Mansion-Type Residences**

Most assessors will be faced with the problem of valuing homes constructed in an era when the materials used at the time were plentiful and labor was cheap. Usually these homes were custom built to the specifications of the owners or their architect, featuring many built-in luxuries that may have been desirable only to the property owner building the home. Even at the time the home was originally constructed it is doubtful that the luxuries considered important to the builder would have had the same appeal to another prospective purchaser.

To reproduce an early 1900's mansion to the original specifications could cost more than a home with similar utility using today's construction methods. These homes were often constructed of the best materials and usually well maintained so that even though maximum deterioration is accounted for, the reproduction cost less depreciation gives no indication of its current market value. If this is true, an obsolescence factor must be applied to obtain market value.

The original design may include factors such as high ceilings that may no longer be in demand and must be recognized as obsolescence by the assessor. The market value concept is controlling when assessing a property of this kind, the same as in all other properties. Some assessors may find a few sales in their municipality which can be used in making assessments on similar old, expensive properties; however, many assessors will not have sales to guide them in making such assessments. In these cases, they may be able to obtain some help by considering sales in nearby districts. The information obtained may serve as a guide in determining value for assessment purposes where the properties are similar and the location is comparable.

Where no sales are available, the assessor will find it helpful to give some thought to the potential use of the property as it relates to its neighborhood. It is possible in many cases, to make apartments of such properties if apartments are in demand and if zoning permits. Some of these properties are located near colleges and universities and have been converted to rooming houses and are producing a measurable income. If rent multipliers are available from the municipality or from other nearby districts, they may be used to estimate value.

8-24 Revised 12/08

#### RIPARIAN PROPERTY

Riparian refers to the bank or shore of a river or lake. Riparian property is property along the bank or shore of a body of water such as a stream, river, or lake. This section will explain the special nature of riparian property, how it affects the ownership rights, and how the assessor should value this property.

In the early days of the state, the waterways provided the fastest and most efficient method of transporting goods and people. The waterways were also the principle method of moving timber from the forests to the sawmills. Land travel was slower and more difficult than travel by water. Therefore, the waterways became the "highways" of that time. If the shore owners were allowed to control the waterways, they could build barriers to travel, impose tolls, or otherwise disrupt travel upon the waterways.

To prevent the disruption of the use of the waterways the state was granted control of all navigable waters. The beginning of state control of navigable waters is expressed in Section I, Article IX of the Wisconsin Constitution which granted the state jurisdiction over the Mississippi River and all navigable waters leading to the Mississippi and St. Lawrence Rivers. The Constitution declared these waters to be "common highways and forever free to the inhabitants of the state and the citizens of the United States." Section 30.10, Stats., and various court cases have extended the state control to all navigable lakes, streams, and rivers. This control of all navigable waters was also extended to guarantee the public's right to recreational uses such as hunting, fishing, boating, etc.

Navigable water was originally defined as any lake, stream, or river capable of floating logs to market. This definition was later expanded to include the floating of a canoe or boat as the determination of navigability. It is not necessary that the water be navigable year round. It is sufficient if the water level is periodically high enough to permit navigation and remains so long enough to make the stream useful as a highway. The courts have been liberal in declaring waters navigable including water 2 feet deep, muddy lakes, and marshes.

While the state has jurisdiction over all navigable waters, it does not necessarily have title to the bed, or land, underneath the water. The ownership of the bed is governed by statutes and court cases, and will vary depending on the type of body of water. The ownership is generally as follows:

- Natural Navigable Lakes The State owns title to the bed of all natural navigable lakes to the high water mark. The state owns the bed in trust for the people and cannot sell this right.
- 2) Navigable Rivers and Streams The shoreline middle of the river. In rare cases, the shoreline owner will sell the land up to the waters edge and retain ownership of the bed of the river. Although this situation is rare, the assessor must carefully examine the legal description to ensure that the owner is assessed for the exact amount of property owned. The boundaries of the lot that establish ownership of the shoreline extend to the "thread" or center of the stream and define the portion of the bed owned by the shoreline owner. In the following example Lot A is 60 feet by 120 feet and borders on a 30 foot wide river. The amount of the bed is determined by extending the boundaries of the lot to the center of the stream. In this case, the shoreline owner owns a portion of the bed that is 15 feet (to the center of the stream) by 120 feet or 1,800 square feet.

Figure 8-9

30

15

120

60 LOT A

3) Artificial or Man-Made Lakes and "Flooded Lands" - An artificial or man-made lake is usually created by a developer or other landowner who erects a dam on a stream or river causing the stream to overflow the surrounding land to create a lake. The developer plans to subdivide the surrounding land into lakefront lots and sell them for more than the land would be worth in its previous condition. The creation of an artificial lake is a complicated process. The Department of Natural Resources must approve the creation of an artificial lake and local or county agency approval may be required. A lake cannot be created on the lands of others without their permission.

In Haase v. Kingston, 212 Wis. 585, the court held that title to the bed of an artificial lake remains with the owner of the land on which the lake is created. If the developer owns title to all of the land on which the lake is created, then the developer retains title to this land. The developer may convey the portion of the bed along with the lots, retain the title to the bed, or convey to a third party, possibly the state. The assessor must carefully examine the legal documents creating the lake and the deeds for the lots to determine who owns title to the bed. An artificial lake may also be created by the flooding of a gravel pit. This occurs when the operator of a pit hits a stream that fills up the pit. The title to the bed of this lake will remain with the owner of the pit until the owner conveys the title.

The creation of "flooded lands" is similar to the creation of artificial lakes. A power company or other concern constructs a dam on a river which causes the overflow or flooding of the banks of the river behind the dam. The owner of the shoreline property that is to be flooded retains title to the land after it is flooded. The primary purpose is the creation of the dam and the flooded lands are a result of that process. This differs from an artificial lake where the primary purpose is the creation of the artificial lake and the sale of the surrounding land.

**Meandered Lake and Streams -** On township maps, lands bordering on streams and bodies of water will be designed as government lots. In these government lots, the water line of the stream or body of water has been meandered in the original government survey and the exact acreage of the lot to the water line set down. In the meandering process, the regular section lines are run to an intersection with the mean high-water mark of such a body of water, at which intersection corners called meander corners are established. The line that is run between meander corners, approximately following the margin of a permanent body of water is called a meander line. Meander lines are not ownership boundaries. They merely determine the sinusoidal line, or the approximate line, of the stream or body of water. Lakes and streams on which these lines have been established are called meandered lakes and streams.

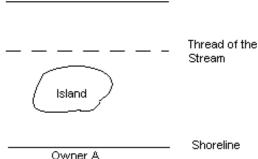
The boundary of riparian land on a meandered lake is the high water mark of the lake. The boundary of riparian land on a meandered stream is the thread or center of the stream.

Islands - The ownership of islands should not present a problem for the assessor. In most cases, the survey or deed will establish ownership of the island. However, there are cases where the island has not been surveyed or deeded or where the water has receded to such an extent as to expose an island. The island in these situations will be owned by the owner of the bed. In the case of a navigable lake, the ownership of the island will pass to the state since it owns the bed in trust. In the case of islands in the stream or river, the owner of the shoreline property owns the bed to the thread of the river and would own the island or portion of the island above the shoreline owner's portion of the bed.

In Figure 8-10 the entire island lies on Owner A's side of the thread of the stream. Therefore, Owner A owns the entire island.

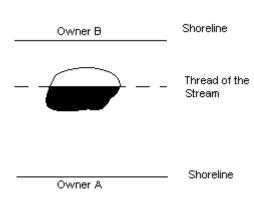
Figure 8-10

Shoreline Owner B



In Figure 8-11, the thread of the stream splits the island. Owner A owns that portion of the island that lies on Owner A's side of the stream and Owner B owns the portion of the island that lies on Owner B's side of the stream (shaded portion of island).

Figure 8-11



6) Accretion and Reliction - Accretion is the gradual and imperceptible addition to the real property by the deposit of mud, sand, or sediment through the action of the water. Reliction is the recession of a body of water that leaves the land uncovered. When the water periodically rises over the land and then recedes, there is no reliction. For example, the rise in the water level as a result of spring rains and the subsequent lowering of the water level as a result of dry summer conditions that is part of an annual cycle is not reliction.

The result of the accretion and reliction processes is to increase the amount of the riparian land. The owner of the riparian property also becomes the owner of any land created by accretion or reliction. The reasoning behind this is that the main value of riparian property lies in its access to the water. If the riparian owner did not gain ownership of this land, access to the water could eventually be cut off, decreasing the value of the original shore land. Since accretion and reliction produce only gradual and imperceptible additions to the real property, there should be little, if any affect on the value of the land over the short term. However, the assessor should continue to monitor these situations since, over a longer period of time, there might be a large enough change to affect the value of the land.

#### RIPARIAN VALUATION

The assessment of shoreline property is to be based on the market value of the property. The best evidence of market value is the recent arm's-length sale of the subject if, according to professionally acceptable appraisal practices, the sale conforms to recent arm's-length sales of reasonably comparable property. In the absence of a sale of the subject, or when that sale is not the best evidence of market value, the assessment should be based on recent arm's-length sales of reasonably comparable property.

In estimating the value of the land abutting the water, the assessor must consider the same items as would be evaluated for all other land. These include zoning, topography, soil condition, area, natural features, shape, frontage, and depth. In addition, there are several factors unique to shoreline property that the assessor must consider. Among these are water frontage, water access, and water view which can exist in isolation or in various combinations.

1) <u>Frontage</u>. Quality of shoreline can significantly affect the value of a property. The assessor should first determine whether the lot has primary (direct) frontage on a lake or river or whether the lot has secondary (inferior) frontage on a creek, canal, channel or small lagoon. The value of secondary frontage can vary depending on accessibility to larger bodies of water such as rivers and lakes and can be influenced by factors such as reeds and water depth. In addition, the quality of frontage should be evaluated. For example, a shoreline lot with swampy frontage is probably worth less than a lot with a clean, sandy beach.

- 2) <u>Private Access</u>. Some properties have water frontage but no access. Examples are lots on steep terrain and rock or lots with a road right-of-way between the residence and the water. Alternately, some lots have no water view or frontage but have deed restricted private access to a lake. The existence and ease of water access normally has an effect on value which the appraiser must consider in developing an opinion of value and which should be evaluated separately from the characteristics of frontage and view.
- 3) <u>View</u>. Properties with a water view generally have a higher market than similar properties without a water view. A property may have water frontage but no view of the water because of terrain or other physical factors while a property with no frontage may have a highly desirable view of the water. The view should be valued separately from access and frontage inasmuch as it affects market value.
- 4) <u>Location (public access</u>). Lots that are adjacent to a public beach or public boat launch will usually be less valuable than a lot that is not near a public beach. Public access areas will usually be more crowded and noisy than areas that are more secluded and private.
- 5) **Flooding**. Lots that are subject to regular and/or extensive flooding are generally less valuable than lots that experience few problems with flooding
- 6) **Erosion**. A lot that is continually losing shore land due to erosion may not be worth as much as a lot that experiences little or no erosion. This problem is most severe along Lake Michigan where the rise in the water level has caused a great deal of damage to the shoreline. When dealing with land susceptible to severe erosion, the assessor may find that rocky shore land has more value than sandy shore land because the rocky shore land is less susceptible to erosion.

Because the influence of water can have a significant effect on value, the assessor is required to identify any water characteristics of the site in the eRETR/PAD system. The categories for eRETR are:

- <u>Lake Frontage-Primary.</u> Parcel has direct frontage on a lake
- <u>Lake Frontage–Secondary.</u> Parcel has frontage providing access to a lake which is not direct or is very undesirable. Indirect frontage may include frontage to a channel, canal, or creek providing access to a lake. Very undesirable access may include frontage which provides minimal access due to poor shore (reeds, minimal water depth, etc).
- <u>Lake View.</u> Parcel has no lake frontage or access but benefits from a view of the lake
- <u>Lake Access</u>. Parcel has no direct frontage on the water but has deeded access to a boat dock/slip that is over and above typical public access points.
- River Frontage-Primary. Parcel has direct frontage on a river.
- River Frontage-Secondary. Parcel has frontage providing access to a river which is not direct or is very undesirable. Indirect frontage may include frontage to a channel, canal, or creek providing access to a river. Very undesirable access may include frontage which provides minimal access due to poor shore (reeds, minimal water depth, etc). This also includes smaller rivers or creeks which are not typically developed for recreational purposes (though may have canoeing, etc)
- River View. Parcel has no river frontage nor access but benefits from a view
- River Access. Parcel has no direct frontage on the water but has deeded access to a boat dock/slip over and above typical public access points.
- Other. Parcel has a water feature which does not fit the above definitions. This may include ponds or lagoons with no access to larger rivers or lakes.

There are several methods that the assessor may use to estimate the value of lakeshore property. One of these methods is to develop a sales comparison grid and make adjustments for the differences between the subject and the comparable sales. NOTE: For further information on developing elements of comparison and the adjustment processes please refer to the Improvement Valuation section of Chapter 7.

Example: The subject property has 60 feet of shoreline and is 120 feet deep, has a good sandy beach, is subject to only rare flooding, is not near a public beach or boat launch, is zoned residential, is a level lot, and the soil condition is typical of most lots in the area.

There are 5 sales along the same shoreline:

**Sale Number 1**: This lot sold for \$57,500 two months ago. The lot has 75 feet of frontage and is 130 feet deep. The lot is swampy, is zoned residential, and is not level.

**Sale Number 2**: This lot sold for \$66,800 six months ago. The lot has 120 feet of frontage and is 125 feet deep, is zoned residential, is adjacent to a public beach, is subject to frequent flooding, is level, and has a rocky beach.

**Sale Number 3**: This lot sold for \$61,500 one year ago. The lot has 55 feet of shoreline and is 120 feet deep, has a good sandy beach, is zoned residential, is not near a public access, is not subject to flooding, is level, and the soil condition is typical of most lots in the area.

**Sale Number 4**: This lot sold for \$58,800 six months ago the lot has 60 feet of shoreline and is 125 feet deep, is zoned residential, is not near a public access, is subject to occasional flooding, and has a good sandy beach. The lot slopes slightly from the shoreline back, and the soil condition is typical of most lots in the area.

**Sale Number 5**: This lot sold for \$63,700 two weeks ago. The lot has 65 feet of shore line and is 120 feet deep, is zoned residential, is not near a public access, is subject to occasional flooding, and has a slightly rocky beach. The lot slopes slightly toward the shoreline, and the soil condition is slightly swampy.

Through an analysis of the market the assessor has determined the following adjustments:

**Time** Sales prices are increasing approximately 5 percent per year.

**Flooding** Occasional flooding requires a 10 percent adjustment. Frequent flooding makes the sales

not comparable.

**Beach** A slightly rocky beach requires a 5 percent adjustment. A swampy beach makes the sales

not comparable.

**Topography** A slight slope requires a 5 percent adjustment. A severe slope requires a 15 percent

adjustment.

**Soil Condition** A slightly swampy soil requires a 5 percent adjustment. A very swampy soil makes the

sales not comparable.

From the above conditions, the assessor can readily see that Sales Number 1 and 2 are not comparable to the subject and should not be considered in the valuation process. The assessor can then establish the following grid for the subject and the remaining 3 sales.

	Subject	Sale #3	Sale #4	Sale #5
Sale Price	-	\$61,500	\$58,800	\$63,700
Time Adjustment	-	+5%	+2 1/2%	-
Time Adj. Sales Price	-	\$64,600	\$60,300	\$63,700
Flooding	Rare	Rare	Occasional +10%	Occasional +10%
Beach	Sandy	Sandy -	Sandy -	Slightly Rocky +5%
Topography	Level -	Level -	Slight Slope +5%	Slight Slope +5%
Soil Condition	Typical -	Typical -	Typical -	Slightly Swampy +5%
Depth	120 feet	120 feet -	125 feet -	120 feet -
Zoning	Residential -	Residential -	Residential -	Residential -
Public Access	None -	None -	None -	None -
Adj. Sales Price		\$64,600	\$69,300	\$79,600
Frontage	60 feet	55 feet	60 feet	65 feet
Adj. Sales Price per Front Foot		\$1,175	\$1,155	\$1,225

The assessor could reason that the adjusted sales price of the three comparable sales produces a narrow range of value estimates and that because Sale Number 3 has the fewest adjustments, it provides the best estimate of market value. Therefore, the estimated market value of the subject property is:

$$60 \text{ feet x } \$1,175/\text{foot} = \$70,500$$

Another method that the assessor may use to estimate the land value is the base lot method. Using the base lot method, the assessor selects a typical, centrally located lot and adjusts all of the sales to reflect the characteristics of the base lot. The assessor uses the value of the base lot to estimate the values of all the other lots. This method is more fully explained in the section on Developing Standard Unit Values.

If there are no sales or only a limited number of sales of vacant land, the assessor can use the abstraction method to value the land. The abstraction method uses sales of improved properties to estimate the vacant land values. The assessor estimates the depreciated cost of the improvements and deducts it from the total sales price to arrive at a value estimate for the land. Because of the difficulty of accurately estimating the depreciation of older buildings, this method works best with newer buildings that have experienced little or no depreciation.

Assume that the assessor has analyzed the sales of improved properties, calculated the depreciated cost of the improvements, and constructed the following chart:

Total		Depreciated						
Sales		Improvement				Front	(=)	Land Value
Price	(-)	Cost	(=)	Land Value	(÷)	Feet		Per Front Foot
\$291,800	-	\$182,000	=	\$109,800	÷	90	=	\$1,220
\$309,000	-	\$195,000	=	\$114,000	÷	100	=	\$1,140
\$266,400	-	\$164,000	=	\$102,400	÷	80	=	\$1,280
\$289,100	-	\$177,000	=	\$112,200	÷	95	=	\$1,180
\$308,900	-	\$189,000	=	\$119,900	÷	110	=	\$1,090
\$269,900	-	\$173,000	=	\$ 96,900	÷	85	=	\$1,140

The assessor has now established a range of values from \$1,090 to \$1,280 per front foot and can proceed to use these land values in the same manner as the vacant land sales to estimate the land values for all shoreline property. The assessor can also use the abstraction method when there are only a few vacant land sales to strengthen the reliability of the value estimates.

The above methods should enable the assessor to value most shoreline property. These methods apply equally to property located on navigable lakes, streams or rivers, or man-made lakes. However, there may be some rare situations where the bed of the water may present some special problems for the assessor.

- 1) Natural Navigable lakes. Since the state owns title to the bed of all natural navigable lakes, there is no need for the assessor to value the bed of the lake. The assessor may use the methods illustrated above to determine the value of shoreline property.
- 2) Streams or rivers. The shoreline owner owns the bed of the stream to the center of the stream. Therefore, this must be included in the assessment. This should not present a significant problem for the assessor since the vacant land sales of shoreline property that are used to establish the assessments will include the value of the bed.

The only problem that the assessor may encounter is when the shoreline property does not include the bed. The assessor can detect this rare occurrence through an analysis of the legal description. As long as the shoreline property owner has access to the river, the value of the shoreline property should not differ from comparable shoreline property that includes the bed. In this case, the value of the bed would be minimal and unless there is some special value to the bed, the assessor may use a nominal or zero value to value the bed.

In those cases where the shoreline property owner is prevented by the deed from access to the river, the value of the shoreline property is established by the sale of comparable property not located on the shoreline. The value of the bed is the value of comparable shoreline property with access minus the estimated value of the shoreline property without access. The value of the bed is then the value of access to the river.

- 3) Artificial or man-made lakes. The bed of an artificial or man-made lake can be subject to three ownership conditions:
  - a) The ownership of the bed will run with the ownership of the shoreline property.
  - b) The ownership of the bed will be conveyed to the state to be held in trust for the public.
  - c) The ownership of the bed will be retained by the developer.

In situation (a), the value of the bed will be included in the sales price of the shoreline property. The assessor should value these properties based on the sales of comparable properties.

Situation (b) is the same as a navigable lake. The state owns title to the bed and the shoreline owner has access to the lake. The value of the shoreline property should be based on the sales of comparable properties,

Situation (c) can have two alternatives. In one, the developer retains title to the bed but the shoreline property owners have access to the lake. The value of the shoreline property will be established by the sales of comparable properties. In the other alternative, the shoreline property owners do not have access to the lake. The value of the shoreline property will be based on the sales of comparable properties that do not have access to the lake.

### **Summary of Riparian Property**

This section has explained the special nature of riparian property, how it affects ownership rights, and how the assessor should value this property. This section has also discussed navigable waters and the ownership to the bed of navigable waters, including the ownership of islands and the affect of accretion and reliction on riparian property.

The valuation section emphasizes the sales comparison approach and includes examples of how to apply this approach to riparian property. This section also discusses the special factors that affect the value of riparian property, including the quality of frontage, view, and access, and the susceptibility of the property to flooding and erosion.

#### CONTAMINATED PROPERTY

## **Identifying the Contamination**

Contaminated properties present a unique valuation problem for assessors because of the difficulty in identifying contamination. The assessor can identify physical and functional factors that affect value, such as a deteriorated roof or old-fashioned plumbing fixtures, through an inspection of the property. Wisconsin Statute Section 299.01(4) defines "environmental pollution" as "the contaminating or rendering unclean or impure the air, land or waters of the state, or making the same injurious to public health, harmful for commercial or recreational use, or deleterious to fish, bird, animal or plant life." Brownfield properties represent a category of industrial or commercial sites where expansion or redevelopment is adversely impacted by known environmental contamination. Contamination factors, however, such as contaminated water system or a leaking underground storage tank, are not readily apparent.

Both Wisconsin Statutes and appraisal principles require the assessor to consider the affect of contamination on the value of real estate. One example where contamination is specifically referenced is Section 70.32(1m), Stats., states "In addition to the factors set out in sub.(1), the assessor shall consider the environmental impairment of the value of the property because of the presence of a solid or hazardous waste disposal facility." Section 70.327, Stats., states "In determining the market value of real property with a contaminated well or water system, the assessor shall take into consideration the time and expense necessary to repair or replace the well or private water system in calculating the diminution of the market value of real property attributable to the contamination."

The most common types of contaminants are physical substances which when introduced to the property create an environment deemed unsafe or potentially hazardous. Examples include substances, such as nitrates, radon, pesticides, asbestos, and fertilizers, which adversely affect air, water, or soil quality.

Contaminants may be introduced directly onto the property, such as through the action of the property owner or the leaking of an underground storage tank. Contaminants may also be introduced indirectly through the contamination of adjacent or nearby property which in turn affects the subject. For example, a chemical on a property may seep into the water table that affects the water system or other properties. A substance must be declared a contaminant by an environmental regulatory agency, such as the Federal Environmental Protection Agency (EPA) or the Wisconsin Department of Natural Resources.

The assessor should monitor the activities of government pollution control agencies in the municipality to be aware of any contamination. If a property owner believes the property is contaminated, evidence should be given to the assessor. Because of the special knowledge required to identify the type and extent of contamination and associated clean-up costs, the assessor should obtain copies of reports by government agencies and environmental engineers before estimating value.

# **Estimating the Value**

- 1. The best evidence of value is the sale of the property if, according to professionally acceptable appraisal practices, the sale conforms to recent arm's-length sales of reasonable comparable property. An arm's-length sale assumes both the buyer and seller are knowledgeable about the condition and future use of the property, thus, any effect of contamination on the property's value will be reflected in the arm's-length sales price. There may be some properties so severely contaminated that the government agency will not allow the property to be used until the contamination has been removed. There may be a weak market for these properties and the assessor may be justified in placing a minimal value, such as \$100, on the property.
- 2. If the sale of the subject does not conform to recent arm's-length sales of reasonably comparable property, or if there is no recent sale of the subject, arm's-length sales of comparable property should be considered as the basis for the assessment. These should be properties of similar size, location, and use that suffer from the same contamination as the subject property. The assessor can develop a sales comparison grid and make adjustments for differences between the subject and comparable sales. If the comparables are exposed to similar contamination, there is no need to adjust for contamination. Determining the adjustment for contamination, however, is the subject of this section.

## **Determining the Adjustment for the Presence of Contamination**

**EXAMPLE 1**: To estimate the effect of contamination on property values, the assessor should compare sales of similar properties with and without the contamination. The difference between the sales prices of the properties can be attributed to the presence of contamination.

Assume the assessor has gathered the following sales information on properties that are similar except that some have a contaminated water system and some do not.

**Sale 1** is a 3 bedroom, 1 ½ bath ranch home on a 1-acre lot that *is not* subject to contamination. It sold for \$155,000.

**Sale 2** is a 3 bedroom, 1 ½ bath ranch home on a 1-acre lot that *is* subject to contamination. It sold for \$146,000.

**Sale 3** is a 3 bedroom, 1 ½ bath ranch home on a 1-acre lot that *is* subject to contamination. It sold for \$145,500.

**Sale 4** is a 3 bedroom, 1 ½ bath ranch home on a 1-acre lot that *is not* subject to contamination. It sold for \$155,000.

This data can be analyzed as follows:

#### SALES OF PROPERTY SUBJECT TO CONTAMINATION

	# Beds	# Baths	Lot Size	Sales Price
2 3	3 3	1 ½ 1 ½	1 acre 1 acre	\$146,000 \$145,500

### SALES OF PROPERTY NOT SUBJECT TO CONTAMINATION

	# Beds	# Baths	Lot Size	Sales Price
1	3	1 ½	1 acre	\$155,500
4		1 ½	1 acre	\$155,000

This data shows that properties subject to contamination sell for approximately \$10,000 less than properties not subject to contamination, and the assessor can then use this adjustment in the Sales Comparison Approach.

**EXAMPLE 2**: The subject is a 3 bedroom, 1 ½ bath ranch home on a 1 acre lot with a fireplace and a 2 car garage and *is* subject to contamination.

**Sale 1** is a 3 bedroom, 1 ½ bath ranch home on a 1-acre lot with a fireplace and a 1-car garage and *is not* subject to contamination. It sold last year for \$149,900.

**Sale 2** is a 3 bedroom, 1 ½ bath ranch home on a 1-acre lot with a 2-car garage but without a fireplace and *is* subject to contamination. It sold 6 months ago for \$140,000.

**Sale 3** is a 3 bedroom, 2-bath ranch home on a 1-acre lot with a fireplace and a 1-car garage and *is not* subject to contamination. It sold last month for \$159,000.

The market indicates that sales prices increased 5 percent in the last year; 2 bathrooms are worth \$2,500 more that 1 ½ baths; fireplaces are worth \$5,500; 2 car garages are worth \$3,500 more than 1 car garages; and the presence of contamination has a negative effect on value of \$10,000. The sales comparison grid follows:

	Subject	Sale 1	Sale 2	Sale 3
Sales Price		\$149,900	\$140,000	\$159,100
Time Adjustment		+5%	+2.5%	-
Time Adj. Sales Price		\$157,400	\$143,500	\$159,100
No. of Bathrooms	1 1/2	1 ½	1 ½	2
Bathroom Adjustment		-	-	-\$2,500
Fireplace	Yes	Yes	No	Yes
Fireplace Adjustment		-	+\$5,500	-
Garage	2 car	1 car	2 car	1 car
Garage Adjustment		+\$3,500	-	+\$3,500
Contamination	Yes	No	Yes	No
Contamination Adjustment		-\$10,000	-	-\$10,000
Adjusted Sales Price		\$150,900	\$149,000	\$150,100

Since the comparable sales all fall into a narrow range around \$150,000, the selected estimate of the market value of the property is \$150,000.

3. If there is no arm's-length sale of the subject property, and there are no sales of reasonably comparable property, consider all other factors that affect market value according to professionally acceptable appraisal practices. In estimating the value of contaminated property, the primary consideration is how much will it cost to cure the contamination. Estimate what the property would sell for without the contamination and subtract the cost to cure the contamination. This is the procedure for estimating curable physical and functional depreciation when using the cost approach.

EXAMPLE: A property has a contaminated well, and it will cost \$8,000 to drill a new well. The assessor has analyzed sales of comparable properties with good wells and estimates that the subject property would sell for \$164,000 without the contamination. In this example, the assessment should be reduced by \$8,000 to reflect the cost to cure. The adjustment may be higher or lower depending on the market's perception of the extent of the contamination and the effectiveness of the cleanup.

There may be some situations where the property is so severely contaminated that it may take several years to clean up the contamination. In these situations, the assessor should consider using a Discounted Cash Flow Analysis to estimate value. Using this methodology, the assessor deducts the present worth of the cost to cure the contamination from an estimate of the current uncontaminated market value of the property.

For example, a residence has a current uncontaminated market value of \$100,000. However, environmental engineers have discovered a contaminated water system that will take two years to cure at a cost of \$20,000 per year. Assuming the 16% capitalization rate used in the previous example, the assessor can determine the present worth of the cost to cure as follows:

Year 1	\$20,000x	.862068=	\$17,241	\$32,104
Year 2	\$20,000x	.743163=	<u>14,863</u>	
Present Wor	th of the Cost to	Cure	=	
	ket value w/o con worth of cost to ket value		\$100,000 <u>\$ 32,104</u> \$ 67,896 \$ 67,900	

### **Stigma**

Even after removal of the contamination there may be a stigma attached to the property that makes it less desirable than comparable properties. The effect of stigma on market value can vary greatly depending on the type of contamination, the cost to cure, and the results of the cleanup.

The effect of stigma can best be measured by the actions of the marketplace. If sales prices, asking prices, and offers are less than comparable property that is not contaminated, this indicates the market has attached a stigma to the property and should be reflected in the assessment.

#### **Severe Contamination**

The previous guidelines and examples present more common situations where the extent of contamination and its effect on value are readily identified and measured. However, there may be some situations where the extent of contamination is unknown and thus the effect on value is difficult to measure. While it is not possible to develop specific procedures for dealing with this uncertainty, the guidelines in this section provide a framework the assessor can use to gather information to help estimate the effect of contamination on value. For example, although there may not be sales of truly comparable contaminated property, there may be sales of other contaminated property indicating a range of values or, possibly, a percentage adjustment the assessor can use to reflect the contamination. Similarly, although an environmental engineer may not be able to estimate a specific cost to cure the contamination, the engineer may be able to estimate a range of costs and what are the probabilities that the cost to cure lies on the high or low end of the range. Properties with a great deal of uncertainty should be closely monitored and reviewed each year as more information becomes available to reduce the degree of uncertainty.

## HISTORIC PROPERTY

Historic properties are important because of their associations with historically significant people or events, or because they represent significant architectural styles or are important archaeological sites.

This has led to a growing preservation movement that has resulted in various levels of historic designation, as well as property restrictions, enforced through landmark ordinances, zoning ordinances, easements, and restrictive covenants designed to identify and preserve these properties.

In valuing an historic property, assessors should first analyze the type and level of historic designation and any restrictions that may affect the use of the property. The most common types of historic designation are the following:

### National Register of Historic Places and State Register of Historic Places

The National Register is a listing of historic properties which imposes no land use restrictions on property owners. Owners are free to demolish or alter their properties, unless federal or state funds or license are involved in a project, in which case the State Historical Society may have the ability to intercede. Owners are not required to open their properties to the public and may use their properties as they see fit. In limited cases, owners of National or State Register properties may claim federal income tax credits or, in rare cases, federal grants for rehabilitation of their properties. (For more information about the National Register program and its effects and restrictions, contact the Division of Historic Preservation of the State Historical Society at 608-264-6500).

# **Local Landmark Designation and Historic Zoning Ordinances**

The effects of local landmark designation or historic zoning vary from community to community, depending on the nature of the local landmark ordinance. In some cases, local designation is purely honorific; landmarked buildings are provided with markers, but the designation does not carry any land use restrictions. In other cases, landmark designation requires that owners receive local approval before making physical changes to their properties. (For more information about the effects of any local landmark ordinance or historic zoning, contact the appropriate Wisconsin city, village, town or unit of county government).

#### **Easements and Restrictive Covenants**

Under some circumstances, owners of National Register properties may attach restrictive covenants or easements to the deeds of their properties, usually in exchange for federal funds, federal or state income tax credits, or state property tax credits that they will receive. The effects of these easements or covenants will vary, as will the length of time that they remain in effect. The most common easements or covenants for historic buildings will require owners to keep their properties in good repair and obtain State Historical Society approval for proposed alterations. The most common covenants or easements for archaeological sites require owners to leave the land undeveloped and sometimes withhold it from active agricultural use. The terms of these easements vary from a few years to "in perpetuity." The County Register of Deeds should be contacted for the exact terms of any easements or covenant on any subject property.

In the case of National Register or State Register designation, there will be no restrictions on the use of the property, and there will be no effect on the highest and best use. Local landmark ordinances, historic zoning, easements, and restrictive covenants may impose significant restrictions that may affect a property's highest and best use. These may include the following:

- Inability to subdivide the property
- Inability to change physical features such as building height, size, interior floor plan, and interior and exterior finishes and decorative details
- Inability to expand or demolish the property
- Inability to change the use of the property in response to economic or market changes or the personal desires of the owner (in limited cases)

### **Highest and Best Use and Land Valuation**

Prior to valuing the property, the assessor must determine its highest and best use. Restrictions may have a significant impact on the highest and best use of historic property. For example, an historic covenant may require that a building be limited to the existing two stories in an area of five or six story buildings. In this case, the highest and best use of the property is not the same as surrounding property and should be reflected when estimating the property's value.

The major impact of the highest and best use will be on the land value of the property. The assessor should ensure that any comparable sales reflect the highest and best use of the subject property. In some situations, entire neighborhoods are subject to historic district regulations, and the assessor should try to locate comparable sales within the neighborhood for estimating land values. If most of the sales are of improved property, the assessor may have to use the abstraction and land residual techniques described previously in this chapter and in Chapter 9 of this *Manual*. If the assessor uses sales from other neighborhoods for comparables, those neighborhoods should have similar restrictions and be in a similar state of development to be comparable. For example, assume a municipality has several older residential neighborhoods that are in varying stages of rehabilitation. If the properties with-in the neighborhood are physically similar and in approximately the same stage of development, they may serve as comparables for the other historic neighborhoods. Caution should be used when the properties are not physically similar or the neighborhoods are in different stages of rehabilitation, unless the assessor can develop an adjustment to reflect these differences. An example of how to calculate this adjustment is shown in the Sales Comparison Approach in this section.

### **Improvement Valuation**

The best evidence of the market value of a property that is subject to historic designation or zoning, easements, or covenants is the sale of the property if, according to professionally acceptable appraisal practices, the sale conforms to recent arm's-length sales of reasonably comparable property. An arm's-length sale presumes both the buyer and seller are knowledgeable about the use of the property, and the sales price will reflect the above mentioned conditions. For example, if the property is subject to a restrictive covenant requiring the structure to be maintained in its current use, a knowledgeable buyer will pay only what the property is worth subject to the restriction.

### **Sales Comparison Approach**

If the sale of the subject does not conform to recent arm's-length sales of reasonable comparable property, or if there is not recent sale of the subject, arm's-length sales or comparable property should be considered as the basis for the assessment. The conditions mentioned earlier in discussing the use of comparable sales in valuing land also apply to using comparable sales in valuing improvements. Assessors who have few sales of historic property should contact assessors in other municipalities who have sales of historic properties for use as comparables.

The assessor should also consider comparing sales of historic properties with sales of comparable non-historic property to determine if there is some consistent relationship between these properties. This could be either a lump-sum or a percentage adjustment. Assume the assessor has gathered the following sales information on properties that are similar except that some are not subject to historic designation or zoning and some are not.

**Sale #1** is a five bedroom, three bath, 2 ½ story home with 2,500 square feet subject to historic designation or zoning. It sold for \$170,000.

**Sale #2** is a five bedroom, three bath, 2 ½ story home with 2,400 square feet not subject to historic designation or zoning. It sold for \$210,000.

**Sale #3** is a six bedroom, four bath, three-story home with 3,000 square feet subject to historic designation or zoning. It sold for \$250,000.

**Sale #4** is a six bedroom, four bath, three story home with 3,000 square feet not subject to historic designation or zoning. It sold for \$315,000.

**Sale #5** is a four bedroom, three bath, 2 story home with 2,700 square feet subject to historic designation or zoning. It sold for \$220,000.

**Sale** #6 is a four bedroom, three bath, 2-story home with 2,800 square feet not subject to historic designation or zoning. It sold for \$275,000.

The assessor notes that all six sales are similar and comparing the sales prices gives the following percent adjustment.

Sale #2 Sale #1 Difference	\$210,000 \$170,000 \$ 40,000	Sale #4 Sale #3	\$315,000 <u>\$250,000</u> \$ 65,000	Sale #6 Sale #5	\$275,000 \$220,000 \$ 55,000
Percent of non- historic sale	19%		21%		20%

In reviewing the sales, the assessor notes that property subject to historic designation or zoning sells for approximately 20% less than property not subject to this zoning. If there are not sales of comparable historic designated or zoned property, the assessor may be justified in using comparable non-historic designated or zoned properties and adjusting them by 20% to reflect the effect of historic designation or zoning. It is possible, depending on market conditions, that historic designated or zoned properties sell for more than non-historic designated or zoned properties, in which case the assessor would make a positive adjustment for the historic designation or zoning.

Assessors may also consider using sales price per square foot, per bedroom, or some other unit of comparison for historic residential property. Sales price per square foot is a common unit of comparison for commercial and industrial property, but is not often used for residential property. Because of the unique characteristics and features of individual historically significant residential properties, the assessor may find sales price per square foot to be a useful unit of comparison.

## **Cost Approach**

If there are no arm's-length sales of the subject or of comparable property, the assessor must consider all other factors that, according to professionally accept-able appraisal practices, affect market value. This primarily involves the use of the cost and income approaches to value. The cost approach, however, may pose unique problems in the value of historic property if the easement, covenant, or restriction requires exact maintenance or replacement or historic materials. (Assessors should check property restrictions carefully to determine whether such a requirement exists. While many easements and covenants require a replication of materials, most historic designations do not).

Reproduction cost means the cost of producing an exact replica of the structure using the same, or nearly similar, materials, design, and quality of workmanship. While reproduction cost will give a more accurate representation of an historic property, it is difficult to estimate costs for materials and, in some cases, techniques that are no longer used. In addition, reproduction cost may contain substantial functional obsolescence because of obsolete materials and design, which can be very difficult to measure.

Replacement cost is the cost of a structure having the same utility but using current materials, designs, and methods. This eliminates much of the functional obsolescence of reproduction cost, but may also eliminate many of the features that make historic properties unique and add to their value.

This does not mean the assessor should ignore the cost approach. Although it has problems, it does provide a starting point in the valuation process and may be the only information available to the assessor. The assessor should use this approach with care, and, if there are sales available, use them to justify the use of reproduction or replacement cost.

For example, assume the assessor has sales of improved historic property and valid estimates of land value. The assessor can subtract the land value from the sales to yield improvement values. Comparing these improvement values with estimates produced by using the replacement and reproduction costs may show that one technique produces more accurate and consistent values.

Another issue with the cost approach is remodeling and rehabilitation. Frequently, historic properties are purchased in a deteriorated condition and need substantial remodeling or rehabilitation to restore them. While remodeling usually increases the value of the property, it does not necessarily increase the value by the cost of the remodeling. Reasons for this are the following: (a) there may be substantial demolition costs, and (b) the high costs of acquiring historically accurate construction materials may make the total cost of remodeling higher than the corresponding increase in value. This may be especially true for residential property where the desire to restore an historic property to its former condition may become more important than economic considerations. In addition, the remodeling may take several years and the full value of the remodeling may not be realized until it is complete.

## Income Approach

The income approach, as described in Chapter 9 of this *Manual*, can be used to value historic property. There are, however, a number of items unique to historic properties, which affect the income stream, the expenses, the gross rent multiplier (GRM), and the capitalization rate.

The assessor should try to use similar historic properties subject to the same restrictions when estimating market rent. For example, there may be restrictions that limit the possible uses or the ability to alter the property to meet current market demands such as adding new bathrooms or remodeling to allow more efficient uses. This may reduce the desirability, and, thus, the market rent of the property.

Restrictions on historic properties may result in higher expenses than for non-historic properties. Maintenance costs may be higher because of the need to perform maintenance more frequently, use more costly repair materials, and the prohibition on using certain cleaning methods because of their effects on the historic materials. Insurance costs may be higher because the materials used to repair this structure as an historic building may be more costly.

Assessors should consider using Gross Rent Multipliers (GRM), as discussed elsewhere in this *Manual*, to value historic residential properties. GRMs may be affected by the restrictions placed on historic properties. Investors may require a lower GRM because of the higher expenses and the greater perceived risk due to the inability to convert the property to alternative uses to reflect market changes. The assessor should analyze sales of similarly restricted historic properties and talk to investors, brokers, and appraisers to ensure that the GRM is typical for this type of property.

If these properties are large, owners may divide them into apartments to provide income to help pay for the rehabilitation and maintenance for these properties. Assuming the Gross Rent Multipliers fall within a relatively narrow range, the assessor may be justified in using them to help value other historic residential properties that are rented but have not sold.

#### Summary

In summary, the growing interest in historically significant properties has resulted in historic designation or property restrictions designated to preserve them. In assessing historic property, assessors should not assume that any property restrictions have resulted from historic designation until they have examined the appropriate landmark ordinances, zoning ordinances, easements, or covenants. Most historic designations carry few or no property restrictions.

#### **EARTH SHELTERED HOUSING**

Interest in new forms of housing has expanded over the years. One of the alternative types of housing that became popular for a time was is the earth sheltered or underground house. The past popularity of earth shelter housing can in large part be related to the greater awareness of energy conservation.

This type of home offers potential savings in energy consumption and costs. This is due to the ability of the earth to act as a moderator of temperature. This effect can be illustrated by the climate in northern Wisconsin, where the above ground temperature can range from -30°F to +100°F, while at a depth of 10 feet the ground temperature only ranges between +47°F and +51°F. In addition to this moderating of temperature, there is a delayed reaction when the soil heats up or cools off. The soil temperature at a depth of 10 feet is three months behind the surface temperature. When the surface soil is experiencing winter temperatures, the soil at a depth of 10 feet is experiencing fall temperatures and so on. Consequently, there may be a considerable reduction in energy consumption. Earth sheltered housing also provides greater durability and protection from the elements than conventional housing.

Since earth sheltered homes are relatively new concepts in housing, there are some barriers to their construction and acceptance that have to be considered. The major barrier is one of financing. Lending institutions are somewhat reluctant to make construction loans for alternative housing types because there have not been enough sales of these alternative homes to establish a market. In addition to financing, local zoning ordinances and building codes tend to restrict the construction of this type of alternate housing.

In the appraisal and assessment of earth sheltered homes, the assessor encounters problems not present with conventional homes. This housing form may not have adequate sales, resulting in a lack of sales data for use in the sales comparison approach to value. These types of structures are generally built for owner occupancy; therefore, the income approach is of little use in their valuation. This leaves the cost approach as the main appraisal method available to the assessor.

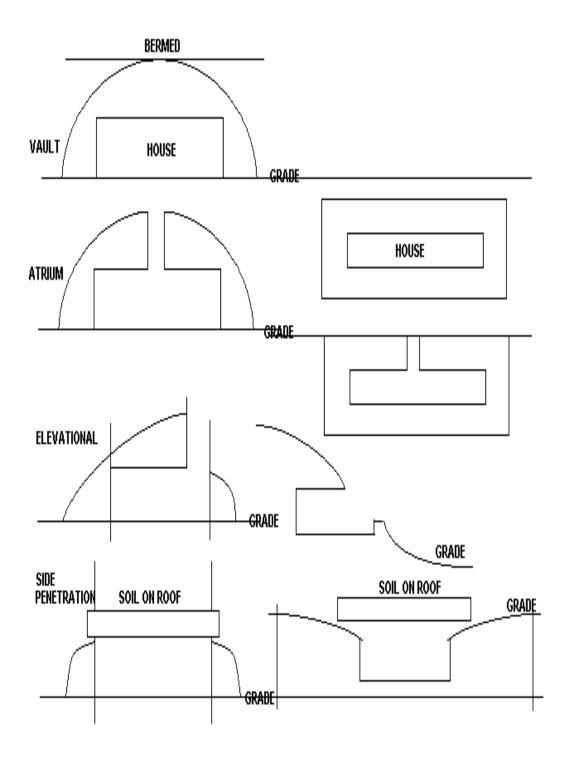
The costs can vary greatly from one earth sheltered home to another, depending on the type of construction, individual site preparation, and the cost of concrete, which is the major building component of earth shelter homes.

There are two basic types of earth sheltered home construction: 1) bermed - where the structure is built on grade and then covered with earth; and 2) chambered - where the site is excavated and the structure is built below grade. These two types of construction are built in four basic designs (See figure 8-12):

- 1. Vault entire structure is under the surface
- 2. Atrium sunken patio open to sky provides light, air, access
- 3. Elevational uses southern exposure for windows, door, view, passive solar collection
- 4. Side penetration provides light, air, access, and expansion potential

If a solar system is integrated in the building, the system may be eligible for a property tax exemption.

Figure 8-12



#### RENEWABLE ENERGY SYSTEM INCENTIVES

## **Property Tax Exemption for Solar and Wind Energy Systems**

With the passage of Chapter 349, Laws of 1979, a property tax exemption was established for any solar or wind energy system that meets the requirements of Section 70.111(18), Stats. The Department of Industry, Labor, and Human Relations was originally responsible for determining if the system met the requirements necessary for exemption. However, with the passage of 1983 Wisconsin Act 27, the assessor became responsible for making the determination.

For purposes of this exemption, "solar energy system" means equipment that directly converts and then transfers or stores solar energy into useable forms of thermal or electrical energy. Solar energy systems include equipment which converts and then transfers or stores solar energy into useable forms of energy for:

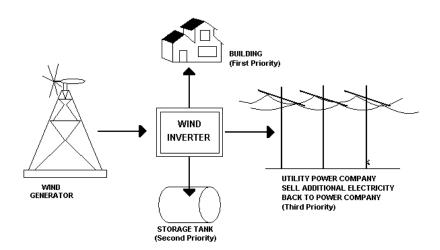
- 1. Space heating or cooling
- 2. Crop drying
- 3. Electricity generation (photovoltaic)
- 4. Hot water heating

"Wind energy system" means equipment which converts and then transfers or stores energy from the wind into useable forms of energy (See Figure 8-13).

The exemption applies whether the solar or wind energy system is deemed personal property or is so affixed to the realty as to be classified as real estate. This exemption does not apply to any equipment or components in a solar or wind system that would be present as part of a conventional energy system. Also, the exemption does not apply to a system that operates without mechanical means (e.g. passive systems).

In order to receive exemption for a renewable energy system, the owner of the system must obtain a Request for Exemption of Renewable Energy Systems from the assessor and return the completed form to the assessor by March 1 following the January 1 assessment date for which the exemption is claimed. A copy of the exemption form for renewable energy systems is included in Chapter 17. The assessor should examine both the request and the system to ensure that the requirements of s. 70.111(18) are met before granting the exemption.

Figure 8-13
Wind Power Conversion



#### SOLAR ENERGY SYSTEMS

With the dramatic increase in oil and natural gas energy prices in the 1970's, renewable energy systems started to become economically viable alternatives. One of these renewable energy systems is the use of solar energy to generate heat and hot water. There are two types of solar energy systems: active or passive. Active systems make use of mechanical hardware to collect, store, and transfer the energy. Passive systems do not involve the use of mechanical hardware; but instead, rely on the natural use of the sun's energy. A simple example of a passive solar system would be a home with a large, south-facing window that allows the low winter sun to help heat the interior of the house, but has enough of an overhang to prevent the higher summer sun from overheating the home.

Regardless of the type of system, one of two mediums is used for the transfer of energy. Either liquid or air is used. The use of liquid has the potential for freezing during the winter. Usually an anti-freeze is added to the liquid to prevent freezing of the liquid. Each system also requires an auxiliary or back-up conventional system which is capable of providing 100% of the heating load during cloudy overcast days when the sun is unavailable. All of the components of the conventional heating system are assessable.

The assessor should note that while this section provides an explanation of several of the more common solar energy systems and distinguishes between active (exempt) and passive (taxable) systems, there may be situations where these distinctions are not clear-cut. This may be due to the great variety of systems in existence, to new innovation in the field of solar energy or to individual adaptations that blend features of both systems. Therefore, the assessor should investigate each solar application to determine if the system operates with mechanical means and is thus exempt.

# Active Air Collector/Rock Storage System with Air Distribution (See Figure 8-14)

This system begins with the sun heating the air flowing through the collector. If the temperature in the home is below that set at the thermostat, the warm air flows right into the heating ducts. If the temperature in the living area is adequate, the heat flows into the storage bin and heats the 1½-2-inch rocks. As the temperature cools in the evening, the heat stored in the rocks flows into the heating system. Cold air is returned to the collector to be reheated. An auxiliary furnace exists to provide heat on cloudy days and when there is no heat in the storage bin. The collector, duct work and dampers to and from the collector, and the storage bin are exempt. The auxiliary heating system and all duct work associated with a normal heating system is taxable **Figure 8-14** 

Collector

Cold Air
Return

Dampers

Auxiliary

Storage

Active Liquid Collector/Liquid Storage with Air Distribution (See Figure 8-15)

8-43 Revised 12/08

This type of active system begins in the collector with a liquid (usually water with anti-freeze and anticorrosion additives). This liquid is pumped through the collector where it absorbs heat from the sun, is then pumped through a heat exchanger coil to heat the liquid in the storage tank and back to the collector. Liquid in the storage tank is pumped through a second heat exchanger to heat the air that flows into the living area. Again an auxiliary heating system is provided for those days when there is inadequate solar energy to heat the home. The collector, any piping to and from the collector, the storage tank, and heat exchangers are exempt. The auxiliary heating system, any usual ductwork, and any typical controls are taxable.

Collector

Collector

Cold Air

Air

Storage

Exchangers

Auxiliary

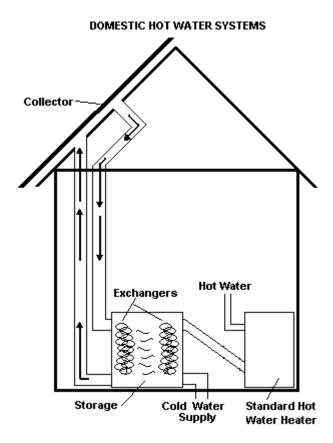
Heat

Figure 8-15

### **Domestic Hot Water System (See Figure 8-16)**

A third application of active solar energy is for domestic hot water. The vast majority of hot water systems use liquid although it is possible to use air. The sun heats the liquid in the collector. The liquid then flows through the exchanger where it heats the liquid in the storage tank. It then flows back to the collector where it is reheated. The cold water supply passes through an exchanger in the storage tank where it is heated. This hot water flows into the hot water heater where it is stored and dispensed as needed. The collector, any pipes to and from the collector, the heat exchangers, and the storage bin are exempt. The cold water supply pipes, the standard hot water heater, and any normal water pipes used within the home are taxable.

Figure 8-16



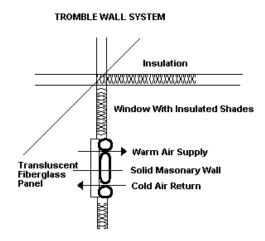
**Passive Solar Homes** 

Instead of using the flat plate solar collectors that are used in the active solar homes, passive solar homes use various design features to gather, store, and distribute solar energy. One is to maximize the heat gain by using south-facing windows while minimizing heat loss by the extensive use of insulation. The second feature is the use of "thermal mass." "Thermal mass" is any building material that retains heat and cools off slowly. This would include stone, concrete, masonry, etc. Usually, rooms with large window areas experience a great deal of heat loss at night. By using a thermal mass material that slowly gives off heat during the night, the room will not experience a dramatic temperature loss. This thermal mass can be incorporated into the walls, floors, or ceilings. The third design feature is the use of the roof overhang or other shading devised to reduce summer heat. One other feature often found in solar homes is the use of special thermal drapes to prevent heat loss through the windows.

# **Tromble Wall System (See Figure 8-17)**

The main design features of this home are large south-facing windows and a masonry wall painted a dark color to increase heat absorption. Translucent fiberglass panels are placed in front of the masonry wall to create an air space. The sun heats up the air in the air space as well as the masonry wall. The heated air may be transferred by use of ducts and fans to other areas of the house with the cold air returning to the air space. During the night, the masonry wall radiates the stored heat into the home to maintain the temperature. Insulated shades are used on the windows at night to reduce the heat loss through the windows. The fiberglass panels can be opened during the summertime to provide air circulation. A longer overhang prevents the sun from overheating the home in the summer. As this system is a passive system and operates without mechanical means, none of it is exempt.

Figure 8-17
Solar Envelope Home (See Figure 8-18)

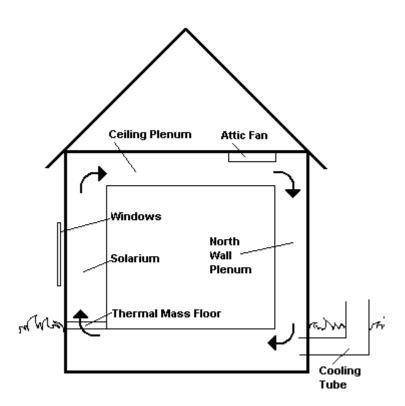


The purpose of the envelope home is to create a layer or blanket of warm air on four of the six sides of the home. This creates an envelope around the interior of the home, which insulates it from the exterior weather conditions.

Large south-facing windows allow the sun to heat the air and partial thermal mass and partial wood deck floor in the solarium. A principle of physics is that warm air rises. As the air in the solarium is heated, it rises into the ceiling plenum or chamber and passes into the north wall plenum. As the air passes through the north wall plenum, it begins to cool and drops into the basement. This is aided by the continued flow of warm air from the solarium that pushes the cooler air into the basement. This continual flow of warm air from the solarium creates an insulating blanket or envelope around the living area to protect it from the cooler exterior air.

When the sun is unavailable, the thermal mass part of the floor radiates its stored heat into the envelope. The system also uses geothermal energy to warm the home. The temperature of the earth and hence the basement is 45-55 degrees. As the air in the upper part of the envelope cools, the air in the basement will become the warmest in the system. This warmer air will rise from the basement into the solarium and the plenums or chambers to keep a warm envelope surrounding the home.

Figure 8-18



During the summertime, the envelope home uses the longer roof overhang to prevent the sun from overheating the air in the solarium. In addition, air enters the cooling tube and is cooled by the earth to its temperature of 45-55 degrees before entering the basement. This cooler air is drawn through the envelope by the use of an attic-ceiling fan. This fan also pulls the warm air out of the envelope and into the attic where it exits through attic vents. The solarium windows can be opened to provide additional ventilation and to push cool air rising from the basement into the living area. As this is a passive system and operates without mechanical means, none of the equipment is exempt.

### **SOLAR ENERGY - APPRAISAL IMPACT**

When dealing with the valuation of solar energy systems, the assessor will encounter three different situations:

- 1. A property with a renewable energy system that was assessed in the previous assessment year but qualifies for exempt status for the current assessment year. In this case, the assessor must determine the contributory value of the active solar or wind energy system and deduct that amount from the total value of the property.
- 2. A property built after January 1, of the previous assessment year which includes an exempted renewable energy system, or an existing property with an exempted renewable energy system added (retrofit) after January 1 of the previous assessment year, where the taxpayer has properly applied for a property tax exemption. The property must be valued as if it were a conventional home without a solar or wind energy system.
- 3. A property built after January 1, of the previous assessment year which includes a renewable energy system that is not exempt, or an existing property with a nonexempt renewable energy system added (retrofit) after January 1, of the previous assessment year.

These systems would not qualify for a property tax exemption. The assessor must estimate the contributory value of the renewable energy system and include that amount in the current assessment.

When valuing properties with renewable energy systems, the three approaches used to arrive at market value are the same ones used when valuing properties with conventional energy systems. There are, however, some unique factors and elements, which must be considered when valuing a solar property.

### **Market Approach**

The major limiting factor here is the lack of solar energy property sales. Solar lot values can be estimated by checking on the sales of properties in solar subdivisions or of lots that have attached solar covenants and easements. There are solar subdivisions where solar covenants are written into agreements and where the lots are specifically laid out for solar use.

Where there are sales of properties with solar energy systems, the following procedure can be used to determine the contributory value of the energy system:

- 1. Obtain sale of property(ies) with a solar energy system. The sale must include standard financing agreements and must be found to be an arm's-length transaction.
- 2. Locate a sufficient number of comparable properties that have sold but do not have a solar energy system. The sale terms must be investigated and an analysis of the sale must be made to determine if the sale is an arm's-length transaction.
- 3 Make the necessary adjustments to the comparable sales. All adjustments must be justified, based upon market information.
- 4. Determine the adjusted indicated market value for each of the comparable sales. This will establish an indicated market value range for the subject property.
- 5. Choose the comparable sale most similar to the subject property. This decision is based upon the adjustments made to each comparable (the number and type).
- 6. Compare the adjusted market value of the comparable to the subject's sale price. The difference should indicate the contributory value of the solar energy system to the subject property.

Comparisons should also be made of the contributory value of the solar energy system as determined from the market to the installation cost new of that type of system. This would provide an indication of the energy system's contributory value as a percentage of cost new.

## **Cost Approach**

It is estimated that the average solar energy system has a twenty-year life. The assessor must determine the solar energy system's total depreciation. This would include physical, functional, and economic depreciation. Becoming familiar with current solar techniques will allow the assessor to evaluate a solar energy system. It is important to determine if the system is properly sized and designed. Over or under improvement would be just cause for applying functional obsolescence to a system. The assessor, in most circumstances, will not have the necessary technical knowledge to evaluate a system's design and performance. The assessor should contact a local solar engineer or the Department of Industry, Labor, and Human Relations, Safety and Buildings Division.

The assessor must also consider the property's access to the sun and the lot's relationship to true south. These considerations of sun access and relationship are the major differences in site analysis for a solar property versus a non-solar property. Southern exposure is required for solar energy use, and either large lot size, solar easements, or solar covenants may be required to ensure access to sunlight. The assessor must also consider the location of buildings, improvements, and trees on adjoining properties that may eventually interfere with solar access.

### **Income Approach**

Since few solar residential properties are rented, this approach applies mainly to apartments, duplexes, and commercial buildings. The income approach on solar properties has not been used extensively since there are not many commercial solar buildings in the United States. Because this approach rewards lower operating expenses, it would tend to result in higher values for solar equipped buildings than it would for comparable non-solar buildings. The energy savings potential of solar buildings may also make them more attractive to lenders. As energy savers, the properties offer significant protection against rising fuel costs and this may result in lower capitalization rates. This, in turn, would result in higher values for solar buildings.

Regardless of the valuation approach used, the assessor must estimate the contributory value of both the solar energy unit and the conventional heating system.

#### CONDOMINIUMS

A type of housing which has become increasingly popular is the condominium. Condominiums offer the advantages of home ownership with minimum burden of property care for the individual.

The purchaser of a condominium buys an individual unit in a condominium project together with an undivided interest in the common elements. Each unit is located within a specified air lot, and all areas in and outside of the building which are not part of the individual units are jointly owned as common elements. Common elements may include the roof, halls, lobby, stairs, basement, pool, tennis courts, recreation hall, driveways, sidewalks and the land on which the building is located. All property owners in a condominium project have mutual rights of support, access, use and enjoyment of the common elements. The owner of a condominium receives a deed as though the unit were detached, and the title to each unit is recorded separately. A unit in a condominium may be mortgaged, leased, or sold, the same as any other property.

### **Condominium Declaration and Plat**

Chapter 703 of the statutes, which is known as the Condominium Ownership Act, regulates condominiums in Wisconsin. It provides procedures for the establishment and organization of condominiums.

A condominium may be created by recording a condominium declaration and plat with the Register of Deeds of the county in which the property is located. A condominium declaration includes such items as the name and address of the condominium, a description of the land on which the condominium is located; a description of each unit, including its perimeters, location and other data; a general description of the common elements with a designation of those portions of the common elements that are limited and the unit to which the use of each is restricted; and the allocation of percentage interests in common areas to each unit.

At the time the condominium declaration is recorded, a condominium plat must also be filed for record. The condominium plat contains the name of the condominium; a survey of the property described in the declaration showing the location of the building(s); and floor plans of all buildings on the property with the dimensions, floor area, location of each unit and all common elements shown. Every unit in the project is designated on the plat by the unit number or other appropriate designation.

# **Assessment Roll Listing**

Each unit in a condominium must be listed in the real estate assessment roll with a legal description and separate assessment for land and improvements. Since a specific piece of land is generally not bought and sold with each condominium unit, it is generally not possible to have a legal description that describes a specific piece of land for each unit. Section 703.12, Stats., provides that individual units in a condominium be described by the letter or number or other appropriate designation of the unit as shown on the condominium plat together with reference to the condominium instruments. This is similar to the listing of lots in a recorded subdivision, where each lot is described by referencing the name of the plat, and the lot and block within that plat.

Condominiums should be entered in the assessment roll in alphabetical order by condominium plat name, and in regular order within each condominium. In general, the description will also show the percentage interest in common areas allocated to each individual unit. For example, the legal descriptions for units within the Forest Hills Condominium project would be listed in the assessment roll as follows:

Forest Hills Condominium Unit 101 and a 0.45% interest in the common areas as recorded in the Forest Hills Condominium Homes Plat, Vol. 736, P. 159.

Forest Hills Condominium Unit 102 and a 0.45% interest in the common areas as recorded in the Forest Hills Condominium Homes Plat, Vol. 736, P. 159.

In this example, Forest Hills Condominium refers to the name of the condominium plat, and it is followed by the unit number, percentage interest in the common areas, and volume and page of the recorded plat in the Register of Deeds office.

To be certain that all property in the taxation district is accounted for, it is also a good idea to list the legal description of the land on which the condominium project is located, along with the total acreage. The legal description is found in the condominium declaration. This entry would contain no assessment since the land value is prorated among the various units. A notation to that effect should be made in the assessment roll next

Wisconsin Property Assessment Manual to the legal description.

#### **Valuation**

A condominium unit, together with its undivided interest in the common elements, constitutes real property. Each unit, with its percentage interest in the common elements, is subject to separate assessment and taxation. When performing the assessments, the assessor must determine the market value of each individual unit in the condominium project, including its share of the common elements.

The assessor should look at the condominium declaration first as it will usually detail what are common elements and how these elements are allocated to each individual unit.

Complete data collection is necessary to properly assess a condominium. When collecting data, the condominium declaration and plat (available from the Register of Deeds Office) can be helpful since they contain a floor plan of the building and show all of the common elements; however, a physical inspection will still be necessary to collect additional data on items such as the quality of construction and condition of the individual units.

Some of the essential factors to be considered in the valuation of condominiums include:

- 1. <u>Location</u>: The assessor must consider not only the location of the condominium project, but also the location of each individual unit within the project. Just as certain areas in a municipality are more desirable than others, certain locations in a building may be more desirable than others. For example a corner unit may sell for more because it has a view and natural ventilation on two sides, or a unit on the fifth floor may be worth more than a unit on the second floor due to the added view. Analysis of the market should indicate whether certain locations within the building are more desirable than others.
- 2. <u>Design and Size</u>: Consideration must be given to the layout and size of the units. Is there adequate insulation from noise from other units? Is the design such that any sun decks or patios can offer privacy? Does the layout of the rooms make best use of the view? How many bedrooms and baths are there per unit? Is there adequate storage space? These are all factors that must be evaluated.
- 3. <u>Density</u>: It is important to have enough surrounding land to allow each unit access to light, air and a view. While condominiums make maximum use of land area, the desirability of a condominium is enhanced by "green" or open areas.
- 4. Physical Condition and Maintenance/Service Fees: When purchasing a condominium, buyers consider not only the condition of the individual unit, but also the condition and appearance of the common areas such as hallways, lobbies, exterior walls and clubhouses. The maintenance and repair of common areas and facilities are carried out as provided in the by-laws of the condominium, with unit owners jointly responsible for maintenance costs. Funds for the common expenses are obtained by "assessments" against the unit owners. These are generally paid in the form of a monthly service fee. It is important to know the amount of the monthly fee and what services are included in it and the basis for making future increases in the fee. If the service fee is excessive, it can reduce the value of the units.
- 5. <u>Association</u>: Another factor to be considered in the valuation of condominiums is the owners' association. The owners' association is comprised of all unit owners and is responsible for establishing rules and policies for the operation of the condominium. The strength of the association, the rules and policies adopted and how strictly they are enforced can affect the value of the units.
- 6. <u>Amenities</u>: Condominiums may offer amenities that the typical purchaser could not otherwise afford. These often include a view of a lake or river, a swimming pool, tennis courts, a golf course, bike paths, playgrounds, a clubhouse, etc. Since condominiums generally do not have yards that are large enough to be used for recreational activities, these types of facilities are a consideration of purchasers.
- 7. <u>Parking</u>: The assessor must be aware of the availability of parking facilities. Parking can range from private garages for each unit to an open parking lot. The amount of parking available and the location of that parking are both important. It is desirable to have adequate parking near each unit, yet relatively out of sight.

It is necessary to have all of this information to make comparisons between individual units and between condominium projects.

## **Sales Comparison Approach**

Of the three approaches to value, the sales comparison approach is the most reliable for the valuation of condominium units. When using this approach, it is desirable for the sales to be from the same building as the subject. This minimizes the number of adjustments required since the subject would have the same declaration, monthly service fee, parking, recreational facilities, and neighborhood as the sales. It is also desirable to use sales that have the same floor plan as the subject. By doing this, the only adjustments required are for the time of the sale, condition, and possibly the location within the building. If there are no sales with the same floor plan, the assessor should use sales with similar floor plans and make additional adjustments for differences in the number of rooms, size, etc. When there are no sales in the same building as the subject property, sales from comparable condominium projects should be used. When using such sales, the assessor must be aware of not only physical differences, but also differences in the condominium declaration, management, and maintenance fees that could have an effect on market value. The assessor should set up a market grid, as shown in following example, to compare the subject with the sales.

The assessor wishes to determine the value of the following condominium: a three-bedroom unit with one and one-half baths, indoor parking for two cars, a fireplace, and a balcony. The condominium is 5 years old.

**Sale No. 1** is a four-bedroom unit with two and one-half baths, indoor parking for two cars, a balcony, but no fireplace. The condominium is 6 years old. This condominium sold for \$187,500 2 years ago.

**Sale No. 2** is a three-bedroom unit with one bath, indoor parking for one car, a fireplace, and a patio. The condominium is 4 years old. This condominium sold for \$185,000 one year ago.

**Sale No. 3** is a four-bedroom unit with one and one-half baths, indoor parking for two cars, a fireplace, but no balcony. The condominium is 5 years old. This property sold for \$193,000 within the last month.

The assessor must also be aware of what is included in the sales price. If items such as appliances, draperies, and other household furnishings that are exempt are included in the sale, the assessor must deduct them from the sales price to arrive at the market value of the real property.

The assessor has analyzed the condominium market to obtain the following information: An extra bedroom is worth \$4,000, a full bath is worth \$3000, a half bath is \$2000, parking for two cars is worth \$2000 more than one car parking, a fireplace is worth \$4000, a balcony or patio is worth \$3000, and the assessor estimates that sales prices have increased 2 percent over each of the last two years. The location and recreational facilities of all condominium developments are equal. From this information, the assessor can generate a grid (figure 8-25).

The assessor could make the following analysis. All three sales are reasonably comparable to the subject. The adjusted sales prices of the three sales fall within a narrow range. Sale No. 3, since it is the most recent sale and has the lowest total adjustment, it could be judged the best comparable, making the estimated market value of the subject \$192,000.

Sale	Subject	No. 1	No. 2	No. 3
Sale Price		187,500	185,000	193,000
Date of Sale		2 Years +7500	1 Year +3700	Current
Fireplace	Yes	No +4000	Yes 	Yes 
Balcony/Patio	Yes	Yes 	Yes 	No +3000
Parking	Double 	Double 	Single +2000	Double 
Bath	1-1/2	2-1/2 -3000	1+2000	1-1/2
Bedroom	3	4-4000	3	4-4000
Total Adjustment		+4500	+7700	-1000
Indicated Market Value Subject		\$192,000	\$192,700	\$192,000
	Figu	ıre 8-25		

NOTE: The above values and unit prices are for illustration purposes only and are not meant to be standards or averages.

## **Cost Approach**

The cost approach for valuing condominiums presents several problems for the assessor that does not occur when valuing other types of property. One, the assessor must allocate the cost of common elements such as roofs, hallways, stairs, swimming pools, tennis courts, and land among the individual units. Two, the cost of the physical items tend to be lower than the value of the condominium units due to the additional costs to the developer for attorney fees, surveys, and administrative costs associated with establishing the individual ownership of the condominium units.

The assessor should calculate the replacement cost new of the physical items including the buildings, tennis courts, swimming pools, clubhouses, and yard and outside improvements. Next the assessor should calculate and deduct the appropriate depreciation from these physical items. The depreciation may vary depending on the age, condition, and type of improvements. For example, if the buildings were built over a long period of time, the depreciation may be different for each building. Also, some items such as tennis courts will have a faster depreciation than the buildings. Next, the assessor should determine an appropriate amount for attorney fees, surveys, and other administrative expenses necessary to create individual ownership. Then the assessor can allocate these costs to the individual condominium unit.

Assume that there is a condominium complex with five buildings, two swimming pools, five tennis courts, a clubhouse, and various landscaping and yard improvements. Each of the buildings contains 4-one bedroom units of 850 square feet and 6-two bedroom units of 950 square feet. The estimated replacement cost new for all buildings is \$2,500,000. The estimated replacement cost new of the recreational and other improvements is \$600,000. The assessor has estimated that the buildings have depreciated 10 percent and that the other improvements have depreciated 15 percent. This yields a cost less depreciation of \$2,250,000 for the buildings and \$510,000 for the other improvements. The assessor has estimated the land value to be \$200,000. The assessor, after discussion with the developer, has estimated that attorney fees and other costs of establishing separate ownership is \$300,000.

The assessor should first allocate the physical costs of the land and building to the individual units. If all of the buildings were built at the same time, the assessor can allocate the costs of all of the buildings at one time. However, if the buildings were built over a longer period of time or if there are substantial differences between buildings, the assessor should allocate the costs separately for each building. The costs should be allocated on a square foot basis.

In the example, all of the buildings were built at the same time. Thus, the assessor can allocate the costs of the entire complex at one time. The square footage for the complex can be calculated as follows:

The cost of the land and buildings per square foot is:  $$2,450,000 \div 45,500$  square feet = \$53.85. The cost of the land and buildings for the various units is:

```
One bedroom unit-850 square ft x $53.85 = $45,773 Two bedroom unit-950 square ft x $53.85 = $51,158
```

The cost of the recreational facilities and the cost of establishing separate ownership should be divided equally between the 50 units, as set forth in the condominium declaration and any addendums thereafter. For example, if each unit has an equal allocation under the condominium agreement, each unit has an equal opportunity to use the recreation facilities and the cost of establishing separate ownership is the same for each unit. Therefore, the cost for these items is:

Recreational Elements	\$510,000
Establishing Separate Ownership	300,000
	\$810,000

 $\$810,000 \div 50 \text{ units} = \$16,200 \text{ per unit.}$ 

The indicated values via the cost approach for the different units is:

### One Bedroom Condominium



#### Two Bedroom Condominium

```
Land and Building Cost
Common Elements and
Separate Ownership

$51,158

$16,200
$67,358 say $67,400
```

This method can be used for all condominium developments. The assessor will have to make more calculations if there is a wider variety in types and quality of the condominiums. For example, if a condominium development occurs over a period of ten years, the assessor would have to calculate each building separately because of the difference in age and possibly quality.

The cost approach has one additional limitation in valuing condominiums. Some condominiums may have a higher value due to other than physical factors. For example, a condominium development built on a lake will have some units facing the lake. These units will usually sell for more than the other units. However, it is virtually impossible to determine the difference through the cost approach. The difference can usually be determined through an analysis of sales.

### **Income Approach**

The capitalization of rental income is generally not applicable to the valuation of condominiums since individual units are not bought and sold on the basis of their ability to produce income. Condominium units are usually rented when the owner either is trying to sell the unit or has temporarily moved to another location. In either case, the owner's motive is to have some money coming in to help pay the mortgage, taxes, utilities, etc. rather than to have the unit vacant with the owner having to pay these expenses.

The assessor may be able to use Gross Rent Multipliers (G.R.M.'s) to measure the relationship between the rent paid on condominiums and their selling price. A Gross Rent Multiplier is the sales price divided by either the monthly or annual gross rent. For example, the assessor has analyzed several condominium sales and has discovered the following G.R.M.'s:

SALES PRICE	GROSS MONTHI	GROSS MONTHLY RENT		
98,000	525	187		
110,000	600	183		
85,000	450	189		
90,000	475	189		
103,000	550	187		

The assessor would then feel justified in applying a G.R.M. of between 183-189 to the gross monthly rent of the subject condominium to obtain an estimate of the unit's market value. The use of Gross Rent Multipliers is limited to those condominiums that are rented. In addition, there must be an adequate number of comparable condominiums that have been rented and sold for the assessor to develop a reliable Gross Rent Multiplier estimate.

While the income approach generally will not be used to appraise an individual unit in a condominium project, it can be used to determine the value of an unsold condominium project (or an unsold portion of a condominium project) held by a developer. The developer of a condominium project is in the business of disposing of condominium units at a profit with income realized over the selling period. The value of a condominium project, when purchased, as a whole is not equal to the total value of each unit when sold individually over a period of time. Present worth is always less than the sum of anticipated future income. Future income must be discounted to the present to reflect time preference, loss of liquidity, uncertainty, and risk.

The amount that an investor will pay for a project is dependent upon the estimated income from the project, the selling period, holding costs and the amount of profit desired. To determine the value of unsold units held by a developer, an estimate must be made of the projection period and the income to be realized through the sale of the units. The income is then reduced by holding costs such as interest on loans, real estate taxes, sales and marketing expenses and monthly common area fees on the unsold units. The net income is then discounted over the holding period by the "present worth of one" factors at a rate appropriate for investments of this type as found in the marketplace.

The steps involved in using this approach are as follows:

- 1. Estimate the time period over which the units will be sold.
- 2. Estimate the number of units to be sold over each interval of the projection period (i.e. monthly, quarterly, semi-annually, or annually).
- 3. Estimate the income to be realized over the same period.
- 4. Estimate holding costs for each interval.
- 5. Deduct holding costs from sales income to derive net income.
- 6. Determine the appropriate discount rate. (The methods for determining the discount rate are discussed in Chapter 9).
- 7. Use the "Present Worth of One" tables for the discount rate selected and find the appropriate factors

for each interval of the projection period.

- 8. Apply the discount factors to the determined net income to arrive at a present worth estimate.
- 9. Total the present worth estimates for each interval of the projection period to arrive at the total present worth of the project.

## **Condominium Case Study**

Figure 8-19 illustrates how the income approach can be applied. For purposes of this example, income and expenses were estimated on a quarterly basis.

**NOTE**: All of the assumptions made here are for example purposes and do not necessarily represent the current market in the assessor's neighborhood. It will be necessary for the assessor to collect all of this data before using this approach.

- 1. 100 units condominium project.
- 2. 24 month projection period with sellout estimated as follows:

3 mo.	6	9	12	<u>15</u>	<u>18</u>	21	<u>24</u>
20	20	15	15	10	10	5	5
units							

- 3. Units are being sold at \$90,000 per unit.
- 4. The developer has obtained a mortgage for 75% of the gross sell out value of the project (total mortgage of \$6,750,000 or \$67,000 per unit) at a rate of 12% with individual release payments made at 105% of the loan amount per unit (\$70,875). To determine the amount of the mortgage to be repaid at the end of each quarter, multiply the number of units sold that quarter by the amount of the release payment per unit. For example, to find the amount of the mortgage to be repaid at the end of the first quarter the calculation is as follows: 20 units x \$70,875 = \$1,417,500. (In practice, the actual mortgage terms of the developer should be used.)
- 5. Sales and marketing expenses are 6% of gross sales.
- 6. There is a quarterly effective tax rate of .625% of the market value of the individual units or \$562.50 quarterly tax per unit. The developer, however, will not actually be paying this amount in taxes since the total assessment on the units held by the developer will be discounted over the projection period. To determine the amount of taxes to be paid by the developer on unsold units, multiply the quarterly effective tax rate by the quarterly discount factor.

That figure is then multiplied by the market value of all unsold units. For example, the taxes for the first quarter would be computed as follows: Effective tax rate x discount rate x market value of unsold units =  $.00625 \times .9615 \times \$7,200,000 = \$43,267$ .

- 7. Monthly service fees are \$50 per unit per month. The developer is responsible for the service fees on any unsold units.
- 8. The discount rate for investments of this type has been determined to be 16%.

In the example, the present worth estimate of \$6,649,600 represents the total market value of the unsold units to the developer at the beginning of the projection term. In reviewing the sample problem, it is evident that fluctuations in selling prices of the units, holding costs, or the holding period will affect the final value estimate; therefore, a regular review of market conditions will be necessary. If any of these factors change, it must be reflected in the income forecast and the present worth estimate must be recalculated for each year's assessment. In cases where apartments are being converted to a condominium and some of the units are being rented until they are sold, the rental income should be included in the income category, and operating expenses associated with the rentals included as a holding cost until the time of their projected sale.

# **Figure 8-19**

	3 months	6 months	9 months	12 months	15 months	18 months	21 months	24 months	TOTAL
Units to be sold each quarter	20	20	15	15	10	10	5	5	100
Unsold Units	80	60	45	30	20	10	5	0	
Income from Sales									
(@ \$90,000 per unit)	\$1,800,000	\$1,800,000	\$1,350,000	\$1,350,000	\$900,000	\$900,000	\$450,000	\$450,000	\$9,000,000
Holding Costs Sales and Marketing Expense									
(6% of gross sales) Real Estate Taxes on	108,000	108,000	81,000	81,000	54,000	54,000	27,000	27,000	540,000
Unsold Units	43,267	31,205	22,503	14,425	9,246	4,445	2,137		127,228
Interest on Mortgage Balance (.03 quarterly) 12% Monthly Service Fees on Unsold	202,500	159,975	117,450	85,556	53,663	32,636	11,610	979	664,369
Units (\$50/unit/month)	12,000	9,000	6,750	4,500	3,000	1,500	750		37,500
Net Income Discount Factor (Present	\$1,434,233	\$1,491,820	\$1,122,297	\$1,164,519	\$780,091	\$807,419	\$408,503	\$422,021	\$7,630,903
Worth of 1 at 16% quarterly)	x .9615	x .9246	x .8890	x .8548	<u>x .8219</u>	x .7903	<u>x .7599</u>	x .7307	
Current Market Value of All Unsold Units to Developer	1,379,015	+ 1,379,337	+ 997,722	+ 995,431	+ 641,157	+ 638,103	+ 310,421	+ 308,371	= 6,649,557 say \$6,649,600
Mortgage Balance	\$6,750,000	\$5,332,500	\$3,915,000	\$2,851,875	\$1,788,750	\$1,087,875	\$387,000	\$32,625	
Release Payments	1,417,500	<u>1,417,500</u>	1,063,125	1,063,125	700,875	700,875	354,375	<u>32,625</u>	
Outstanding Balance	\$5,332,500	\$3,915,000	\$2,851,875	\$1,788,750	\$1,087,875	\$387,000	\$32,625		

#### **Land Valuation**

Once the market value of a unit is known, it is necessary to allocate that amount between land and improvements. The land assessment should include an amount for each unit's percentage interest in the land and also any plus or minus adjustments for the location of the unit. For example, a unit with a view of a lake would probably sell for more than a unit in the same building without a view of the lake. This amount could be reflected in either the land assessment or the improvement assessment.

To arrive at a land assessment, it will be necessary to determine the percentage interest in the land held by each unit. There are basically three different methods used to prorate the percentage ownership of common areas among the various condominium units. Ownership may be prorated, based upon the value of each unit in relation to the total value of all the units, on the ratio of the area of each unit to the total area of all units, or it may be prorated equally among all units. To find the percentage interest allocated to each unit, refer to the condominium declaration recorded in the Register of Deeds Office.

The next step is to analyze sales of vacant land. Where a sale of the subject is not available, the next best evidence of value would be the sales of other land purchased for multi-unit dwellings, such as other condominium projects or apartment buildings. Because condominiums make maximum use of land area, the value of the land in relation to the total cost of the building is much lower than that of a single family dwelling. The ratio of land to building value for a condominium may only be around 1:10 compared to a ratio of 1:4 or 1:5 for single family dwellings.

Once the total land value has been estimated, that amount is prorated among the various units in the condominium, based upon each unit's location within the building and its ownership interest in the land. For example, assume that the total land value is \$1,000,000 and that the interest in the common elements is as follows:

		Interest in Common Elements		Number of Units		
3-bedroom units	1.1%	X	20	=	22%	
2-bedroom units	1.0%	X	60	=	60%	
1-bedroom units	.9%	X	20	=	18%	
					<u> </u>	100%

Further assume that 35 units (10 of the 3-bedroom units, 20 of the 2-bedroom units and 5 of the 1-bedroom units) have a view of the lake. The market has shown that units with a view of the lake are selling for \$1,000 more than units without a view.

To determine the amount of land value attributable to each unit, proceed as follows:

1. Determine the amount of the total land value that must be allocated among the 35 units for their view of the lake.

$$35 \times \$1,000 = \$35,000$$

2. Deduct that amount from the total land value.

```
$1,000,000 - $35,000 = $965,000
```

The remaining amount is the land value to be allocated among all of the units based upon their percentage interest in the common elements.

3. Multiply the remaining land value by each unit's percentage interest in the common elements.

```
3-bedroom = 1.1% x $965,000 = $10,615
2-bedroom = 1.0% x $965,000 = $ 9,650
1-bedroom = .9% x $965,000 = $ 8,685
```

These amounts represent the land value for individual units without a view of the lake.

4. Add \$1,000 to the above estimates to arrive at a land value for each of the units with a view of the lake.

```
3-bedroom = $10,615 + $1,000 = $11,615
2-bedroom = $ 9,650 + $1,000 = $10,650
1-bedroom = $ 8,685 + $1,000 = $ 9,685
```

These results can easily be checked to verify that they add up to the total land value of \$1,000,000.

3-bedroom units with a view	10  units x  \$11,615 =	\$116,150
2-bedroom units with a view	20  units x  \$10,650 =	\$213,000
1-bedroom units with a view	5  units x  \$ 9,685 =	\$ 48,425
3-bedroom units without a view	10  units x  \$10,615 =	\$106,150
2-bedroom units without a view	40  units x  \$ 9,650 =	\$386,000
1-bedroom units without a view	15 units $x \$ 8,685 =$	\$130,275
Total Land Value	=	\$1,000,000

After determining the amount of the total land value to be allocated to each unit, that amount is deducted from the value of each unit as estimated through the market approach. The remaining value is the amount of the improvement assessment.

#### **TIMESHARES**

Timesharing is an extension of the condominium concept. While a building may be divided into individual condominium units, each condominium unit may be further divided into timeshare units (weeks). The purchaser of a timeshare in a resort condominium buys the right to use a unit for a specified time period each year. Generally, units are available for occupancy 50 weeks out of the year, with two weeks set aside for extensive cleaning, repairs, and remodeling as necessary. Prices for a timeshare unit vary according to the season and the quality and size of the unit. For example, a unit at a timeshare resort in the high tourist season of July and August will sell for more than a week during the low tourist season such as April. The price will also vary depending on the amenities included with the timeshare development. A week at a resort that includes use of a golf course, tennis courts, swimming pool, lake access, clubhouse, restaurant, etc. will sell for more than a week at a resort which only has two or three of these features. Beyond the initial purchase price, the only extra costs involved are for property taxes (if the timeshares are purchased on a fee basis) and for annual maintenance fees which cover the expenses for such items as utilities, insurance, cleaning, and onsite management.

# **Ownership Interests**

Ownership of a timeshare may be on a fee simple basis or on a right to use basis.

<u>Fee simple ownership</u> gives the purchaser a fractional interest in the real estate. That interest can be sold, exchanged, or rented, and since the duration is perpetual, it can also be passed on to the purchaser's heirs. When purchased on a fee simple basis, the various owners are responsible for the operation of the property that is handled by the timeshare owners' association. Section 70.095, Stats., makes the owners' association responsible for allocating real property taxes among its members. The assessor need make only one entry in the assessment roll for each building unit within the condominium. That entry shall include the cumulative real property value of all timeshare weeks for each building unit. The condominium association may be considered the agent of the individual timeshare owners and may file one objection and make one appearance before the Board of Review concerning all objections relating to a particular real property improvement and the land associated with it. An individual timeshare owner may file an objection before the Board of Review concerning the assessment of the building unit in which he or she owns a week.

Right To Use Ownership. When purchased on a right to use, or non-fee basis, the timeshare includes only the right to use the property for a specific week for a specified time period that generally ranges from 15 to 50 years. At the end of the time period, this right reverts back to the owner of the development. No ownership interest is included with purchase on a right to use basis. If the developer retains title to the property, as the owner, the developer will be responsible for the taxes for the entire development. If the development is on one parcel, only one entry for the entire development need be made in the assessment roll. If the development is on two or more parcels, the assessor may make two or more entries in the assessment roll with each entry including the building and land values for each parcel.

#### **Valuation**

The valuation of timeshare property presents a unique valuation problem for the assessor. Section 70.03, Stats., in defining real property states "... except that for the purpose of time-sharing property as defined in s. 707.02(32), Stats. real property does not include recurrent exclusive use and occupancy on a periodic basis or other rights, including, but not limited to, membership rights, vacation services, and club memberships". In effect, what this says is that those attributes that differentiate a timeshare condominium from other condominiums should be disregarded in valuing the timeshare property. The value of a timeshare unit and a very comparable condominium should be the same. Thus, the assessor should value the timeshare property in the same manner as other condominiums.

Timeshare units are sold with all furnishings and accessories such as appliances, furniture, bedding, towels, kitchen utensils, and dishes. The assessor should analyze these items to determine whether they are real property under the law of fixtures or personal property. Items that are determined to be fixtures, such as carpeting or built-in appliances, should be assessed with the real property. When the items are personal property and the timeshare units are sold on the right to use basis, because the developer retains title, the personal property should be assessed to the developer. When the timeshare units are purchased on a fee basis, the personal property is exempt under Section 70.111(1), Stats. In any case, the value of the personal property should not be included in the real property value of the timeshare unit.

# **Sales Comparison Approach**

The courts have stated that the sales comparison approach is the best method of determining market value. The arm's-length sale of the subject property is the preferred indicator of market value, provided it is in line with sales of reasonably comparable property. The simplest way to value a timeshare unit would be to total the sales prices of the individual weeks. However, it is not that simple. As previously mentioned, the assessor must not include "recurrent exclusive use and occupancy" items such as club membership and exchange privileges, and personal property in the valuation of the timeshare unit. All of these items are included in the sales price of the unit and their value must be deducted to arrive at the residual value of the real property interest as defined in Section 70.03, Stats.

The assessor can use sales of comparable condominium units to indicate the value of the timeshare real property interest per unit. The condominium units are very similar in concept to the timeshare units and because they do not include the non-assessable rights and privileges the assessor need make no adjustments for them. The assessor will still have to make any adjustments for differences between the condominium and the timeshare unit such as number of bedrooms and bathrooms, size, age, and date of sale. The fewer the number and size of adjustments the more reliable the comparable. The assessor should refer to the condominium section of this chapter for an example of the adjustment process. The assessor must also make sure that the condominium and timeshare developments are comparable. Both developments should have the same amenities such as swimming pools, tennis courts, and location. The assessor may be able to make adjustments for minor differences, but may not be able to make adjustments for major differences. For example, if the timeshare development is two stories and the condominium development is six stories, the assessor may not be able to determine an adjustment for this difference.

The assessor can also use the sale of comparable condominiums to develop a total value for the non-assessable assets. The assessor can deduct the value of the adjusted comparable sale from the total sales prices of the timeshare weeks to estimate the value of the non-assessable assets. The assessor can then divide this figure by the total sales price of the timeshare weeks. If the assessor discovers that the results of these calculations yield a fairly consistent result, then the assessor can apply this percentage to the total sales price of a timeshare unit for which there are no comparable sales to obtain an indication of the value of that unit.

# **Case Study**

An assessor has analyzed the sale of twelve timeshare units and comparable condominiums and obtained the following results:

Adjusted Sales	Value of Non-	% of Total
Price Of	Assessable	Sales Price of
Comparable Condo	Assets	Timeshare
- 97,500	= 27,500	22%
- 85,100	= 29,900	26%
- 90,000	= 30,000	25%
- 103,600	= 36,400	26%
- 101,300	= 33,700	25%
- 109,500	= 40,500	27%
- 106,300	= 31,700	23%
- 91,000	= 32,000	26%
- 96,500	= 30,500	24%
- 110,200	= 34,800	24%
- 104,000	= 31,000	23%
- 110,800	= 31,200	22%
	Price Of Comparable Condo - 97,500 - 85,100 - 90,000 - 103,600 - 101,300 - 109,500 - 106,300 - 91,000 - 96,500 - 110,200 - 104,000	Price Of Assessable Comparable Condo - 97,500 = 27,500 - 85,100 = 29,900 - 90,000 = 30,000 - 103,600 = 36,400 - 101,300 = 33,700 - 109,500 = 40,500 - 106,300 = 31,700 - 91,000 = 32,000 - 96,500 = 30,500 - 110,200 = 34,800 - 104,000 = 31,000

The assessor would be justified in applying a percentage in the range of 22% to 27% to sales of timeshare units for which there are no comparable condominium sales.

# **Cost Approach**

The cost approach to valuing timeshare units presents the same problems as it does for condominiums. One, the assessor has to allocate the cost for common elements such as roofs, walls, hallways, swimming pools, and tennis courts between the various timeshare units. Two, the cost of the physical items tend to come up lower than the value of the timeshare units because there is additional cost to the developer for attorney fees, surveys, and preparing the legal documents needed for individual ownership of the units.

The assessor should calculate the cost of the physical items which includes the buildings, tennis courts, swimming pool, clubhouse, and other physical features, and deduct any applicable depreciation. The assessor should then estimate the attorney fees, surveys, and other administrative expenses necessary to create the individual ownership. The developer is the best source for the cost of these services. The assessor then allocates these costs to the individual units. An example of this procedure is included in the Condominium Valuation section of this chapter.

# Income Approach

The income approach to valuing timeshare property has only limited applicability. The few timeshare units that are rented are usually rented for only several weeks. The motivation in renting the timeshare weeks is rarely to generate investment income. Most often, it is someone who has purchased a week but cannot use that week and would rather rent it to someone than have the unit vacant.

The assessor could use the income approach as applied to condominiums to obtain an indication of value. The advantage of using condominiums is that they do not include the non-assessable assets previously mentioned. The disadvantage is that condominiums are rarely purchased and rented as investments. Condominiums like timeshare units are usually rented to obtain some income rather than having the units stand empty.

The assessor could also use the cost of development method as demonstrated under the income approach in the condominium section of this chapter. This approach is based on the income that the developer will receive over a period of time from the sales of the individual weeks of timeshare units. This method presents several problems. The assessor has to allocate the present worth of the project to each of the units and the assessor then has to subtract the value of the non-assessable assets from the sales prices of the individual units. The difficulty in making these two estimates makes this method questionable at best.

## Summary

Timeshare property is an extension of the condominium concept. While a building may be divided into separate condominium units, each condominium unit can be divided into individual weeks or timeshares. There are two types of timeshare property. One is fee simple ownership of an individual week or weeks. The other is ownership of the right to use a specific unit for a specific week for a period of years with the developer retaining title to the property.

Timeshare property presents a unique valuation problem because Section 70.03, Stats., excludes "recurrent exclusive use and occupancy on a periodic basis or other rights, including, but not limited to, membership rights, vacation services, and club membership." These non-assessable assets are included in the sales price of the timeshare. Thus, the assessor cannot simply add up the sales prices of the individual weeks to arrive at the value of the timeshare unit. The assessor can use sales of comparable condominium units to provide an indication of value. The assessor can use the cost approach when there are no comparable sales, however, the assessor may encounter problems in allocating costs for common areas such as roofs, hallways, and amenities between the various units. The assessor would also have to add the costs of attorney fees, surveys, and the preparation of legal documents to the base cost of the buildings. As timeshare properties start to age, proper calculation and allocation of depreciation will present additional problems. The income approach is probably the least reliable of the three approaches since timeshare property is not purchased for investment purposes.

## **Sources**

American Institute of Real Estate Appraisers. Single Family Residential Appraisal Manual. Chicago, Illinois, 1967.

American Institute of Real Estate Appraisers. Residential Condominiums: A Guide to Analysis and Appraisal. Chicago, Illinois, 1976.

Freidman, Edith J. *Encyclopedia of Real Estate Appraising*, Third Edition. Englewood Cliffs, New Jersey: Prentice-Hall, Inc., 1978.

International Association of Assessing Officers. *Improving Real Property Assessment, A Reference Manual*. Chicago, Illinois, 1978.

International Association of Assessing Officers. Property Assessment Valuation. Chicago, Illinois, 1977.

Interval International, *The Time Sharing Encyclopedia*. South Miami, Florida, 1979.

Ring, Alfred A. *The Valuation of Real Estate*, Second Edition. Englewood Cliffs, New Jersey: Prentice-Hall, Inc., 1970.

Stebbins, Grady H. A Guide to Appraising Residences. Chicago, Illinois: Society of Real Estate Appraisers. March, 1976.

United States Savings and Loan League. Appraising Condominiums, Vol. 4b, Chicago, Illinois, 1969.

University of Minnesota Underground Space Center *Earth Sheltered Housing Design*. New York, New York: Van Nostrand Reinhold Company, 1979.

# CHAPTER 9 COMMERCIAL VALUATION

## **CLASSIFICATION**

For assessment purposes commercial property consists of properties for which the predominant use is the selling of merchandise or a service. Apartment houses of four or more units and office buildings are also included in this category. Apartment houses of less than four units are classified as residential since they are not normally purchased as an investment. This classification will also include vacant land, and parcels with vacant improvements, for which the most likely use is commercial.

The assessor may discover buildings which can house either commercial or manufacturing enterprises. Because the real estate market is one of constant change, these structures may switch from one classification to another. It is, therefore, important that the assessor work with the Department of Revenue manufacturing staff to be sure that the property is classified correctly. Specifics on classifying property can be found in Chapter 5.

#### TRENDS AND FACTORS

The assessment of commercial property can range from a small retail store to a large office complex, an apartment building or a regional shopping center. Each type of property presents unique valuation problems. This requires the assessor to possess a great deal of knowledge about the current economic conditions of the area and any trends and factors that may influence the value of commercial property. These trends and factors may not be applicable in all cases but the assessor should be aware of their potential affect on value. Sources for this information include banks, savings and loan associations, real estate brokers and appraisers, U.S. Census, utility companies, colleges and universities, and other assessors.

**Economic Climate.** The assessor should be aware that changes at any level of the economy can have an effect on value. These changes can occur at the international, national, state, and regional levels. It is not enough for assessors to be only aware of trends in their individual municipalities. For example, the construction of a large regional shopping complex will have an influence on the market value of retail stores in neighboring municipalities. It is the assessor's duty to be aware of these changes and how they will be reflected in the market value estimate.

**Cost and Availability of Funds.** The demand for commercial property is strongly influenced by the cost and availability of financing. Cost and availability typically have an inverse relationship - high interest rates usually cause a decrease in demand for commercial property.

**Population/Demographics.** This involves knowledge of any changes in size, location, movement, composition, or density of the population. Any changes in population can have an influence on the demand for commercial products or services. For example, an increase in the population will result in an increased demand for products and services which will increase the value of commercial property. Changes in population will also affect the demand for apartment buildings.

Available Commercial Space. After studying the trends in size and location of population and the existing amount of space devoted to various commercial enterprises, the assessor should be able to develop an estimate of the space needed and the present amount of space available for commercial usage. This analysis of supply and demand can be used to estimate future needs for commercial space in the municipality. Among those areas that should be studied is whether new construction is competitive or complementary. A competitive use is a similar enterprise either in the immediate area or in a nearby shopping center. When new construction in the same area of the subject is of complementary use or uses,

Wisconsin Property Assessment Manual Chapter 9 Commercial Valuation this can cause the buildup of a commercial area that attracts an additional number of customers for all these stores.

**Trends Of Industry.** An increase or decrease in the level of employment in the industries in a municipality will have an effect on commercial supply and demand. New industrial development will need new services for itself and the additional employment will create increased demand for commercial services and products.

**Utilities.** The quality and availability of utilities will influence value. If some utilities are unavailable or would be extremely costly to install, the value of the property will be affected.

**Purchasing Power.** The purchasing power of an area will determine what type of commercial enterprises it can support. An area in which income is either low or fixed (i.e. social security) will support different commercial enterprises than an affluent professional neighborhood.

Governmental Policies and Regulations. It is important to have a knowledge of government regulations and policies, including the planning and zoning laws of the community. Planning and zoning laws can limit the types of commercial structures that may be built and the uses that can be made of present property. Just as important as the laws, is how they are enforced. If a property owner can easily obtain a variance from the zoning laws, their impact is limited.

Other types of government regulations and polices that may have an impact on commercial property include local annexation policies, environmental regulations, and level of taxes. Lower taxes decrease the operating expenses of a commercial property, therefore increasing its net operating income and its value. Even such things as the enrollment policies of a local college or university can affect the demand for student housing.

**Transportation.** The types of transportation available and the traffic flow are vital to the success of commercial enterprises. A business may lose customers because access is poor, roads are in bad shape, or there is inadequate parking space available.

#### **ANALYSIS OF COMMERCIAL DISTRICT**

There are basically eight different kinds of commercial districts, based on location in the community.

1. **Central Business District (CBD)** - The downtown area is usually the center of commercial activity, providing a full range of retail stores, office buildings, financial facilities, governmental centers, entertainment and cultural centers, and other facilities primarily oriented to pedestrian traffic. Types of stores found in a downtown area differ from those found in outlying areas. In the recent past, CBDs have not experienced the same growth and development pattern as other commercial districts. The development of suburban shopping malls and the migration of department stores and other business to outlying areas have undercut the former dominance of the CBD. The functions of some CBDs have changed from a retail center to a government or entertainment center. Growth in the central business district can be obstructed by set street patterns and surrounding industrial and residential developments.

The shifting functions of the CBD can lead to changes in land use and potential increases (or decreases) in real estate values. Values of centrally located land can be inflated due to scarcity of vacant sites.

9-2 Revised 12/08

- 2. **Redevelopment areas -** Many cities are redeveloping centrally located deteriorating areas with new commercial, residential, and industrial uses. Frequently the only way these areas are redeveloped is through government programs.
- 3. **Strip Developments** This type of commercial property is found along major arterials in most cities, affording businesses maximum exposure. Such businesses often rely on a high volume of vehicle traffic.
- 4. **Neighborhood Shopping Areas -** As residential sections mature, neighborhood shopping areas develop as a convenient market for daily needs of nearby residents. Such areas do not aim to provide all types of products and services.
- 5. **Outlying Commercial Areas** Developments in outlying areas are usually at or near major intersections, convenient to a high volume of highway traffic. However, in some outlying areas, commercial properties may be clustered around recreational attractions such as a lake, park, resort or casino.
- 6. **Multi-family Residential Areas** Apartment buildings and complexes can be interspersed in other commercial areas or in single family residential areas. They can also be located in primarily multi-family residential areas.
- 7. **Office/Commercial/Industrial Parks** A controlled park-like development designed to accommodate specific office, commercial and light industrial properties and containing the required utilities, streets and other appurtenances.
- 8. **Retail Districts** An outgrowth of the neighborhood shopping area, shopping centers are of eight main types, varying in size, variety of products and services, and importance of major tenants. The eight main types of shopping centers are strip, neighborhood, community, discount, outlet, power, regional and super regional.
- 9. **Strip Shopping Centers** Strip shopping centers are usually found along major arterials or in proximity to other larger shopping center usages or commercial developments. They are usually less than 40,000 square feet in improvement size and provide for the personal services and day to day living needs of the immediate neighborhood. They do not have a "major" draw tenants.
- 10. **Neighborhood Shopping Center** The neighborhood shopping center is much like the neighborhood shopping area with its convenience outlets, but with more parking space. This type of center has stores such as a supermarket, drug store, hair salon, barber shop, cleaners, and other local convenience stores. Neighborhood shopping centers have a typical improvement size of 60,000 square feet but in practice can range in size from 30,000 to 100,000 square feet.
- 11. **Community Shopping Center** The community shopping center generally has a department store as the main tenant, a few apparel stores, shoe store, and other convenience stores such as a supermarket, drug store, hair salon, and restaurant, offering a wide range of products and services. This type of shopping center improvement is typically 150,000 square feet but in practice can range in size from 100,000 to 300,000 square feet. The development of discount centers has drawn customers away from the community centers.

- 12. **Discount Shopping Center -** The discount shopping center can be operated with a large chain such as K-Mart, Target, Shopko or Wal-Mart. It can also have a large discount store as the anchor tenant (Steinmart, TJ Maxx, Marshalls, Ross) along with several other smaller retail tenants. Discount centers offer a wide range of medium-priced goods and appeal to value oriented customers. Their improvement size is similar to community centers from 100,000 to 300,000 square feet.
- 13. **Outlet Malls** Outlet malls are alternatives to regional malls. They are destinations for local shoppers as well as tourists. They offer a wide range of stores selling apparel, furniture, home furnishings and sporting goods. Each store is characterized by specific brand identities. Goods are generally offered at prices discounted from normal department store prices. These malls are usually located on heavily traveled interstate highways and improvements can range in size from 250,000 to 1,000,000 square feet.
- 14. **Power Centers** Power centers are generally comprised of several large "big box" retailers ranging in size from 25,000 to 100,000 square feet each (e.g. Home Depot, Best Buy, Circuit City). They often share one centrally located parking area. However, not all big box retailers are in power centers, they may be stand alone facilities with their own parking lots.
- 15. **Regional Shopping Centers** The regional shopping center is often in direct competition with the central business district as well as community shopping centers as it provides two or more major department stores (anchor tenants), a full line of products and services, and even recreational facilities such as a movie theater or bowling alley. Regional shopping centers have a typical improvement size of 500,000 square feet but can range in size from 250,000 to 900,000 square feet.
- 16. **Super Regional Shopping Centers** The super regional shopping center provides for extensive variety of general merchandise, apparel, furniture, and home furnishings, as well as a variety of services and recreational facilities. It is built around three or more full line department stores of generally not less than 100,000 square feet each in improvement size. In theory the typical improvement size of a super regional center is about 800,000 square feet. In practice, the sizes range from about 600,000 to more than 1,500,000 square feet.

In many municipalities there are more than one commercial district or there are different types of commercial districts. The assessor should analyze each district in a manner similar to neighborhood analysis; noting the advantages and disadvantages of each district and any changes or trends. There are a number of questions that the assessor should ask when analyzing the district.

- 1. What type of district is this? Is it a retail, office, financial, or other type of district?
- 2. What types of customers are served by this district? What is the family income? How far do customers have to travel? Do existing stores meet the needs of the area?
- 3. What is the physical condition of the district? Are properties maintained, or left to deteriorate? Are vacant buildings increasing or decreasing in number?
- 4. What parking facilities are available? Many districts decline due to lack of adequate inexpensive parking.
- 5. What mass transit facilities are available?

These are some of the factors that the assessor should be aware of in analyzing commercial districts. Some factors may not be applicable in all cases and there may be additional factors that the assessor will discover in specific cases.

# **MARKET AREA**

Defining the market area is a critical step in assessing commercial properties and can be complex due to the wide variety of land uses encompassed in this classification. The assessor must identify those factors that most affect the actions of the typical buyer and seller for that specific use type. It is the responsibility

of the assessor to first identify the typical investor for each property. This information will aid in determining both the market area and the valuation method most suited for estimating value of the particular property.

The primary factor influencing property values is usually its location. This is especially true of commercial property where even the side of the street on which a property is located is important. Location can affect the net return the property can generate and thereby influence demand. A higher net return will generally translate into higher market value.

In analyzing location, the assessor should note the location of competitive properties, and any other factors which affect the property value due to its location. The zoning of the property defines what uses are permissible. The size, shape, and soil conditions affect what improvements can be put on the property and at what cost. The condition, type of construction, and potential uses of the existing improvements also have an affect on value.

The type of property should also be considered in defining the market area. For example, with a four-unit apartment building the typical buyer is a local investor who purchases or invests in real estate in close proximity to similar properties, generally for the ease and convenience of maintaining and managing them in a more efficient manner. On the other end of the spectrum is the mega shopping mall. Here the typical investor is usually not local in nature and competes with other similar investments on a regional or national level. This means that for many properties, the assessor must look outside of the municipal boundaries for comparable property types and uses to find similar sales and leases.

By determining the typical investor for each property, the assessor can identify the market area and the valuation method best suited to value the specific parcel.

#### **DATA COLLECTION**

By statute, commercial property is to be assessed at market value; the most likely value the property would bring in an arms-length transaction on the open market. For commercial property, value is dependant on both the physical characteristics of the property and the ability of the property to generate income. This means the assessor must gather sales data, lease information, expense data, and information on market rents. All of these are necessary in applying the three approaches to value in order to develop an opinion of value.

Whether commercial properties are comparable requires evaluation on a number of criteria. Does the potential comparable compete in the market place for the same investor dollars? Is it similar to the subject in expense ratio, investment risk potential, and income potential? Do the properties have similar physical characteristics and/or location factors? Are the income streams similar? The assessor must decide, based on the nature of the property, which of these factors are the best determinants of value as evidenced by the behavior of buyers and sellers in the open market. The factors having greatest effect on market value, combined with the quality of available data, will determine which approach (es) to value will render the most reliable value estimate.

Both sales data and rental information can be gathered by analyzing the Real Estate Transfer Returns and

Wisconsin Property Assessment Manual

Chapter 9 Commercial Valuation

through discussions with appraisers, brokers, investors, and property owners. Tenants can be a good source of rental information. The assessor must also collect data about the local market, including information regarding trends. All data must be evaluated for applicability and reliability. The effort expended by the assessor to become knowledgeable about sales and rental information will make the valuation of individual properties a less daunting task.

#### **VALUATION TECHNIQUES**

Estimates of market value can be derived by using the cost, income and/or sales comparison approaches. Commercial property can be valued by either single property or mass appraisal techniques. However, due to the unique nature of each commercial property and the difficulty in obtaining pertinent data, it may take more in-depth analysis to apply mass-appraisal techniques to this property class.

Section 70.32(1), Wis. Stats., states "the assessor shall consider recent arm's length sales of the property to be assessed if according to professionally acceptable appraisal practices those sales conform to recent arm's length sales of reasonably comparable property; and all factors that, according to professionally acceptable appraisal practices affect the value of the property to be assessed." Therefore, the assessor should be aware of sales information and be able to apply the cost and income approaches, when applicable.

The value of commercial property is significantly influenced by its economic characteristics. The assessor must therefore be aware of the physical *and* economic characteristics of all commercial property sales. Because buyers and sellers of commercial properties usually base their transaction decisions on the property's net operating income, the assessor must be thoroughly familiar with the income approach. The cost approach is frequently used for new construction, special purpose properties (i.e., funeral homes, medical facilities) or when sales and income/expense information are not readily available or not appropriate.

The following discussion splits valuation into land and improvement valuation, as the assessor is required to separate each on the assessment roll. The principles and techniques described in Chapter 7-Real Property Valuation are applied to commercial property.

#### LAND VALUATION

Land value is a local product. It arises from supply and demand in the market where the property is located. The valuation of land must therefore be based on analysis of its local market.

Whether vacant or improved with buildings, land is valued as if available for development to its highest and best use--that most probable, legal use which will yield the greatest net return (highest and best use). This use must be acceptable to the market and must conform to existing zoning and land use ordinances. If an existing building cannot generate a return sufficient to support the land, the cost of demolition of the building must be deducted from the value of the land. For additional discussion on land valuation and highest and best use, see Chapter 8.

9-6 Revised 12/08

#### **Land Value Factors**

Commercial land is analyzed on the basis of its value not as raw land, but as a potential business location or building site. The following factors directly affect the value of commercial land and must be given consideration:

1. **Size** - The unit value (per front foot, per square foot, or per acre) of land generally decreases as the site area increases beyond the economic size typical for its highest and best use. Thus, a large site in an area where such holdings are not difficult to assemble, would have a lower per unit value than smaller, more readily marketable holdings.

**Plottage** - On the other hand, if the site is a large parcel in a congested area where it is difficult to assemble large holdings, then the reverse is true and the site would have a higher per unit value due to its increased utility. This is known as plottage. Examples of plottage are often found in central business districts or other congested areas where an owner or developer has been forced to pay premium prices to assemble a large piece of land. Thus, the size of a site will have an effect on its value, depending upon whether it is "wholesale" land or land that has added unit value because of plottage.

Excess Land - Where a site is larger than is needed to efficiently operate the business, the assessor is confronted with the problem of determining the amount and value of the excess land. It is important to recognize excess land when valuing property as the value for such land is different than that for a site. A key to recognizing excess land is the land to building ratio. Land to building ratios can be studied to determine typical relationships between land and improvements for similar property types. The amount of excess land can be determined by first calculating the relationship between the typical site size and building area for the commercial neighborhood under consideration. Assume, for example, that the typical land to building ratio is 4:1 for similar buildings housing compatible businesses and that the subject property has a ratio of 16:1. The next step is to calculate the amount of land necessary to support the building on the subject lot and to represent a ratio of 4:1. If the building has a total floor area of 43,560 square feet, or one acre, then at the typical ratio of 4:1, it is necessary to have four times that amount, or a four-acre site to support this business. That leaves 12 acres of excess land. The excess land should be valued at a reduced rate as determined from the market.

To arrive at the value of excess land, it will first be necessary to determine the per unit value for sites. To do this, the assessor analyzes sales that have no excess land to arrive at a unit value for comparable sites in the area. The next step is to analyze comparable sales with excess land. When analyzing these sales, the assessor would first determine the amount of the sale price attributable to that portion of the site necessary to support the business. The remaining amount is the value attributable to the excess land. By doing this, for each sale with excess land, the assessor is able to arrive at a unit value for excess land.

- 2. **Shape** The shape of a site is directly related to its adaptability for its highest and best use. For some buildings a parcel that is long and narrow or irregular in shape might be more adaptable than a rectangular parcel. The assessor must determine whether the shape of the site lessens its adaptability to its highest and best use or causes it to be more readily adaptable.
- 3. **Depth** Depth has an influence on value due to the fact that the front portion of a lot usually has more value on a per unit basis than the rear. Depth tables can be used to provide a uniform basis for adjusting values of parcels varying from the standard depth; however, caution must be used. The importance of depth on the value of a site will not be the same for all commercial properties. For example, depth is more important for an apartment building than a gas station. Use of the same depth tables for both types of

properties would be inappropriate. In addition, some properties, such as shopping centers, have parking at the front of the lot and the building at the rear. Since most of the value of the lot is in the rear where the building is situated, it is not appropriate to use depth tables in such a case.

- 4. **Access -** Commercial properties depend on pedestrian or vehicle access to the site; therefore, street width, sidewalks, and traffic patterns are all important factors to be considered. In areas where traffic is congested, the presence of an alley may enhance value since it facilitates delivery of supplies to the site.
- 5. **Parking** Another important factor in the analysis of a site is available parking space. The number of potential customers is greatly limited without sufficient parking space located on the property or in the immediate area. The required amount of space is determined by the type of business occupying the site. If the type of business depends primarily on foot traffic, parking may not be an important factor.
- 6. **Topography** Some sites require little or no preparation while others require extensive filling and grading. The effect of topography on adaptability to highest and best use must be recognized in analyzing the site.
- 7. **Utilities -** Public services to a property create value. A site with municipal water, sewer, gas, and electricity is more valuable than one without utilities.
- 8. **Exposure** Many commercial enterprises rely on the advertising value of the site, based not only on location, but also on district zoning regulations such as setback requirements or limitations on size or placement of signs.
- 9. **Corner** The assessor should be aware of the potentially higher value of corner lots in a commercial area. This higher value may arise because a corner location provides more air and light, easier access, and higher visibility which may attract more customers. These factors tend to enhance value; however, a corner lot is subject to more noise and traffic due to its location and this must also be considered by the assessor. There are a number of methods that may be used to value corner lots:
  - 1. Calculating the normal front street value adjusted for depth plus the normal side street value adjusted for depth.
  - 2. The normal front foot value on the side street is added to the front foot value on the main street and this figure is multiplied by the number of front feet on the main street.
  - 3. Another method is to add a flat percentage increase to the regular lot value.

The method used is dependent on how properties are being sold in the area. The assessor may discover through analysis of sales that corner lots in an area are of no greater value than regular lots.

## **Land Value Techniques**

The valuation of land for commercial purposes should follow the procedures for valuing all other types of land. Commercial land is usually valued on a front-foot basis; however, land may also be valued on a per acre or square foot basis. The appropriate unit to be used will be determined by the way that land in the area is bought and sold.

There are a number of different methods available for the valuation of commercial land, including:

Wisconsin Property Assessment Manual

Chapter 9 Commercial Valuation

**Sales Comparison Approach** - If vacant land sales are available, the sales comparison approach can be used to estimate value by making adjustments for the differences between the sales and the subject property. This method provides the most accurate measure of land value and is the one most commonly used. It closely reflects the market because it follows the same procedure which investors use in choosing properties for purchase. Use of the sales comparison approach for the valuation of land is discussed in detail in Chapter 8.

An improved property purchased for redevelopment (where existing improvements are to be razed after sale), may be used as a vacant land sale. In this case, the cost of demolition, if paid for by the buyer, should be added to the purchase price of the property.

If there are no vacant land sales, other methods are available to estimate the value of commercial land, including the residual method, abstraction, the allocation method, the development method, and capitalization of ground lease.

**Residual Method** - This method can be used to arrive at a land value in heavily built up areas where sales of vacant land cannot be found. When using the residual method a projection is made of the potential net income which a new building suited to the same use could produce. The income required by the building investment is deducted, leaving a residual income which is attributable to the land. This income is capitalized at the current market rate into an estimate of land value. This method is explained in more detail later in this chapter in the section dealing with the income approach to value.

**Abstraction Method** - When the only sales available are those of improved property, a measure of land value can be gained using abstraction. When using this method, land value is measured from a known sale price by segregation of the amount which improvements contribute to the total. The remainder is assumed to be land value. The use of this method is discussed more fully in Chapter 8.

**Allocation Method** - The allocation method (also known as the land ratio method) is premised on the notion that there may be a consistent overall relationship between land and improvement values for certain property types or in certain areas. From improved sales and a known land to building ratio, the assessor may be able to estimate the land value of a property. The use of this method is discussed more fully in Chapter 8.

**Development Method** - Land with a potential use for industrial subdivision is often valued by this method. It involves making estimates of the value of the site fully developed for its highest and best use and deducting an estimate of the total cost of developing the site. The difference between the totals estimated for income and for expense is the value of the site as a whole. For more information on this method, refer to Chapter 8.

**Capitalization of Ground Lease** - This method assumes the gross rental under a ground lease is at current market levels. Net rental after deduction of the owner's expenses (insurance, management) is capitalized at an appropriate rate into an estimate of land value.

9-9 Revised 12/08

**Example:** Leased Parking Lot 30,000 square foot lot adjacent to an office building leased for employee parking for 5 years @ \$2,000 per month.

Gross Annual Income \$ 24,000

Less Expenses by Lessor

Liability Insurance 4,000
Management 2,000
Total Operating Expenses \$6,000

Net Annual Income \$ 18,000

Capitalized Value of \$18,000 @ 12% = \$150,000 Indicated Land Value \$150,000 Land Value/square ft. = \$150,000 = \$5.00 per sq. ft.

#### **VALUING IMPROVEMENTS**

The three approaches to value are the sales comparison, income and cost approach. This section will discuss application of the three approaches to the valuation of commercial property. The principles of the cost and sales comparison approaches are discussed in Chapter 7-Real Property Valuation and are not repeated here. The income approach is more fully explained in this chapter since it is more applicable to commercial property than other real property.

# **Sales Comparison Approach**

The sales comparison approach should be used to arrive at market value if comparables sales data is available. It is the approach recognized by the courts as the preferred method of estimating market value provided the comparable sales are arm's-length transactions. The sales comparison approach has the advantage of reflecting the actions and decisions of buyers and sellers in the marketplace. The major difficulty with this approach is finding comparable sales. To be comparable, properties should be similar in both physical and economic characteristics including similarities in the ability to generate income and/or similar income streams.

Because of the wide variety of commercial properties it may be difficult to find comparable sales. For example, sales of gas stations or movie theatres are not appropriate for valuing small coffee houses. Sources for sales information would include buyers, sellers, brokers, appraisers, other assessors, professional organizations, and the Real Estate Transfer Return.

When using the sales comparison approach with leased properties, it is important to know the income and expenses of each property. A property that appears to be comparable may in fact not be if the income and/or expenses are not at market levels due to differences in the bundle of rights being transferred.

"Property that is encumbered by a bundle of rights must be appraised at its value using the current value of that bundle of rights" *City of West Bend v. Continental IV Fund, 193 Wis. 2<sup>nd</sup> 481, 535 N.W.2d 24 (Ct. App. 1995).* For further discussion of the bundle of rights see Chapter 7 of this manual).

An adjustment to the sales grid should be made to reflect differences in rental income, especially where the primary purpose of the property is to generate rental income.

In applying the sales comparison approach it is important to determine the basis on which the sales will be compared. Retail stores may be sold on a per square foot basis while apartments, hotels, and motels may be sold on a per unit or per room basis.

For example, consider an apartment building containing 145, 1-bedroom units. All have a similar income potential to the subject. Each unit includes a stove and refrigerator. Three comparable sales are found:

- <u>Sale 1</u> contains 139, 1-bedroom units; the sale is 6 months old and it is determined that this would require a plus 5% adjustment; appliances are included; the location is judged to be 5% poorer than the subject; sale price is \$2,502,000.
- <u>Sale 2</u> contains 158, 1-bedroom units; the sale is current and location is judged equal; appliances are not included and it is estimated that it would take \$1,000 per unit to add the appliances; sale price is \$3,002,000.
- <u>Sale 3</u> contains 131, 1-bedroom apartments; the sale is current and appliances are included; it is estimated that this location is 5% better than the subject; sale price is \$2,751,000.

Adjustments are made to each sale price. The adjusted sale price is divided by the number of units to arrive at an estimated value per unit which can then be applied to the subject, giving an estimate of market value. The grid in Figure 9-1 shows one way this may be done.

Figure 9-1

	Sale 1	Sale 2	Sale 3
Sale Price	\$2,502,000	\$3,002,000	\$2,751,000
Number of Units	139	158	131
Sale Price/Unit	18,000	19,000	21,000
Time	+900	Current	Current
Appliances	Yes	+1000	Yes
Location	+900	Same	-1,050
Total Adjustments	+1,800	+1,000	-1,050
Adjusted Sale Price Per Unit	\$19,800	\$20,000	\$19,950

Our analysis indicates the value of each unit is \$20,000, thus the estimated value of the subject property is \$2,900,000 (\$20,000 x 145 units).

The major difficulty in applying this approach is finding truly comparable sales given the unique nature of commercial property. Even within a single block, a minor difference in location can significantly affect value, making adjustments difficult and sometimes questionable.

#### **Gross Rent Multiplier**

The gross rent multiplier (GRM) is used to provide a direct estimate of value based on the relationship between gross income and sale prices of similar properties. This method can also be considered a type of income approach. The GRM is simply the sale price divided by the annual or monthly gross income. For example, if the sale price of a property is \$400,000 and the gross annual income is \$50,000 the annual GRM is the following:

$$\frac{\text{Sale Price}}{\text{Annual Income}} = \frac{\$400,000}{\$50,000} = 8 \text{ (GRM)}$$

After calculating the gross rent multipliers for a number of similar properties the assessor can determine which GRM is most appropriate for the subject. It is important that the assessor use properties of a similar nature. By using comparable properties the assessor should be able to derive gross rent multipliers which fall into a narrow range (see Figure 9-2).

Figure 9-2

Sale	Sale Price	<b>Annual Income</b>	GRM
1	\$500,000	\$70,400	7.1
2	\$475,000	\$69,900	6.8
3	\$525,000	\$76,100	6.9
4	\$450,000	\$62,500	7.2

In the above example, after analyzing the sales and comparing them with the subject the assessor may decide that the appropriate GRM is 7. If the gross income is \$65,000 then the value of the subject is  $$65,000 \times 7 = $455,000$ .

The gross rent multiplier can also be applied to monthly rentals. The only difference is that the monthly GRM is 12 times the annual GRM. The advantage is that when an assessor is working with monthly rental figures it is easier to use a monthly GRM than to multiply the monthly figures by 12. The gross rent multiplier is often used as an income approach in valuing residential property and 1 to 3-unit apartment buildings.

## **COST APPROACH**

The cost approach can be used when valuing properties for which there is inadequate sales information. This approach can be used for such properties as banks, corporate offices, and other special purpose uses. The cost approach is the value of the land plus the cost of the improvements minus any depreciation. The mechanics of the cost approach are explained in the Chapter 7. There are commercially available cost manuals which provide cost tables, depreciation and area modifiers for use in the cost approach.

The assessor should be aware of the difference between cost and value. There are situations where items are included in the building cost for which the average purchaser would not be willing to pay. An example would be the construction of a corporate headquarters which included a massive fountain in the shape of the company's distinct logo. This feature would have little value, and may actually be a detriment, at the time of sale.

#### INCOME APPROACH

When comparable sales are not available, the income approach is usually the best method for estimating the value of commercial property. The income approach may frequently be the most reliable method for estimating the value of commercial property because it represents the way investors think when they buy and sell income property in the market. Because the income approach generates a value based on the income generating potential of a property, it is particularly reflective of the value buyers place on property used for rental purposes.

Value can be defined as "the present worth of anticipated future benefits." While this is true of all approaches to value, this definition is particularly useful in applying the income approach. The income approach is the process of converting anticipated future benefits (income) into an estimate of the present worth of the property.

There are two primary ways to implement the income approach: the capitalized income method (also

known as direct capitalization) and the discounted cash flow (DCF) method. Residual techniques, while used less frequently, can also be used to estimate property value. The discounted cash flow method and the residual technique are discussed later in this chapter.

#### DIRECT CAPITALIZATION

Direct capitalization converts a single year's net operating income into an estimate of value. This conversion process is called capitalization. Direct capitalization is appropriate when two conditions are met: 1) the investment opportunities provided by the properties being appraised are similar to those provided by reasonably comparable income-producing properties and 2) a consistent pattern of overall rates (multipliers) emerges during analysis of income-producing properties.

The eight steps to applying the capitalized income approach are:

- 1. Estimate potential gross income
- 2. Deduct for vacancy and collection loss
- 3. Add miscellaneous income
- 4. Calculate operating expenses
- 5. Subtract operating expenses to derive net income
- 6. Select an appropriate capitalization method
- 7. Derive the capitalization rate
- 8. Apply the capitalization rate to net income to arrive at a value estimate

In each of the steps the assessor must be aware of market conditions and trends. The information used in the income approach must be obtained or verified by what the assessor finds in the marketplace.

#### MARKET RENT vs. CONTRACT RENT

Market rent is the income that a property would most probably command on the open market were it being negotiated on January 1. Market rent can be determined through analysis of rental data of comparable sold properties or properties in the market area.

Contract rent is the amount of rent actually being paid per the terms of the lease. In theory, contract rent and market rent will be the same because contract rent reflects the behavior of typical lessors and lessees in the marketplace. In practice, contract rent may, or may not, reflect market rent for a given property. There are numerous reasons for discrepancies between contract and market rents. Some examples are:

- rental rates for subsidized housing which are generally below market
- long-term tenants, particularly long-term residential tenants, are sometimes given rent reductions/incentives to renew their lease
- changes in market conditions since a multi-year lease was signed
- items and/or services in the lease payment which are not directly related to the real property itself
- circumstances of the lessee or lessor which motivated them to enter into a lease with disadvantageous terms (not arms-length)

The basis of the income approach is to apply a capitalization rate to estimated income in order to derive a value for the property. Capitalization rates are typically developed by calculating the ratio of contract rents for recently sold properties to the sales price of the property. Contract rent is used to develop the capitalization rate under the premise that buyers and sellers considered contract rent when entering into the

sales agreement. In essence, the capitalization rate is based on contract rent. It therefore makes sense for the assessor to apply the capitalization rate to the contract rent of the subject in developing the value estimate.

While the assessor should consider contract rent, there are times when 'market rents' are a more reliable indicator of property value and should be applied. Examples are:

- Current leases of the subject are market rents
- Leases that are not 'arms-length' transactions
- Owner occupied properties
- Leases that include items not related to the real property
- Short term leases that clearly do not reflect market value for whatever reason

In these situations the assessor must estimate the market value of potential rent. Many times, the assessor determines market rent through analysis of existing leases (contract rent) on recently sold properties. Essentially this results in market rents being driven by contract rents.

When using contract rents, the assessor should carefully review the leases and subtract any amounts in the lease fee that are not directly attributable to rental of the real property. This can include unusual services or other items such as finance charges. It is the burden of the property owner to prove that lease amounts include items not related to the real estate. When using contract rents, the assessor should apply actual, not estimated, operating expenses to derive net income.

The assessor should also consider the value of those non-realty items that become inextricably intertwined with the property. These items, though not real estate proper, enhance the value of the real estate at time of sale in such a significant way that they alter the behavior of buyers and sellers in the transaction. For example, a sale in which a license to use the particular parcel in a particular manner (such as a landfill) adds considerable value to the property, the license becomes inextricably entwined with the value of the parcel itself though a license it not typically considered 'real property' in traditional terms. When the existence of 'non-realty' items passes with the property and significantly influences the behavior of the typical buyer and seller, the assessor should include it in the value estimate.

Wisconsin Statutes 70.32 (1) states, "Real property shall be valued by the assessor in the manner specified in the Wisconsin property assessment manual provided under s 73.03 (2a) from actual view or from the best information that the assessor can practicably obtain, at the full value which could ordinarily be obtained therefore at a private sale". [Emphasis added]

In selecting a capitalization method, and in determining whether to use contract or market rents, the assessor must always bear in mind that the end result should be an assessment that represents the most probable selling price of the property in an arms-length transaction in the open market.

*Note:* hroughout the remainder of this chapter, references to 'market rent' should be interpreted to mean market rent or contract rent, whichever is most appropriate.

# **Potential Gross Income**

Potential gross income is the income that would be generated if a property was 100 percent occupied and receiving rent. The following example illustrates how potential gross income can be estimated. Assume that the assessor is valuing an apartment building containing 20, 1-bedroom apartments that rent for \$500 per month. An analysis of three similar apartment buildings reveals the following information:

Wisconsin Property Assessment Manual		Chapter 9 Commercial Valuation	
Apartment	<b>Number of Units</b>	Rent Per Unit	
1	25	\$530	
2	20	\$525	
3	15	\$520	

After an analysis of the other apartments the assessor decides that apartment building 2 is the most comparable and that the subject apartment building should rent for \$525 per month. Thus the potential gross income is:

20 units x  $$525 = $10,500 \times 12 \text{ months} = $126,000$ 

# **Vacancy And Collection Loss**

Rental properties are rarely fully occupied during their rental life; therefore, a deduction should be made from the potential gross income to compensate for lost income due to vacancies. This vacancy allowance can be determined by an analysis of the vacancy factors of other comparable properties and the recent vacancy history of the subject property. Care should be taken to make sure the noted vacancies are from stabilized projects. The assessor should also consider whether there would be any future construction of competitive properties.

The vacancy factors of comparable properties can be determined by dividing the number of vacant units by the total number of units. The assessor should also know how long the units are vacant. Units may not be vacant for a full year. Other ways to calculate a vacancy factor include: dividing the amount of vacant square feet by the total leasable square feet in the property or dividing the total rent lost for the vacant space by the gross potential income of the property. By analyzing these vacancy factors and other factors mentioned above and comparing them with the subject property the assessor should arrive at a vacancy factor that can be applied to the subject property.

To continue with the example of a 20-unit apartment building the assessor finds the following information:

A 4 4	Number	Vacant	%
Apartment	of Units	Units	Vacant
1	25	1	4.0%
2	20	1	5.0%
3	15	1	6.7%

The subject 20-unit building has one vacancy, or a vacancy rate of 5% which is appropriate when compared with the market information.

The collection loss is the loss incurred as a result of the tenants' failure to pay their rent. In determining this loss, the assessor should analyze the collection loss experienced by comparable properties as well as the subject property, to arrive at a justified allowance for the subject property. The collection loss does not include the rent that is not received from vacant apartments; this is included in the vacancy factor.

Using the same example, the following data is collected:

<b>A</b>	Rents	Collected	Uncollected	Collection
Apartment	Receivable	Rents	Rents	Loss (%)
1	\$166,500	\$164,445	\$1,795	1.1%
2	151,300	149,705	1,595	1.1%
3	136,960	135,603	1,357	1.0%

The collection loss percentage is the uncollected rents divided by the potential gross income. Apartment

Wisconsin Property Assessment Manual

Chapter 9 Commercial Valuation

building 1 has a potential gross income of 25 units x  $$555 \times 12$  months = \$166,500. Thus, \$1,795 divided by \$166,500 = 1.1%. This is done because the collection loss is deducted from potential gross income. In this example it could be reasoned that a collection loss of 1% is appropriate. The collection loss of 1% is added to the 5% vacancy factor to give a vacancy and collection loss of 6%.

#### Miscellaneous Income

This is the income that is received from sources other than rent. Examples of miscellaneous income include parking, coin operated laundries, and rental of clubhouses or party rooms. **CAUTION**: Be sure

that assessable items of personal property such as coin-operated washers and dryers are not double assessed. If the income and expenses from such items are included in the income approach when valuing the real estate, be sure that they are not also assessed as personal property.

At this point the assessor can estimate potential gross income, deduct the allowance for vacancy and collection loss, and add any miscellaneous income to arrive at the effective gross income.

In the previous example, there is one parking stall for each of the 20 units. The stalls rent for \$20 per month. The miscellaneous income is computed as follows:

20 stalls x \$20 per month x 12 months = \$4,800

The effective gross income for the 20-unit apartment building can now be calculated.

Potential gross income	\$126,000
Less: vacancy and collection loss (6%)	7,560
	\$118,440
Plus: miscellaneous income (Parking)	4,800
Effective gross income	\$123,240

The next step is to determine operating expenses.

## **Operating Expenses**

These are expenses which are typically borne by the owner in properties of the type involved in the current, local market. The assessor must consider only those expenses which are applicable to the cost of ownership. Any portion of the expenses incurred either directly or indirectly by the tenant need not be considered. Reimbursed expenses can only be considered when the amount of reimbursement is included as income.

All expense items must stand the test of both legitimacy and accuracy. They should be consistent when compared with established guidelines and norms, and also with expenses incurred by comparable properties.

Operating expenses can be divided into fixed charges, variable charges, repairs and maintenance, and replacements. Fixed charges include expenses which do not vary with occupancy, such as insurance and real estate taxes. Variable charges are those which vary with occupancy, such as management fees, utilities, heating and air conditioning expenses, and miscellaneous expenses. Repairs and maintenance refers to charges incurred for minor repairs and maintenance, and are generally prorated on an annual basis. Replacements, which is also referred to as "reserves for replacements" refers to the amount set aside annually to provide for the replacement of items which are usually replaced before the end of the economic life of a building. Reserves may be set aside for capital expenditures such as roofs or mechanical systems. In certain markets and with certain property types, there may also be reserves set aside for interior alterations. The inclusion or exclusion of reserves in the operating statement will also depend on the capitalization rate used in the analysis. A reserve amount may already be reflected in a market-derived capitalization rate.

## **Fixed Charges**

**Insurance.** As is the case of some other expense items, the amount reported for insurance in any given year may not be indicative of the actual annual expense. Many owners obtain the more economical three-year coverage plans and expense the entire premium in one year. Furthermore, many owners obtain "blanket" coverage for more than one building and fail to make the proper allocations of cost. It is generally more effective for the assessor to establish local guidelines, including only items applicable to real estate. Fire, extended coverage, and owner's liability are the main insurance expense items. Separate coverages on different components of the building such as elevators and plate glass are also legitimate expenses.

**Real Estate Taxes.** In making appraisals for tax purposes, it is more equitable to exclude the actual amount reported for real estate taxes. Since future taxes will be based upon the appraised value, the assessor can readily provide for this expense item by including it in the capitalization rate.

# **Variable Charges**

Administrative or Management Fees. These fees refer to the cost of administration. These charges should realistically reflect what a real estate management company would actually charge to manage the property. If no management fee is shown on the statement, a proper allowance must be made by the assessor. Also, if the property owner pays himself/herself a fee that is not at market levels, this figure should be adjusted to reflect market levels. Management fees may include administration costs such as advertising and accounting. On the other hand, if excessive management charges are reported, as is often the case, the assessor must disregard the reported charges and use an amount which is deemed appropriate and consistent with comparable type properties. The cost of management bears a relationship with the risk of ownership and will generally range between 4 to 10% of the rent collected. Management fees may also vary depending on other factors such as building size, property type, or complexity of assignment.

**Utilities.** Utilities are generally legitimate expenses and if reported accurately, need very little reconstruction by the assessor, other than to determine if the charges are consistent with comparable properties. Included in this category are water, sewer charges, electricity, etc. Local utility companies can provide the assessor with definite guidelines for reasonable and typical utility expenses.

**Heating And Air Conditioning.** Heat and air conditioning costs may be reported separately and in addition to utilities. The expenses would include the cost of fuel, and may include, especially in large installations, the cost of related supplies, inspection fees, and maintenance charges. These types of costs may also be included in general or repairs and maintenance expenses. These are generally legitimate costs and the same precautions prescribed for utilities apply.

Wisconsin Property Assessment Manual

**Chapter 9 Commercial Valuation** 

**General Expenses.** General expenses include such items as the cost of services and supplies not charged to a particular category, wages, unemployment and F.I.C.A. taxes, Workmen's Compensation, other employee insurance plans and advertising. All of these expenses are legitimate deductions.

**Miscellaneous Variable Expenses.** Miscellaneous expenses is the catchall category for incidentals. This item should reflect a very nominal percentage of the income. If the expenses reported seem to be excessive, the assessor must examine the figures carefully in order to determine if they are legitimate expenses, and if so, allocate them to their proper category.

# **Repairs and Maintenance**

This category includes expenses incurred for minor repairs and maintenance necessary for the continual

operation of the property. This would include minor roof repairs, minor repairs to the heating system, replacement of broken windows, and other relatively minor but required repairs.

Janitorial expenses are also legitimate charges. They are for such items as general housekeeping and maid service and include the total cost of labor and related supplies. All or a portion of the services may be provided by outside firms working on a "contract" basis. Janitorial expenses vary considerably and are particularly significant in operations such as offices and hotels. "Rule of thumb" norms for various operations are made available through national management associations. The assessor should have little difficulty in establishing local guidelines.

Decorating and minor alterations are necessary to maintain the income stream of many commercial properties. In this respect they are legitimate expenses. However, careful scrutiny of these figures is required. Owners tend to include the cost of major alterations and remodeling which are, in fact, capital expenditures and as such, are not legitimate operating expenses. However, if periodic interior alterations are required to maintain the income stream, and if the marketplace regularly considers such costs, a reserve for these costs may be warranted. The assessor should use caution before such a reserve is included as an operating expense. Market participants may view these costs as capital expenditures and not normally provide for a reserve account for them. As noted previously, the inclusion or exclusion of reserves in the operating statement will also depend on the capitalization rate used in the analysis. A reserve amount may already be reflected in a market-derived capitalization rate.

Elevator expenses including the cost of repairs and services are also legitimate deductions. Repairs and services are generally handled through service contracts and can be regarded as fairly stable annual recurring expenses.

Repair and maintenance expenses reported for any given year might not necessarily be a true indication of the average or typical annual expense for these items. For example, a statement could reflect a substantial expenditure for a specific year (possibly because the roof was replaced and/or several items of deferred maintenance were corrected); yet the statement for the following year may indicate that repairs and maintenance charges were practically nil.

## Replacement Reserves

This category includes those items of a building that are usually replaced before the end of the economic life of the building, but are not in need of immediate repair. Some items of this type would include washers, stoves, refrigerators, elevators, heating and air conditioning, and the roof. Care must be taken to determine if the reserve items are considered real property or personal property. As noted previously, the periodic cost of interior alterations may also be considered as a reserve item, in some markets and with certain property types.

The process for calculating the reserve fund is:

- 1. Estimate replacement cost new.
- 2. Estimate the economic life of the item.
- 3. Determine the yearly percentage allotment by dividing 100 percent by the economic life.
- 4. Multiply the replacement cost new times the percentage calculated in step 3 to determine the yearly reserve figure.
- 5. Determine what percentage of effective gross income the market typically includes in its operating statement.

To illustrate this method, assume that an apartment building has an economic life of 30 years. The heating system has an economic life of 20 years. The estimated replacement cost new of the heating system is

\$10,000. The annual replacement percentage is 5 percent (100 percent divided by 20 years). The annual reserve for replacement would then be \$10,000 times 5 percent or \$500.

# **Excluded Expenses**

When analyzing an owner's operating statement, there are some expense items which the assessor should disregard. The question may then come up: why ask for the information if we do not intend to use it? The answer is that expense forms should be designed to accommodate property owners and/or accountants. Their records include these categories, and if space is not provided to enter these items on the form, they have the tendency to either lump all of them under "Miscellaneous" or to include them in other categories, making it difficult for the assessor to abstract the legitimate deductions. Specific items which are not allowable expenses include taxes which do not pertain to real estate, depreciation, interest, and capital improvements.

<u>Other Taxes</u>. Expenses reported in this category such as income taxes, corporate taxes and franchise taxes, usually do not pertain to the real estate and should, therefore, be disregarded.

**<u>Depreciation.</u>** The assessor provides for this expense by the recapture rate which is included in the building capitalization rate. The amount reported for depreciation is a bookkeeping figure which the owner uses for Internal Revenue purposes and should not be considered in the income approach.

<u>Interest</u>. Interest on borrowed capital is not a legitimate expense. All property is assessed as if it were free and clear of all liens and encumbrances. It makes no difference to the assessor whose money is used for purchasing the property. Interest paid for borrowed capital isn't a deductible expense since interest on the total investment, as a normal return, is considered in the capitalization rate.

**Land Rent.** Land rent is paid in lieu of purchasing the land and is generally not considered an expense item in the capitalization process.

At this point the assessor can total all of the legitimate expenses and deduct them from the effective gross income. The result is called the net operating income or net income. Figure 9-3 is an example of an income and expense statement of an apartment complex received from a property owner and Figure 9-4 shows the statement as reconstructed by the assessor to reflect market conditions.

Figure 9-3
Owner's Income and Expense Statement

Income		\$120,000
Expenses:		
Property taxes	15,000	
Mortgage payments	25,000	
Depreciation	20,000	
Management (7%)	8,400	
Utilities	4,000	
Insurance (3 year premium)	5,400	
New roof	25,000	
Minor repairs and maintenance	4,445	
Advertising	2,389	
Paint five units	1,900	
<b>Total Expenses</b>		\$111,534
Net Income (Loss)		\$8,466

The reasoning behind the assessor's reconstruction of the income and expense statement is as follows.

**Income.** The owner's statement reflects the actual rental of 20 units at \$525 per month plus the miscellaneous parking income. The reconstructed statement reflects the market or contract rent (which is applicable) less an appropriate amount for vacancy and collection loss plus miscellaneous income. This procedure was explained earlier in this section.

Figure 9-4
Reconstructed Income and Expense Statement

Potential Gross Income		
20 units x \$525 (economic rent) x 12 months		\$126,000
Less: Vacancy and Collection Loss (6%)		<u>\$ 7,560</u>
		\$118,440
Plus: Miscellaneous Income		
(Parking - 20 stalls x \$20 x 12 months)		\$ 4,800
Effective Gross Income		\$123,240
<b>Operating Expenses</b>		
Fixed		
Insurance	\$1,800	
Variable		
Management (7% x \$118,440)	8,291	
Utilities	4,000	
Advertising	2,389	
Minor Repairs and Maintenance	4,445	
Painting (20 units $x $380 \div 3 \text{ years}$ )	2,533	
Replacements (2% EGI)	<u>\$2,465</u>	
		Φ 25 022
Total Operating Expenses		\$ 25,923
Net Income		\$ 97,317

**Expenses.** Property taxes are included in the capitalization rate. Mortgage payments and depreciation are not appropriate deductions.

Wisconsin Property Assessment Manual

Chapter 9 Commercial Valuation

**Insurance.** Since the insurance is purchased for a three-year period, the \$5,400 is divided by 3 to give the property expense for one year. Thus, only one-third of this item is included in the reconstructed statement.

**Management.** A deduction for management is appropriate and the 7% represents an amount that the assessor has found typical of the market. The 7% is based on the \$118,440 rent collected.

**Utilities.** Utilities are a necessary and allowable expense.

**Advertising.** Advertising is a normal expense and is allowed.

**Minor Repairs And Maintenance.** This represents repairs to plumbing, broken windows, and other minor items. Painting could be considered a normal maintenance item; however it is included separately in this example.

**Replacements.** Roofs are treated as "reserves for replacements." The replacement cost for a new roof is estimated and this estimate is divided by the economic life to give a figure representing one year's cost for this item. However, there are other items which could be included in replacements (carpeting, mechanical systems, etc.). In this case, a market derived rate of 2% EGI is added to the operating statement.

The example is given to show the assessor the problems that can be encountered when dealing with prepared income statements. While the owner's statement may be acceptable for income tax purposes, it may require adjustments to make it useful for valuation of the real estate. This should not discourage the assessor from gathering this information from owners, because it can provide useful information when carefully analyzed.

# **Income Capitalization**

Capitalization is the process of converting net income into an estimate of present value. This is done by using the formula:

$$\frac{I}{R} = V$$

I is the net income, R is the capitalization rate, and V is the value. The method of obtaining the net income has been discussed. The next step is the derivation of the capitalization rate often called the "cap rate."

A capitalization rate is not explicitly a measure of profitability (return on investment). It is simply a ratio between the net operating income and the sale price (property value). As shown in the table below, an overall cap rate can be higher, lower or the same as an overall yield rate. The overall yield rate is the required return an investor expects to be generated from his/her investment. The relationship between a capitalization rate and a yield rate depends on future income expectations. If net operating income (NOI) and property value are expected to increase in the future (Investment 1) then the cap rate will be lower than a yield rate. If the NOI and property value are expected to decrease (Investment 2) then the cap rate will be higher than the yield rate. If the NOI and property value remain unchanged (Investment 3) then the cap rate and the yield rate will be the same.

Overall Return Comparison								
	Initial Amount Invested	Year 1 NOI	Year 2 NOI	Year 3 NOI	Yr 3 Reversion			
Investment 1 Investment	-\$20,000	\$1,000	\$1,200	\$1,400	\$22,700			
2 Investment	-\$20,000	\$2,800	\$2,600	\$2,400	\$18,000			
3	-\$20,000	\$2,000	\$2,000	\$2,000	\$20,000			

Actual Overall Return Measures						
	Overall Cap Rate Yield Rate (IRR) <sup>1</sup> (NOI Yr 1/Investment)					
Investment			(\$1,000 / \$20,000			
1	10%	5%	= 5%)			
Investment			(\$2,800 / \$20,000			
2	10%	14%	= 14%)			
Investment			(\$2,000 / \$20,000			
3	10%	10%	= 10%)			

<sup>1</sup>An internal rate of return (IRR) is the rate of return that discounts all expected future cash flows to a present value equal to the original investment. Cash flows include the annual cash flows and proceeds from a sale at the end of a holding period (reversion)

	cria or a riolaling					
	Yield Rate - IRR Calculation: Investment 1					
		PV	PV of			
		<b>Factor</b>	Cash			
	Cash Flows	@ 10%	Flows <sup>2</sup>			
	\$		\$			
Year 1	1,000	0.90909	909			
	\$		\$			
Year 2	1,200	0.82645	992			
	\$		\$			
Year 3	24,100	0.75131	18,107	_		
			\$			
<sup>2</sup> Total sligh	htly off due to rou	ınding ->	20,008			

The capitalization rate is calculated by dividing the first year NOI by the initial amount invested. The yield rate, as used in this example, is the same as an internal rate of return (IRR). An IRR is the rate of return that discounts all expected future cash flows to a present value equal to the original investment (example shown in table). In these examples, cash flows include the net operating incomes (NOIs) for years 1, 2 and 3 and the proceeds from selling the investment at the end of year 3 (known as reversion). None of these examples take into account the impact of debt. If a loan is amortized, the amount of equity will increase as the loan principal is paid off. This equity build up is another way additional yield is generated.

There are several ways to determine cap rates. The most common ways are to calculate them from arm's length sales of similar properties or from the band of investment formula.

To the cap rate, assessors also should add an effective tax rate. This is known as loading the cap rate. If properties are normally reassessed at their sale prices (assuming the sale is arm's length) each year, then the assessor should reflect the proper amount of real estate taxes based on the sale price of the property. To consider the proper amount of real estate taxes by loading the cap rate, the assessor should exclude real estate taxes from the operating expenses and add the effective tax rate to a market derived capitalization rate. As seen in the tables below, the assessor obtains the same property value whether the cap rate is loaded by the effective tax rate or the proper amount of real estate taxes are included in the operating statement. Both examples in the table below are exactly the same *except* that in example #1, real estate taxes are included as an expense in the operating statement. The amount of real estate taxes included in example #1 is based on an assessed value of \$747,000 and an effective tax rate of 2.0%. In example #2, the real estate taxes are included in the cap rate by loading the cap rate by the effective tax rate of 2.0%.

Example #1		
Gross Rents	\$	92,000
Vacancy	\$	(1,000)
Effective Gross Income	\$	91,000
Operating Expenses		
All expense except RE taxes	\$	20,000
Real Estate Taxes	<b>\$</b> \$	14,940
Total Operating Expenses	\$	34,940
Net Operating Income	\$	56,060
Capitalization Rate		7.5%
Derived Value, rounded	\$	747,000
RE taxes at derived value, 2% m	ill rat	e
1	\$	14,940

Example #2		
Gross Rents	\$	92,000
Vacancy	\$	(1,000)
Effective Gross Income	\$	91,000
Operating Expenses		
All expense except RE taxes	\$	20,000
Real Estate Taxes		
Total Operating Expenses	\$	20,000
Net Operating Income	\$	71,000
Capitalization Rate		9.5%
· ·		9.5/0
Market derived cap rate 7.5% Mill rate 2.0%		
2.070		
Derived Value, rounded	\$	747,000
RE taxes at derived value, 2% mill ra	ite	
	<b>¢</b>	14 940

# Capitalization Techniques

There are a number of methods of capitalization that will be covered in this section. All of the methods are based on the formula:

$$\frac{I}{R} = V$$

Where I is the net income, R is the capitalization rate, and V is the value.

For example, assume that an apartment building generates \$30,000 in net income per year and that the correct capitalization rate is found to be 12 percent.

This formula can be used to determine any one of the three elements when the other two are known. If the

9-23 Revised 12/08

assessor wants to determine the rate and knows the income and value the formula is:

$$\frac{I}{V} = R$$

In our example if the value is \$250,000 and the income is \$30,000 the rate is then:

If the value and rate are known the income can be determined by:

$$V \times R = I$$

Again in our example if we know the value is \$250,000 and the rate is 12% the income is then:

$$$250,000 \text{ (Value)} \text{ x.12 (Rate)} = $30,000 \text{ (Income)}$$

All capitalization methods are based on these three formulas. The knowledge of these formulas is basic to the understanding of the following methods.

## **Market Derived Capitalization Rates**

This is the most reliable method to use to estimate a capitalization rate because it reflects market behavior. From recent market value sales of similar properties, the assessor determines a single overall capitalization rate. The net income for each property is divided by the sale price to arrive at an overall rate of return. This is based on the formula:

$$\frac{I}{V} = R$$

When calculating capitalization rates from sales, it is imperative that the assessor use a consistent methodology. As shown in the following example, the resulting capitalization rate can vary significantly depending on what operating expenses are included. The assessor should only include those operating expenses that are considered appropriate for the property type and market.

The property in the next example sold for \$775,000 and was most recently assessed for \$600,000. Three different capitalization rates can be derived. The first scenario shows a cap rate of 8.17% derived from the unadjusted financial data submitted by the seller of the property. The submitted operating expenses do not include management fee or replacement reserves. If these expenses are considered typical for this property type and in this market, they should be included as operating expenses. Adjustment #1 includes the missing operating expenses (management fee and replacement reserves) and has a resulting capitalization rate of 7.25%. Adjustment #2 includes the added management fee and replacement reserves and adjusts the real estate taxes to reflect what they would be based on the sale price of the property. The resulting capitalization rate is 6.8%.

Which cap rate the assessor uses depends on what is typically included as operating expenses in an operating statement. If properties are normally reassessed at their sale prices (assuming the sale is arm's length) each year, then the assessor should reflect the proper amount of real estate taxes in the operating statement. This is the same thing as loading the cap rate. If the assessor normally includes a management

fee and replacement reserves in the operating statement, then those expense items should be included when calculating the market derived capitalization rate.

Sale Price:	\$	775,000							
RE taxes on sale price	\$	15,500							
Current Assessment	\$	600,000							
RE taxes on current assessn	neı \$	12,000							
Adjustments #1: Added replace	cemen	t reserves	and manager	nent fee					
Adjustments #2: Same as #1	plus ir	cluded RE	taxes based	on sale p	orice				
		As Subm							
	_	Current	year	_	Adjusted	#1	_	Adjuste	a #2
Gross Rents	\$	92,000		\$	92,000		\$	92,000	
Vacancy	\$	-		\$	-		\$	-	
Other Income	\$	2,500	<u>.</u>	\$	2,500	<u>.</u>	\$	2,500	
Effective Gross Income	\$	94,500		\$	94,500		\$	94,500	
Operating Expenses			%EGI		C	%EGI			%EGI
Administrative	\$	500	0.5%	\$	500	0.5%	\$	500	0.5%
Management Fee	\$	-	0.0%	\$	4,725	5.0%	\$	4,725	5.0%
Repairs/Maintanence	\$	10,000	10.6%	\$	10,000	10.6%	\$	10,000	10.6%
Utilities	\$	6,000	6.3%	\$	6,000	6.3%	\$	6,000	6.3%
Insurance	\$	2,500	2.6%	\$	2,500	2.6%	\$	2,500	2.6%
Replacement Reserves	\$	-	0.0%	\$	2,363	2.5%	\$	2,363	2.5%
Other	\$	200	0.2%	\$	200	0.2%	\$	200	0.2%
Real Estate Taxes	\$	12,000	12.7%	\$	12,000	12.7%	\$	15,500	16.4%
Total Operating Expenses	\$	31,200	33.0%	\$	38,288	40.5%	\$	41,788	44.2%
Net Operating Income	\$	63,300		\$	56,213		\$	52,713	
Sale Price	\$	775,000		\$	775,000		\$	775,000	
Derived Capitalization Rate:		8.17%			7.25%			6.80%	

The assessor would then select the rate that is the most appropriate for the subject property. As an example, assume the assessor has discovered the following information:

Sale	Net Income	Sale Price	Overall Rate (%)
1	\$27,500	\$250,000	11.00
2	28,875	275,000	10.50
3	27,950	260,000	10.75

Through an analysis of the sales the assessor finds that Sale 3 is the most comparable. Thus, the appropriate capitalization rate is 10.75%. If the subject has a net income of \$28,000 the value would then be:

In order for this method to be of use, the properties must be comparable. The properties should serve the same market, attract similar investors, have similar operating expense categories and income streams, have similar physical conditions, and similar land-to-building ratios. For example, if a comparable property's net operating income does not reflect a management fee or replacement reserves, the capitalization rate may not be appropriate to use for a property whose operations do include these expenses items.

The properties should also have similar future net income expectations. A capitalization rate derived from a property whose net income is expected to decline in the future may not be comparable to a property whose net income is expected in increase. Similarly, if a property has below market leases, the derived

capitalization rate may not be appropriate to apply to a property whose leases are at market levels.

If these conditions are met this method can be used. The advantage of this method is that the information is obtained from the market, and eliminates many potential errors in judgment by the assessor.

With certain types of properties, the assessor may also rely on published secondary sources of capitalization rates (such as the Investment Bulletin from the American Council of Life Insurance or Korpacz Real Estate Investor Survey from Price Waterhouse Coopers). Before using these sources, however, the assessor should understand how and from where the capitalization rates are derived. For instance, the assessor should understand if there are replacement reserves and management fees included when calculating the capitalization rates. Many times the capitalizations rates are derived from large "Class A" or investment grade properties which may not be comparable to smaller, less desirable properties.

# **Mortgage-Equity Method (Band of Investment)**

This method is based on the premise that an overall rate can be developed through a knowledge of the mortgage and equity requirements of property purchase. Commercial property is often purchased with a combination of debt and equity. So the property's value is directly related to how much debt and equity the property's net operating income can support. A capitalization rate derived by the band of investment (mortgage-equity method) reflects these two components. The band of investment method (mortgage equity method) can be beneficial to use if the interest rate on the existing mortgage on the property is different from current market level interest rates and if the existing mortgage must be assumed by the buyer.

After the market-derived rate method, the mortgage-equity method is most commonly used. Its simplest application is a band of investment method. The assessor needs to know what percent of value (loan to value ratio or LTV) the lending institutions require as a down payment, or equity from investors. The assessor also needs to know the interest rate and amortization terms required on mortgages by lending institutions, and the equity capitalization rate (also known as the equity dividend rate or cash on cash rate) required on the equity by investors.

An equity capitalization rate is not the same as an equity yield rate. It is simply a ratio between the first year's equity dividend and the amount of equity invested. The equity dividend is the amount of cash

available to the owner after the annual debt service is paid (also know as the before tax cash flow or cash throw off). An equity yield rate is the required rate of return an investor expects to be generated from

Net Operating Income
- Annual Debt Service (Mortgage Payments)
= Equity Dividend (before tax cash flow, cash throwoff)

his/her *equity* investment. The equity investment might be the amount of the down payment required when the property has a mortgage. The equity reversion is the amount the investor would obtain when he/she sells the investment at the end of the holding period (*after any outstanding loan balance is paid off*).

Equity Return Comparison							
	Initial E	quity Invested	Year 1 Equity Div	Year 2 Equity Div	Year 3 Equity Div	Yr 3 Equity Reversion	
Investment			\$	\$	\$	\$	
1	\$	(10,000)	500	600	700	11,350	
Investment			\$	\$	\$	\$	
2	\$	(10,000)	1,400	1,300	1,200	9,000	
Investment		•	\$	\$	\$	\$	
3	\$	(10,000)	1,000	1,000	1,000	10,000	

Actual Equity Return Measures						
Equity Dividend Rate (Equity Ca Yield Rate (IRR) <sup>1</sup> rate)						
Investment			(\$500 / \$10,000 =			
1   Investment	10.0%	5.0%	5.0%) (\$1,400 / \$10,000 =			
2	10.0%	14.0%	,			
Investment			(\$1,000 / \$10,000 =			
3	10.0%	10.0%	10.0%)			

<sup>&</sup>lt;sup>1</sup> An internal rate of return (IRR) is the rate of return that discounts all expected future cash flows to a present value equal to the original investment. Cash flows include the annual equity dividend and equity proceeds from the sale at the end of a holding period (reversion).

	Equity Yield Rate - Equity IRR Calculation: In							
	•		PV Factor	PV of Cash				
	Cas	sh Flows	@ 10%	Flows <sup>2</sup>				
V4	Φ.	500	0.00000	\$				
Year 1	\$	500	0.90909	455 \$				
Year 2	\$	600	0.82645	496				
\\ 0	Φ.	40.050	0.75404	\$				
Year 3	\$	12,050	0.75131	9,053				
		<sup>2</sup> Total slightly off due to		\$				
		rounding	>	10,004				

Equity Return Comparison										
	Initial Equity		Year 1			Year 2 Equity Div		Year 3	Yr 3 Equity	
	Ir	Invested		Equity Div				Equity Div		Reversion
Investment 1	\$	(10,000)	\$	500	\$	600	\$	700	\$	11,350
Investment 2	\$	(10,000)	\$	1,400	\$	1,300	\$	1,200	\$	9,000
Investment 3	\$	(10,000)	\$	1,000	\$	1,000	\$	1,000	\$	10,000

Actual Equity Return Measures						
	Yield Rate					
	(IRR) <sup>1</sup>	Equity Dividend Rate (Equity Cap rate)				
Investment 1	10.0%	5.0% (\$500 / \$10,000 = 5.0%)				
Investment 2	10.0%	14.0% (\$1,400 / \$10,000 = 14.0%)				
Investment 3	10.0%	10.0% (\$1,000 / \$10,000 = 10.0%)				

An internal rate of return (IRR) is the rate of return that discounts all expected future cash flows to a present value equal to the original investment. Cash flows include the annual equity dividend and equity proceeds from the sale at the end of a holding period (reversion).

- 1 - 7						· · · J   · · · · · ·			
Equity Yield Rate - Equity IRR Calculation: Investment 1									
			PV Factor @		of Cash				
	Cash	Flows	10%		Flows <sup>2</sup>				
Year 1	\$	500	0.90909	\$	455				
Year 2	\$	600	0.82645	\$	496				
Year 3	\$	12,050	0.75131	\$	9,053				
<sup>2</sup> Total slightly off due to rounding			>	\$	10,004				

As shown in the table, the equity yield rate for each of the three investments is 10%. In investment 1, if an investor invests \$10,000 and then receives \$500 at the end of year 1, \$600 at the end of year 2 and \$12,050 at the end of year 3 (the latter is from the third year's equity dividend and the equity reversion), the investor will have earned a 10% return on his/her initial investment. The equity reversion is the net proceeds from the sale of the investment at the end of the third year after the outstanding mortgage balance has been paid off.

As shown in investment 1, the equity capitalization (dividend) rate can be substantially lower than an equity yield rate if a property's annual equity dividend is expected to increase in the future, if the property value is expected to increase in the future and/or if the debt placed on the property is amortized. If the equity dividend or property value are expected to decrease (Investment 2) then the equity capitalization rate will be higher then the equity yield rate. If the equity dividend rate and property value remain unchanged and there is no loan amortization (Investment 3) then the equity capitalization rate and the equity yield rate will be the same. Much of this information can be obtained from lending institutions. The balance may be gathered from discussions with investors, brokers, appraisers, and studies of sales.

The band of investments method involves multiplying the mortgage percent of property value times the mortgage constant. The mortgage constant is a percentage representing the total annual debt service (interest plus amortization of the loan). To this is added the equity percent of the property times the equity capitalization rate required by investors.

Assume that lending institutions are making loans of 75% mortgage and 25% equity with an interest rate of 11% on the mortgage for 25 years. Investors in this type of property require a 15% equity capitalization rate. The mortgage constant can be found in Column 6 of the 11% monthly Ellwood table. This is multiplied times 12 to convert it to a yearly factor ( $12 \times .00981 = .117612$  or 11.7612%).

```
75% mortgage x 11.7612% = 8.8209 %
25% equity x 15% = 3.75
Overall rate 12.5709 %
```

There are more sophisticated methods of mortgage-equity capitalization which take into account additional factors. One of these is the formulation by Ellwood which includes the ratio of mortgage to value, the interest rate and term of the mortgage, the equity yield rate, the anticipated ownership or holding period, and anticipated appreciation or depreciation. Explanation of this method is too complex for this manual. If the assessor is interested, there are books or courses available to further explore this method.

# **Residual Techniques**

Residual techniques are based on numerous assumptions and their application is only justified if the assumptions can be reasonably made. Residual techniques can be used on the physical components of the property (land and building residuals) or on the financial components of the property (mortgage and equity residuals). While residual methods are not frequently used, the equity residual technique has been proposed as a way to value certain types of subsidized housing. <sup>1</sup>

**Building Residual Technique.** The building residual technique requires the value of the land to be a known factor. The amount of net income required to earn an appropriate rate of return on the land investment plus the effective tax rate is deducted from the total net income. The remainder of the net income (residual) is divided by the building capitalization rate (which is composed of a percentage for the return on the investment plus a percentage for the recapture of the investment and the effective tax rate) to arrive at an indicated value for the building.

**Land Residual Technique.** The land residual technique requires the value of the building to be a known factor. The amount of net income required to provide both a proper return on and the recapture of the investment plus the effective tax rate is deducted from the total net income. The remainder of the net income (residual) is then divided by the land capitalization rate (which is composed of a percentage for the return on the investment plus the effective tax rate) to arrive at an indicated value for the land.

**Property Residual Technique.** This method is used when neither the building value nor the land value is known. It requires that the value of the land at the end of the projection period be discounted to a present worth value. The present worth value, or reversion, is added to the capitalized value of the income stream.

**Mortgage Residual Technique.** This method is used when the amount of available equity is the known factor and the mortgage amount or value is the unknown factor. The amount of net operating income flowing to the equity investor is deducted from the total net operating income. The remainder of the net operating income (residual) is then divided by the mortgage constant (capitalization rate) to arrive at an indicated value for the mortgage. The available equity is added to the derived mortgage amount to indicate the total property value.

**Equity Residual Technique.** This method is used when the amount of the mortgage is the known factor and the amount of equity is the unknown factor. The annual debt service (mortgage payments) is deducted from the total net operating income. The remainder of the net operating income (the residual; also known as the before tax cash flow or the annual cash throw off) is then divided by an equity capitalization rate

(also known as an equity dividend rate or cash on cash rate) to arrive at an indicated value for the equity.

<sup>&</sup>lt;sup>1</sup> Richard E. Polton, MAI, CRE, AICP with Julia LaVigne, *Valuation and Market Studies for Affordable Housing* (The Appraisal Institute, 2005).

The mortgage amount is then added to the derived equity amount to indicate the total property value. The equity portion can also be determined using a discounted cash flow model as shown in Valuation and Market Studies for Affordable Housing by Richard E. Polton, MAI, CRE, AICP with Julia LaVigne The Appraisal Institute 2005. The example below shows the equity residual approach which estimates the equity two ways: (1) capitalizing the limited dividend and (2) by discounting the limited dividend and reversion value.

A limited dividend is generally the maximum amount an owner can take out of the property's net operating income if the project is operated under the HUD Section 236, 221 (d)(3) BMIR and Rural Housing 515 programs. The limited dividend is usually a set amount and is calculated to be a 6 or 8 percent annual return on the owner's original equity.

**NOTE**: All the figures noted in the table are only for illustration purposes.

**Equity Residual Technique** 

Subject Property Net Operating Income		50,000
Less: Annual Debt Service	\$	43,500
Available Cash (Limited Dividend)	\$	6,500
Outstanding Mortgage Balance (OMB)	\$	1,000,000

**Capitalizing the Limited Dividend** 

Allowable Annual Limited Dividend	\$ 6,500
Equity Dividend Rate (Equity Capitalization Rate)	5.25%
Capitalized Equity Value	\$ 123,810
Value of Outstanding Mortgage and Equity (property	
value)	\$ 1,123,810

### Discounted Cash Flow to Value I imited Dividend and Reversion

Discounted Gash Flow to Value Elimited Dividend and Nev	51 <b>5</b> 10	<b>7</b> 11		
Allowable Annual Limited Dividend (30 yrs)	\$	6,500		
Annuity factor, 8%, 30 yrs (column #5, annual compound interest table)		11.2578		
Present Value of Limited Dividend	\$	73,176		
Reversion Value (Equity)	\$	500,000		
Lump sum factor, 8%, 30 yrs (column #4, annual compound interest		0.0994		
table)		0.0334		
Present Value of Reversion	\$	49,690		
Present Value of Limited Dividend and Reversion	\$	122,866		
Value of Outstanding Mortgage and Equity (property				
value)	\$	1,122,866		

As shown in the equity residual technique example, the capitalized value of the equity (\$123,810) is added to the outstanding mortgage balance of \$1,000,000 to derive a value for the property of \$1,123,810. As

noted previously, an equity dividend rate (equity capitalization rate) is not a yield rate (rate of return). It is often lower than a yield rate if additional return is obtained in later years.

As shown in the discounted cash flow method example, the present value of the limited dividend (\$73,176) and the present value of the equity reversion (\$49,690) are added to the outstanding mortgage balance of \$1,000,000 to derive a value for the property of \$1,122,866. In the example, the holding period is 30 years and the required return (yield rate or discount rate) is 8 percent. The equity reversion is the amount the seller would obtain when he/she sells the property in 30 years (after paying off any outstanding mortgage balance). In the example, it is assumed that there is limited reversion value because of the property's age.

#### **DISCOUNTED CASH FLOW - VARIABILITY OF INCOME STREAMS**

Most income approach techniques imply a stable income stream that is similar to other properties in the market place. However, this is not always the case. A property may experience inconsistent vacancies (as compared to the market) or other factors which may result in the fluctuation of income streams.

In a discounted cash flow analysis, the appraiser estimates the property's net operating income over a projected holding period. The holding period is based on a typical time horizon an investor plans to hold the property. In practice, the typical holding period is 10 years. However, the holding period could also be the length of the mortgage. Once estimated, each of the estimated net operating incomes is then discounted to the present using the appropriate present worth of one factor (column #5, annual compound interest table). A reversion (net sale price) at the end of the holding period is also estimated and discounted to the present. The value of the property is the sum of the discounted net operating incomes and the discounted reversion value.

For assessment purposes, the treatment of real estate taxes in a Discounted Cash Flow (DCF) methodology is similar to loading the capitalization rate in the direct capitalization approach. The assessor does not include real estate taxes in the operating statement and "loads" the discount rate with the tax rate.

Example - Assume that the assessor is valuing a property with the following estimated 5-year variable income stream. The assessor estimates that property will sell for \$75,000 at the end of this period.

The discount rate is 10 percent. The tax rate is 2.5%.

## **VARIABLE ANNUITY METHOD**

(5 Year Projected Net Income @ 10% Discount rate + 2.5% tax rate = 12.5%)

		P.W.A. of	Present
Year	Income	One Factor	Worth
1	\$20,000	.888889	\$17,778
2	\$22,000	.790123	\$17,383
3	\$24,000	.702332	\$16,856
4	\$21,000	.624295	\$13,110
5	\$21,000	.554929	\$11,654
Present value of income stream			\$ 76,780
Reversion in 5 years equals			\$ 75,000
(\$75,000 x .554929 [12.5% at 5 years])			\$ 41,620
Present value of income stream and			\$118,400
TOTAL PROPERTY VALUE			\$118,400

A more detailed discussion of the discounted cash flow method can be found in the Appraisal Institute's *The Appraisal of Real Estate*.

## **LEASE CONSIDERATIONS**

A variety of leases exist to accommodate increasing and decreasing income streams. Declining market rental forecasts result from expected declines in competitive attractiveness of the subject property, a declining market, increasing neighborhood/locational competition, or increased operating expenses. Increased market rents are based on forecasts of expanding market conditions, increasing occupancy, gains in competitive attractiveness, or decreased operating expenses.

#### **Lease Terms**

Leases vary in term and type of rental agreements. Common types of leases include:

- 1. **Flat-**Lessee pays a fixed term lease.
- 2. **Step/Percentage Increase-**Lessee pays periodic increase or decrease steps during the term of the lease. Increase or decrease may be a set dollar amount or percent.
- 3. **Percentage-**Lessee pays a portion, perhaps all of the rent based on percentages of sales during the term of the lease. A percentage increase may be based on a set amount or on a mutually accepted benchmark (such as the change in the consumer price index-CPI)
- 4. **Periodic Market Adjustment-**Lessee pays adjusted rent based upon periodic reappraisal of market conditions in accordance with the terms of lease.
- 5. **Option to Purchase-**Lessee pays rent with option or options to purchase occupied property during the term of lease.
- 6. **Base/Overage Rent-**Lessee pays a set base rent plus an overage rent. Overage rent is estimated based on the percentage, or graduated percentage, payable on sales that exceed a specified level or breakpoint.
- 7. **Sale-leaseback-**Where the owner sells the property and then leases the property back as a tenant from the new owner.
- 8. **Gross-**Lessor pays all operating expenses.
- 9. **Modified Gross-**Lessee pays increases in certain operating expenses over the base year (also known as an expense stop).
- 10. **Net-**Lessee pays utilities.
- 11. **Double Net-**Lessee pays utilities, property taxes and insurance.
- 12. **Triple Net-**Lessee pays all operating expenses (utilities, property taxes, insurance and maintenance).

**Note**: the meaning of these terms may vary in different parts of the state. The appraiser should verify the actual terms of each lease.

## **Leased Area Analysis**

How a tenant's leased space is defined can also vary from lease to lease. Some leased spaces include a portion of the common areas; others only include the specific area the tenant occupies. It is important to understand the different terms as they relate to define leased space.

- 1. **Gross Area-**is measured from outside wall to outside wall. Balconies may sometimes be included in this figure.
- 2. **Usable Area-**is generally the area occupied exclusively by individual tenants. Public areas such as bathrooms and lobbies are not included.
- 3. **Rentable Area-**typically includes useable area plus bathrooms, lobbies, janitor's closets and public corridors but excludes stairs, elevators and airshafts.

Sales of income producing property should be evaluated as they occur. This procedure produces market data which can then be used to value other property. This process is particularly useful for market verification of net income cash flow.

Net income cash flow should be adjusted annually on income producing properties. When incomeproducing property is evaluated, consider the type of lease and current market conditions before applying the capitalization method. The capitalization method selected should be most reflective of market value on the date of assessment.

## RECONCILIATION OF THE THREE APPROACHES

Reconciliation is the process by which the appraiser evaluates and selects from the alternative approaches to value. Keep in mind that the three approaches to value are designed to be economically "independent." That is, the foundation for each reflects independent method and data. For the sales comparison approach, it's sales data. For the cost approach, it's cost of construction material, cost of labor, soft costs, and depreciation data. For the income approach, it's rental and financial data.

The appraiser should *consider* all three approaches when estimating the value of a property. However, all three approaches may not be developed in an appraisal because a sufficient amount of data may not be available or, due to the specific property characteristics, the approach may be considered less reliable in estimating market value. If more than one approach is developed in the appraisal, the individual value estimates must be reconciled into one final value estimate for the property.

Given the data used and the type of property appraised, the appraiser must consider how well each method employed estimates the market value of the property. For instance, if the probable buyer of a given property relies primarily on the income approach for their investment decisions, then the income approach should be given the primary emphasis when estimating the value of the subject property. On the other hand, if the probable buyer's investment decision is based on more factors than just the income potential of the property (i.e., size and quality of the labor force, amount of promised city funding, cost and availability of utilities, tax credits), the income approach may be less reliable in estimating market value.

How does the appraiser determine which approach or approaches are most reliable? The best guidance that can be offered is to review market activity for the subject and determine the attributes by which the *market* uses to evaluate alternative real estate decisions. Generally, the greatest weight should be placed on the approach for which the greatest amount of reliable and appropriate data is available that will yield the highest degree of confidence.

The final value estimate may be the value estimate derived from one of the approaches or may be a careful reconciliation of the applicable approaches.

## **VALUATION OF SPECIFIC COMMERCIAL PROPERTIES**

The following section is intended to give the assessor some general information on the valuation of specific commercial properties. It is impossible to cover all of the elements that affect each type of commercial property. Thus, this section is intended as a place of beginning for the assessor in valuing commercial property. There are other books and texts that discuss the valuation of these types of properties in more detail.

Figure 9-7, Commercial Income and Expense Questionnaire and Figure 9-8, Lease Questionnaire, are examples of forms which could be used to collect income and expense information. Although these forms are not Department of Revenue prescribed under section 70.09(3) they may be modified and used to obtain local information. As stated in s. 70.47 (7) (af), Stats., income and expense information obtained for an assessment objection shall remain confidential, with limited exceptions.

#### **RETAIL STORES**

Retail stores include stores such as bookstores, men's and women's apparel shops, and other specialty stores. Restaurants, taverns, laundromats, and service enterprises are also included. This category ranges from the small downtown store with offices or apartments above to the large department store. The sales comparison approach is often used to value smaller retail stores. Because smaller retail stores may be easily adapted to other retail uses, sales of these stores can be used as comparable sales in applying the sales comparison approach. For the larger stores and those smaller stores for which there are no comparable sales, the assessor should use the income and/or cost approaches.

The location for a retail store is of extreme importance. National firms do extensive market studies to determine the exact location of their retail outlets. Even the side of the street on which the property is located can have an effect on value. A property location next to a large department store will be worth more than a location across the street that does not have a great drawing power next door. Retail property should be easily reached by the customer. Property located on a street with poor access will not be as desirable as one located on a well-traveled street. Also, the store should be located where customers live. For example, a "convenience" food store will do best when located in a residential neighborhood.

The second most important consideration would probably be parking. The availability and cost of parking has a big influence on the actions of the retail shopper. The high cost and inadequate amount of downtown parking combined with congested traffic has been a major reason for increased growth of suburban shopping centers with acres of free parking.

## **SHOPPING CENTERS**

A shopping center is a complementary group of stores united through one architectural style with sufficient off-street parking for the shoppers' needs. The stores located in the center are selected by a plan to provide for the shoppers' daily needs. There are four distinct advantages to the shopping center:

- 1. The large number and wide variety of stores attract customers.
- 2. All of the shopping needs can be handled at one location.
- 3. Parking is much easier than downtown.
- 4. Malls provide shelter while shopping.

In addition, the shopping centers are closer for those who live in the suburbs.

Shopping centers can range in size from a small neighborhood center to a large regional shopping center. A neighborhood shopping center is typically comprised of a supermarket and a few specialty stores, whereas a regional shopping center generally contains one or more major department stores and a wide variety of specialty stores that provide the shopper with a range of choices equivalent to, or greater than a downtown shopping district.

In valuing the shopping center there are a number of questions that the assessor should ask: Is demand sufficient to support the shopping center? How is the center affected by present competition? What affect will the shopping center have on nearby shopping areas and the downtown district? When answering these questions the assessor will have a picture of the effect of the shopping center on supply and demand in the area.

#### **OFFICE BUILDINGS**

When valuing office buildings, the assessor should be aware of the trends of business development and industrial activities in the municipality. This can provide an indication of how much office space is needed. The assessor then makes a study of how much space is available, what the rental rates are, the percentage of vacancies, and the type and quality of tenants in the various types of office buildings. Often, office buildings can be classified as Class A, B or C for investment purposes. Investment classification will depend on property amenities, location, type of tenant, lease rates, property size, etc. The type of classification should not be confused with quality of construction classification.

The assessor should analyze the subject office building with a number of criteria in mind: How much of the gross floor area is actually rentable and how much is used for lobbies, corridors, stairways, elevators, and other non-rentable uses? Is the mechanical equipment in good shape? Is there adequate heating and air conditioning? How does this building compare with other offices in the area? There should also be adequate parking, public transportation, restaurants, and stores for tenants.

After analyzing all of the information, the assessor should be able to arrive at a fair market rent, a correct expense estimate, and an appropriate capitalization rate in order to estimate the property's fair market value.

The cost approach can be used in estimating market value. However, it should be noted that in an office building, especially a corporate headquarters, items may be built into the building that are of a higher quality than the average buyer would demand and this should be considered in the analysis of functional obsolescence.

#### **APARTMENTS**

When valuing apartment buildings, the assessor must analyze the neighborhood, considering the following factors:

- 1. Is adequate public transportation available?
- 2. What is the quality and availability of public utilities and police and fire protection?
- 3. Are there sufficient civic, social, and commercial facilities (schools, theaters, and shopping) in the area?
- 4. Will zoning permit the use as an apartment?

- 5. How attractive is the neighborhood in the eyes of the public?
- 6. What is the income level of residents in the area?
- 7. Who is the typical tenant for the project?

In addition the assessor should make a study of each individual property with regard to:

- 1. **Layout-**Is the floor plan adequate? Are there enough closets? Are common facilities such as laundromats easily accessible?
- 2. **Mechanical**-Are heating, plumbing, and air conditioning well maintained? Do these services provide adequate comfort to the tenants?
- 3. **Management-**Are repairs made in a timely manner? Is an attractive appearance maintained? Is snow shoveled and grass mowed, are hallways clean, and is garbage picked up frequently?
- 4. **Amenities-**Are tenants provided with safety and quiet enjoyment of the premises? What recreational facilities are provided with the property? How close is it to public transportation? Is the property in harmony with the rest of the neighborhood?

Often smaller apartments are valued through use of a Gross Rent Multiplier (GRM). Using this method, the assessor compares the subject with other properties that have sold to arrive at a market rent and an appropriate GRM for the property. The income approach may also be applied by arriving at a net income and capitalizing it into an estimate of market value.

The direct sales comparison approach may also be used in the valuation of apartment buildings. Using this method, market values are derived from a study of similar properties recently sold. The assessor estimates the market value of each type of apartment sold (i.e., efficiency, one bedroom, two bedroom, etc.), adjusts those values to arrive at a total value for the subject apartments, and then adds or subtracts for any overall adjustments, such as the lack or presence of a swimming pool. Because each property differs based on location; the number of efficiencies, one and two-bedroom apartments; the size of the rooms; the layout and condition of the building; and many other factors, numerous adjustments are often necessary, requiring careful examination and interpretation of the market data.

The cost approach can also be used to provide an estimate of market value. The main problem in using this approach, as is usually the case, is arriving at the estimate of depreciation. In newer apartments there should be little physical, functional, or economic depreciation and thus the cost approach may aid the

assessor in arriving at a market value estimate. With older apartments; however, it is difficult to estimate functional obsolescence and there is the additional problem of trying to estimate the value added to a property as a result of remodeling.

## BED AND BREAKFAST ESTABLISHMENTS

Generally, a bed and breakfast establishment offers overnight accommodations and breakfast in the morning in a structure that also serves as the proprietor's personal residence.

There is no question that the structure itself is taxable. There is no exemption for land and buildings used for this purpose. Household furniture, equipment, and furnishings are exempt under Section 70.111(1) Wis. Stats., only if such items are kept for personal use by the owner.

As a result, any furniture, equipment, and furnishings used in, or intended to be used in, furnishing overnight accommodations and breakfast to the public for a fee is considered taxable. Furniture, equipment, and furnishings used in this manner are not "kept for personal use by the owner."

All furniture, equipment, and furnishings located in other areas of the residence are presumed to be kept for personal use by the owner and are exempt. This is true even if bed and breakfast fee-paying guests are shown other areas of the residence or if they occasionally visit those areas. Only furniture, equipment, and furnishings located in areas used to provide the goods and services for which a fee is charged is considered taxable.

Establishments that represent to the public that bed and breakfast accommodations are available for a fee for any part of a year are considered to be using the involved personal property for something other than personal use and as a result that property is taxable. Advertising through the media, word-of-mouth, or any other similar activity intended to make the public aware of the available service (such as a yard sign) are considered representation of intent.

This policy is not intended to apply to the occasional renting of a bedroom during a special or unusual event that has created a shortage of available public accommodation in the immediate area.

A list of licensed bed and breakfast establishments in your municipality can be obtained by contacting the Food Safety & Recreational Licensing Section in the Division of Public Health, Department of Health & Family Services, at 608-266-2835.

## **HOTELS AND MOTELS**

These properties are mainly engaged in the sale of rooms, food, and beverage. Hotels and motels are unique in that rooms are usually rented by the day or week. There is very little long-term rental. If a room is not sold for a day, that income is lost forever, whereas in a retail store, inventory can be sold tomorrow. The hotels and motels either close down or operate at a reduced capacity during the off-season. This is especially true of resort type properties where the trade is seasonal. Hotels can vary in amenities and services. Full service hotels may have fitness centers, restaurants, taverns and meeting rooms while limited service hotels may have no additional amenities.

These properties are extremely sensitive to changes in the economy. For example, if the state of the economy would decline and people could not afford vacation trips the value of resort hotels and motels could be seriously affected. Also, an increase in winter sports activities can turn areas that are dormant into year-round enterprises with a higher value.

The use of the income approach for the valuation of hotels and motels is similar to its use for other types of properties in that the expenses are subtracted from the income to arrive at a net income figure which is capitalized into a market value estimate. Hotels may have additional expenses such as franchise fees that other types of properties do not have. The assessor may run into a problem in that the amount of income is substantially affected by the quality of management. Excellent management will often produce a higher return than average; while poor management produces a lower return. The assessor should be careful to make sure that only the real estate is being valued and not the quality of management or goodwill. The comparable sales approach is difficult to apply to the valuation of this type of property because individual properties may differ greatly in services, reputation, age, and location all of which can affect value. The

Wisconsin Property Assessment Manual

Chapter 9 Commercial Valuation

cost approach can be used to estimate value but the assessor must be aware of the obsolete materials and styles used in construction of older hotels. Also, when dealing with chain motels often the same plans are used and thus the actual construction costs do not reflect an appropriate amount for architect's fees and possibly overhead and profit.

#### FEDERALLY SUBSIDIZED HOUSING

## What is Federally Subsidized Housing?

Federally Subsidized Housing is sponsored by the Federal government to provide assistance to low and moderate income families or the elderly. The federal sponsors include the Department of Housing and Urban Development (HUD), the Rural Housing Service (RHS), and the Internal Revenue Service (IRS). The Wisconsin Housing and Economic Development Authority (WHEDA) administers the IRS programs in Wisconsin.

The HUD programs are primarily for urban areas, whereas the RHS programs are primarily for rural areas. The need for housing determines the location of WHEDA programs (called Section 42 IRS Income Tax Credits).

## What are the Classifications of Federally Subsidized Housing programs?

The different types of programs are commonly classified by the federal legislative numbers as follows:

Section 8	Rental Subsidy
Section 42	Income Tax Credits
Section 220	Mortgage Insurance
Section 221 (d)(3)	Market Interest Rate
Section 221 (d)(3)	Below Market Interest Rate (BMIR)
Section 221 (d)(4)	Mortgage Insurance
Section 223 (f)	Mortgage Insurance
Section 231	Mortgage Insurance
Section 236	Mortgage Interest Reduction
Section 515	Rural Housing Service Rental Assistance

# What are the Types of Federally Subsidized Housing Assistance?

Each program provides at least one of the four primary types of assistance:

## 1. Mortgage Insurance

HUD insures mortgages made by private lending institutions to help finance construction or to help finance rehabilitation projects for low-income families and the elderly.

## 2. Mortgage Interest Reduction

HUD allows a developer to obtain a mortgage with an interest rate as low as 1% to encourage increased rental housing for low-income families and the elderly. Most mortgage interest reduction programs also have a limited dividend which restricts the amount the property owner can receive as a return on his/her original investment. The Wisconsin Court of Appeals District IV decision of Appeal No. 03-1857, *Mineral Point Valley Limited Partnership v. City of Mineral Point Board of Review*, dated July 15, 2004,

concluded in paragraph 13 that "Based on the result in City of Bloomer, we conclude that a capitalization

Wisconsin Property Assessment Manual

Chapter 9 Commercial Valuation

rate based on a subsidized interest rate is impermissible, and that a market rate must be used, together with "all the other factors influencing value, to produce the fair value of the partnership's real estate."

#### 3. Income Tax Credits

Income tax credits reduce the federal tax liability for public or private investors in exchange for their participation in the equity of low-income rental housing. The 1999 Wisconsin Budget Bill amended section 70.32(1g), Wis. Stats., to read "Beginning with the property tax assessments as of January 1, 2000, the assessor may not consider the effect on the value of the property of any federal income tax credit that is extended to the property owner under section 42 of the Internal Revenue Code."

#### 4. Rental Subsidies

HUD subsidizes the rent for low-income families and the elderly by making up the difference between what a low-income household can afford and the fair market rent for an adequate housing unit.

Because many programs have a mix of different types of assistance, this list is not mutually exclusive.

## **Changes in Federally Subsidized Housing Programs**

The number of subsidy programs available and the rules which govern them are constantly changing. Some subsidized housing programs have been discontinued and replaced with new programs. The rules and regulations of these programs can also change over time.

It is important for the assessor to be aware of the current regulations and past program changes when estimating the value of a subsidized housing project. The assessor must also understand the likelihood of future program changes and their impact on property value. Certain types of program changes may add additional risk to the project or may change rental income in the future. Also, sales of federally subsidized housing projects prior to certain program changes may not be reflective of current conditions. On occasion, sales of these projects are initiated by the program changes and may not be valid market value sales. Examples of two subsidized housing program changes are outlined below.

## Low Income Housing Preservation and Resident Home Ownership Act (LIHPRHA)

The Low Income Housing Preservation and Resident Home Ownership Act (LIHPRHA) was enacted in the early 1990's to prevent the prepayment of federally subsidized mortgages and the subsequent displacement of low-income tenants.

Many property owners built low-income housing in the 1970's using low-interest mortgages through either Section 236 or Section 221(d)(3) of the National Housing Act. These mortgages allowed the property owner to prepay the mortgage after 20 years and convert the project into market rate housing. LIHPRHA was enacted to try to prevent the prepayment of these mortgages. One of the consequences of LIHPRHA was the resulting sale of many low-income properties. Because of the many regulations relating to the Act, these sales should not be considered market value transactions.

#### Mark to Market

The Mark to Market initiative (also know as the Section 8 Renewal and Restructuring program) attempts to address chronic structural problems in the Section 8 projected-based assistance program. One of the likely outcomes of this rule is the reduction of the Section 8 rental rates previously received by certain low-

income housing projects that have project-based contracts Housing Assistance Payment contracts (HAP contracts). The reduction of Section 8 rents may cause the project to be no longer economically viable. If

this is the case, the projects may be eligible for mortgage restructuring.

## What are the Common Wisconsin Federally Subsidized Housing Programs?

## Section 42 Tax Credits<sup>2</sup>

Section 42 income tax credits (regulated by the IRS) is a dollar-for-dollar reduction in federal tax liability for investors in exchange for equity participation in low-income rental housing. The tax credits can be used for new construction, acquisition, or possibly the rehabilitation of low-income rental housing. The number of qualified low-income units that meet federal rent and income targeting requirements determine the amount of credit allocated. In Wisconsin, WHEDA administers Section 42 tax credits. These credits come with many restrictions. For example, many units must be set aside for low-income tenants. In addition, the tax credits are claimed on the federal tax return only during the first 10 years of the project. Also, the tax credits are either 9% or 4% per year of the "qualified basis" depending on the type of project and financing arrangements. The qualified basis is the eligible basis times the portion of available low-income units.

While the tax credits are claimed over a 10 year period, the Internal Revenue Service (IRS) requires a minimum compliance period of 15 years. In addition, the state housing authority may require the owner to enter into a Land Use Restriction Agreement (LURA) that requires the owner to maintain the project for 30 years with a minimum percentage of rent-restricted units for income-qualified tenants. Wisconsin's housing authority, WHEDA, now requires all Section 42 project owners to enter into a 30 year LURA. However a LURA was not always required in the past, so there may be some projects that do not have one.

A limited partnership is the typical ownership arrangement for Section 42 tax credit projects. The general partner is often the developer of the project and the limited partners most often invest in the property for the tax credits. The return on investment for the limited partners primarily comes from the tax credits and other tax-related benefits (losses). They usually do not obtain much of their return from the annual cash flow of the property or from any reversion value (value upon subsequent sale). The general partner often is compensated from development fees (from building the project). The general partner may also receive income from managing the property.

Section 42 projects usually cost more to build than physically similar market rate properties. However their net operating income is usually lower than physically similar market rate properties. Therefore the property can not support as much debt. The construction of these projects is made feasible by the amount of equity generated by the sale of the tax credits. So based on the cost to construct (not value), Section 42 projects usually have a larger percentage of equity to debt than market-rate properties.

There are various risk factors related to Section 42 projects. In some markets, the pool of qualified tenants is shallow due to household income restrictions. Tenants must have low enough income to qualify to rent a unit while at the same time have high enough incomes to be able to pay the rent.

For more information concerning Section 42 tax credits, contact WHEDA (Wisconsin Housing and Economic Development Authority). The agency's contact information is at the end of this chapter.

A recent law change precludes assessors from considering the effect IRS Section 42 low income housing

tax credits may have on the total value of a Section 42 property. "Beginning with the property tax assessments as of January 1, 2000, the assessor may not consider the effect on the value of the property of any federal income tax credit that is extended to the property owner under section 42 of the Internal Revenue Code." (Section 70.32(1g), Wis. Stats. As amended by 1999 Act 9).

9-40 Revised 12/08

<sup>&</sup>lt;sup>2</sup> The book Valuation and Market Studies for Affordable Housing, by Richard E. Polton, MAI, CRE, AICP with Julia Lavigne, 2005, the Appraisal Institute provides a good background on the Section 42 program and other affordable housing programs. The text provides a useful framework to consider the valuation of these types of properties

## Section 221(d)(3) Market Interest Rate

Section 221(d)(3) provides for mortgage insurance for private 40-year mortgage loans to finance new or rehabilitated rental apartment complexes containing five or more units. A profit-motivated owner could not, without HUD consent, fully prepay a mortgage loan insured under this program for the first 20 years of the loan.

## Section 221 (d)(3) Below Market Interest Rate (BMIR)

This early HUD program insured and subsidized 40-year mortgages with below market interest rates as low as 3%. Eligible tenants have incomes below 95% of the median for the area. At their inception, projects were required to remain affordable to eligible tenants for at least 20 years. The program also limited the available dividend to 6% of the original equity. The Section 236 program replaced the BMIR program. Section 221(d)(4).

This program provided federal insurance of privately financed market rate mortgages for new or rehabilitated rental projects with five or more housing units. This program does not have income limits for tenants. Mortgages up to 90% of the FHA-approved replacement cost may be insured under this program.

Under most circumstances, a potential buyer of a Section 221 (d) (3) Below Market Interest rate project must continue to keep the project affordable. They must assume the existing mortgage and the limitations on the amount of equity return allowed (limited dividend). This limitation on the annual equity dividend limits the amount the potential buyer would pay for the property (and therefore its value). In determining the purchase price, the potential buyer would likely consider the amount of the annual equity return and the amount of the outstanding mortgage balance.

#### Section 236

Section 236 is a HUD interest reduction program. The 1% subsidized interest rate used to develop and build the project came with the condition that the developer would reduce the rents and pass the savings to the tenants. A tenant's income must be 80% or less of the area median income to be eligible. The mortgage interest rate varies between 1% and 7.5% with a limited dividend of 6% of the original equity investment. In 1974, Section 236 ended and Section 8 became the chief program.

Under most circumstances, a potential buyer of a Section 236 project must continue to keep the project affordable. They must assume the existing mortgage and the limitations on the amount of equity return allowed (limited dividend). This limitation on the annual equity dividend limits the amount the potential buyer would pay for the property (and therefore its value). In determining the purchase price, the potential buyer would likely consider the amount of the annual equity return and the amount of the outstanding mortgage balance.

#### Section 8

The Section 8 program provides rent subsidies to project owners for qualified low-income tenants. To be eligible for subsidies, low or very low-income families at the time of their initial occupancy must rent the project units. Families whose incomes do not exceed 80% of the median income in the area are defined as low-income; very low-income families do not exceed 50% of the median income. Tenants must pay a set percentage of their income as rent. The percentage varies by family size and income level. From 1974 through 1979 during the initial Section 8 program, projects had unrestricted cash flow; after 1979, projects had imposed dividend restrictions. Project owners receive a rental subsidy payment under a Housing Assistance Payment Contract (HAP Contract) that range from 15 to 40 years.

There are project-based Section 8 subsidies and tenant-based Section 8 subsidies. Project-based subsidies are "attached" to the building and should therefore be considered when estimating the value of the housing project. Tenant based subsides (Section 8 vouchers and certificates) are "attached" to the tenant and can therefore be taken from one housing project to another. It is not appropriate to consider tenant-based subsidies when estimating the value of the housing project.

#### Section 515

Section 515 of the 1949 Housing Act authorizes FmHA (now known as RHS) to provide for direct mortgage loans for rural rental housing. Amounts up to 95% of housing development costs enclose these loans. After construction of the project, RHS may provide a limited distribution owner with mortgage interest subsidies. Tenants may pay lower rents. The dividends are limited to a maximum annual return of 8% per annum on a cumulative basis on the 5% equity contribution.

Under most circumstances, a potential buyer of a Section 515 project must continue to keep the project affordable. They must assume the existing mortgage and the limitations on the amount of equity return allowed (limited dividend). This limitation on the annual equity dividend limits the amount the potential buyer would pay for the property (and therefore its value). In determining the purchase price, the potential buyer would likely consider the amount of the annual equity return and the amount of the outstanding mortgage balance.

## What are the Steps when Assessing Federally Subsidized Properties?

Subsidized housing properties operate differently than conventional (market-rate) properties. They have specific operational constraints (regulations) and risk factors that are different from a market rate property. They should be considered as a separate market and distinct from conventional (market level) projects.

The following are guidelines for valuing these types of properties:

- 1. Determine the program that regulates the property.
- 2. Learn the terms and conditions of the particular program by asking the property owner for the following documents:
- a. The regulatory agreement
- b. The original mortgage document
- c. The federal "profit and loss" form

NOTE: A list of sources for the different types of programs is included at the end of this section.

3. Identify the primary ownership interests that may exist:

## a. Limited-partnership

An investment partnership in which at least one partner (the general partner or partners) is liable beyond the amount invested and at least one partner's liability is limited.

## b. Nonprofit

An organization that neither pays any dividends to its members nor are any pecuniary profits intended to be paid to its members.

## c. Public agency

A service-orientated organization authorized by legislative decree to act for others.

- 4. Determine the assessable interest by examining the following:
- a. Ownership Types

If a limited-partnership owns property, the property is likely to be <u>assessable</u>. The purpose of limited-partnership ownership is to insulate a tax-credit investor from limited personal liability on a loan when low-income housing tax rates are part of the financing structure. In addition, the limited-partnership objective is to maximize losses and tax credits and not to obtain cash flow or long term appreciation.

*If a nonprofit organization or a public agency owns property, the property is likely to be <u>exempt</u>. Review Statute 70.11(4) to understand when the exemption applies.* 

## b. Wisconsin Statutes

Chapter 70 provides guidance for figuring out the assessable interest of property. Statute 70.32(1) says that real property shall be assessed "from actual view or from the best information that the assessor can practicably obtain, at the full value which could ordinarily be obtained therefore at private sale."

The 1999 Wisconsin Budget Bill amended section 70.32(1g), Wis. Stats., to read "Beginning with the property tax assessments as of January 1, 2000, the assessor may not consider the effect on the value of the property of any federal income tax credit that is extended to the property owner under section 42 of the Internal Revenue Code."

#### c. Case Law

The Metropolitan Holding Court Case decided how assessors are to deal with government restrictions on property. The Wisconsin Supreme Court directed the assessor to "assess Layton Garden [subject property] using the capitalization of income approach based on actual income and expenses." The Court said, "In using estimated market rents and expenses, the city assessor essentially pretended that Layton Garden was not hindered by the HUD restrictions. . . . Layton Garden was, however, hindered by the HUD restrictions and it is undisputed that the HUD restrictions precluded Metropolitan from charging market rents."

The Wisconsin Court of Appeals District IV decision of Appeal No. 03-1857, *Mineral Point Valley Limited Partnership v. City of Mineral Point Board of Review*, dated July 15, 2004, concluded in paragraph 13 that "Based on the result in *City of Bloomer*, we conclude that a capitalization rate based on

Wisconsin Property Assessment Manual

Chapter 9 Commercial Valuation

a subsidized interest rate is impermissible, and that a market rate must be used, together with "all the other factors influencing value, to produce the fair value of the partnership's real estate.

5. Determine the Highest and Best Use of Fee Simple Property.

As previously defined in this *Manual*, fee simple means the owner possesses all the rights an individual can have in property. Fee simple is the fullest form of private ownership. Statute 70.32 says that an assessor should value real property "at the full value which could ordinarily be obtained therefore at private sale." However in the Metropolitan case, the Supreme Court said the federal government (HUD) has restricted the rights of the subsidized property. Therefore, not all the rights are assessable and it is possible that these restrictions may prohibit alternate uses for the subsidized property.

Determining the Highest and Best Use of property requires consideration and analysis of EACH of the following steps:

## a. PHYSICAL FACTORS

The assessor must evaluate the possible physical uses for the property site by considering location, size, frontage, width, depth, shape, topography, soil conditions, and existing site improvements to name a few.

## b. ECONOMIC FACTORS

The assessor must evaluate the possible feasible uses that may affect a net return to the property site owner. In addition, the assessor must consider the prices of comparable sites in the area, the level of assessment, taxes, special assessments, and the cost of services in the area.

## c. SOCIAL FACTORS

The assessor must evaluate population trends, family sizes, education trends, crime rates and age distributions.

## d. LEGAL/GOVERNMENTAL FACTORS

The assessor must evaluate the effect current zoning and local ordinances have on the property site including municipal services, tax and assessment policies, liens, interests held, **title data such as deed restrictions**, **etc.** The assessor should be aware of the legality of certain deed restrictions.

- 6. Determine the Proper Method for Valuation of Federally Subsidized Housing.
- 1. The assessor should consider all three approaches to value when assessing federally subsidized properties. Review the guidelines found in Section 70.32 Wis. Stats. regarding the use of sales and other factors in determining market value.

## a. Sales Comparison Approach

Review the guidelines found in Statute 70.32 regarding the use of sales in determining market value and consider the following:

- 1) Recent arm's-length sales of the property to be assessed
- 2) Recent arm's-length sales of reasonably comparable property
- 3) All factors affecting the value of the property

Wisconsin Statute 70.32 (1) states: Real property shall be valued by the assessor in the manner specified in

#### Wisconsin Property Assessment Manual

#### Chapter 9 Commercial Valuation

the Wisconsin property assessment manual provided under s. 73.03 (2a) from actual view or from the best information that the assessor can practicably obtain, at the full value which could ordinarily be obtained therefore at private sale. In determining the value, the assessor shall consider recent arm's-length sales of the property to be assessed if according to professionally acceptable appraisal practices those sales conform to recent arm's-length sales of reasonably comparable property; recent arm's-length sales of reasonable comparable property; and all factors that, according to professionally acceptable appraisal practices, affect the value of the property to be assessed.

To be considered comparable, the recent arm's-length sales should have restrictions similar to the subject property. The assessor may have to perform a statewide search to find comparable sales. Sales data should always be confirmed by reliable sources. Information may be obtained by viewing website data and by calling other assessors who have similar subsidized housing in their jurisdictions.

## b. *Cost Approach*

The effect of federally subsidized housing restrictions would most likely be considered as economic obsolescence when using the cost approach. Also, be aware that construction costs for subsidized housing tend to be higher because of overhead costs. For example, extra construction fees and legal expenses are just some of the overhead costs to be expected when valuing subsidized housing. Due to the difficulty in estimating external obsolescence, the Cost Approach is the least reliable valuation method.

## c. Income Approach

The income approach may be the most useful method for valuing subsidized housing due to the conditions of the agreement and the limited availability of data. Several methods of valuation can be used including equity residual technique, mortgage-equity capitalization and discounted cash flow. Any income approach used must consider all the impacts of the subsidy program. This includes changes in rent levels and restrictions on equity return from a limited dividend.

Capitalization rates from the marketplace are usually derived from the sale of market-rate projects. Therefore they do not reflect the unique characteristics of subsidized housing. In some cases there can be more risk in subsidized housing, in other cases there is less. Rent levels are often regulated and annual increases may be difficult to obtain. In many cases the proportion of debt to equity is different in subsidized projects than in market rate projects. With some types of projects the amount of annual equity return is limited (called a limited dividend). While in other types of projects the equity investors primarily look to other sources beyond the cash flow of the property for their required return on investment.

If an equity residual technique is used in assessing, the amount of the outstanding mortgage balance and the amount and duration of the annual limited equity dividend must be found. To determine the value of the equity, the assessor can discount (present value) the annual limited equity dividend and any reversion value (value upon subsequent sale) by an appropriate discount rate. The discount rate used should reflect the risk inherent in the investment. The present value of the equity is then added to the outstanding mortgage balance to obtain a value. This method assumes that the property can not support any more additional debt and the current mortgage can not be re-amortized. If the property could support more debt (through a second mortgage or re-amortizing the existing debt) this method could undervalue the property.

If the mortgage-equity method is used in assessing a Section 42 housing project, the assessor should determine if the current mortgage can be assumed. If the current mortgage can be or must be assumed, then the existing mortgage terms should be incorporated into the capitalization rate (reflected in the

mortgage constant). If a new mortgage would be obtained at purchase, then the prevailing mortgage rates and terms would be used. As stated previously, equity investors usually do not expect much of their return

Wisconsin Property Assessment Manual Chapter 9 Commercial Valuation to come from the property's cash flow (their return comes from the tax credits). Therefore the equity capitalization rate could be quite low.

If the mortgage-equity method (band of investment) is used in assessing a Rural Housing Section 515 project with a subsidized mortgage interest rate, construct the capitalization rate from the current mortgage terms and conditions (reflected in the mortgage constant) and the required equity capitalization rate. This band of investment capitalization rate should be applied to the stabilized net operating income of the property. The assessor must also consider any equity return limitations. The assessor should be aware that the recent Court of Appeals decision does not allow the 1% interest rate attached to a Section 515 project to be used as the mortgage interest rate in the capitalization rate. This court case indicates, however, that all other factors influencing value must be considered.

If the discounted cash flow method is used, consider the following:

- 1) The present value of the net operating income
- 2) The present worth of the reversion

<u>NOTE</u>: The following should be included despite the method used: project rents and expenses, mortgage terms and conditions, expected yield rates, and any equity return limitations.

#### **Sources for Additional Information:**

Wisconsin Housing and Economic Development Authority (WHEDA)

1 South Pinckney
P.O. Box 1728

Madison, WI 53701-1728

1-800-33-HOUSE
(Madison) 608-266-7367

<a href="http://www.wheda.com/">http://www.wheda.com/</a> For Section 42 tax credit information follow the link: Multifamily professionals on the WHEDA home page

United States Department of Housing and Urban Development (HUD) Henry S. Reuss Federal Plaza 310 West Wisconsin Avenue Suite 1380 Milwaukee, WI 53203 414-297-1059

Rural Housing Service (RHS) 4949 Kirschling Court Stevens Point, WI 54481 715-345-7600

#### **GOLF COURSES**

Valuation of golf courses offers the same challenge as other commercial properties: gathering enough information to appropriately determine the market value of the property. The following characteristics have bearing on the value of the golf course and should be ascertained by the assessor as part of the assessment process. Types of courses include regulation, executive and par-three. Courses are laid out within a core area of land, along a straight corridor, in a loop or figure-eight pattern anchored by the clubhouse. Courses are municipal, daily fee or private operations run with profit or non-profit motivations. Golf courses can include clubhouses, pro shops, driving ranges, restaurants, swimming pools, and other fitness facilities. The course may be a stand-alone operation, associated with a resort, or focal point for residential or condominium development.

All three approaches to value can be available in the valuation of a golf course. The land is valued as if vacant and available for its highest and best use. Possible uses include agricultural, residential or continuing use as a golf course. The feasibility of converting to another use must be examined in light of zoning restrictions, physical and financial limitations, and covenants enacted as part of a development project.

## **Cost Approach**

Some national cost manuals include schedules for golf course construction. Costs are usually allocated on a per hole basis and include the preparation of greens, tees, fairways, cart paths, irrigation and drainage systems. Application of the costs requires the assessor to determine the amount and quality of construction that took place on the course. Did the natural terrain minimize the need for extensive grading? Are playing areas constructed to national association standards or are the tees, for example, merely more closely mowed areas of the course? Is there a sufficient water supply available to maintain the course?

Additional land improvements could include paved parking areas, lighting, bridges over creeks or ditches, and fencing. Improvements can include a clubhouse, maintenance and storage buildings, and on-course shelters. Equipment used in the operation and maintenance of the golf course is included as part of the personalty. Furniture and fixtures used in the operation of the clubhouse, pro shop, restaurants and bars are also included in the personalty. Appropriate depreciation is applied to derive a final cost approach value estimate.

## **Sales Comparison Approach**

Use of the sales comparison approach can be limited in golf course valuation by the small number of sales occurring in the market. Additionally, most courses are unique in their combination of course layout, buildings and other facilities making comparison between courses very difficult. A value estimate derived merely on a price per hole comparison, for example, is unlikely to be appropriate.

Adaptations of a gross income multiplier based on total revenue and golf revenue have been suggested as more appropriate methods of comparison. The relationship of sale price to income produced is used as a means of comparison between courses. Accurate data regarding the amount and sources of the revenue is essential in use of these multipliers. The golf revenue multiplier should be derived only from golf related activities like greens fees, cart rentals, driving range fees and memberships. The price per round divided by the average greens fee, a greens fee multiplier, has also been mentioned as a potential unit of comparison between golf courses. Again, accurate data must be gathered for weekday versus weekend

<sup>&</sup>lt;sup>1</sup> Gimmy, Arthur E., MAI and Benson, Martin E., MAI, Golf Courses and Country Clubs, A Guide to Appraisal, Market Analysis, Development, and Financing, Chapter 9, Appraisal Institute, 1992.

<sup>&</sup>lt;sup>2</sup> Lawrence A. Hirsh, MAI "Golf Courses-Valuation and Evaluation," *The Appraisal Journal*, January 1991, pages 38-47.

rates, senior and junior rates, member versus non-member rates. The unavailability of income information would be detrimental to applying any one of these multipliers as a method of comparison for golf courses.

## **Income Approach**

The income producing capability of a golf course is usually a strong determinant of its market value. Therefore, the use of the income approach is appropriate. An existing golf course can be valued by direct capitalization of its annual income if that income stream is stable. New courses or courses with unstable income streams may be valued by discounted cash flow analysis.

Obtaining income information for the subject course and comparable golf courses is the challenge to the assessor. Club officials, course managers, and operating statements are sources to pursue. National golf associations and industry publications may offer national statistics on normal operating expenses and income. Revenues to use in an income approach analysis include greens fees, course memberships (ones that do not involve ownership interest), cart rentals, locker and equipment rentals, pro shop sales, driving range fees, and food and beverage sales. Course memberships that include ownership interest and any one-time initiation fees should not be capitalized. Application of the income approach to a golf course should follow the same methods used for other commercial properties.

## **HISTORIC PROPERTIES**

The various historic preservation programs and the valuation of residential historic properties are discussed in detail in Chapter 8. Below is a discussion of how a historic designation may affect the valuation of historic commercial properties using the income approach.

## **Income Approach**

The income approach, as described previously in this chapter, can be used to value commercial historic property. There are, however, a number of items unique to historic properties which affect the income stream, the expenses, the gross rent multiplier (GRM), and the capitalization rate.

The assessor should try to use similar historic properties subject to the same restrictions when estimating market rent. For example, there may be restrictions that limit the possible uses or the ability to alter the property to meet current market demands such as adding new bathrooms or remodeling to allow more efficient uses. This may reduce the desirability, and, thus, the market rent of the property.

Restrictions on historic properties may result in higher expenses than for non-historic properties. Maintenance costs may be higher because of the need to perform maintenance more frequently, use more costly repair materials, and the prohibition on using certain cleaning methods because of their effects on the historic materials. Insurance costs may be higher because the materials used to repair this structure as an historic building may be more costly.

In addition, the capitalization rate used in the income approach may be affected by the restrictions placed on the historic properties. Investors may require a higher capitalization rate because of the inability to convert the property to alternative uses to reflect market changes and, therefore, they may perceive this as a more risky investment. The assessor should analyze sales of similarly restricted historic properties and talk to investors, brokers, and appraisers to ensure that the capitalization rate is typical for this type of property or build up the capitalization rate from other sources using comparable risk rates.

Assessors should consider using Gross Rent Multipliers (GRM), as discussed in this manual, to value

Wisconsin Property Assessment Manual

Chapter 9 Commercial Valuation

historic residential properties. GRMs may be affected by the restrictions placed on historic properties. Investors may require a lower GRM because of the higher expenses and the greater perceived risk due to the inability to convert the property to alternative uses to reflect market changes. The assessor should analyze sales of similarly restricted historic properties and talk to investors, brokers, and appraisers to ensure that the GRM is typical for this type of property.

If these properties are large, owners may divide them into apartments to provide income to help pay for the rehabilitation and maintenance for these properties. Assuming the Gross Rent Multipliers fall within a relatively narrow range, the assessor may be justified in using them to help value other historic residential properties that are rented but have not sold.

#### **CONTAMINATED PROPERTIES**

A detailed discussion on the issues pertaining to contaminated properties and the valuation of contaminated residential properties is found in Chapter 8. Below is an example illustrating the valuation of a commercial property which is contaminated.

**EXAMPLE:** A three-story office building contains 150,000 square feet contaminated by asbestos. An environmental engineer estimates that it will take one year per story to remove the contamination at an annual cost of \$350,000 and the floor from which the contamination is being removed cannot be rented during the year of cleanup. The current annual market rent for similarly contaminated buildings is \$14.00 per square foot and will be stable for the next three years. The annual expenses are the following:

- vacancy and collection loss at 10% of potential gross income,
- management at 8% of effective gross income,
- utilities at \$250,000,
- insurance at \$75,000,
- repairs and replacements of \$60,000, and
- advertising at \$30,000.

**NOTE:** The presence of contamination may result in higher vacancy and collection loss, management, and insurance than is typical for non-contaminated property.

Utilities, insurance, and advertising expenses are expected to increase at 3%, 4%, and 5% per year, but repairs and replacements will remain stable. Analysis of the market indicates that an appropriate capitalization rate for this type of property is 14% which includes an effective tax rate of 3%, plus an additional 2% for higher risk due to the contamination. Based on projected stabilized NOI, the property will have a market value of \$9,000,000 after the contamination is removed. The Discounted Cash Flow Analysis follows. (The Present Worth (PW) Factors are taken from the compound interest tables).

	Year 1	Year 2	Year 3
Potential Gross Income			
100,000 Square Feet x \$14	\$1,400,000	\$1,400,000	\$1,400,000
Less: Vacancy and Collection			
Loss (10%)	140,000	140,000	140,000
Effective Gross Income	\$1,260,000	\$1,260,000	\$1,260,000
Operating Expenses:			
Management			
8% x \$1,260,000	\$ 100,800	\$ 100,800	\$ 100,800
Utilities	250,000	257,500	265,225
Insurance	75,000	78,000	81,120
Repairs and Replacement	60,000	60,000	60,000
Advertising	30,000	31,500	33,075
Asbestos Removal	350,000	350,000	350,000
Total Operating Expenses	865,800	877,800	890,220
Net Operating Income	\$ 394,200	\$ 382,200	\$ 369,780

#### Present Worth of Income Stream and Reversion

Year 1	\$394,200	X	.877193	=	\$ 345,789
Year 2	\$382,200	X	.769468	=	294,090
Year 3	\$369,780	X	.674972	=	249,591
Reversion	\$9,000,000	X	.674972	=	\$ 6,074,744

Present Worth of the Property Equals

\$6,964,215 or \$6,964,200

The assessment should be reviewed annually to verify income, expenses, and cleanup time. The assessor can also use discounting for non-income producing properties by deducting the present worth of the cost to cure the contamination from an estimate of the current uncontaminated market value of the property.

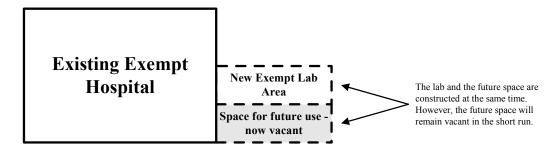
#### HOSPITALS-VACANT NEW CONSTRUCTION

The purpose of this section is to advise how to classify newly constructed vacant space that is connected to an exempt hospital. This is building area that is attached to a hospital during a renovation, remodeling, or new construction yet remains unfinished and vacant on January 1<sup>st</sup>. Hospitals often construct oversize additions to anticipate technological and industrial changes and to reduce the unit cost of construction. We recommend that this space be exempt as part of the hospital if the following conditions are met:

- The hospital is exempt.
- The space is attached to an existing hospital.
- The projected use of the space is declared in the board minutes, in the general building plans, and in the blueprints and is consistent with exempt hospital use.

- The building specifications and actual construction-to-date include such things as floor load, electrical, HVAC, communication lines, windows, doors, hallways, and gas lines appropriate for hospital space.
- The owner annually declares by affidavit that the space will be used as hospital space that would normally be exempt under statutory and case law.

The example below shows an existing hospital with a new addition to the right of the existing building. Part of the new space will be immediately used as lab area. The other part will eventually be finished as hospital space.



#### **WIND ENERGY SYSTEMS**

In order to reduce atmospheric omissions and the dependence on imported fuels, there has been a national and local influx of wind energy systems. This trend is anticipated to continue locally with a recent state energy efficiency task force recommendation to have renewable energy sources account for 10% of the total retail electric sales by 2015. The following information summarizes the state and local property tax implications of wind energy systems.

#### **State Assessment & Taxation**

Section 70.112(4), Wis. Stats., provides a general property tax exemption for the property of an entity that is taxed by the state under Chapter 76, Wis. Stats. Relative to wind energy systems are sections 76.28 and 76.48, Wis. Stats., which provide for the state taxation of light, heat, and power companies, qualified whole sale electric companies, and electric cooperatives. These entities are taxed based upon an annual license fee that is measured by the gross revenues from the preceding year. The general property tax exemption applies to real and personal property when the property is used by a qualifying utility for operating purposes.

The supplement to the *Wisconsin Property Assessment Manual* provides a list of the entities that are taxed by the state under Chapter 76 and qualify for a general property tax exemption. Wind energy systems that are owned or operated by one of these entities are exempt from the general property tax and incur the gross revenue fee.

It is important to note that sections 70.112(4)(a), 76.28(9), and 76.48(1r), Wis. Stats., provide for local assessment and taxation of any portion of an improvement that is used for non-utility operating purposes. Specifically, the percentage of fair market value that fairly measures and represents the extent of an improvement's use for non-utility purposes shall be assessed locally under Chapter 70. All utility property is subject to special assessments, which is provided under sections 76.28(9) and 76.48(1r), Wis. Stats.

Additional utility taxation information is available at <a href="http://www.revenue.wi.gov/html/govpub.html#utility">http://www.revenue.wi.gov/html/govpub.html#utility</a>

#### **Local Assessment & Taxation**

When a wind energy system does not meet the state taxation specifications and the property is locally assessed under Chapter 70, section 70.111(18), Wis. Stats, provides an exemption for the wind energy system. The statute defines a wind energy system as equipment which converts and then transfers or stores energy from the wind into usable forms of energy. The exemption applies whether the wind energy system is real or personal property. This exemption does not apply to any equipment or components in a wind energy system that would be present as part of a conventional energy system. Also, the exemption does not apply to a system that operates without mechanical means (e.g. passive systems).

In order to receive an exemption for a renewable energy system, the owner of the system must obtain a *Request for Exemption of Renewable Energy System*, form PR-303 from the assessor and return the completed form to the assessor by March 1 following the January 1 assessment date for which the exemption is claimed. A copy of the exemption form for renewable energy systems is included in Chapter 17. The assessor should examine both the request and the system to ensure that the requirements of s. 70.111(18) are met before granting the exemption.

The land where the wind energy systems are located remains taxable. Instances where the wind energy systems are used for residential or farm purposes, the land necessary for the location and convenience of the wind energy system should be classified as residential or "other."

In addition to the conventional energy system equipment and components that are taxable, any property that does not convert, transfer, or store energy from the wind may also be taxable. This can include maintenance and equipment storage buildings. As stated above, any portion of an improvement that is not used for utility operation purposes is also locally assessed under Chapter 70.

A list of wind energy systems is available at <a href="http://www.renewwisconsin.org">http://www.renewwisconsin.org</a>. Additional wind energy information is available at <a href="http://www.eere.energy.gov/">http://www.eere.energy.gov/</a>.

## **LANDFILL VALUATION PROCEDURES**

The following information provides a recommended procedure for valuing landfills. The income approach is used to value landfills due to the lack of sales activity. Central to using the income approach for landfills is the 1994 Wisconsin Supreme Court case *Waste Management v. Kenosha County Board of Review*. The Supreme Court affirmed the Court of Appeals' decision stating the business value of the landfill was appended to the property, and not independent of it. The Supreme Court also stated that such appended value is inextricably intertwined with the land and is transferred to the new owner when the land sells.

The following definitions are provided for this section of the *Manual* regarding landfill valuation:

VVISCONSIN Property Assessment Ivianual	perty Assessment Manual
---	-------------------------

Chapter 9 Commercial Valuation

T . ·	
Airspace	A projected amount of cubic yards to be filled with waste.
Airspace Amortization	The annual cost of creating the cell(s).
Capping/Final Cover	A series of layers of cover material placed over solid waste to prevent water
	infiltration, erosion and gas emissions.
Cell	Landfills are constructed in phases called cells that adjoin one another, separated
	by a berm to contain leachate. The permitted area is divided into separate cells.
Closure	The period of time after a landfill has reached its permitted capacity but before it
	has received certification of closure from a state regulatory agency, during which
	time certain activities must be performed (i.e., capping, landscaping, etc.).
Closure Allowance	Funds to be set aside annually to cover closure costs.
Daily Cover	Material used to cover the working face of a landfill at the close of each day.
Footprint	The horizontal area (acreage) occupied by the landfill.
Host Community	Town, village, city or county wherein the landfill is located or which is within
	1500 feet of the actual fill boundary. May consist of several political units.
Host Fee	Negotiated fees paid to the host communities based on varying formulas.
Landfill	A modern engineered way to deposit waste into the ground while protecting the
	environment.
Leachate	Liquid that forms as water percolates through waste.
Leachate System	A system in place to collect, control and convey leachate.
Licensed Cell	Cell permitted to receive solid waste.
Licensed Fill Capacity	Permitted volume (cubic yard) capacity for a specific number of years.
Liner	A clay and/or synthetic protective layer that is placed on both the bottom and top of a landfill.
Methane	A gas byproduct generated through natural decomposition of solid waste in landfills.
Post-Closure	A period of time after a landfill is certified closed by a state regulatory agency,
	until the owner has no further responsibility—generally 30 years.
Post-Closure Allowance	Funds to be set aside annually to cover post-closure costs.
Solid Waste	Regular garbage from non-industrial sources.
Tipping Fee	A fee paid by anyone disposing of waste at a landfill.
Tipping Fee, Gate	Tipping fee paid by the general public. Higher than paid by related companies.
Tipping Fee, Net	Gate tipping fee less all taxes, surcharges and host fees.
Tipping fee, Effective	Net fee less volume discounts and contract rates; actual tipping fee income
- <del>-</del>	divided by the annual tonnage. It is reported to run between $50 - 80\%$ of the net
	tipping fee.
Working Face	The active section of the landfill where waste is deposited and compacted.
· · · · · · · · · · · · · · · · · · ·	

9-53 Revised 12/08

## **Landfill Valuation Challenges**

The following are challenges assessors face when valuing landfills:

- Landfill data is limited since many are owned by a municipality or county and rarely sell on the open market.
- The absence of sales limits the use of the sales comparison approach.
- Relying on cell costs and remaining licensed fill capacity has led to large fluctuations in assessments.
- A licensed land site is a primary factor in landfill valuation.
- The impact of environmental risks and the monitoring period subsequent to closure are difficult to estimate.
- Values can impact a municipality's compliance with section 70.05, Wis. Stats.

#### Solution

The assessor can use the following methods to overcome the above challenges:

- Use actual income and expense data from the subject property and reasonably comparable properties.
- Develop a value that is based upon several years of income and expense data.
- Recognize that the cap rate must reflect the substantial risks involved.
- Analyze the value during a revaluation and when changes to the economic environment occur.
- Ensure all aspects of the operation are addressed, including exemptions, personal property, land classifications, buffer areas, expansion areas, etc.
- Assessors should consult with the Equalization District Supervisor when valuing landfills.

#### **Benefits**

The following are the benefits of using the recommendations in this section:

- Landfill valuation will be uniform throughout the state.
- Appeals and refunds will be reduced.
- Assessors can develop ranges that test percentage of expenses, average tipping fee, etc.
- Section 70.05, Wis. Stats., conflicts will be reduced.

## **Assumptions**

All landfill assets should be classified as commercial with the exception of any acres that qualify for classification as agricultural or agricultural forest. This includes the land used for capped waste storage, current open licensed cells, cells under construction, buffer areas (including previously residential properties which may continue to be rented, waste and woods), and lands purchased for future expansion. NOTE: Assuming the land does not meet the definition of agricultural land or agricultural forest land, acres where the landfill may eventually expand should be classified as commercial when the licensing process has started for those areas. Additional acres should be classified as undeveloped.

- Consider all sources of income and the related costs. Property taxes and building depreciation are <u>not</u> included in the income approach. Income is the result of the operation of the landfill and includes, but is not limited to: the tipping fees, miscellaneous rentals for existing homes purchased as part of the buffer area, sales of electricity generated by burning methane gas, and sales of composted yard waste.
- Building cell costs should be expensed under 'airspace amortization' without any allocation as a land improvement.

- Since the income approach is recommended, it is important to note that section 70.47(7)(af), Wis. Stats., does not allow an appeal to the Board of Review unless the landfill operator provides the assessor with income and expense information.
- The landfill site is presumed to be a long-term entity, routinely requesting additional 'short term' licensed capacity expansions from the DNR. This activity is similar to an office building, routinely renegotiating short-term leases on a long-lived building. The most straightforward approach to valuation is using a stabilized income and expense statement and an overall rate.
- Tipping fees should not be relied upon as a source of comparison since fee configurations may not be evident.
- An outside management fee is recommended at 10% of total gross income as an additional expense.
- The market value calculated from the income approach should be allocated to all the real and personal property assets generating income. This requires allocating to exempt assets (computers and the methane waste treatment equipment), the personal property (reported annually by cost and year of acquisition), land improvements, land currently used in agricultural production, and all remaining land.
- Land devoted primarily to agricultural use shall be assessed according to the use-value guidelines for agricultural assessment. See Chapter 11 for additional information.
- Unless major changes occur in the personal property value, there is no need to revise the assessed value for personal property. Since this is an allocated value from the total, a change in the personal property value simply creates an equal, compensating change in the land value.

# **Background**

1. Initial site inspection 6. Public hearing

2. Initial site report 7. DNR feasibility determination

3. Feasibility report 8. Plan of operation

4. Plan presented to other DNR sections 9. Licensing

5. Environmental analysis

Once a license is granted, it must be renewed on an annual basis. The renewal process also requires an updated proof of financial responsibility and feasibility study. Anyone who purchases a landfill must follow the same process. The maximum life of a landfill plan is 15 years.

Separate and parallel to licensing is the local negotiation process. The company planning to operate the landfill must negotiate with any municipality that is within 1500 feet of the fill boundary. The agreement with the communities involved will include safeguards and host fees. The calculation of the fee will vary with each agreement.

Agreements may include waste pickup, compensation, and well testing for adjacent property owners. Landfills are typically an ongoing commercial operation consisting of one or more parcels of land and will continually seek to expand. Most landfill operations will consist of one or more capped sites, an active disposal site, expandable areas, buildings, residential and agricultural parcels, personal property, land for secondary operations, buffer areas and parcels held for future expansion. Outside companies usually perform the actual collection of the solid waste. Several related activities may also occur including the collection and sale of methane gas, the generation and sale of electricity, contaminated soil treatment, and vard waste collection.

Most landfills will have an established history and a reasonably predictable future. The assumed intent of a landfill operation is to expand. There is the possibility for expansion as long as there is a demand for the landfill and room to expand. Operators may slow the rate of fill at one site and divert waste to another site to remain in operation until the newest license is granted. It is in their best interest to remain open, even if it results in

temporarily diminished returns, because they have existing, long-standing contracts to service and an

Wisconsin Property Assessment Manual Chapter 9 Commercial Valuation infrastructure to maintain. It thereby becomes important to stabilize several years of income and expense data.

#### LANDFILL VALUATION

The goal is to use the best information available, and the correct methodology, to develop a reasonable and accurate estimate of the market value of the fee simple interest of the real estate and the attached rights thereon. A solid waste landfill will typically consist of the following:

Licensed site
 Personal property
 Buffer areas
 Support land

Buffer areas provide separation from the operation and surrounding land uses. Support lands contain buildings, roads, wastewater treatment, methane gas recovery, and secondary operations. Since landfills are unique in their individual makeup they are difficult to compare. Each one has a different combination of basic elements; i.e., sources of income, methods of reporting income and expenses, stage of development, etc.

Landfill appraisals prepared for property owners and taxing jurisdictions show extreme differences in value. With a landfill, value lies with the actual license; i.e. the right to deposit solid waste in a landfill, which was confirmed by the Wisconsin Supreme Court. As mentioned previously, the Supreme Court affirmed the Court of Appeals' decision, which stated that the business value of the landfill was appended to the property, and not independent of it. The Supreme Court also stated that such appended value is inextricably intertwined with the land and is transferred to the new owner when the land sells.

A landfill license must be renewed annually or upon sale, however, the renewal process is relatively straightforward compared to the original license process. The owner's right to deposit solid waste onto the property is what makes the potential income stream possible. When the property is sold or transferred, the ability of the land to produce income would not be retained by the grantee. The grantee may or may not retain existing contracts, which could require the grantor to build a customer base. However, the right to generate income remains with the property. Even though the license must be renewed, it cannot be sold or transferred separate from the real estate. The value derived from this license remains inextricably intertwined with the land and should be valued accordingly.

Landfills are unique, special purpose properties. Sales of active landfills are rare, difficult to analyze, and highly suspect arm's-length transactions. Potential buyers and sellers are part of a small, select group. For these reasons, the Court questioned the usefulness and reliability of the market and cost approaches to value. What remains is the income approach. Since landfills are not leased, the best source of income and expense data is the owner-operator income and expense statements.

**NOTE**: Although the income approach is recommended, assessors should consider all three approaches to value in determining, supporting, and defending the final value.

## **Income Approach**

All landfills have a physical plant consisting of land, improvements, personal property, and possibly other items that contribute to the generation of income. The operation incurs expenses necessary to generate the income stream. The difference is a net operating income that can be capitalized into an estimate of market value.

The assessor should request operating income and expense statements over a number of years from the landfill operator. This should include all income and expenses relating to that particular operation. These

Wisconsin Property Assessment Manual

**Chapter 9 Commercial Valuation** 

would include but are not be limited to tipping fees for depositing waste, gas recovery, the generation and sale of electricity, the treatment of leachate and the mulching of yard waste. Pre-tax values should be averaged in order to obtain normalized figures that limit the impact of any one year.

Landfill sites can occasionally experience large fluctuations in annual volume intake and income due to such occurrences as a tornado, a large construction project or while waiting for the completion of a new expansion area. This is exhibited by an abnormally high spike or low depression in the income stream for one or more contiguous years. When this happens, look to the prior and post event annual income for your normalized numbers. This method will help avoid major year-to-year fluctuations in value.

Landfill operations that have not reached their physical limitation are expected to expand. The direct capitalization method assumes a steady and uniform income stream over the life of the property. The estimated market value, using this capitalization method, is calculated by dividing the net operating income (NOI) by the overall rate. This is the value of the land, land improvements, personal property, and exempt property that pertain to the income stream. Excess land that is classified undeveloped should be excluded. Cell improvements are considered an annualized expense and not capital improvements. The overall rate should account for the unpredictable future of a landfill's income stream.

The expansion process is complex, costly, time consuming, and may not succeed. The assessor should consider the site's expansion history, expansions that are in-progress, the owner of the expansion area, and the status of the landfill's physical limit. Keep in mind that future expansion increases liability.

The analysis assumes that the landfill will continue in operation indefinitely or at least into the foreseeable future. However, in the event that the operation is approaching final closure, the risk factor is lower and the overall rate applied should be lower than that used in the direct capitalization method. In this case, the more appropriate capitalization method would be the discounted cash flow method. This method assumes a finite, steady or variable income stream. It sums the present worth of annual income over the remaining life of the property. The value of the property at the final closure, if any, is called the reversion. The assessor should estimate the present worth of the reversion and include it in the final estimate of value.

- A. **Total Gross Income**: The income maybe classified into the following categories: tipping fees, recycling, methane gas, electricity and other. Income can also be divided into external and inter-company. External income, or tipping fees, is generated from an outside hauler, recycling and other income. Intercompany income is income paid by the company haulers to the landfill. These haulers are subsidiary companies and report income and expenses as separate entities within the company (which internally requires each entity to show its own profit). While they pay a lower fee to the landfill than outside haulers, generally the discounted income reflects volume discounts. The income and expenses from gas recovery and power generation should also be included.
- B. **Expenses**: All the expenses should be related to the landfill operation. An additional expense for outside management is recommended at 10% of total gross income. This is an expense incurred by the overlying corporation and not reported in the landfill's operating expense statement. The expense captures corporate management beyond the actual cost to operate the landfill.

9-57 Revised 12/08

## **Allowed Expenses**

## 1. Airspace Amortization

This is an annualized expense to cover the cost of cell construction. The cells are not considered capital improvements. When reporting for tax purposes, operators will amortize actual expenses for cell improvements. The reported figures should be interpreted as a reserve for replacement rather than an amortized expense. Since the income stream is tied to the rate at which the cell is filled in a given year. This expense can be recaptured or set aside for future cell construction in the form of a sinking fund.

#### 2. Closure and Post Closure

These are funds mandated by the DNR and set aside for closure and post closure costs. They are based on the amount of developed cell space. They cover typical maintenance; e.g. repairing earth slides and monitoring. They do not cover the cost of unpredictable, future expenses that are more properly associated with the risk involved in a landfill operation. Refer to the discussion on the capitalization rate.

#### 3. Host Fees

Host fees are paid to municipalities where the landfill is located and any other municipality that is within 1500 feet of the actual fill boundary. Fees will vary and are incorporated into host agreements. Adjacent property owners may also receive payments to compensate for property value loss and emotional distress.

## **Disallowed Expenses**

When normalizing expenses certain items are disallowed because they either do not pertain to the income stream or because they have been considered elsewhere in the process. Building depreciation is a disallowed expense, because all buildings and site improvements have already been depreciated within the income approach. Property taxes are included in the overall capitalization rate and are disallowed as an expense. Equipment purchased is also excluded because equipment is a depreciating asset treated as personal property.

**Total Expenses**: The total of the allowed expenses.

C. **Net Operating Income**: Income remaining after deducting all allowed expenses and an allowance for outside management. It is based on the analysis of historic income and expense trends reported by the company. This is the income to be capitalized in the income approach. The operation is more than just the cells that hold the solid waste. The entire income stream, derived from the operation, minus all related, legitimate expenses, should be used in calculating a net operating income. The operation includes all contiguous parcels, all improvements, personal property, and exempt property.

#### D. Capitalization Rate/Overall Rate:

Discount Rate and Risk:

The development of an appropriate discount rate for this property is complicated by a limited investment market for high-risk properties, a scarcity of collected data and the complexity of these types of operations. First, the assessor should examine available discount rates for real estate investments at the high end of the range. These pre-tax rates are available from a variety of entities that conduct quarterly surveys for non-institutional grade investment type properties.

Typically, other real estate investments have a lower rate of risk than a landfill investment. There are unknown future liabilities: political, policy, and public opinion changes; more stringent regulations; and possibly additional taxes and fees. Given the changes that have taken place in the area of solid waste disposal in the last twenty years, one can only assume that this complex industry will continue to change, which contributes to the risk involved.

Theoretically, liability for this type of property will probably never end. On the other hand, a well-developed and managed site should eventually stabilize after capping, with a diminishing risk over time.

The overall rate for capitalizing the income stream will be high and may range from twenty to thirty percent. The overall rate allows for the recapture of the depreciable portion of the investment over the remaining economic life of the asset and any property taxes paid by the operation. Direct capitalization is recommended.

E. **Assignment of Value**: For the assessor, the project does not end with the establishment of the estimated fair market value of the operation. Value must be assigned to the various components of the operation: land, buildings, other site improvements, personal property and exempt property. It is recommended that all parcels receive commercial classification, with the exception of qualifying agricultural land and agricultural forest land and excess expansion land that should receive undeveloped classification. The assessor should evaluate all parcels of the landfill operation.

**Taxable Personal Property**: The estimated market value of the personal property associated with the operation as reported by the landfill company and reviewed by the local assessor.

**Exempt Property**: All property exempt as waste treatment or computers.

**Building and Minor Site Improvements**: The estimated market value of the depreciated building structures and other minor site improvements such as paving, well and septic systems, fencing, etc.

Land Residual Value: The value remaining after removing the above items from the total estimated market value is the land residual value. This is the value of all the contiguous land parcels. Divide this value by the number of total acres to obtain the average value per acre. This value includes any current and closed cells. This per-acre value is applied to all non-agricultural acres. Agricultural land is assessed with the appropriate use-value. Any agricultural forest or undeveloped lands should be valued at one-half of the calculated per acre market value.

While individual components may fluctuate in value from year to year and alter the residual value, the overall value of the operation should remain the same between revaluations. However, if a property experiences a major economic change such as the end of its economic life, the assessor should review the overall value.

F. **Conclusion**: A landfill appraisal encompasses more than just the value of land and buildings but rather how the land and buildings can be used. Along with some of the land goes the right to store solid waste. This right in the form of a license is what generates income and thus value in a landfill operation. Unless a landfill has reached its physical limits, it should be considered an ongoing process.

All three approaches to value should be considered. Since landfill sales activity is limited, the income approach will be preferred over other approaches. Landfill valuations should be based upon owner-operator income and expenses since landfills are typically owner occupied and not leased.

Income and expenses should be collected for several years and normalized. The purpose of normalizing is to allow for any short term or annual fluctuations in the data. This technique provides for a steady income stream over several years. For example, waste intake may slow down as a landfill approaches capacity and speed up when a new expansion area is licensed and built. The sale of the subject could also lead to a slowdown in the income stream while the new owner applies for a license and establishes a clientele. Income could also spike in a given year due to a large demolition project or a local tornado. Averaging multiple years of income and expenses, or possibly time adjusting them to an appraisal date, will provide a better value estimate.

# CHAPTER 10 MANUFACTURING AND UTILITY ASSESSMENT

The assessment of manufacturing property for the local property tax is the responsibility of the Department of Revenue. Based on a law change effective for January 1, 1998 assessments, the taxation of telephone companies changed from a license fee to an ad valorem tax. Taxes collected from telephone companies continue to go to the state's general fund.

The Section assesses telephone company property in the same manner as manufacturing property under sec. 70.995, Wis. Stats. However, telephone company equipment is not exempt like manufacturer's machinery and equipment. Also, tax rates for telephone company equipment are net property tax rates (after credits) from the prior year in the taxing jurisdictions where the property is located.

This chapter includes an overview of the assessment process, calendars of events, statutes and standards. The laws and standards apply to classifying businesses, activities, real estate and personal property as manufacturing and telephone company property, and to property valuation.

## **MANUFACTURING ASSESSMENT**

## **OVERVIEW OF THE ASSESSMENT PROCESS**

The department assesses all manufacturing property statewide and annually furnishes municipalities with assessment rolls for property taxation. The department administers the exemption for manufacturing machinery and equipment and for waste treatment facilities located at manufacturers.

## ANNUAL MARKET VALUE ASSESSMENT

The basis for annual real estate assessments is an appraisal of each parcel once every five years. In the intervening years between appraisals, the Section adjusts for market changes. The basis for annual personal property assessment is a self-reporting form submitted by each business, and an audit of each account once every five years. The process includes the following steps:

- 1. Annually identifying new businesses to be added to the assessment roll and identifying properties that no longer qualify.
- 2. Producing real estate assessments from current or adjusted appraisals and from changes reported on real estate self-reporting forms. The kind of changes are new construction, remodeling, etc.
- 3. Producing personal property assessments by reviewing the personal property self-reporting forms that are submitted.
- 4. Mailing each business the market value notices and instructions for an appeal.
- 5. Mailing penalty notices to companies which fail to timely file self-reporting forms.

## FIELD AUDIT AND APPRAISAL

The appraisal of real estate includes the following:

- 1. Interviewing the owner or agent, inspecting the property, and reviewing or completing a listing of the physical characteristics of the property.
- 2. Completing an appraisal of the property by considering and documenting the following:
  - a) sales of the subject property;
  - b) sales of reasonably comparable property;
  - c) all data relevant to value collectively, which may include using a cost approach, a sale of similar property, an income approach, the actual costs and other data; and
  - d) a reconciliation of all the data and the final value estimate.

The field audit of personal property includes interviewing the owner or agent, conducting a physical inspection of the property, and reviewing applicable accounting records.

#### MANUFACTURING ASSESSMENT APPEAL PROCESS

Property owners and municipalities may appeal manufacturing property assessments. If there is a question about the assessment, the first step should be contacting the district office that made the assessment. In some cases, the question arises because of a mathematical error made either in completing or auditing the return or because of a misunderstanding of the manufacturing assessment process. These situations can be resolved without the need for formal appeal. If not satisfied, or if the question concerns the valuation or taxability of the property, then the owner or municipality can go through the appeal process.

Manufacturers and municipalities may appeal the market value indicated on the assessment notice, or the taxability of the property, within sixty days of issuance of the notice. Appellants should submit supporting data with the appeal. Supplemental information must be filed within 60 days from the date the objection is filed. Section 70.995(8)(d), Wisconsin Statutes states, "If the person assessed files an objection and the municipality affected does not file an objection, the municipality affected may file an appeal to that objection within 15 days after the person's objection is filed." The appeals are filed with the State Board of Assessors and a \$45.00 fee must be paid when the objection is filed. A separate objection form and fee is required for each parcel, account and penalty notice. Board of Assessor action includes the following steps:

- 1. Assignment of the appeal to the district where the property is located.
- 2. Assignment of a Property Assessment Specialist (PAS) to the case.
- 3. PAS investigation of the objection and data submitted and preparation of a recommendation.
- 4. Supervisory review of the PAS recommendation and distribution to all board members.
- 5. Review of the PAS recommendation by all board members prior to board action.
- 6. Board action on the recommendation at a meeting or by conference call.
- 7. Mailing the determination to the appellant and any second party who may be either a municipality or a taxpayer depending on who appealed. Either party may appeal the determination to the Tax Appeals Commission within sixty days of receipt.
- 8. Attend hearings before the Wisconsin Tax Appeals Commission, preparation of exhibits and written appraisals, and testimony at hearings and depositions in defense of assessments.

10-2 REVISED 12/04

#### CALENDAR OF EVENTS FOR MANUFACTURING ASSESSMENT

Date **Activity** 

January 1 Date of assessment of manufacturing property.

Mail manufacturing property report form (M-forms).

March 1 M-forms due, last day to request filing extension, and last day to request manufacturing

classification.

March 1 - Mid May Processing of M-forms.

Determine annual assessments.

March - June Notification of full value assessments sent to owners and respective municipalities.

April - August Objection to assessment to be filed with State Board of Assessors within 60 days of issuance

of assessment notice.

May - April Board of Assessor investigation of objections.

Appraisal and audit of manufacturing. May - January

November Manufacturing assessment roll equated to the local level of assessments and delivered to the

municipal clerk.

On-going Tax Appeals Commission Hearings.

## PROPERTY CLASSIFICATION

### INITIAL CLASSIFICATION

#### **Cutoff Date for First Time Classification**

The due date for filing manufacturing property report forms (M-forms) is March 1 of each year. In order for an establishment to be classified manufacturing for the first time for a specific assessment year, one of the following requirements must have been met:

- the department must have classified the establishment manufacturing by March 1 for the specific assessment year; or
- per Section 70.995(5), Wisconsin Stats., the establishment must have contacted the department in writing requesting classification on or before March 1 and subsequently have been granted manufacturing classification for that year.

The above requirements do not apply to establishments previously classified manufacturing that simply have a change in ownership, a name change, or a change in location.

#### BUSINESS CLASSIFICATION

# Specifically Classified Manufacturing by Law and the SIC Manual

Section 70.995(2), Stats., says "In addition to the criteria set forth in sub.(1), property shall be deemed prima facie manufacturing property and eligible for assessment under this section if it is included in one of the following major group classifications set forth in the Standard Industrial Classification Manual, 1987 Edition, published by the U.S. Office of Management and Budget. For purposes of this section any other property described in this subsection shall also be deemed manufacturing property and eligible for assessment under this section."

This section of the statutes lists all the major manufacturing groups in the SIC Manual, plus five activities listed as

10 - 3REVISED 12/04 non-manufacturing in the SIC Manual but classified as manufacturing for property tax purposes. Those five activities are mining, photo finishing laboratories, scrap metal processing, wastepaper processing and hazardous waste facilities.

Section 70.995(2)(w), Stats., classifies as manufacturing, #7384 - Photo finishing laboratories. The SIC Manual describes these as "Establishments primarily engaged in developing film and in making photographic prints and enlargements for the trade or for the general public." This includes one-hour film processors, but does not include film pick-up or drop-off sites, commercial photography nor portrait photography studios.

Some photo finishing establishments are part of a retail store. They develop film (Manufacturing), serve as a film pick-up and drop-off site (Services) for film developed at an outside photo finishing laboratory, and sell photographic equipment and supplies (Retail Trade). They are classified manufacturing if, they meet all of the following criteria:

- The photo finishing laboratory is separate and distinct from the retail store and separate reports can be prepared on the sales or receipts, number of employees, their wages and salaries and other data.
- More than 50% of the revenue comes from on-site photo finishing versus off-site photo finishing and retail sales of photographic equipment and supplies.
- The photo finishing laboratory has at least one full-time employee totally dedicated to the photo finishing process. Retail sales and collecting film for outside processing does not count towards the one full-time employee requirement.
- Primary (more than 50%) employment is in developing film, versus retail selling and collecting and sending film to outside photo finishing laboratories.

Section 70.995(2)(y), Stats., classifies as manufacturing, "Processors of waste paper, fibers or plastics using large machines for recycling purposes." This includes establishments that sort, grade, compact or bale clean wastepaper, fibers or plastics, not mixed with other solid waste, for sale or use for recycling purposes. Establishments that collect waste paper, fibers or plastics or sort them from nonusable portions of solid wastes are not included. Therefore, the following are not classified as manufacturing:

- collecting and sorting waste paper, fibers or plastics from nonusable solid waste or compacting these materials by supermarkets or other places of business;
- collecting of waste paper, fibers and plastics at various collection points by processors and the transporting of the waste to the processing facility;
- handling, stockpiling or disposal of nonusable portions of solid waste at transfer stations or other places; nor
- storing processed material (a component of solid waste that has been collected, transported to a waste processing facility and prepared for sale to a broker, dealer or manufacturer) by a manufacturer who uses the processed materials as a raw material for producing a product that is known as "recycled material."

# Specifically Classified as Nonmanufacturing by Law and the SIC Manual

Section 70.995(1)(d), Stats., states that "Except for the activities under sub. (2), activities not classified as manufacturing in the SIC Manual, 1987 edition, published by the U.S. Office of Management and Budget are not manufacturing for this section."

The SIC Manual classifies many operations or activities under Retail Trade, Wholesale Trade, Services and Construction even though they may perform manufacturing type processes. For example, wholesale establishments may also physically assemble, sort, grade goods in large lots and break bulk and redistribute in smaller lots. Retail, service and construction establishments may have some form of processing that is incidental or subordinate to the primary activity of the business.

Section 70.995(1)(b) says, "Manufacturing production is usually carried on for the wholesale market, for interplant

10-4 REVISED 12/04

transfer, or to order for industrial users." The SIC Manual on page 67 makes the same statement and adds, "rather than for direct sale to the domestic consumer." The SIC Manual on page 68 regarding retail trade says, "Also included in Retail Trade are establishments primarily engaged in selling, to the general public, products produced on the same premises from which they are sold, such as bakeries, candy stores, ice cream parlors, and custom tailors." Therefore, establishments making products to order for domestic consumers or the general public are not manufacturing. Also, any production process involved in such retail activities as listed above cannot be treated as separate and distinct establishments for classification purposes, because the SIC manual includes the processes as part of the retail business. Other examples of these types of retail businesses include, but are not limited to:

- wine producers who sell the wine primarily on the premises or by mail order;
- beer producers who sell the beer primarily at or adjacent to the place where it is produced;
- slaughtering operations that sell meat primarily over the counter;
- ceramic shops that sell products primarily on the premises;
- cabinet shops primarily building custom cabinets for individual consumers;
- mattress makers making primarily custom mattresses for individual consumers or selling mattresses primarily at
  or adjacent to the place where they are produced;
- optical goods stores that also grind lenses.

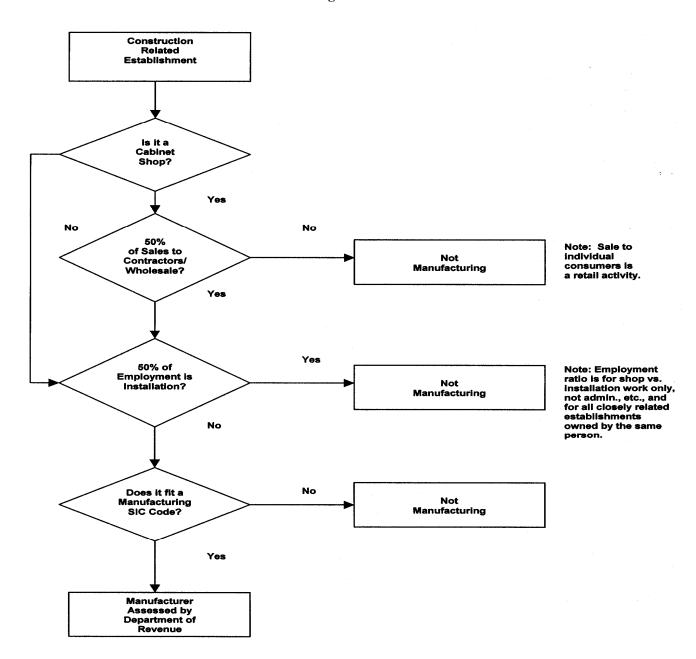
Section 70.995(1)(a), Stats., says assembling component parts of a structure or other fixed improvement is not manufacturing. Some construction related establishments do off-site prefabrication (manufacturing) and on-site installation of the materials (construction). They are classified manufacturing if, primary (more than 50%) employment is in off-site prefabrication. The shop versus installation criteria also applies to the total employment of all closely related establishments owned by the same individual or the same group of individuals. The shop versus installation rule does not apply to cabinet shops that build custom cabinets to order for individual consumers, because the SIC Manual classifies those cabinet shops as retail trade (see Figure 10-1).

The basis for the shop versus installation rule comes from several references in the SIC manual, including:

- Construction Division, page 54, "The installation of prefabricated building equipment and materials by general and special trade contractors is classified in this division. Similar installation work performed as a service incidental to sale by employees or an establishment manufacturing or selling pre-fabricated equipment and materials is classified according to the primary activity in the manufacturing or trade divisions."
- Construction Division, page 54, "Establishments primarily engaged in the distribution and construction or
  installation of equipment often present classification problems. Since the value added is not available for
  distinguishing the relative importance of sales versus installation for construction activities, payroll or employment
  may be used as measures yielding approximately the same results."
- Construction Division, page 61, "Special trade contractors for the most part perform their work at the site of construction, although they also may have shops where they perform work incidental to the site."
- Construction Division, page 68, "Fabricating operations performed at the site of construction by contractors are
  not considered manufacturing, but the prefabrication of sheet metal, concrete, and terrazzo products and similar
  construction materials is included in the manufacturing division."
- Manufacturing Division, page 107, "Woodworking in connection with construction, in the nature of reconditioning and repair, or performed to individual order, is classified in nonmanufacturing industries."
- Manufacturing Division, page 109, Wood Kitchen Cabinets, "Establishments primarily engaged in manufacturing wood kitchen cabinets and bathroom vanities, generally for permanent installation. Establishments primarily engaged in manufacturing freestanding cabinets and vanities are classified in Major Group 25. Establishments primarily engaged in building custom cabinets for individuals are classified in Retail Trade, Industry 5712."

10-5 REVISED 12/04

Figure 10-1



#### Not Specifically Mentioned by Law or the SIC Manual

Section 70.995, Stats., and SIC Manual may not cover every type of business in existence. For those not mentioned in either place, the criteria and general definitions included in s. 70.995(1)(a) and (b), Stats., shall be considered, which include:

- Section 70.995(1)(a), Stats., A...manufacturing, assembling, processing, fabricating, making or milling tangible personal property for profit."
- Section 70.995(1)(a), Stats., "Establishments engaged in assembling component parts of manufactured products are considered manufacturing establishments if the new product is neither a structure nor other fixed improvement."; and
- Section 70.995(1)(b), Stats., "Materials used by a manufacturing establishment may be purchased directly from
  producers, obtained through customary trade channels or secured without recourse to the market by transfer from
  one establishment to another under the same ownership. Manufacturing production is usually carried on for the
  wholesale market, for interplant transfer or to order for industrial users rather than for direct sale to a domestic
  consumer."

Three questions that should be asked to apply this criteria are (in order of priority):

- 1. Is the activity more similar to those specifically classified manufacturing by law and the SIC Manual, or more similar to those specifically classified nonmanufacturing by law and the SIC Manual?
- 2. Is the activity more closely aligned with the general description of producing, assembling, fabricating, making or milling by machinery and equipment of a new article with a different form, use and name from existing materials, or is it more aligned with the general activities involved with services as generally described in the SIC Manual, wholesale trade, retail trade, agriculture, or construction?
- 3. Does the activity produce products more for wholesalers, interplant transfer, to order for industrial users or more for direct sale to domestic consumers?

#### **ACTIVITY CLASSIFICATIONS**

#### **Activities in Support of the Manufacturing Operation**

Section 70.995(1)(a), Stats., says in part, "Manufacturing property also includes warehouses, storage facilities and office structures when the predominant use of the warehouses, storage facilities or offices is in support of the manufacturing property ..."

Section 70.995(3), Stats., says, "For purposes of subs. (1) and (2) 'manufacturing, assembling, processing, fabricating, making or milling' includes the entire productive process and includes such activities as the storage of raw materials, the movement thereof to the first operation thereon, and the packaging, bottling, crating or similar preparation of products for shipment."

Some establishments are "in support of the manufacturing property," (called auxiliaries in the SIC Manual). Others are part of "the entire productive process" described in s. 70.995(3), although not part of the exempt "production process" described in s. 70.11(27). Such establishments include but are not limited to the following:

(1) Central administrative activities performing management and general administrative functions such as general management; accounting; computing, tabulating, or data processing; purchasing; engineering and systems planning; advertising; public relations or lobbying; and legal, financial, or related managerial functions.

10-7 REVISED 12/04

- (2) Warehouses and storage activities including potato cellars.
- (3) Research, development and testing activities.
- (4) Maintenance and repair activities for machinery and equipment.

#### **Activities Not in Support of the Manufacturing Operation**

Activities that do not qualify as being "in support of the manufacturing property" under s. 70.995(1)(a), Stats., or as being part of "the entire productive process" under s. 70.995(3), Stats., include but are not limited to:

- (1) Sales branches and sales offices of manufacturing companies.
- (2) Transportation activities including but not limited to those of the following:
  - newspaper collection and pickup stations for carriers;
  - balers and collection containers for collecting and transporting waste paper, fibers, or plastics to a waste processing facility;
  - milk receiving stations for transporting milk to dairies;
  - airplane hangars; and
  - motor vehicle garages and repair shops.
- (3) Recreation activities, such as gymnasiums, golf courses, and swimming pools, maintained for the benefit of employees.
- (4) Establishments primarily engaged in news collection, editorial work, or advertising sales related to publishing activities, but who don't publish or print.

Manufacturers may include activities not "in support of the manufacturing property" on the same self-reporting form for the manufacturing property, when they are in the same municipality. This provides efficiencies for the taxpayer, the municipal assessor and the Department. However, when the nonmanufacturing activity is in a different municipality, a separate municipally assessed personal property account is mandatory. Real estate parcels for nonmanufacturing activities are assessed by the municipal assessor regardless of location.

#### **Activities Done on Behalf of Primary Manufacturer**

Establishments doing one part of the manufacturing process on behalf of the primary manufacturer are classified as manufacturing. Establishments manufacturing on the behalf of others include but are not limited to:

- metal cutting and finishing on a job basis for the primary manufacturer;
- balancing of manufactured parts such as pump impellers, blower wheels, motor rotors, fan blades and brake drums on a job basis for a primary manufacturer; and
- packaging on a job basis for a primary manufacturer.

10-8 REVISED 12/04

#### Remanufacturing Activities vs. Repair Activities

Remanufacturing on a "factory basis" occurs where the activity resembles a production line or uses mass production techniques, while a repair activity does not. Usually, in remanufacturing, the customer receives a different rebuilt item from the one they brought in, while in repair, they receive the same item back. Two examples of remanufacturing where the customer receives a different item include barrel reconditioning and automotive starter rebuilding. Examples of remanufacturers where the customer receives the same item back, include:

- repair in conjunction with ship or boat building;
- rebuilding machinery and equipment on a factory basis;
- industrial machine shop manufacturing and repairing; and
- automotive engine rebuilding on a factory basis (must perform the service for a repair garage not the consumer and cannot remove or install the engines).

#### PERSONAL PROPERTY ACCOUNT AND REAL ESTATE PARCEL CLASSIFICATION

#### **Personal Property Account Classification**

#### **Multiple Activities are Separate and Distinct**

For purposes of business classification, the SIC manual defines an establishment as an economic unit, generally at a single physical location where business is conducted or where services or industrial operations are performed. It says where distinct and separate economic activities are performed at a single physical location, each activity should be treated as a separate establishment wherever all the following occur (also see Figure 10-2):

- no one SIC industry description includes such combined activities;
- employment in each such economic activity is significant; and
- separate reports can be prepared on the sales or receipts, number of employees, their wages and salaries and other establishment type data.

The Department defines the SIC Manual's criteria of "significant employment" as at least one full-time employee totally dedicated to the manufacturing activity.

The Department will assess the personal property of a separate and distinct manufacturing activity at the same location as a nonmanufacturing activity.

Examples include, but are not limited to the following:

- a separate and distinct waste paper, fiber or plastics processing activity (manufacturing) in a waste transfer station
  that also collects and transfers nonusable solid waste for disposal in a landfill or by incineration
  (nonmanufacturing);
- a separate and distinct flange fabricating activity (manufacturing) in a sheet metal contractor's shop (nonmanufacturing) (see Figure 10-3);
- a separate and distinct truss manufacturing activity (manufacturing) at a lumberyard (nonmanufacturing) (see Figure 10-4);

10-9 REVISED 12/04

- a separate and distinct quarry operation, asphalt batching plant or crushing plant that crushes and recycles concrete
  or asphalt slabs or roadbeds into new crushed base course (manufacturing) performed by a road contractor (nonmanufacturing).
- a separate and distinct printing-for-the-trade operation (manufacturing), in an advertising agency or other creative service (nonmanufacturing), when the two activities use different equipment; and
- a separate and distinct newspaper operation (manufacturing) that also provides an on-line computer news service (nonmanufacturing).

The SIC Manual says establishments with "physically dispersed operations" have permanent main offices and individual sites, projects, networks or systems for the dispersed operations. All are considered part of the total manufacturing establishment. An example is a Golden Goat establishment with large aluminum recycling machines dispersed throughout an area.

#### **Multiple Activities Are Not Separate & Distinct**

The SIC Manual classifies establishments by their primary activity. Principal product produced or distributed, or services rendered determines primary activity. "Value added" best determines principal product of the establishment. Other criteria to determine the primary activity are value of production, value of receipts or revenues, value of sales, and employment or payroll.

There are businesses with manufacturing and retail activities that are not separate and distinct. Manufacturing classification depends on the primary (more than 50%) source of revenue. Wholesale revenues are manufacturing and retail revenues are not. Retail includes sales on the premises, by mail order, or to order for domestic consumers. Examples of such businesses include, but are not limited to the following:

- bakeries whose sales occur both on a wholesale basis and over the counter (see Figure 10-5);
- beer or wine producers whose sales occur on a wholesale basis and also at or adjacent to the place where the product is produced; and
- photo finishing laboratories who also process film for their own commercial or portrait photography studio.

Examples where the nonmanufacturing activity is services or wholesale trade are the following:

- prototype makers (manufacturing) who also provide research and development services (services);
- water bottlers producing distilled water (manufacturing) and also bottling natural spring and mineral waters (wholesale trade);
- printers (manufacturing) who also provide direct mail advertising services (services); and
- printers (manufacturing) who also do writing and creating (services) with the same equipment.

#### Classification of Equipment Used But Not Owned by a Manufacturer

Equipment leased, rented, or loaned to a manufacturer, or possessed but not owned by a manufacturer, and used by the manufacturer is usually classified manufacturing property. The Department assesses manufacturing leased equipment to the lessee according to s. 70.995(4). Lessors must file a leased equipment self-reporting form.

For the benefit of all parties, the Department will allow municipal assessment of some lessors. Lessors of low value, taxable, mostly municipally assessed equipment on a short term lease (less than a year) may qualify. A list of these lessors is included in the annual supplement to this Manual.

10-10 REVISED 12/04

Figure 10-2

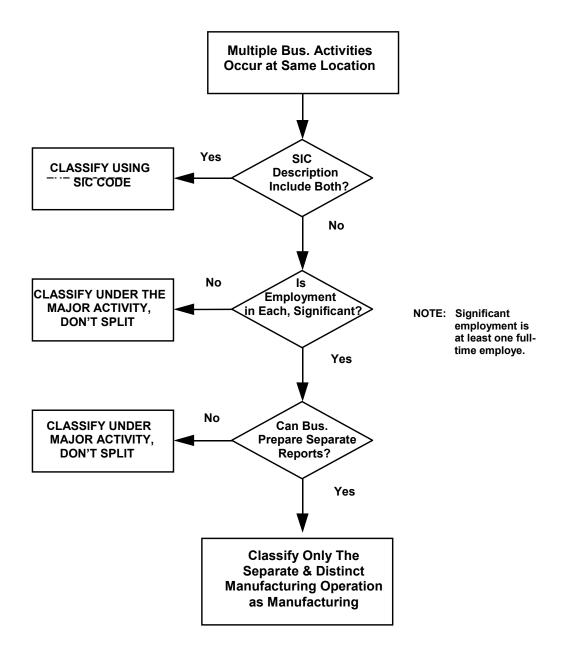
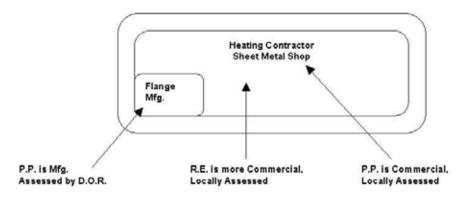


Figure 10-3

Multiple Activities
Separate and Distinct



#### Multiple Activities Separate and Distinct

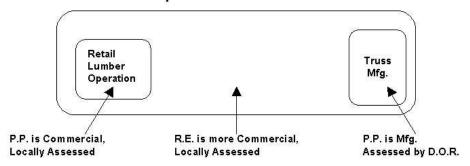
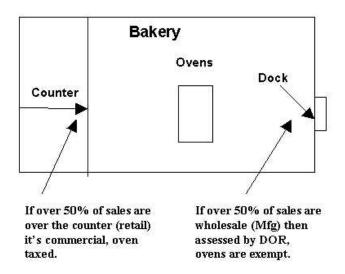


Figure 10-5

#### Multiple Activities Not Separate and Distinct



#### **Real Estate Parcel Classification**

Section 70.995(1)(a), Stats., says, "In this section 'manufacturing property' includes all lands, buildings, structures and other real property used in manufacturing, assembling, processing, fabricating, making or milling tangible personal property for profit. Manufacturing property also includes warehouses, storage facilities and office structures when the predominant use of the warehouses, storage facilities and offices is in support of the manufacturing property." Since the statute requires property to be "used" in manufacturing, vacant quarries and unused mines are not classified manufacturing. Parcels representing future quarries or mines where mining use is not imminent are not classified manufacturing.

Section 70.995(4), Stats., says in part, "Whenever real property or tangible personal property is used for one, or some combination, of the processes mentioned in sub. (3) and also for other purposes, the department of revenue, if satisfied that there is substantial use in one or some combination of such processes, may assess the property under this section. For all purposes of this section the department of revenue shall have sole discretion for the determination of what is substantial use and what description of real property or what unit of tangible personal property shall constitute 'the property' to be included for assessment purposes...". For property used for a manufacturing activity and other activities "substantial use" is defined as majority use (more than 50%) of the area occupied. Separate and distinct manufacturing and nonmanufacturing activities may occur on a vacant land parcel. If so, splitting the parcel's legal description is the best alternative. If that is not possible then manufacturing classification depends on the majority use (more than 50%) of the acreage. When multiple uses occur in buildings, majority use of the floor area determines classification.

Property owned by a manufacturer, but not classified manufacturing by the Department, is under the jurisdiction of the municipal assessor. If the Department assesses the property the following year, it will not make an omitted assessment for the year under municipal jurisdiction.

#### **EXEMPT MACHINERY AND EQUIPMENT (M&E) CLASSIFICATION**

Case law mentioned in this section was before the recreation of s. 70.11(27), Stats., effective for the January 1, 1992 assessments. It was also before the strict construction amendment published August 8, 1989. Section 70.11(27)(b), Stats., provides for exemption of certain manufacturing machinery and equipment and states, "Machinery and specific processing equipment; and repair parts, replacement machines, safety attachments and special foundations for that machinery and equipment; that are used exclusively and directly in the production process in manufacturing tangible personal property, regardless of their attachment to real property, but not including buildings. The exemption under this paragraph shall be strictly construed." Section 70.11(27)(a), Stats., provides definitions of terms for the M&E exemption.

#### TERMINATION OF MANUFACTURING CLASSIFICATION

#### **Returning Property to Municipal Assessment**

Section 70.995(4) Stats. says in part, "Vacant property designed for use in manufacturing, assembling, processing, fabricating, making or milling tangible property for profit may be assessed under this section or s.70.32(1), and the period of vacancy may not be the sole ground for making that determination. In those specific instances where a portion of a description of real property includes manufacturing property rented or leased and operated by a separate person which does not satisfy the substantial use qualification for the entire property, the local assessor shall assess the entire real property description and all personal property not exempt under s.70.11(27)."

10-13 REVISED 12/04

Classification as manufacturing real or personal property will be terminated under any of the following conditions:

- An individual parcel or one of multiple parcels owned by a manufacturing establishment has had its use changed. The new use is not manufacturing nor in support of the manufacturing operation;
- the prior manufacturing establishment has ceased manufacturing operations and nonmanufacturing use is likely;
- the area of a building for lease that is rented to manufacturing lessees falls below 50% of the total floor area; and
- the Department discovers it mistakenly classified a business as manufacturing.

After terminating manufacturing classification the Department transfers the assessment files to the municipality. Previously exempted M&E becomes taxable. If the Department transfers a mistakenly classified property to municipal assessment, it will not retroactively tax M&E exempted in prior years.

#### **DEFINITION OF "MANUFACTURING"**

Section 70.11(27)(a)3, Stats. says "'Manufacturing' means engaging in an activity classified as manufacturing under s. 70.995."

A business owned by a manufacturer, but not classified manufacturing by the Department does not qualify for the M&E exemption. It is not considered "classified as manufacturing under s. 70.995." If the Department does classify that business manufacturing in later years it will not retroactively exempt M&E taxed in earlier years.

Equipment used by the public, like walk-up copy machines at a printing establishment, are not "used by a manufacturer."

#### **DEFINITION OF "MACHINERY"**

Section 70.11(27)(b) Stats., says "'machinery' means a structure or assemblage of parts that transmits forces, motion or energy from one part to another in a predetermined way by electrical, mechanical or chemical means, but "machinery" does not include a building."

Section 70.11(27)(b) Stats., says "'machinery includes 'repair parts, replacement machines, safety attachments and special foundations for that machinery and equipment".

Case law has ruled the following to be machinery: power wiring for exempt machinery and equipment; brewery aging and fermentation cellars; malt aging silos, head houses, resting bins, attemporators, kilns and germination compartments; and graving docks.

#### **DEFINITION OF "POWER WIRING"**

Section 70.11(27)(a)4, Stats., says, "'Power wiring' means bus duct, secondary service wiring or other wiring that is used exclusively to provide electrical service to production machines that are exempt under par. (b). "Power wiring' does not include transformers."

#### **DEFINITION OF "SPECIFIC PROCESSING EQUIPMENT"**

Section 70.11(27)(a)6, Stats., says, "'Specific processing equipment' means containers for chemical action, mixing or temporary holding of work in process to ensure the uninterrupted flow of all or part of the production process, process piping, tools, implements and quality control equipment."

Electric motors, air compressors and computers used exclusively to power or operate exempt machines are considered part of the machine and also exempt. Exempt machinery and specific processing equipment includes, but is not limited to the following unique or specialized property:

- packaging equipment, including equipment used for printing product labels and instructions for the product;
- small tools, hand tools such as drills, saws, micrometers, hammers, etc., unless also used for machine repair or general maintenance;
- spare machines and parts that when in use, meet the criteria for exemption, but not machinery in vacated plants that have been returned to local assessment; and
- equipment used to clean food processing equipment between batches which is embedded within and part of the production machine.

Exempt quality control equipment includes equipment that ensures the manufacturer's processes are working properly, but not equipment used to measure or check raw materials received by the manufacturer.

#### **DEFINITION OF "BUILDING"**

Section 70.11(27)(a)1, Stats., says "'Building' means any structure used for sheltering people, machinery, animals or plants; storing property; or working, office, parking, sales or display space."

Case law has ruled that a structure is a machine if it does work. The incidental or occasional presence of employees does not destroy the exemption, but permanent work stations would. One case said that steel columns supporting both a building and an exempt crane are taxable as part of the building. Unique or specialized type structures ruled to be classified exempt M&E by case law includes, but are not limited to the following:

- attemporators functioning as giant air conditioner/humidifier;
- malt aging silos that house an organic change;
- kilns functioning as giant ovens;
- beer aging/fermentation cellars;
- malt houses functioning as germinating compartments; and
- graving docks functioning as conveyors (launching), work platforms (like a hoist), and huge measuring instruments (plane for alignment of parts).

Parts of buildings can be exempt. Section 70.11(27), Stats., states in part, "Machinery and specific processing equipment; ... regardless of their attachment to real property, but not including buildings." Section 70.11(27)(a)2, Stats. states in part, "Machinery" means a structure or assemblage of parts..." Therefore, a machine can be a structure. An example of a machine being a structure and part of a building is a three story building with the second floor functioning as a germination compartment. The second floor is an exempt machine while the first and third floors are taxable as buildings.

The term "buildings" includes all structural and mechanical components as well as components used for sanitary requirements, human comfort, human safety, storage or necessary for the protection or operation of processing machinery and equipment. Building structural and mechanical components include heating, air conditioning, ventilating humidification and dehumidification components.

If an exempt machine has an external "skin" directly affixed to it, the "skin" is considered part of the machine and exempt, but if the machine is free standing within a structure, the structure is considered a taxable building.

10-15 REVISED 12/04

#### DEFINITION OF "PRODUCTION PROCESS"

Section 70.11(27)(a)5, Stats., says, "'Production process' means the manufacturing activities beginning with conveyance of raw materials from plant inventory to a work point of the same plant and ending with conveyance of the finished product to the place of first storage on the plant premises, including conveyance of work in process directly from one manufacturing operation to another in the same plant, including the holding for 3 days or less of work in process to ensure the uninterrupted flow of all or part of the production process and including quality control activities during the time period specified in this subdivision but excluding storage, machine repair and maintenance, research and development, plant communication, advertising, marketing, plant engineering, plant housekeeping and employee safety and fire prevention activities; and excluding generating, transmitting, transforming and furnishing electric current for light or heat; generating and furnishing steam; supplying hot water for heat, power or manufacturing; and generating and furnishing gas for lighting or fuel or both."

For purposes of defining the production process, a "plant" is a manufacturing facility at a single physical location. A "single physical location" is defined as one that receives material to be processed or stored via public street, airway, railway or waterway. A "single physical location" may be comprised of separate buildings on one parcel or several contiguous parcels (See Figure 10-6). However, when stored or processed material moves on a public street, airway, railway or waterway, regardless of type of vehicle, its destination is considered a "single physical location" different from its point of origin (See Figure 10-7). If a manufacturer has received permission from a municipality to move material across a public street by unlicensed vehicle, i.e., forklifts going across a dead-end street, then the "single physical location" would extend across that public street.

The beginning of the production process is illustrated by, but not limited to the following:

- in dairies, it begins where the unprocessed milk is moved from a storage tank. The act of adding a skim powder to the unprocessed milk is incidental to the primary purpose of the tank which is raw material storage;
- in mining, it begins with the stripping off of the overburden;
- in publishing and printing, it begins after the written material, artwork or photograph has been created and selected for printing;
- in typesetting, it begins with converting images into standardized letter forms of a certain style which are usually hyphenated, justified and indented automatically by mechanical or electronic means; and
- in plate making, it begins when camera ready copy is photographed.

The end of the production process is illustrated by, but not limited to the following:

• in magazine and catalog printing it ends with the packaging of the printed material in postal carrier order. Demographic or customer specific binding and ink-setting are included in the production process.

The production process does not include the removal of waste material from an exempt machine. Equipment performing this function would likely qualify as exempt waste treatment equipment (see M&E VERSUS WASTE TREATMENT later in this chapter).

"Research and development" means:

- developing a new product or improving an existing product, including manufacturing the sample product at pilot
  plants for employee or consumer testing (unless sold to consumers);
- designing specifications for products at testing labs;

10-16 REVISED 12/04

- designing new products with computers or mainframe terminals; and
- creative work done by authors, reporters, artists, ad agencies, photographers and similar activities.

"Plant engineering" means designing products, producing blueprints, determining product specifications and determining manufacturing instructions, processes or steps by manual or electronic means.

"Plant communication" means delivering or transferring product specifications or instructions for the step by step flow of the production line. It may be done by manual, mechanical or electronic means. A computer that actually operates an exempt machine is exempt as part of the machine.

"Research and development", "plant engineering" and "plant communication" do not include the following activities which are considered exempt:

- reporters and ad takers at newspapers using mainframe terminals which replace typesetting equipment where little
  of the text is subsequently changed;
- processing of a photograph at a newspaper after it has been selected as the one to print;
- production of software that will be permanently imbedded in a computer as a component of a manufactured product such as an automobile or a computer numerically controlled machine product; and
- production of electronic templates or patterns for a specific machine by computer. The production of jigs, fixtures and patterns is a manufacturing process regardless of the method of production.

"Advertising" and "marketing" includes the printing of advertisements or brochures by a manufacturer who does not print material for the trade.

#### **DEFINITION OF "STORAGE"**

Section 70.11(27)6m, Stats., says, "'Storage' means the holding or safekeeping of raw materials or components before introduction into the production process; the holding, safekeeping or preservation of work in process or of components outside the production process; and the holding or safekeeping of finished products or of components after completion of the production process; whether or not any natural processes occur during that holding, safekeeping or preservation; but 'storage' does not include the holding for 3 days or less of work in process to ensure the uninterrupted flow of all or part of the production process" (See Figure 10-8).

Only the normal workdays of a specific manufacturer's normal workweek are considered in application of the 3 day rule for work in process.

Property used to store raw material or finished product is taxable regardless of the length of time the material or product is stored (the 3 day rule only applies to storage of work in process).

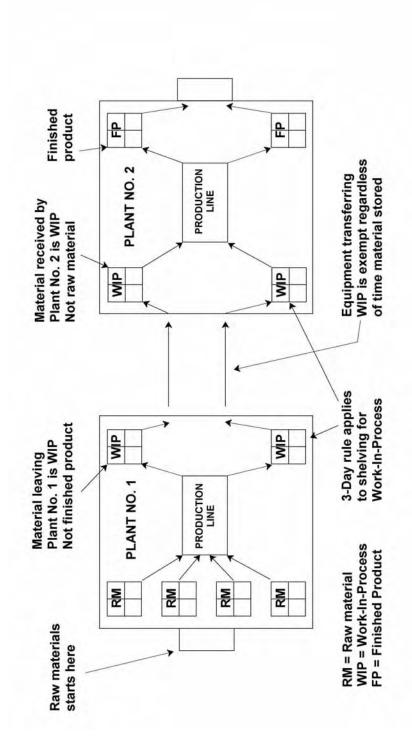
"The holding or safekeeping of raw materials or components before introduction into the production process" may occur at the beginning or anywhere along the production line of a plant.

Hopper-feed tanks directly affixed to an exempt machine are part of the machine and exempt. Directly affixed means bolted, welded or permanently fastened to the machine. It doesn't mean connected by pipes, wires or hoses. A hopper-feed tank that is freestanding from the exempt machine is taxable raw material storage equipment. The production process begins where the conveyor begins movement of material from the freestanding tank.

Taxable storage equipment includes equipment used to create an artificial environment for preserving raw material, work-in-process more than three days and finished product. It also includes equipment used to maintain that material in a certain physical state (gas, liquid, powder, etc.). Storage equipment includes equipment for heating, cooling, humidifying, dehumidifying, etc. such material. It also includes structures or equipment used to dry grain for storage purposes.

10-17 REVISED 12/04

Figure 10-6
Single Physical Location – Multiple Buildings



# Figure 10-7 Two Physical Locations For One Manufacturer

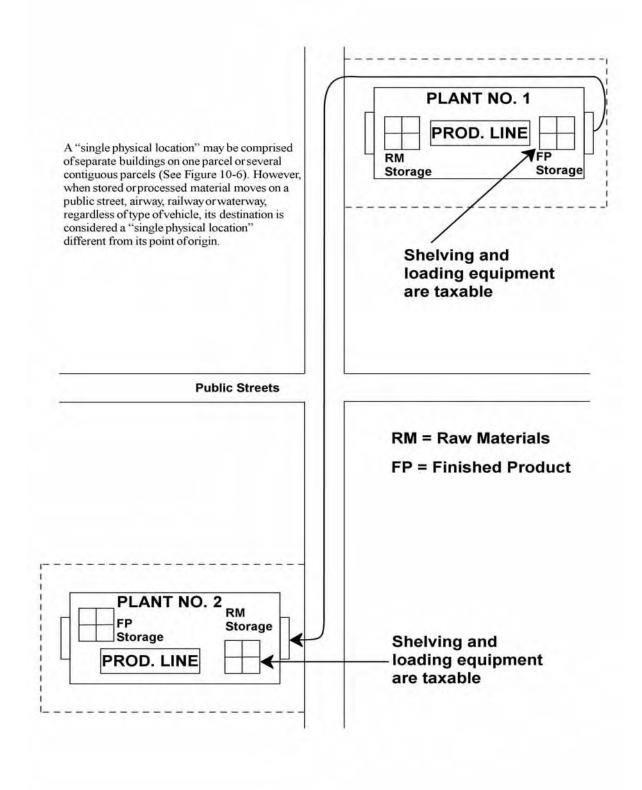
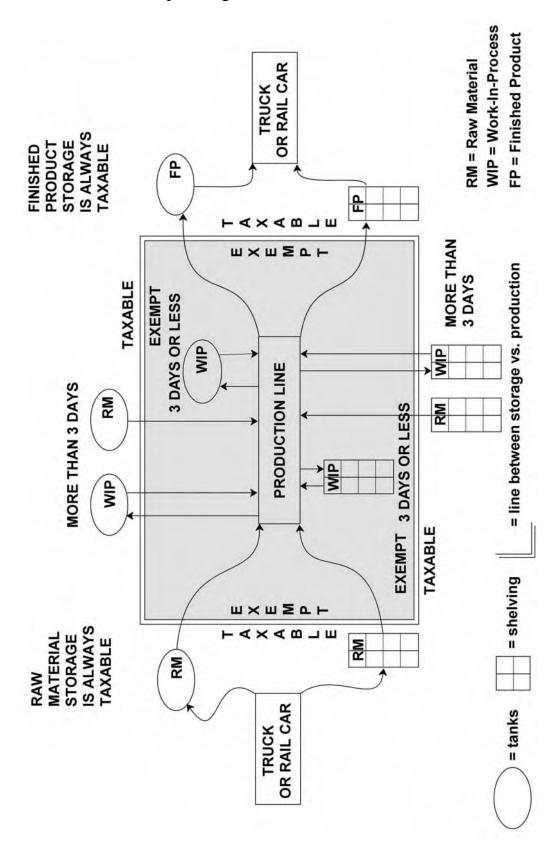


Figure 10-8 Interpreting S. 70.11(27) Wis. Stats. "3 Day Storage" For Work in Process



Computer related storage equipment that is exempt under s.70.11(39) includes, but is not limited to the following:

- F storage units at a newspaper that hold wire service news items typically more than 3 days;
- computer disk storage units that store software modules before being processed into finished product software. The finished product software, a component of a manufactured product, is then loaded into a computer.
- file servers used in pre-press work for the printing industry that store image files as raw material, work-in-process, or finished product; and
- file servers used in the machining industry to store exempt machining (application) software when not in use.

#### **DEFINITION OF "USED DIRECTLY"**

Section 70.11(27)(a)7, Stats., says "'Used directly' means used so as to cause a physical or chemical change in raw materials or to cause a movement of raw materials, work in process or finished products."

Property used to create an artificial environment that directly causes necessary changes to work in process (value added) is "directly used" and exempt. Property that does not add value, but only maintains or preserves value is not "used directly," but is taxable storage equipment. Examples of preservation include preventing spoilage, maintaining a specific physical state or preventing the occurrence of unnecessary natural processes. Property used to protect materials from the weather or elements is buildings or building components. Exempt property "directly used" to create an artificial environment that directly changes work in process (value added) includes, but is not limited to the following:

- kilns used for drying or heating bricks, lumber, malt, pottery or other material that is work-in-process;
- heating equipment that slowly dries lumber (pre-dryers) or that cures or smokes meat that is work in process;
- humidification/dehumidification equipment that causes a necessary change to work in process, such as the
  germination of malt, curing of meat, creating flexibility in wood necessary for the woodworking process, or
  reduces static electricity in materials used in the printing process;
- refrigeration equipment that controls the necessary fermentation or aging of beer, that causes the rigidity in foodstuffs necessary for the manufacturing process or that quick freezes food stuff as part of the packaging process;
- air filtering equipment and building components exceeding that needed for normal building functions. They must reduce contamination of work-in-process from dust or foreign particles normally found in the air, not that resulting from a process. An example is equipment used in the assembly and production of electronic devices; and
- structures directly containing artificial environments such as those described above, when the use for sheltering people, machinery or for storing property is less than 5% of total use and there are no fixed or permanent work stations.

Property that preserves, maintains or protects, that is not "used directly" includes, but is not limited to the following:

- refrigeration equipment that preserves foodstuffs as work in process such as that found in meat packing plants, frozen food plants or canning plants;
- equipment maintaining work in process in the same gaseous or liquid state it was as raw material;
- clean in place (CIP) chemical storage vessels and CIP pumps and piping not affixed to and not an integral part of an exempt manufacturing machine; and
- air filtering equipment that reduces air contamination of work in process from dust or foreign particles produced by a manufacturing process (may qualify under waste treatment exemption).

10-21 REVISED 12/04

#### **DEFINITION OF "USED EXCLUSIVELY"**

Section 70.11(27)(a)8, Stats., says "'Used exclusively' means to the exclusion of all other uses except for other use not exceeding 5% of total use."

When equipment or structures are used to create an artificial environment to cause a necessary change to work in process (value added and exempt) and also storage (no value added and taxable), taxability is determined by whether the taxable use is more than 5% of total use. Two criteria that can be used to apply the 5% rule are time and floor area.

If the equipment or structures perform the dual uses sequentially and not simultaneously, then time is the proper criterion. Two examples are the following:

- a freezer structure or room is used first for quick freezing a foodstuff (exempt) and then for frozen storage of the foodstuff (taxable). If the average unit produced spends more than 5% of total time in frozen storage, the refrigeration equipment would be taxable. The structure would be a taxable building; or
- a structure or room is used part of the year for pre-drying lumber (exempt) and part of the year for simple storage of the lumber. If it is used more than 5% of the year for storage as opposed to drying, the structure would be a taxable building. The heating equipment is taxable unless only operated during the pre-drying process, then it would meet the exclusivity test and be exempt.

If the equipment or structures perform dual uses simultaneously then floor area is the proper criterion. Two examples are the following:

- the taxable and exempt uses occur in separate and distinct areas of a structure. If the taxable use occupies more than 5% of the floor area, the equipment and structure are taxable. A structure divisible by walls or floors, is partially exempted.
- dual uses occur simultaneously, but not in separate and distinct areas. If taxable use occupies more than 5% of the floor area daily the equipment and structure are taxable.

Manitowoc Co. v. City of Manitowoc (Court of Appeals) (1985) regarding the taxability of steel columns that simultaneously supported both exempt cranes and the building said, "The court noted that the columns supporting the building cannot be segregated into 'building columns' and 'crane columns.' The columns used for the crane work also support the building. They are therefore part of the building and, hence, they are 'building components'". Therefore, when dual uses occur simultaneously and there is no unit of measure for the two uses, the property should be taxed.

In construing a statute, an agency should avoid an interpretation which would lead to an absurd result even though it must disregard the strictest reading of the law. Therefore, there are two cases where something less than absolute exclusivity is allowed exemption. One is when a manufacturer has a group of fungible (any unit can replace another unit) machines used at different times for exempt and taxable purposes. The allocation of the machines between exempt and taxable uses is determined by the number of machines normally performing each function. For example, if 10 forklifts are used for production and warehouse activities, and 2 forklifts are normally found in the warehouse and 8 in the production line, then 2 are allocated taxable and 8 exempt. It would be absurd to require the manufacturer to keep the machines segregated. The other case is when an establishment produces products that are sold both on a wholesale basis (manufacturing) and on a retail basis (retail trade), and the two activities are not separate and distinct. And, the establishment is classified manufacturing because more than 50% of the sales are on a wholesale basis. Even though the production equipment produces product at times for retail sale, the equipment still qualifies for exemption. To classify an establishment manufacturing and then determine that there was no exempt manufacturing equipment would be an absurd result.

#### **M&E VERSUS S. 70.11(39) COMPUTER EXEMPTION**

Section 70.11(39) exempts specific computers, including, " ... mainframe computers, minicomputers, personal computers, networked personal computers, servers, terminals, monitors, disk drives, electronic peripheral equipment, tape drives, printers, basic operational programs, systems software and prewritten software." The section excludes from exemption the following, "... custom software, fax machines, copiers, equipment with embedded computerized components or telephone systems, including equipment that is used to provide telecommunications services, as defined in s. 76.80(3)." Therefore, all of a manufacturer's computers are exempt. Those not exempt as manufacturing M&E, are exempt under s. 70.11(39).

10-22 REVISED 12/04

A computer may perform both M&E and non-M&E functions. Computers used more than 5% for non-manufacturing functions, that do not qualify as exempt M&E, are exempt under s. 70.11(39).

#### **M&E VERSUS WASTE TREATMENT**

In addition to the manufacturing machinery and equipment exemption found in s. 70.11(27), there is a separate exemption for property used for waste treatment which is described in Section 70.11(21). Chapter 6, page 6-5 provides information and definitions regarding the waste treatment exemption. Sometimes manufacturing M&E property and exempt waste treatment property are contiguous or intermingled within a manufacturing plant. It is important to identify where one activity ends and the other begins because land, buildings and storage functions are exempt under the waste treatment exemption, but taxable under the M&E exemption.

Section 70.11(21)(a), Stats., says "All property purchased or constructed as a waste treatment facility used exclusively and directly to remove, store, or cause a physical or chemical change in industrial waste or air contaminants for the purpose of abating or eliminating pollution of surface waters, the air, or waters of the state if that property is not used to grow agricultural products for sale and, if the property's owner is taxed under ch. 76, if the property is approved by the department of revenue. According to 70.11 (21)(ab)

- 2. "Industrial waste" means waste resulting from any process of industry, trade or business, or the development of any natural resource, that has no monetary or market value, except as provided in subd. 3.b. and that would otherwise be considered superfluous, discarded or fugitive material. "Industrial waste" does not include other wastes, as defined in s. 281.01(7).
- 3. "Used exclusively" means to the exclusion of all other uses except any of the following:
  - a. For other use not exceeding 5 percent of total use.
  - b. To produce heat or steam for a manufacturing process, if the fuel consists of either 95 percent or more industrial waste that would otherwise be considered superfluous, discarded, or fugitive material or 50 percent or more of wood chips, sawdust, or other wood residue from the paper and wood products manufacturing process, if the woodchips, sawdust, or other wood residue would otherwise be considered superfluous, discarded, or fugitive material.

If a manufacturer's process produces waste, any property used to remove the waste from the production line, alter it or store waste is exempt waste treatment property.

If the primary manufacturing process produces a by-product that is sold or reused by the manufacturer, any property used to remove the by-product from the production line or process it is exempt M&E. Property used to store the by-product as raw material or finished product is taxable M&E.

If the manufacturer's process produces waste which is then processed into a by-product for sale or reuse by the manufacturer, property moving the waste from the primary production line or storing it prior to further processing is exempt waste treatment property. Property used to further process the material into a by-product and move it to storage is exempt M&E. Property used to store the by-product as finished product if it is sold, or as raw material when it is reused, is taxable M&E. A hypothetical example could be a paper manufacturer who collects the waste sludge, completes a granulation process on the sludge (adds value) and then sells the resultant by-product as cat litter and as a carrier for agricultural chemicals. Processing a waste into a by-product which is sold is manufacturing even if the activity does not turn a profit. This may occur when it's less expensive to process the waste into a by-product than it is to ship it to a landfill.

The compacting or baling of clean waste paper, not mixed with other solid waste, at the plant of a waste processor is an exempt manufacturing activity and not a waste treatment activity. Compacting or baling waste paper or cardboard at non-waste processing businesses or at collection points of waste processors, is not an exempt manufacturing activity nor an exempt waste treatment activity. It is a transportation activity because the primary purpose is maximizing the load transported.

10-23 R. EFF. 1/09

#### MANUFACTURING PROPERTY VALUATION

#### **ANNUAL MARKET VALUE ASSESSMENT**

The annual assessment of manufacturing property is based on an analysis of the self-reporting forms in conjunction with cyclical audit, physical inspection and appraisal. The self-reporting forms are used by manufacturers to report the property they own and any changes that have taken place since the last assessment date. The Department of Revenue has issued three forms to be used by the owners of manufacturing property.

#### REAL ESTATE SELF-REPORTING FORM (M-R)

This form is used by the owners of manufacturing real estate. The first page includes space for the owner to report any change in name and address and to report the location of the property.

Schedule B is used to summarize the various types of changes made to the real property. The value derived on each of the different schedules is carried forward to Schedule B. The owner also reports any sale that has occurred since the last assessment date.

Schedule YR is used by the owner to list the real estate asset accounts for a parcel, such as land and buildings. The owner reports the original cost balance in each of these accounts as of the last assessment date, any additions or deletions, and the balance as of this assessment date.

A page is provided for a sketch of any construction begun and/or completed in the last assessment year. Schedule R-1 is used to give information on the cost and type of materials used in the new construction. The owner reports the total cost of construction upon completion multiplied by the percentage of completion as of the assessment date. From this amount the owner subtracts the amount of this new construction reported in previous years.

On Schedule R-2 the owner reports any remodeling of existing structures. The owner should state in detail what was done and in which building the remodeling took place. This should include how much area was involved, what was replaced, and the costs involved. If the owner feels that the costs involved do not reflect the effective increase in value, the owner's estimate of increased value should also be listed.

On Schedule R-3 the owner reports in detail any demolition of real property. This should include what was done and to what building. The owner also includes the estimate of loss in value to the building or property as a result of the demolition.

On Schedule R-4 the owner reports any new land improvements. This would include the costs of such items as paving, landscaping, railroad siding, and sewer and water systems. The owner should also report the area covered by the land improvement. For example, the owner should include the area and thickness of any new paving.

Schedule R-5 is used to identify whether existing leases are market rentals or are between related parties.

Schedule R-6 is used by the owner to report all changes in the status of waste treatment real estate items on the parcel. It may include new buildings, building additions or demolitions, change in area of land used for waste treatment, change in use of crops on vacant land or the fact that it is no longer being used for waste treatment.

The owner only needs to complete those schedules that are applicable. For example, if the owner has done some remodeling but has no new construction, demolition or land improvements; only Schedule B, YR, and R-2 would need to be completed. If the real estate is leased to a manufacturer, Schedule R-5 would also be completed.

10-24 REVISED 12/04

#### PERSONAL PROPERTY SELF-REPORTING FORM (M-P)

This form is used by the manufacturer to report all of its personal property located in a municipality. The form includes space for the owner to report any change in name or address and the location of the property. In addition, there are a number of schedules for the owner to complete.

Schedule A is a summary of the schedules that report taxable personal property. After each of the schedules is completed the values are carried forward to Schedule A.

Schedule YP is used by the manufacturer to list the personal property accounts within the municipality, such as manufacturing machinery and equipment; furniture, fixtures and office equipment; leasehold improvements; and projects in progress. The owner lists the original cost balance in each account as of the last assessment date, any additions or deletions, and the balance as of the current assessment date.

The manufacturer reports the total of all equipment lease or rent payments. Schedules L or LC must also be completed as explained below and should correlate with this entry.

Schedule S is used to report non-production supplies. This would include those items which are not resold by the taxpayer but are used in the normal course of business. Supplies include office supplies, research and development materials, wrapping materials, selling and advertising supplies, and janitorial and cleaning supplies.

Schedules M, D, C, and F are used for the following personal property:

- M Machinery, Tools, Patterns and Shop Equipment
- D Copiers, Telephone Systems and Equipment
- C Computers and software exempt under s. 70.11(39), computers and software exempt as M&E and fax machines not used as copiers
- F Furniture, Fixtures, and Office Equipment

The original cost of assets is reported by year of acquisition as of the last assessment date. Next, the original cost of additions and deletions are reported by year of acquisition. The additions and deletions are either added to or subtracted from the original costs as of last year's assessment date to yield the original cost by year of acquisition as of the current assessment date. For Schedule M, exempt assets are then deducted. The resulting balance is then multiplied by a conversion factor which adjusts for cost increases and depreciation to produce an estimate of the "true cash value" of the assets. This procedure is more fully explained in Chapter 16, Valuation of Fixed Assets. For field audit purposes, the manufacturer must keep a schedule at their place of business showing all M&E assets and how they are reported (taxable or exempt).

Schedule L and LC are used for leased personal property. The manufacturer should report: the name and address of the owner; the type of equipment; the quantity; the brand name and model number of the equipment; the gross annual rent; and the manufacturer's estimate of value as of the assessment date.

Schedules B, LI, O, LB, and MH use similar formats for reporting assets. The manufacturer reports a description of the property, the year acquired, the cost of acquisition, and the manufacturer's estimate of value as of the assessment date.

Schedule B - This schedule is used to report Boats and Watercraft subject to Wisconsin general property taxation.

Schedule LI - Is for reporting all leasehold improvements. These are real estate components owned by someone other than the land and building owner.

10-25 REVISED 12/06

Schedule O - Is for reporting all other taxable personal property not reported on another schedule. Two examples are taxable equipment indirectly related to waste treatment and expensed property normally reported on other schedules. The manufacturer should give an adequate description of the property to enable the Department to determine if it should be assessed as real or personal property.

Schedule LB - Is for reporting all buildings on leased land. They are real estate items owned by someone other than the landowner. The Department values them like other real estate.

Schedule MH - Is for reporting mobile homes that serve as the principal dwelling of an owner. Manufacturers using them as offices, storage buildings, or as residences for employes must report them on Schedule O.

Wisconsin Statutes Section 70.35(3) states that personal property returns filed with the local assessor are confidential records of the assessor's office. This statute also applies to Manufacturing personal property forms (MP) filed under Section 70.995(13).

#### LEASED EQUIPMENT SELF-REPORTING FORM (M-L)

This form is used by anyone who owns and leases personal property to a manufacturer. On this form the owner reports: the name of the lessee and where the equipment is located; the type of equipment; the quantity; the brand name and model number of equipment; lease dates and number; the year manufactured or acquired; the cost or price; the gross rent; whether it is a capitalized lease; and the owner's estimate of value.

#### **M&E ASSET LISTING**

A manufacturer must file an M&E asset listing to initially get any of its M&E exempted. Failure to file it results in taxing all of the manufacturer's M&E. The listing should accompany the manufacturer's initial M-P Form. Listings provided in subsequent years will not result in retroactive exemption. Simply completing the M-P Form's Schedule M is not adequate because it only includes costs and does not identify the assets reported. Since first-time filers lack experience regarding the M&E exemption, the Department needs to review their initial classification of M&E assets. This prevents erroneous exemption or taxation, omitted property (should the manufacturer move before a field audit is done) and omitted property assessments when a field audit is done.

The manufacturer must update and maintain the M&E asset listing annually. Failure to provide a complete and usable listing for the field audit, results in taxable M&E estimated at 20% of the total M&E account value. Insuring assessment of all taxable value is the goal.

#### **PENALTIES**

The law provides penalties for failure to file any of the required forms by the due date or by any extension of the date that has been granted. Section 70.995(12)(c), Stats., states "...the taxpayer shall pay to the department of revenue a penalty of \$25 if the form is filed 1 to 10 days late; \$50 or 0.05% of the previous year's assessment, whichever is greater, but not more than \$250 if the form is filed 11 to 30 days late; and \$100 or 0.1% of the previous year's assessment, whichever is greater, but not more than \$750, if the form is filed more than 30 days late." Equipment lessors must file one M-L Form for each of the Department's administrative areas where they lease to a manufacturer. Failure to file results in issuance of a filing penalty. The department shall not enter a penalty if the department did not assess the property during the previous year. Penalties are due and payable to the department 30 days after they are assessed and are delinquent if not paid on or before that date. The department may refund all or part of any penalty it assesses under this paragraph if it finds reasonable grounds for late filing."

10-26 REVISED 12/06

#### **BUSINESS AND PROPERTY CLASSIFICATION INDEX**

	Page(s)
Activities done on behalf of primary manufacturer	
Activities in support of manufacturing	
Activities NOT in support of manufacturing	
Activities NOT separate and distinct	
Asphalt batching plant	
Auxiliaries	
Bakery	
Beer, wine producers	5, 10
Break bulk	
Cabinet shops.	5
Candy stores	5
Ceramic shops	
Construction	5
Custom tailors	
Cut off date for classification	3
Entire productive process	7
Establishment	7
Factory basis	
Gravel crushing plant	
Hazardous waste facilities	4
Ice cream parlors	
Incidental processing	4
Mining	4
Omitted property	13
Optical goods	5
Over the counter sales	
Photo finishing	4, 10
Physically dispersed operations	10
Primary activity	
Prototype manufacturers	
Quarry	
Real estate parcel classification	13
Remanufacturing vs. repair	
Research & development services	
Retail trade	
Road contractor	
Scrap metal	
Separate & distinct activities	9
Services	
Sheet metal contractor	
Shop vs. installation rule	
Slaughtering operations	
Source of revenue rule	
Substantial use	
Terminated, classification	
Truss fabrication at lumber yard	
Vacant property	
Value added	
Waste processors	
Waste transfer stations.	
Water bottlers, distilled, spring	
Wholesale trade	Λ

#### **EXEMPT M&E INDEX**

	Page(s)
3-day rule - work-in-process	17, 20
Advertising printing	
Air compressors	15
Air filtering equipment & building comp's	21
Allocation of machines	22
Artificial environment	
Attemporators	14
Beginning production process	16
Brewery aging & fermentation cellars	14
Building	
By-product	23
Columns - steel, dual use	22
Computer disk storage units	
Computers	
Copy machines	
Dairies	
Dual use	
Electric motors	
Electronic templates and patterns	
End of production process	
External "skin"	
Forklifts	
Fungible equipment	
Germination compartments	
Graving docks	
Head houses	
Hopper-feed tank	
Humidification/dehumidification	
Industrial waste	23
Kilns	
Machinery	
Mainframe terminals	
Malt aging silos	
Manufacturing	
Mining	
Packaging equipment	
Plant	16
Plate making	
Power wiring	
Production process	
Publishing and printing	
Quality control equipment	
Refrigeration	
Retroactive taxing	
Retroactive exemption, not allowed	
Retroactive taxing, not done	
Single physical location	
Specific processing equipment	
Storage	
Typesetting	
Used directly	
Used exclusively	
Waste treatment	
11 HOLD II DHILLIULL	

#### TELEPHONE COMPANY ASSESSMENT

#### ASSESSMENT NOTICES, TAX BILLS, AND THE APPEAL PROCESS

Section 76.81 says, "There is imposed a tax on the real property of, and the tangible personal property of, every telephone company... Except as provided in s. 76.815, the rate for the tax imposed ... is the net rate for the prior year for the tax under Chapter 70 in the taxing jurisdictions where the description or item is located." Taxing jurisdictions consist of the municipality, county, state, school district, technical college district, town sanitary district, public inland lake protection and rehabilitation district, and metropolitan sewerage district.

The first step in the tax calculation process is equating the full-value assessments to the assessment level for all other property within the individual taxation district. Then the equated assessment is multiplied times the combined tax rate (based on assessed value) for the taxation district.

Assessment notices and tax bills are generally mailed to telephone companies by October 1. Payment of the tax bill is due November 10. The Section attaches a property list with all assessments to each company's tax bill.

Companies may appeal assessments. A company with a question about the assessment should first contact the Department of Revenue office that made the assessment. Sometimes, the question arises because of a mathematical error made either in completing or auditing the return or because of a misunderstanding of the assessment process. The Section can resolve these situations without the need for formal appeal. If not satisfied, or if the question concerns the valuation of the property, then the company can go through the appeal process. Companies may appeal the market value shown on the assessment notice to Dane County circuit court within 30 days of issuance of the notice.

#### REFERENCE OF OTHER STATUTES IN THE TELEPHONE COMPANY TAX SECTIONS

Section 76.84(4) says, "Sections 76.03(4), 76.05, 76.06, 76.075, 76.08, 76.09, 76.13(1), (2) and (3), 76.14, 76.18, 76.22, 76.23, 76.25 and 76.28(4) to (6), as they apply to the tax under subchapter I, apply to the tax under this subchapter." Subchapter I covers Public Utilities and Subchapter IV covers the Telephone Tax. Therefore, even though a cross-referenced section may say Alight, heat and power" companies and not mention telephone companies, under s. 76.84 that section applies to telephone companies.

#### CALENDAR OF EVENTS FOR TELEPHONE COMPANY ASSESSMENT

Date	Activity
January 1	DOR mails telephone property report form (T-forms) and property list to telephone companies. Date of assessment of telephone company property.
March 1	Completed T-forms due to DOR. Last day for telephone company to request filing extension from DOR.
March-Sept.	DOR processes T-forms and determines annual assessments.
May-Jan.	Appraisal and field audit of telephone company property.
Early Oct.	Assessment notices and tax bill sent to telephone companies.
Oct. – Nov.	Appeals must be filed within 30 days of notice of assessment.

10-29 REVISED 12/04

#### DEFINITION OF TELEPHONE COMPANY

#### **Activities Included in the Definition of Telephone Company**

Section 76.80(4) says, "'Telephone company' means any person that provides to another person telecommunications services, including the resale of services provided by another telephone company." Section 76.80(3) says, "'Telecommunications services' means the transmission of voice, video, facsimile or data messages, including telegraph messages, ..." To qualify as a telephone company, a business must have "transmission facilities," or provide "telecommunication services.

Telephone companies include local exchange, competitive local exchange, inter-exchange, digital subscriber line, commercial mobile service (cellular), reseller and pay phone companies. Also included as part of a "telephone company" are service centers, stores or kiosks they operate to provide customer service, in addition to selling telephones.

#### **Subsidiary Activities in Support of the Telephone Company**

A circuit court decision in T. Pewaukee v. Ameritech Services Inc., case number 98CV646, said subsidiary support services done for a telephone company are included as telephone company operations. The decision said a subsidiary that "provides centralized computer, purchasing and other services for the benefit of the AOC telephone companies" is exempt from taxation pursuant to section 70.112(4) which includes property of a telephone company." The court said these activities meet the standard of "used and useful" in the operation of the telephone companies business.

#### **Activities Excluded from the Definition of Telephone Company**

Section 76.80(3) says, "'Telecommunications services' means ..., except that 'telecommunications services' does not include cable television, radio, one-way radio paging or transmitting messages incidentally to transient occupancy in hotels, and defined in s. 354.61(3)."

Section 76.80(4) says, "Telephone company' does not include a person who operates a private shared telecommunications system, as defined in s.196.201(1), and who is not otherwise a telephone company." Section 196.201(1), Stats., says "In this section, 'private shared telecommunications system' means ... to provide telecommunications service through privately owned customer premises ... or ... where the cost of service is shared ... persons who are not affiliated interest under s. 196.52, and where ... not used to offer telecommunications service for sales directly or indirectly to the general public." Therefore, a trucking company's 2-way radio service used solely for its own business, is not a telephone company. Neither is a company providing 2-way radio service to trucking companies or others, unless interconnected with the public switched networks. To qualify as a "commercial mobile service" the system must interconnect with public switched networks.

Internet Service Providers (ISP) are not telephone companies and are subject to local assessment. An ISP provides content but not transmission. Examples of ISP's include businesses like America On-Line (AOL), Excite, and Yahoo! Such things as computers, modems, and routers are exempt as computer equipment under section 70.39. The exemption, however, terminates at the hub connecting the computer equipment to the transmission line. If a telephone company offers a separate and distinct ISP service, it should be locally assessed. A definition of "separate and distinct" follows under the description of Personal Property Account Classification. Other non-telephone company activities include but are not limited to:

- Service centers, stores or kiosks operate by non-telephone companies or "Authorized Dealers," (Radio Shack, etc.) on behalf of a telephone company;
- Printing and publishing telephone book yellow pages;
- Bars, restaurants and gas stations that secondarily own a few semi-public pay phones for clientele.

10-30 REVISED 12/04

#### PERSONAL PROPERTY ACCOUNT CLASSIFICATION

#### **Multiple Activities Are Separate and Distinct**

The Department uses a 2-step process to classify the personal property of companies with multiple activities. The first step is to determine if the two activities are separate and distinct. For purposes of business classification, an establishment is defined as an economic unit, generally at a single physical location where business is conducted or where services are performed. Where distinct and separate economic activities are performed at a single physical location, each activity should be treated as a separate establishment wherever all the following occur:

- Employment in each economic activity is significant; and
- Separate reports can be prepared on the sales or receipts, number of employees, their wages and salaries and other establishment type data.

The Department defines "significant employment" as at least one full-time employee totally dedicated to the activity.

The Department will assess and tax the personal property of separate and distinct telecommunications activities at the same location as a non-telecommunication activity. Likewise, municipalities will tax separate and distinct non-telecommunication activities at the same location as a telephone company.

Examples include, but are not limited to the following:

- A separate and distinct internet service provider activity (non-telecommunications) at a telephone company (telecommunications) is taxed locally;
- A separate and distinct cable television activity (non-telecommunications) at a telephone company is taxed locally;
- A separate and distinct internet access provider activity (telecommunications) at a cable television company (non-telecommunications) is taxed by the State.
- A separate and distinct telephone service activity (telecommunications) at a cable television company (non-telecommunications) is taxed by the State.

#### **Multiple Activities Are Not Separate and Distinct**

The Department classifies establishments by their primary activity. The principal service rendered determines primary activity. "Value added" best determines principal product of the establishment. Value added is rarely possible to obtain. Other criteria to determine the primary activity are value of production, value of receipts or revenues, value of sales, and employment or payroll.

There are businesses with telecommunications and non-telecommunications activities that are not separate and distinct (converged services). Telephone company classification depends on the primary (more than 50%) source of revenue. Examples of such businesses include, but are not limited to the following:

- Telephone companies who also provide cable television activity using the same distribution/transmission system;
- Telephone companies who also provide an internet service provider activity using the same equipment;
- Cable television companies who also provide telephone service using the same distribution/transmission system.
- Cable television companies who also provide high-speed internet access using the same distribution/transmission system.

#### ASSESSMENT OF LEASED PROPERTY AND PROPERTY ON EASEMENTS

Section 76.03(4) says, "Every person, company or companies, as defined in s. 76.02, shall be the representative of

10-31 REVISED 12/04

every title and interest in the property so operated or used either as owner, lessee or otherwise, and notice to the operating and using company or companies shall be notice to all interests in the property for the purposes of taxation. The assessment and taxation of the property of any company in the name of the operating or using company or companies shall be deemed and held an assessment and taxation of all the title and interest in such property of any kind or nature." According to Wisconsin Telephone Company vs. Milwaukee, 85 WIS. 2d 447, 271 N.W. 2d 362 (1978), use is the criterion for classification as property subject to the telephone company tax, not ownership. Property owned by a telephone company and leased to a nonoperator is not subject to the telephone tax. Where a telephone company is the lessee of personal operating property, the telephone company is listed on the state assessment roll, not the owner. Government property leased and used for operating property is taxable to the telephone company, except for property leased from a water utility formed under s. 198.22, Wis. Stats.

Some telephone company property is on right-of-way easements. Such property is assessed to the telephone company as personal property and the land is assessed by the municipal assessor to the owner of the land.

Some businesses lease tower space to telephone companies for placement of antennae. The Section assesses towers predominantly used by telephone companies. A tower may be predominantly used by telephone companies, also have non-telephone company users, and be owned by a non-telephone company business. In that case, the Section will assess the tower to the non-telephone company business. Municipal assessors assess towers predominantly used by non-telephone company businesses. Factors the Section considers in deciding predominant use include, but are not limited to, number of users and income.

#### CLASSIFICATION OF REAL ESTATE WITH A COMBINATION OF USES

2001 Wis. Act 16 created Section 70.112(4)(b) to be effective for the January 1, 2003 assessment. It states, "If real or tangible personal property is used more than 50%, as determined by the department of revenue, in the operation of a telephone company that is subject to the tax imposed under s. 76.81, the department of revenue shall assess the property and that property shall be exempt from the general property taxes imposed under this chapter. If real or tangible personal property is used less than 50%, as determined by the department of revenue, in the operation of a telephone company that is subject to the tax imposed under s. 76.81, the taxation district in which the property is located shall assess the property and that property shall be subject to the general property taxes imposed under this chapter."

#### SECTION 70.11(39) COMPUTER EXEMPTION AND TELEPHONE COMPANIES

Section 70.11(39) exempts specific computers, including, "... mainframe computers, minicomputers, personal computers, networked personal computers, servers, terminals, monitors, disk drives, electronic peripheral equipment, tape drives, printers, basic operational programs, systems software and prewritten software."

The section excludes from exemption the following, " ... custom software, fax machines, copiers, equipment with embedded computerized components or telephone systems, including equipment that is used to provide telecommunications services, as defined in s. 76.80(3)."

A computer may perform both telecommunications services (transmission) and non-telecommunications functions (administration). Computers used more than 50% for telecommunications services are taxable.

10-32 REVISED 12/04

#### INTERNET ACCESS VERSUS INTERNET SERVICE PROVIDER EQUIPMENT

Internet access provider equipment, whether digital subscriber line equipment used by telephone companies or similar equipment used by cable television companies, is taxable telecommunications equipment. Computer equipment such as servers and routers involved in the transmission of 2-way communications is taxable telecommunications equipment. At the customer's premises, the high-speed internet access telecommunications activity ends at the outside of the customer's building.

An internet service provider's, computers, modem banks, routers, etc. are exempt under s.70.11(39), however that exempt activity ends at the hub which connects the computer equipment to a transmission line.

#### **ASSESSMENT PROCEDURES ACCORDING TO SECTION 70.995**

Section 76.82 says, "The department, using the methods that it uses to assess property under s. 70.995, shall assess the property that is taxable under s. 76.81, including property that is exempt under s. 70.11(27) from the tax under ch. 70, at its value as of January 1."

#### 5-Year Cycle

Section 70.995(7)(b) says, "Each 5 years, or more frequently if the department of revenue's workload permits and if in the department's judgment it is desirable; the department of revenue shall complete a field audit or on-site appraisal at full value under ss. 70.32(1) and 70.34 of all manufacturing property in this state."

#### **Chapter 70 Applies By Reference To The Telephone Company Tax**

Section 70.995(13) says, "In the sections of this chapter relating to assessment of property, when the property involved is a manufacturing property subject to assessment under this section, the terms 'local assessor' or 'assessor' shall be deemed to refer also to the department of revenue..."

### SELF-REPORTING FORM AND PENALTY Filing and Extensions

Section 76.83 says, "On or before March 1, every telephone company shall send to the department a completed form that the department prescribes. Upon written request, the department may extend the time for filing the report by no more than 30 days." Telephone companies will file separate self-reporting forms for real estate and personal property.

#### Penalty For Late Filing And Failure To File

Section 76.28(6) applies to subchapter IV and says, "(a) The records, books, accounts and papers of any ... company are subject to inspection... (b) If any ... company ... fails to file a report within the time prescribed ... unless ... due to reasonable cause ... there shall be added ... 5% of the amount of such fees ... for not more than one month, with an additional 5% for each additional month or fraction thereof ... not exceeding 25% in the aggregate. (c) If any ... company fails to report ... the department may enter ... a sum representing ... the license fees [property tax], together with penalties and interest ... as estimated by the department. Notice ... shall be given by certified mail, and unless a report ... is filed within 15 days of such notice, such estimated assessment shall become final. Thereafter the ... company assessed shall be forever barred from questioning the correctness of the same in any action or proceeding."

#### No Appeal without Filing

Section 76.05(1) says, "If any company ... shall refuse or neglect to make any reports required by s.76.04 [s. 76.83] ... such company shall be estopped to question or impeach ... the department except upon satisfactory proof of fraud or mistake injurious to the company." (2) says, "No company shall be allowed in any action or proceeding ... unless such company ... filed ... a ... complete report of the facts and information prescribed by s. 76.04 [s. 76.83]..."

10-33 REVISED 12/04

#### STATUTES FOR ASSESSMENT NOTICES, TAX BILLS AND APPEALS

Section 76.84 says, (1) "On or before October 1, the department shall notify each telephone company ... of the assessed value of its property. (2) On or before November 1, the department shall notify each telephone company ... of the amount of that tax." Section 76.08 says, "Notice of the assessments ... shall be given by certified mail to each company ... on or before the assessment date..." On or before October 1, the department will notify each telephone company of the assessed value of its property. Tax bills will generally be included in that mailing. Payment of the tax bill is due November 10.

#### Failure of DOR to Meet Date of Mailing Notices Does Not Invalidate the Tax

Section 76.18 says, "The provisions in this subchapter prescribing a date ... an act shall be performed ... by the department shall be deemed directory only, and no failure to perform any such act ... within the time prescribed therefore shall affect the validity of such act ... unless it appears that substantial injustice has resulted therefrom..."

#### **Appeal Process**

Section 76.84 applies the appeal process from s. 76.08 which says, "Any company aggrieved by the assessment ... may have its assessment ... redetermined by the Dane County circuit court if within 30 days after notice of assessment ... is mailed to the company ... Upon the filing of the summons and complaint the court shall set the matter for hearing without a jury. The department may be named as the defendant ... on the request of the secretary of revenue, the attorney general may participate with or serve in lieu of departmental counsel."

#### **Payment of Taxes**

Section 76.13(2a) says, "taxes levied under this section shall be paid to the department in semiannual installments, on May 10 and November 10, on a partially estimated basis. The May 10 payment shall be at least 50% of the total tax assessed for the previous calendar year or 40% of the tax assessed for the current calendar year. Any amounts not paid when due shall become delinquent and shall be subject to interest under s. 76.14. Companies with a tax liability under this section of less than \$2,000 are not required to make semiannual payments but shall pay the full amount of taxes due on or before November 10."

#### **Omitted Property**

Section 76.09 says, "Any property ... which has been omitted from assessment ... in any of the 5 next previous years ... shall be entered by the department upon its assessment and tax roll once additionally for each year so omitted..."

#### UTILITIES, PIPELINES, RAILROADS, and AIRLINES

For purposes of property taxation, railroads and airlines are included under utilities, along with traditional utilities such as power and light companies, pipelines, and rural electric associations (REA).

DOR requires utility companies to identify whether property owned or leased is used in the operation of the utility. If it is operating property, it is exempted from the general property tax under Sec. 70.112 (4) Wis. Stats., and is instead taxed under various other statutes including those in Sec. 76.01 to 76.26 and Sec.76.28, Wis. Stats.

Each utility determines whether a property is operating or non-operating and that determines how they report their taxable assets and/or gross receipts to the Department of Revenue. DOR requires the utility to report operating property on state prescribed forms UT-149O (Operating Utility - Owned Real Property) or form UT-149 (Operating Utility, Leased Real Property). Property recorded on these two forms *should not be assessed locally*. Utility companies that own or lease real property but do not use it in their operations are required to complete form UT-149NO. This property *should be locally assessed*.

If the assessor has questions regarding use of the property, whether based on inspection or other knowledge, the assessor should direct questions to the contact person shown on the form. The assessor should also monitor lease expiration dates on form UT-149 to ensure that property no longer being leased is returned to the roll and assessed for property tax purposes.

Prior to 2010, DOR provided municipal assessors with of list of utilities, along with contact names and phone numbers. Due to Sec 76.30 Wis. Stats, this information is now considered confidential and may no longer be released by the DOR.

In order to ensure that assessors have the needed information, the revised forms require that the utility provide the assessor with a copy of UT-149 and/or UT-149O. The forms should be filed by February 15 whenever there is a change in the status of real property (new purchase or lease, lease expiration, discontinued use). The exemption is effective even if the utility fails to meet the February 15 deadline. If discovered after the extension of the current year's tax roll, the assessor adjusts the late exemption discovery through a correction to the following year's assessment roll (Sec 70.43 Wis. Stats).

#### ADMINISTRATIVE STRUCTURE OF THE MANUFACTURING/UTILITY SECTION

The Manufacturing/Utility Section is in the Bureau of Property Tax in the Division of State and Local Finance. The Section consists of a central office and five district offices throughout the state. The following is form PA-750; the Leased, Rented, or Loaned Personal Property Return.

#### **Addresses of Manufacturing & Utility Section Offices** Wisconsin Department of Revenue

(Mail the completed return to the appropriate office listed below.)

Madison District Office - Area 76 Manufacturing & Utility Section Mailing Address:

PO Box 8909

Madison WI 53708-8909

Street Address:

2135 Rimrock Road, Mail Stop 6-301 Madison WI 53713-1443

Phone: 608-267-2163 Fax: 608-267-1355

Email: mfgtel76@revenue.wi.gov

Milwaukee District Office - Area 77 Manufacturing & Utility Section Rm. 530 State Office Building 819 North 6th Street Milwaukee WI 53203-1610 Phone: 414-227-4456

Fax: 414-227-4095

Email: mfgtel77@revenue.wi.gov

Eau Claire District Office - Area 79 Manufacturing & Utility Section 610 Gibson St Suite 7

Eau Claire WI 54701-2650 Phone: 715-836-2866 Fax: 715-836-6690

Email: mfgtel79@revenue.wi.gov

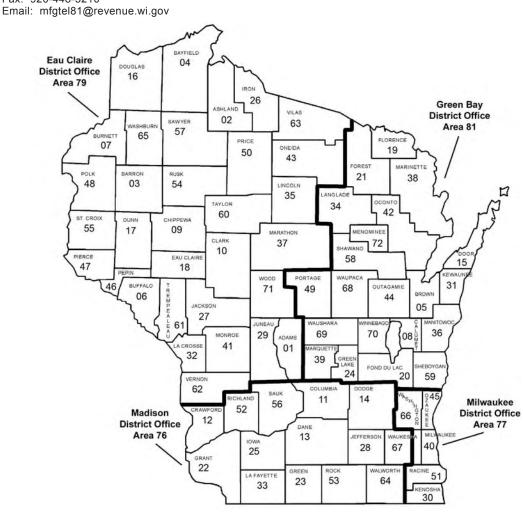
Green Bay District Office - Area 81 Manufacturing & Utility Section 200 N. Jefferson Street, Suite 126 **Green Bay** WI 54301-5100

Phone: 920-448-5191 Fax: 920-448-5210

#### **Alphabetical List of Wisconsin Counties**

County Code		District Office Code	County Code		District Office Code	County Code		District Office Code
01 02 03 04 05 06 07 09 10 11	. ADAMS ASHLAND . BARRON BAYFIELD . BROWN BUFFALO . BURNETT . CALUMET . CALUMET . CLARK COLUMBI/. CRAWFOF		25	. IOWA IRON JACKSON JEFFERSO JUNEAU KENOSHA KEWAUNE LA CROSS LAFAYETT LANGLAD LINCOLN MANITOW	76	49 50 51 52 53 54 55 56 57 58 59	PORTAGE PRICE RACINE RICHLANE ROCK RUSK ST CROIX SAUK SAWYER SHAWANG SHEBOYG TAYLOR	
14	DANE DONGE DODGE DOUGLAS DUNN EAU CLAIF . FLORENC . FOND DU . FOREST . GRANT GREEN GREEN LA		38	MARATHO MARINET MARQUET MILWAUKI MONROE OCONTO ONEIDA OUTAGAN OZAUKEE PEPIN PIERCE POLK	FE	62 63 64 65 66 *67 68 69 70	VERNON. VILAS WALWORT WASHBUF WASHING WAUKESH WAUPACA WAUSHAF WINNEBA	TON 77 HA 76/77 A 81 RA 81 GO 81

#### \*Waukesha County Municipal Assignment - Detail



## CHAPTER 11 AGRICULTURAL VALUATION

In 1974, the State Legislature amended the Rule of Uniform Taxation in the Wisconsin Constitution to permit the preferential treatment of agricultural land. The 1995-97 Budget Act changed the standard for assessing farmland in Wisconsin. The goal of this legislation, known as use-value assessment, is to protect Wisconsin's farm economy and curb urban sprawl by taxing farmland based upon its agricultural productivity, rather than its potential for development.

Specifically, the value of agricultural land for assessment purposes was changed from market value to use-value. In a use-value assessment system, an agricultural property's use is the most important factor in determining its assessment classification.

The International Association of Assessing Officers (IAAO) textbook, Property Appraisal and Assessment Administration, defines "use-value" as "the value of a property for a specific use." In other words, the use-value of a particular parcel of real estate is directly related to the contributory value of the enterprise located upon it. The use-value legislation passed in 1995 requires that the assessed value of farmland be based on the income that could be generated from its rental for agricultural use. The income and rental from farming of comparable land are a function of its agricultural capability. Because any land could theoretically be used for agricultural purposes, statutes and administrative rules limit the benefit of use-value assessment to only those lands that qualify as "land devoted primarily to agricultural use."

The following discussion highlights the law changes relating to the assessment of agricultural land.

#### STATUTORY CHANGES

Sec. 70.32(2)(c)1d, which defines the "agricultural forest" class of property, was amended by 2003 Wisconsin Act 230. The following definition of "agricultural forest" is effective January 1, 2005.

Sec. 70.32(2)(c)1d defines "agricultural forest" as "land that is producing or is capable of producing commercial forest products, if the land satisfies any of the following conditions:

- a. It is contiguous to a parcel that has been classified in whole as agricultural land under this subsection, if the contiguous parcel is owned by the same person that owns the land that is producing or is capable of producing commercial forest products. In this subdivision, 'contiguous' includes separated only by a road.
- b. It is located on a parcel that contains land that is classified as agricultural land in the property tax assessment on January 1, 2004, and on January 1 of the year of assessment.
- c. It is located on a parcel at least 50 percent of which, by acreage, was converted to land that is classified as agricultural land in the property tax assessment on January 1, 2005, or thereafter."

The assessor should refer to the 2004 assessment roll, which is available from the municipality, to determine if a parcel contained agricultural land on January 1, 2004. "Agricultural forest" classification examples are provided in Appendix 11-D, Agricultural Forest.

Sec. 70.32(4) specifies how "agricultural forest" is valued for assessment purposes. Sec. 70.32(4) states "Beginning with the assessments as of January 1, 2004, agricultural forest shall be assessed at 50% of its full value, as determined under sub. (1), ..."

11-1 Revised 12/08

After determining the full value of the "agricultural forest" land in accordance with sec. 70.32(1), state case law, and professionally accepted appraisal practices, the value is reduced by 50% under sec. 70.32(4).

The eight classes of real property as of January 1, 2004 are:

1 – Residential 3 – Manufacturing 5 – Undeveloped Land 6 – Productive Forest Land 2 – Commercial 4 – Agricultural 5m – Agricultural Forest 7 – Other

#### FARMLAND ADVISORY COUNCIL

The legislation authorizing use-value assessment provided for the creation of a Farmland Advisory Council. The secretary of revenue chairs the ten member council and its other members represent agricultural, financial, academic, assessment, environmental, and governmental interests. Section 73.03(49) outlines the duties of the farmland advisory council. The law directs the council to perform the following:

- advise the Department of Revenue on the rules and guidelines for inclusion in the *Wisconsin Property Assessment Manual* regarding implementation of use-value assessment of agricultural land.
- recommend to the legislature an appropriate penalty for converting agricultural land to another use.
- annually report to the legislature on the effectiveness of use-value assessment as a way to preserve agricultural land and reduce its conversion to other uses.
- recommend a method of adjusting the shared revenue formula and other formulas using equalized values to compensate taxing jurisdictions adversely affected by use-value assessment.
- calculate the federal land bank's 5-year average capitalization rate and per-acre values for agricultural land based on estimated income generated from rental for agricultural use.
- work cooperatively with the Governor's Interagency Land Use Council.

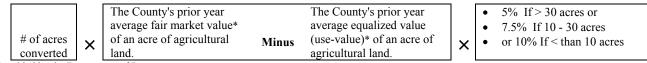
#### **CHARGE FOR CONVERTING USE**

Is there a charge for transferring ownership or changing use?

When land that is classified as agricultural under sec. 70.32(2r) sells and remains in an agricultural use as defined by rule, there is no fee. When land that is classified as agricultural under sec. 70.32(2r) changes use and is no longer eligible for agricultural classification the property owner is subject to a conversion charge under sec. 74.485. Land changing from agricultural (class 4) to undeveloped (class 5), agricultural forest (class 5m), productive forest land (class 6), or other (class 7) is not subject to a conversion charge. Under sec. 74.485(9), the county administers the penalty.

#### **Conversion Charge Calculation**

The charge for a change in use as stated in sec. 74.485(2) =



<sup>\*</sup>Provided by the Department of Revenue

#### **Conversion Charge Payment**

Payment of the conversion charge is provided under sec. 74.485(5). The charge is paid to the county treasurer where the property is located no later than 30 days after the assessment of the charge. One percent interest per month is added to conversion charges that are not paid timely. The county collects unpaid charges as a special charge against the land.

11-2 Revised 12/08

#### **Exceptions**

Sec. 74.485(4)(a) states that payment is not required when the calculated penalty amounts to less than \$25 per acre. Additionally, the owner is not penalized when land has been valued under sec. 70.32(2r) and is converted to the following uses:

- Under sec. 70.32(2)(a)5 Undeveloped land
- Under sec. 70.32(2)(a)5m Agricultural forest
- Under sec. 70.32(2)(a)6 Productive forest land
- Under sec. 70.32(2)(a)7 Other

#### Deferral

Sec. 74.485(4)(b) provides for deferral of the conversion charge. If a conversion charge is due under 74.485(2) the county treasurer where the property is located may defer the payment if the land will be used as agricultural under 70.32(2)(c)1g in the succeeding tax year. If the land is devoted primarily to an agricultural use in the succeeding tax year no conversion charge is due. However, if the land is not in an agricultural use in the succeeding tax year, the owner who received a deferral shall pay the conversion charge plus one percent interest per month from the date of deferral to the date of payment.

#### Notice

When selling land classified as agricultural, the seller must inform the buyer of the following under sec. 74.485(7).

- The land has been assessed as agricultural under sec. 70.32(2r).
- If conversion charge has been imposed upon the person selling the land.
- If a conversion charge payment deferral has been granted to the person selling the land.

#### Distribution

The county where the property is located administers the penalty for conversion of agricultural land. Sec. 74.485(6) provides specification on the distribution of the conversion charge. The county that collects the charge distributes 50% of the charge to the taxation district where the property is located. When land subject to a conversion charge is located in two or more taxation districts, the county distributes 50% of the charge to the taxation districts based upon the equalized value of the land subject to the charge. If the land was annexed into an adjoining taxation district during the two years preceding the conversion charge, each taxation district receives 50% of the 50% from the county.

#### **Role of the Municipal Assessor**

During the annual assessment process, the assessor should be aware of changes in the use of agricultural land. As provided by 74.485 land changing from an agricultural use to residential, commercial, manufacturing, or exempt is subject to penalty. After the Board of Review is complete, the assessor is responsible for providing the information necessary for the County Treasurer to issue the conversion charge. When a sale of land in an agricultural use occurs, the assessor should note if a change in use occurs and who changes the use, the grantor or the grantee. The following information should be provided by the assessor to the County Treasurer.

- Provide the name of the property owner at the time the change in use occurred.
- When available, provide the mailing address of the property owner who changed the use of the land.
- Provide the current use (classification) of the acres previously devoted to an agricultural use.
- Provide the parcel number.
- Provide the number of acres no longer in an agricultural use.

Additional information is provided in Appendix 11-C, Use-Value Penalty.

11-3 Revised 12/08

The following Dane County example is for illustrative purposes only.



July 1, 2002	January 1, 2003	May 1, 2003	July 1, 2003	January 1, 2004	October 2004
• 50 acres of land in Dane County is primarily devoted to an agricultural use (70.32(2)(c)1g & Tax 18.05) during the production season.	<ul> <li>The 50 acres of land is not in a use incompatible with agricultural use on the assessment date.</li> <li>The land was in an agricultural use during the prior production season.</li> <li>The land is classified agricultural and assessed at its use-value for the 2003 assessment year.</li> </ul>	• The 50 acres of land sells.	The 50 acres of land is excavated for commercial development. The land is no longer primarily devoted to an agricultural use.	<ul> <li>The land is in a use incompatible with agricultural use on the assessment date.</li> <li>The land is assessed at its market value and classified as commercial.</li> <li>A penalty is due under sec. 74.485(2).</li> </ul>	<ul> <li>The municipal Board of Review is complete.</li> <li>The following information is provided by the assessor to the County Treasurer.</li> <li>Parcel number</li> <li>Owner's name and mailing address at time of conversion</li> <li>Number of converted acres (excluding conversions to class 5, 5m, 6 &amp; 7)</li> <li>The County Treasurer issues the penalty.</li> </ul>

According to the Department of Revenue, the 2004 charge for converting more than 30 acres in Dane County is \$181 per acre. Penalty = 50 acres? \$181/acre = \$9050. According to sec. 74.485(5) the penalty is due to the county 30 days from issuance. Unpaid conversion charges are added to the property tax bill as a special charge.

#### **FULL VALUATION COMPLIANCE**

Section 70.05, Stats., describes the full valuation compliance requirements by which assessors must perform their work. Section 70.05(5)(a)1m. was changed to redefine "class of property" to agree with the changes made to sec. 70.32(2)(a) previously described. For the purposes of monitoring assessor compliance with full value requirements under sec. 70.05, agricultural land is not considered in compliance measurements. Compliance is measured using the following classes of property only: (1) residential, (2) commercial, (3) the sum of undeveloped land, agricultural forest, productive forest and other, and (4) personal property.

#### ASSESSMENT OF AGRICULTURAL PROPERTY BEGINNING IN 2000

For the 2000 assessment year and beyond, the assessment of agricultural property will be performed according to the statutory provisions in section 70.32(2r)(c). All parcels of agricultural land shall be assessed at full use value. Chapter Tax 18 - Subchapter II establishes the definitions and provides the criteria to implement the assessment of agricultural land. The following definitions will guide the assessor in the creation of an assessment roll.

#### **DEFINITIONS**

Important definitions relating to the assessment of agricultural property in Chapter Tax 18.05 follow:

NOTE: Effective January 1, 2003, Wisconsin Act 109 created sec. 70.32(2)(c)1m defining "Other." as buildings and improvements; including any residence for the farm operator's spouse, children, parents, or grandparents; and the land necessary for the location and convenience of those buildings and improvements."

- (1) "Agricultural use" means any of the following:
  - (a) Activities included in subsector 111 Crop Production, set forth in the North American Industry Classification System (NAICS), United States, 1997, published by the executive office of the president, U.S. office of management and budget. "Agricultural use" does not include growing short rotation

11-4 Revised 12/08

- woody trees with a growing and harvesting cycle of 10 years or less for pulp or tree stock under NAICS industry 111421.
- (b) Activities included in subsector 112 Animal Production, set forth in the North American Industry Classification System, United States, 1997, published by the executive office of the president, U.S. office of management and budget.

**NOTE:** Subsector 111 Crop Production and subsector 112 Animal Production, set forth in the North American Classification System, United States, 1997, published by the executive office of the president, U.S. office of management and budget, are reproduced in Appendix 11-A at the end of this chapter.

- (c) Growing Christmas trees or ginseng.
- (d) Land enrolled in any of the following Federal agriculture programs: the conservation reserve program under 7 C.F.R. 1410; the conservation reserve program 1986-1990 under 7 C.F.R. 704; the water bank program under 7 C.F.R. 752; the agricultural conservation program under 7 C.F.R. 701 or, provided that the land was in agricultural use under par. (a), (b) or (c) at the time of enrollment, the environmental quality incentives program under 7 C.F.R. 1466 or the conservation contract program under 7 C.F.R. 1951, Subpt. S, Exh.H.
- (e) Land that is subject to an easement under any of the following programs provided that the land was in agricultural use under par. (a), (b) or (c) at the time the easement was acquired: the stream bank protection program under s. 23.094, Stats.; the conservation reserve enhancement program under s. 93.70, Stats.; or the nonpoint source water pollution abatement program under s. 281.65, Stats.
- (2) "Council" means the farmland advisory council under s. 73.03(49), Stats.
- (3) "**Department**" means the department of revenue.
- (4) "Land devoted primarily to agricultural use" means land in an agricultural use for the production season of the prior year, and not in a use that is incompatible with agricultural use on January 1 of the assessment year.
- (5) "Other" means agricultural buildings and improvements and the land necessary for their location and convenience.
- (6) "Parcel of agricultural land" means land, contained within a single legal description, that is devoted primarily to agricultural use.

#### CLASSIFICATION

Under Wisconsin's agricultural assessment law and the passage of Act 33, the classification of a property can affect its assessed value. Therefore, assessors must carefully review the classification of all property to assure that land classified agricultural conforms to sec. 70.32(2)(c)1g and the definitions in Chapter Tax 18. Any factor or use that prevents land from being placed in an agricultural use (cropland or pasture) precludes its classification as class 4 (agricultural) land. For example, land left fallow or unpastured in the prior production season is not "land devoted primarily to agricultural use" (Ch. Tax 18.05(4)) and should be classified according to sec. 70.32(2) as undeveloped (class 5), agricultural forest (class 5m) or productive forest land (class 6).

11-5 Revised 12/08

#### **Agricultural - Class 4**

Chapter Tax 18.06 (1) offers assessors the following guidance to assist with the general classification of agricultural land:

"An assessor shall classify as agricultural land devoted primarily to agricultural use. Land devoted primarily to agricultural use shall typically bear physical evidence of agricultural use, such as furrows, crops, fencing or livestock, appropriate to the production season. If physical evidence of agricultural use is not sufficient to determine agricultural use, the assessor may request of the owner or agent of the owner such information as is necessary to determine if the land is devoted primarily to agricultural use."

Assessors should carefully consider all relevant factors and definitions when determining land classification.

Class 4 agricultural includes all unimproved property used for farming. Agricultural land includes land that produces a crop or supports livestock. When evaluating a farm, assessors will first need to identify agricultural land. To be classified as agricultural land (Class 4), a parcel must be "devoted primarily to agricultural use." An "agricultural use," as defined in s. Tax 18.05(1), includes any activity listed under the North American Industrial Classification System subsector 111 Crop Production and 112 Animal Production, growing Christmas trees or ginseng, and land eligible for enrollment in specific federal agricultural programs. "Agricultural use" does not include growing short rotation woody trees with a growing and harvesting cycle of 10 years or less for pulp or tree stock under NAICS industry 111421.

It is not necessary for a parcel to be zoned as agricultural in order to be classified as agricultural for assessment purposes. Municipal zoning is not an adequate reason to deny the agricultural classification. Determination of agricultural status is based solely on whether use of the parcel is agricultural in nature.

#### **Agricultural Classification Using NAICS**

For land to be eligible for classification as "Agricultural," the activities and use of the property must fit within the definitions contained in Chapter Tax 18.05. Usually, the agricultural use of a property will be obvious.

Chapter Tax 18.05 refers to subsectors 111 & 112 of the North American Industry Classification System (NAICS) of the U.S. Office of Management & Budget for defining most of the "agricultural uses" that may make land eligible for classification as "agricultural" land for assessment purposes. Consulting the NAICS manual definitions will assist the assessor in determining whether a particular use is an "agricultural use" and whether the property has "land devoted primarily to agricultural use."

Under the NAICS an "establishment" is described as "a single physical location, where business is conducted or where services or industrial operations are performed...." Agricultural establishments within NAICS Sector 11-Agriculture, Forestry, Fishing, and Hunting, include those primarily engaged in agricultural production. Farms are the establishment units used for the industrial classification of agricultural production. A farm may consist of a single tract of land or several separate tracts that may be owned or leased by one or more persons, or a partnership, corporation or other type of organization. Each operating establishment is assigned an industry code based on the primary product or group of products produced.

The NAICS Manual classifies establishments primarily engaged in crop (subsector 111) or livestock and livestock product (subsector 112) production when production accounts for 50 percent or more of the total value of sales for its agricultural products. Establishments with 50 percent or more crop or animal production with no one product or family of productions of an industry accounting for 50 percent of the establishment's agricultural production are treated as general combination crop farming classified in Industry 11199 "All Other Crop Farming," or Industry 11299 "All Other Animal Production."

11-6 Revised 12/08

The NAICS classifies maple sap gathering, Industry #111998, a crop industry. Use value applies to maple sap gathering acres when the producer practices the maple sap industry standard of tapping all qualifying acres every year. In accordance with Chapter Tax 18.05, the producer needs to be actively tapping and gathering sap in the prior production year. The number of trees tapped in a given area needs to be extensive enough such that the acreage is considered primarily engaged in maple sap gathering. Land devoted primarily to maple sap gathering is categorized according to the soil type.

Establishments engaged in raising ducks, geese, pheasants, and quails are included in Industry #112390 "Other Poultry Production." Establishments in industry #112390 raise or fatten these domesticated animals for the sale of the animals or the products they produce. Poultry, like other farm animals, are confined in buildings and within fenced areas. Land devoted primarily to the keeping and grazing of poultry is considered an agricultural use. Please view the pasture section on pages 11-7 through 11-9 for more information. Land devoted primarily to poultry production is categorized according to the soil type.

Several uses of land may seem agricultural on the surface, but fail to meet the definitions in Chapter Tax 18.05 and, thus, are not eligible for classification as "agricultural" land. Some examples of uses that are not "agricultural uses" include those listed in the following NAICS sector and subsector groups:

#### Sector 11. - Agriculture, Forestry, Fishing, and Hunting

- Growing rotation woody trees with growth & harvest cycle of 10 years or less for pulp or tree stock (111421)
- Timber tract operations (for sale of timber), (113110)
- Forest nurseries (for reforestation) and gathering of forest products (barks, needles, moss, etc.), (113210)
- Fishing preserves (114210)
- Game preserves (114210)
- Hunting preserves (114210)
- Game propagation (114210)
- Support activities for animal production (115210)
  - boarding horses
  - training horses, except racing
- Support Activities for Forestry (115310)

# Sector 54. – Professional, Scientific, & Technical Services

• Animal hospitals & shelters (541940)

#### Sector 61. - Educational Services

• Riding instruction academies & schools (611620)

#### Sector 71. – Arts, Entertaining, and Recreation

- Racetrack operation: e.g., horse, dog (711212)
- Horses, race: training (711219)
- Racing stables, operation of (711219)
- Fishing piers & lakes, operation of (713990)
- Rental of saddle horses (713990)
- Riding stables (713990)

#### Sector 81. – Other Services

- Boarding kennels (812910)
- Training animals (812910)

The aforementioned activities are those of commercial, rather than agricultural establishments. The important distinction is that land used for any of these activities is not used for the production of crops, livestock or livestock products.

The industries in subsector 114, (Fishing, Hunting and Trapping), harvest fish and other wild animals from their natural habitats. These industries are dependent upon a continued supply of the natural resource. Included in this subsector are game preserves, hunting preserves, and game propagation. These are commercial establishments and typically have to be licensed through the DNR as a Game Farm. These establishments are not agricultural.

#### Categories of Agricultural Land

Chapter Tax 18.06 (2) specifies five categories of agricultural land that assessors will use to describe the makeup of all parcels of agricultural land:

11-7 Revised 12/08

"For each legal description of property that includes a parcel of agricultural land, the assessor shall indicate on the property record card, by acreage, the category of agricultural land. Categories of agricultural land are the following:

- (a) First grade tillable cropland.
- (b) Second grade tillable cropland.
- (c) Third grade tillable cropland.
- (d) Pasture.
- (e) Specialty land."

Within the agricultural class, land is typically divided into two broad categories, cropland and pasture. Typically, the physical qualities of the underlying soil affect its potential uses. Except for tillable lands used for rotational grazing, the actual use of the land will support a general categorization as cropland or pasture. For croplands, the soil's characteristics and agricultural capabilities will guide the assessor to an accurate grade categorization. Assessors should categorize agricultural land uniformly throughout the municipality.

When discovering land in an agricultural use during the production season for the prior year and not in a use contrary to agricultural on the following January 1, the assessor determines the number of acres in each category(s) of agricultural land on the parcel. Categories of agricultural land – tillable grade 1, tillable grade 2, tillable grade 3 or pasture – are based on soil productivity (yield in terms of corn). The soil productivity rating considers slope and erosion. Yield in terms of corn is a major determinant of land rent for agricultural purposes. Regardless of the crop grown, the method of valuation remains the same. It should be noted that the classification of land capable of being tilled but used as pasture is a function of capability and not use. For example, grade 2 tillable land may be used for growing corn, beans, potatoes, or grasses. Nevertheless, it remains grade 2 tillable based upon its capability to grow corn.

Land productivity varies depending on soil texture, soil structure, complement of plant nutrients, contour, water resources, moisture retention qualities and climate. The capability of some land may be insufficient to consistently produce an income to its owner. Due to variability in productivity, the assessor should grade agricultural cropland using information available from the USDA Natural Resource Conservation Service (formerly the Soil Conservation Service). The grading of soils should suggest the differential and measurable qualities that exist between soils. Appraisals of agricultural land are often based on a land grading system. A step-by-step outline for grading agricultural land can be found on pages 11-32 and 11-33.

In Wisconsin, assessors should divide agricultural lands into five categories on the property record card (PA-500): 1st grade, 2nd grade, 3rd grade, pasture, and specialty (see Figure 11-1). At this time, only cranberry beds and fish ponds are identified as specialty lands. The PA-500 form has been revised and now includes a line for specialty land.

Figure 11-1

		119410111				
SS		YEAR				
CLASS		NO AC	PER AC	LAND	IMPTS.	TOTAL
4	1st GR TILLABLE				XXXX	XXXX
	2nd GR TILLABLE				XXXX	XXXX
	3rd GR TILLABLE				XXXX	XXXX
	PASTURE				XXXX	XXXX
	SPECIALTY				XXXX	XXXX

## Cropland

Generally, cropland is tilled land used for cultivating plants or agricultural produce, such as grain, vegetables, or fruit. It not only includes plowed land, but land in tame hay, marsh hay or in federal programs. Tillable land which is used for rotational grazing should be classified as the appropriate grade of tillable land.

An agricultural property's greatest asset is its soil. The soil makeup in an area usually determines the type of farming. The soil conditions of a farm often dictate the amount and kind of soil management necessary to produce a crop. Soils play such an important part in rural agricultural valuation that it is essential to have a sound knowledge of soil makeup and productivity. Tillable cropland is differentiated into three categories or grades based on soil survey production capabilities, slope, and erosion ratings. These three categories of agricultural land are listed in Chapter Tax 18.06(2)(a), (b), and (c).

#### 1st Grade Tillable

This category includes lands that are tilled or otherwise planted and used for farm purposes. Grade 1 soils consist of those soil series and types shown on the county soil survey as possessing the best production capabilities with suitable slope and erosion ratings. It can include land planted in tame hay which is harvested for use on the farm or for sale and land enrolled in federal programs.

#### 2nd Grade Tillable

This category includes those lands used for farm purposes that are tilled or otherwise planted and made up of the soil series and types shown on the county soil survey as having a lesser production capability than 1st grade soils. It also includes lands consisting of those soil types with the best production capability but whose poorer slopes and erosion ratings exclude them from being classed as 1st grade. Based on the predominant soil types found under irrigation across the state, all irrigated lands should be placed in this category unless the soil type is more appropriately categorized as 1st or 3rd grade tillable.

#### 3rd Grade Tillable

This category includes those lands used for farm purposes that are tilled or otherwise planted and made up of the soil series and types with the poorest productivity rating or those soils of higher productivity with the poorest slope and erosion ratings that prevent them from being classed in a higher grade. Marsh or other wild land that has never been cultivated, but from which grass is cut each production season for use on the farm or for sale, is included in this category. Land entered into federal conservation programs is typically marginal (third grade tillable) cropland.

#### **Pasture**

Pasture includes open pasture, cut-over land, wooded pasture, and wetland pasture (this does not include tillable land used for rotational grazing). This category includes land devoted to agricultural use, specifically the keeping, grazing or feeding of livestock for the sale of livestock or livestock products. Most pastureland has poor soil characteristics in terms of such characteristics such as productivity, slope, drainage, erosion, or rockiness that prevent its use as tillable cropland. Distinct areas where livestock do not enter because of such things as slope, rocks, water, or natural boundaries should be classified as undeveloped land or forest land. Open pasture land with 1st, 2nd, or 3rd grade soil productivity ratings should be categorized as such.

#### **Open Pasture and Cut-over Land**

Open pasture should only be classified as pasture if the soil is such that it could never be tilled due to poor soil conditions.

Cut-over land includes land which timber has been removed and its current predominant use is pasture.

#### **Wooded and Wetland Pasture**

Active grazing keeps the undergrowth in check. This condition is apparent when one compares wooded or wetland pasture with unpastured woodland or wetland. This comparison is best made during the growing season. The

11-9 Revised 12/08

undergrowth in wooded pasture will be grazed down allowing the livestock to roam freely under the tree canopy. Woodland that is not grazed upon will have much thicker undergrowth.

A few paths through a wooded area is not convincing evidence that the wooded area is being pastured. Also, periodic use of wooded areas is not convincing evidence that wooded areas are being pastured. The assessor should consider if the predominant use of woodland or wetland is pasture. The land should be pastured daily or on a reasonably periodic basis.

Marshland used for pasture should not be classified as undeveloped land (Class 5). If pastured marshland is cultivated, it should be categorized as first, second, or third grade tillable cropland.

## **Pasture Eligibility**

To be eligible as pastureland, the land must comply with the definition in Chapter Tax 18. Also, the land must meet all of the following requirements. The land must:

- be primarily used for keeping, grazing or feeding livestock
- never have been successfully plowed or if it has been plowed,
   cultivation has been abandoned due to poor soil characteristics
- be devoted *primarily* to and
  - be predominantly *used* as pasture
  - be *substantially* grazed by the livestock
  - be fenced to adequately prevent animals from straying

## **Bees and Grazing Land**

NAICS, 1997 refers to bee and bee products in the following agricultural references:

#### 1129 Other Animal Production

This industry group comprises establishments primarily engaged in raising animals and insects (except cattle, hogs and pigs, poultry, sheep and goats, animal aquaculture) for sale or product production. These establishments are primarily engaged in raising one of the following: bees, horses and other equines, rabbits and other fur-bearing animals, and so forth, and producing products, such as honey and other bee products. Establishments primarily engaged in raising a combination of animals with no one animal or family of animals accounting for one-half of the establishment's agricultural production (i.e., value of animals for market) are included in this industry group.

#### 112910 Apiculture

This industry comprises establishments primarily engaged in raising bees. These establishments may collect and gather honey; and/or sell queen bees, packages of bees, royal jelly, bees' wax, propolis, venom, and/or other bee products.

Beekeepers in the United States range from hobbyists, to sideliners, to commercial operators. Hobbyists maintain 1 to 2 hives, sideliners maintain up to 500 hives, and commercial beekeepers operate 1,500 to 2,500 hives of bees. A commercial beekeeper derives their main source of income from beekeeping. One colony contains 20,000 to 30,000 bees. A typical colony gathers nectar in a 40 square mile area (25,600 acres). A bee can travel 3.5 miles from the colony on a single flight at speeds reaching 15 miles per hour. While on these journeys a bee will come in contact with 50 to 100 flowers, returning to the hive carrying half their weight in pollen and nectar.

A typical Wisconsin beekeeper maintains 150-200 hives and generally has other sources of income. Hobbyists in Wisconsin maintain 1 to 2 hives, while sideliners in Wisconsin maintain up to 50 hives. Southern U.S. beekeepers are able to maintain higher numbers of hives due to the warmer climate and longer growing season. Many beekeepers in Wisconsin transport their bees south when the local growing season and pollination need is complete.

After becoming familiar with the area around the hive, bees travel further and at higher speeds and will cover any area that requires pollination.

11-10 Revised 12/08

The Wisconsin Property Assessment Manual uses the North American Industry Classification System for bees as described above. Use Value would apply to land associated with beekeeping if it can be demonstrated that the crops are for the consumption of the bees. Use Value would not apply to persons involved in the practice of beekeeping that are considered hobbyists or sideliners by bee industry standards in Wisconsin.

Pasture is land devoted to the keeping, grazing, or feeding of livestock for the sale of livestock or livestock products. Although honey is a livestock product, the following issues make it difficult to identify land as unique to "bee grazing land." Bees are:

- not generally "fenced" into a particular area. Unless substantial measures are taken to confine bees, they travel to other surrounding fields,
- often moved to different lands to take advantage of flavored honey crops and the need for pollination (e.g. clover, cranberries)

Oftentimes, the lands upon which bees graze are already considered agricultural as they produce a hay or fruit crop such as clover or cranberries. These lands are eligible for use-value given their land-based crop so the issue of bee use is moot.

Lands that are used to graze bees without producing a vegetable or grain crop would have to be evaluated by the assessor to determine if the use of the land was adequately dedicated as a commercial operation for the production of bee products as defined in NAICS above.

## **Questionable Classification Claims**

Although the key to classification is actual use, the assessor should be aware of questionable classification claims. Examples include conditions where:

- animals are placed in an area for a short time to give the impression of use as pasture
- large acreage is claimed as pasture when only a few animals or animal paths are present
- foliage and plant growth is severely limited or does not exist on the land
- conditions would be unhealthy for pasturing animals
- gardens are cultivated in urban areas
- gardens are cultivated in rural areas for personal consumption

When these and other questionable classification claims arise the assessor should develop a comparative analysis of the standard agricultural production practices with the land in question. Publications from area universities, the United States Department of Agriculture, Wisconsin Agricultural Statistics Service, and the Wisconsin Department of Agriculture will specify the standard crop and animal production practices for Wisconsin and the Midwest. Generally, a single violation of an industry standard should not automatically preclude the land from agricultural classification. However, an assessor should analyze a trend of several instances that are inconsistent with the industry standards and employ the information to develop and defend a land classification determination.

As an example, consider walnut production, NAICS industry 111335. Since walnut trees do not produce walnuts until 10 years of age and maximum production does not occur until 20 to 30 years of age, there may be instances where agricultural use is questionable. If a stand of walnut trees is in its early stages of development and not producing walnuts, the assessor should evaluate if the number of walnut trees is sufficient enough such that it represents the land's primary use. Additionally, the assessor should determine if there is adherence to the walnut industry standards. The following questions should assist an assessor in determining adherence to the walnut industry standards. Please note: This should not be construed as an all inclusive list.

• What is the number of walnut trees per acre?

- Are there other types of trees intermixed with the walnut trees? and to what extent?
- What is the spacing between the trees?
- Were the trees thinned?
- Are the soil types conducive to walnut production?
- Are the site characteristics conducive to walnut production?
- Have measures been taken to ensure proper tree growth, which can include tree pruning, weed control, animal control, etc.?
- If the trees are producing walnuts, are the walnuts being harvested?

Similarly, an assessor can develop a series of questions for an animal production industry. The following is an example of questions that can assist in determining adherence to aquaculture industry standards, NAICS industry 11251. When discovering a pond that raises fish, it is important to note the fish species and fish age as these factors will play a role in comparing the pond's characteristics to the industry standards. As previously stated, this should not be construed as an all inclusive list.

- Is the pond registered with the Wisconsin Department of Agriculture?
- Is the pond an appropriate shape?
- Is the pond an appropriate depth?
- Is the pond an appropriate temperature?
- Is the pond monitored for proper oxygen content?
- Is the pond monitored for proper acidity levels (pH)?
- Is there periodic pond maintenance, which can include plant control and pond clearing in winter months to ensure sunlight access?
- Is the pond completely drained once every several years and allowed to remain dry for a period of time?
- Is there a record of fish statistics that includes number, size, and age by species?
- Are there measures taken to ensure fertilizers, herbicides, insecticides, organic run-off, etc. do not enter the pond?

## **Specialty Land**

Specialty land is land devoted primarily to an agricultural use that is unable to support typical crops or the pasturing of livestock. Two types of agricultural land that should be categorized as specialty land are lands dedicated to cranberry beds and aquaculture ponds.

Cranberry beds are usually located on low wetlands that are not generally adaptable to other agricultural endeavors. Therefore, they should be categorized as specialty land. Cranberries have been grown commercially in Wisconsin for more than 100 years. Early harvesting was confined to wild and natural uncultivated areas. However, over the years, the culture of cranberries has become a very specialized and technical agribusiness.

Aquaculture, also known as fish-farming, is a growing agribusiness in Wisconsin. As wild fish stocks diminish and regulations to prevent overharvest are placed upon them, the domestic raising and harvesting of fish has increased. Ponds used to raise fish are analogous to the fields and pastures that support production of crops and livestock.

More information on the assessment of cranberry farms and ponds used for aquaculture can be found in a section near the end of this chapter entitled Special Purpose Agricultural Land Valuation.

### "Other" - Class 7

Sec. 70.32(2)(c)1m defines "Other" as "... buildings and improvements; including any residence for the farm operator's spouse, children, parents, or grandparents; and the land necessary for the location and convenience of those buildings and improvements."

11-12 Revised 12/08

Sec. 70.32(2)(c)1m provides that residences located directly on land that is part of the farm operator's land are classed as "Other." Residences of the farm operator's spouse, children, parents or grandparents are eligible. Land and improvements classified "Other" are assessed at their market value.

#### Farm Set

Agricultural buildings and improvements and the land necessary for their location and convenience is referred to as a "farm set." A "farm set" is a collection of agricultural buildings with intrinsic land. Once an assessor determines that a collection of improvements is a "farm set," it should be classified as "Other." The actual acreage devoted to the farm set should be accurately determined and will vary depending on the location of the home and other improvements. The assessor should consider each parcel of improved property individually.

It is important to remember that "agricultural" land cannot include any buildings or improvements. Only unimproved land may be classified as "agricultural." However, minor auxiliary improvements such as an irrigation well or shed that are not part of the farm set may not justify any land allocation to "Other." The critical factor defining "Other" property is its actual use supporting a farm enterprise. If an assessor obtains verifiable evidence that buildings on a farm are used for agricultural purposes, they qualify as "Other."

Another key characteristic that qualifies a group of buildings as "Other" is their ability to support farming. Put into the context of highest and best use analysis, the property can be classified as "Other" if the improvements meet the following criteria:

- 1) Agricultural use is reasonably probable.
  - Is this a farm set?
  - Are the improvements agricultural in nature, such as a barn, shed, or silo?
- 2) Agricultural use is legally permissible.
  - Is the land zoned agricultural?
  - Is farming or raising livestock permitted?

- 3) Agricultural use is physically possible and appropriately supported.
  - Is there adequate access to cropland and/or pasture?
- 4) Agricultural use is financially feasible.
  - Would an agricultural use adequately support the farm set?

For example, a house, barn, silos, and sheds are situated on 3 acres of an operating 40 acre farm. The farm set is used in agriculture and meets all of the highest and best use criteria. Therefore, this farm set should be classified as "Other" (Class 7).

In contrast, consider a 40 acre parcel of which 38 acres that the new owner rents to a farmer for an agricultural use. A house and garage are built on the other 2 acres. The house and garage are not used in agriculture. For purposes of this example, the house is not the residence of the farm operator's spouse, children, parents, or grandparents. In addition, the highest and best use of the house and garage by themselves cannot be agricultural as they could not support a farming operation. Therefore, the house and garage cannot be classified "Other" and should be classified as residential (Class 1). However, the remaining 38 acres are in agricultural use and qualify as agricultural (Class 4) land. Highest and best use analysis is discussed in chapter 7. Highest and best use is also discussed in great detail in many other appraisal and assessment texts.

## **CLASSIFICATION EXAMPLES**

The following examples illustrate the considerations necessary to properly classify properties containing agricultural land.

## Agricultural, Other and Undeveloped Land

A farm consisting of a full quarter-quarter section (40 acres) includes an area in the southeast corner of the parcel where the house, barn, silos and auxiliary agricultural buildings are found (the building site or farm set). The parcel has 1,320 feet of road frontage on one side. The farmer owns the land to the center of the roadway. The road

11-13 Revised 12/08

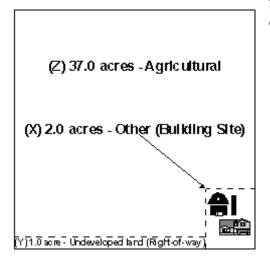
right-of-way extends 33 feet from the center of the road to each side. No area within the right-of-way is farmed. The building site is 2.0 acres (130' x 650') with shade trees, an evergreen windbreak, and a maintained lawn.

When considering the classification of this parcel, the assessor should identify improvements and land that qualify as "Other." In Figure 11-2, 2.0 acres around the house and other improvements (X) are "necessary for their location and convenience." The farmer also maintains a lawn around the house. The lawn is "Other" as it is "in a use that is incompatible with agricultural use."

Rural parcels frequently include land under a public roadway subject to a right-of-way easement. Only

areas subject to a right-of-way easement bordering a "parcel of agricultural land" and not "devoted primarily to agricultural use" should be classified as undeveloped land (Class 5). Land under right-of way easements fronting non-agricultural lands should be classified according to the adjacent use (e.g., other, forest, commercial, residential). If a farmer tills or uses land subject to a right-of-way as pasture, it should be classified as Agricultural (Class 4). Refer to the metes and bounds description section in Chapter 5 for further information on right-of-ways.

Figure 11-2



In this example, the area under the right-of-way (Y) fronting the building site should be classified "Other." This arrangement is depicted in Figure 11-2.

In the example (Figure 11-2), an assessor would measure and classify this parcel as follows:

Undeveloped (Class	s 5) Y	Other (Class 7) X	Agricultural (Class 4) Z
Road Right-of-Way:	В	Building Site:	Total Parcel Acreage: 40.0 acres
$1,320' \times 33' = 43,560 \text{ sq}$	. ft.		
(less Building Site road from	tage)	$130' \times 650' = 84,500 \text{ sq. ft.}$	(less Other): (2.0) acres
$130' \times 33' = (4,290) \text{ sq. } 130' \times 33' = (4,290) \text{ sq. } 130'$	ft. T	Total Other: 84,500 sq. ft.	(less Undeveloped): (1.0) acre
Total Undeveloped:		Or 1.940 acres	Total Agricultural: 37.0 acres
39,270 sq. ft.			
Or 0.902 acre		Rounded to 2.0 acres	
Rounded to 1.0 acre			

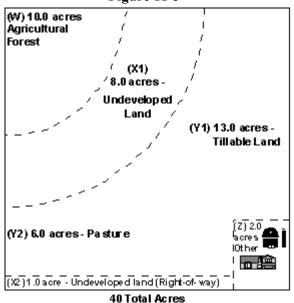
#### **Land With Several Classifications**

The following example illustrates a 40-acre parcel that has land of several different classifications. The area within each class has been rounded to the nearest acre. This parcel contains 10 acres of agricultural forest land next to a low, swampy area bordering a small stream. This area of forest is eligible for agricultural forest classification since it is located on a parcel with land that was classified as agricultural on January 1, 2004 and on January 1 of the assessment year. The parcel's remaining acreage includes pasture, tillable cropland and a 2 acre building site. The

11-14 Revised 12/08

parcel includes a 33' wide road right-of-way of nearly one acre that fronts the building site, pasture, and tillable land. Figure 11-3 depicts this arrangement.

Figure 11-3



An assessor would classify the parcel in Fig. 11-3 as follows:

Agricultural Forest (W)		10 acres
Undeveloped land (X)		9 acres
Lowland (X1 - swamp)	8 acres	
Right-of-way (X2)	1 acre	
Agricultural (Y)		19 acres
Tillable (Y1)	13 acres	
Pasture (Y2)	6 acres	
Other - Building Site (Z)		2 acres

Only the 13 acres of tillable cropland (Y1) and the 6 acres of pasture (Y2) are devoted primarily to agricultural use and are classified as agricultural land (Class 4).

Undeveloped land (Class 5) is a residual land class that may include bog, marsh, lowland brush, idle cropland and pasture, and other non-productive lands not elsewhere classified. Road right-of-way fronting a parcel of agricultural land is

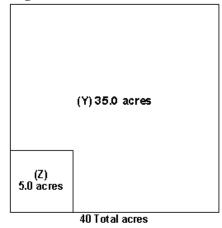
undeveloped land if it is not used in agriculture. It is unlikely that all undeveloped land has the same market value. For example, the property in Figure 11-3 has two areas of undeveloped land totaling 13 acres. The one acre of land found within the road right-of-way and fronting the agricultural land (X2) is not used for agriculture and has limited value to the titleholder. Therefore, the assessor should assign it a nominal or token value. The other parcel of undeveloped land (X1) may have greater market value attributable to its potential recreational use (fishing, hunting, etc.).

#### Lot Sale and Leaseback

Last spring a farmer sold 5 acres out of a 40 acre legal description. The 5 acre parcel was recorded with a new legal description. The farmer leased the 5 acre lot back from the new owner and continued planting the entire 40 acres in corn. This arrangement is depicted in Figure 11-4.

In Figure 11-4, the 35 acres owned and 5 acres leased by the farmer comprise the economic unit, or establishment, engaged in the agricultural activity of corn farming (NAICS Industry Number 111150). Parcel (Y) meets the definition of agricultural land and should be classified as such. Parcel (Z) is also a "parcel of agricultural land" because it is devoted primarily to agricultural use and contains no buildings or improvements.

Figure 11-4



11-15 Revised 12/08

#### **Residence With Stable and Horse Pasture**

#### Figure 11-5




Figure 11-5 depicts a house on a 10-acre parcel that was classified residential in 1995. The owners have a small outbuilding used as a stable for two horses and devote 8 acres of their property to pasturing the horses.

Although the owners use 8 acres to pasture their horses, this is not an "agricultural use" as they are not primarily engaged in the production of horses for sale. Therefore, the 8 acre pasture is not "devoted primarily to agricultural use" and cannot be classified as a parcel of agricultural land. The predominant use of the property is residential and it should be classified as such (Class 1).

## **Land Held For Future Development**

A real estate developer purchases a 40 acre parcel of agricultural land for future development. The developer leases the 40 acres (one legal description) back to the farmer and the entire forty acres remains in agricultural production. The 40 acres continue to be a "parcel of agricultural land" as long as it remains in agricultural production.

## **VALUATION**

Beginning with the 2000 assessment, all agricultural land should be valued at their use value. The phase-in of use value assessment that began with the 1998 assessment was terminated by the Farmland Advisory Council in October 1999.

The Farmland Advisory Council annually adopts guideline use values (per acre) for each category of agricultural land for every municipality in the state. Use value is determined annually by estimating the net rental income per acre from agricultural use for each category in every municipality and dividing by a localized municipal capitalization rate. Chapter Tax 18.07(1) specifies the method and data sources for determining use value. Although guideline use value estimates will be produced and published annually by the department (Chapter Tax 18.07(2)), assessors should become familiar with the valuation method as described in Chapter Tax 18. Appendix 11-B contains a short paper detailing the Farmland Advisory Council's recommended method for estimating use value.

Chapter Tax 18.07(3) directs the assessor to determine the use value of each parcel of agricultural land in their municipality based on the published guideline use values and make one or both of the following adjustments if necessary:

- 1) Tax 18.07(3)(a) allows the assessor to adjust the guideline use values to more accurately reflect the use value of the parcel of agricultural land.
- 2) To ensure equity between classes of property, Chapter Tax 18.07(3)(b) states that "assessors shall equate the use value of each parcel of agricultural land to the general level of assessment in the taxation district in which that parcel of agricultural land is located."

#### Valuation of "Other"

Agricultural building sites (farm sets) and residences of the farm operator's spouse, children, parents, or grandparents, now classified as "Other," should be assessed at market value according to section 70.32(1), Stats. The assessor should apply generally acceptable appraisal practices when valuing "Other" property.

11-16 Revised 12/08

The valuation of farm sets present a unique appraisal problem to the assessor. Traditionally, the best evidence of a property's market value comes from the sale of other reasonably comparable properties. A farm set, however, is part of an enterprise, a farm, and does not sell without agricultural land.

The principle of highest and best use will guide the assessor to the appropriate approach to value. For example, using residential lot sales to value "Other" land where restrictive agricultural zoning would prohibit residential development would be inappropriate. In this case, the assessor needs to recognize the farm set as an integral part of the farm enterprise.

Analyzing agricultural sales will yield information about the market value of agricultural land and improvements that the assessor might use to determine the contributory value a farm set. The second part of this chapter discusses traditional agricultural methodology that could help the assessor in valuing the non-agricultural areas of a farm.

## **Rural Farm Valuation Example**

Chapter Tax 18 contains instructions for calculating the use value of parcels of agricultural land. The following steps outline one possible application of the instructions:

- 1. Equate the municipal guideline use values per acre to the general level of assessment by multiplying the published guideline use value for each category of agricultural land by the estimated general level of assessment in the community for the current year. Be sure to document how the ratio was estimated.
- 2. If necessary, adjust the municipal equated use values per acre to reflect more accurately the use value of agricultural land in the municipality. For example, where the distribution of acres among the categories of agricultural land varies significantly between the municipality and the county, a community wide adjustment to the equated use values may be warranted. Again, be sure to document the rationale used to adjust the equated use values.
- 3. Apply the equated/adjusted municipal use values per acre to each parcel of agricultural land. Multiply the equated/adjusted use value per acre for each specific category of land by the current number of acres in each category. If affected by a specific condition that varies from that generally found in the municipality, adjust the use values to more accurately reflect the condition's effect on use value. Sum the value of all categories to get the total agricultural parcel use value.
- 4. Calculate the parcel's total current assessment by adding the value of all non-agricultural classifications to the use value of the agricultural parcel calculated in step 3.

## **Calculating Municipal Use Values**

The following example illustrates the valuation process for a parcel of agricultural land. The guideline use values published for the municipality are:

<u>Category</u>	Guideline Value/Acre
1 <sup>st</sup> Grade Tillable	\$513
2 <sup>nd</sup> Grade Tillable	\$431
3 <sup>rd</sup> Grade Tillable	\$315
Pasture	\$126

The assessor needs to estimate what the overall level of assessment of the municipality will be for the current year.

Assessment/sales ratio analysis is an important tool for measuring assessment performance including the level of assessment. Assessment/sales ratio analysis can help the assessor establish the trend in real estate market values that could be used to predict the current year's level of assessment. Other potential sources of data are Equalization's Sales Analysis and Major Class Comparison reports for the municipality. For more information on these reports and estimating the general level of assessment, contact your District Supervisor of Equalization. See Chapter 14 for an in-depth discussion of assessment/sales ratio analysis.

11-17 Revised 12/08

In our example, through a sales analysis the assessor establishes that the general level of assessment has dropped an average of 5 percent each year since the last revaluation. Last year the overall assessment ratio was 85%. Given the recent trend, the assessor estimates that the overall assessment level of the community this year will be 80%.

Multiplying each guideline use value by 0.80 gives the assessor equated guideline use values of:

<u>Category</u>	Equated Value/Acre
1 <sup>st</sup> Grade Tillable	\$410
2 <sup>nd</sup> Grade Tillable	\$345
3 <sup>rd</sup> Grade Tillable	\$252
Pasture	\$101

### Calculating the Agricultural Parcel Use Value

For each parcel of agricultural land, multiply the current number of acres by the equated/adjusted municipal use value for each category of agricultural land. In our example, the use value of the parcel of agricultural land is:

		Municipal	
Category	Acres	Value/Acre	Use-Value
#1	20	\$410	\$8,200
#2	21	\$345	\$7,245
#3	12	\$252	\$3,024
Pasture	15	\$101	\$1,515
Total for Parce	l of Agricultu	ral Land	\$19,984

**NOTE:** The second section of this chapter examines

some traditional assessment practices used in agricultural valuation before use value legislation was passed in Act 27. We provide it for reference. It will be of value to the assessor when classifying and valuing land on a farm. In addition, the section on analyzing arm's-length sales of multi-class agricultural properties will provide useful information about the market value of their non-agricultural components (land and improvements).

### TRADITIONAL AGRICULTURAL VALUATION

Rural agricultural lands are defined as areas in open country and are distinguished from urban agricultural lands in or near cities and villages or other densely populated areas. Rural agricultural lands are usually large tracts used for producing crops and raising livestock and whose principle value arises out of such use. Lands used for agricultural purposes in urban areas may have a market value that is influenced to a large extent by factors other than the capability of raising crops. Not all rural lands are suitable for agricultural use but may be more suitable for the raising of timber and other commercial forest products. Such lands as well as undeveloped lands are called residual lands and are discussed in Chapter 12.

An agricultural property's greatest asset is it's soil. An area's soil make-up usually determines the type of farming. The soil conditions on a farm often dictate the amount and kind of soil management necessary to produce a crop. Soils play such an important part in rural agricultural valuation that it is essential to have a sound knowledge of soil make-up and productivity.

It is also important to understand how climatic conditions affect soils and land values. Climatic influence on yields is not likely to vary within a farm, but the affect between farms is often of consequence and, over a wide territory, may be decisive. Climate affects land use, and land management through limiting the kinds and yields of crops that can be produced on certain types of soil. Climate includes many items: precipitation, evaporation, sunshine, length of day, length of frost-free season, temperature, hail, and winds. All of these factors affect different soils in different ways. The assessor should be aware of how these factors affect the soils in the assessment district, the crops that can be grown, the expected yields, and thus, the agricultural use-value. Information on weather records can be obtained by contacting the USDA or the United States Weather Service.

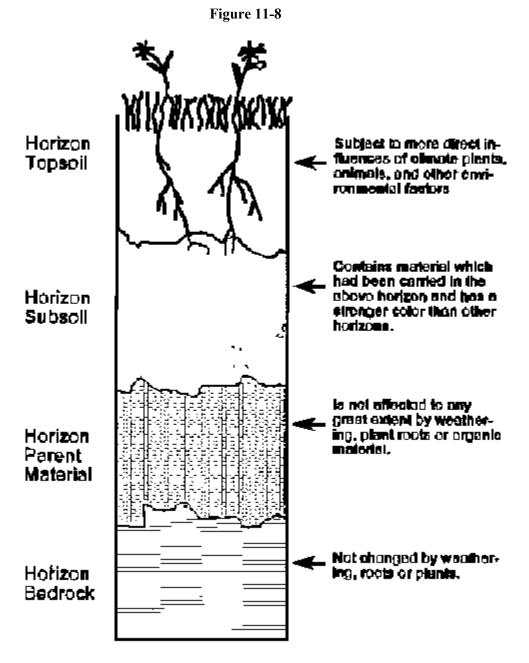
## **Soil Surveys**

County-wide soil surveys have been made in many counties by the Soil Conservation Service of the U.S. Department of Agriculture. The purpose of these surveys is to identify the kinds of soils in the county, where they are located, and how they can best be used. Soil surveys are planned to eventually be made for every county in the state. The assessor may use the soil survey to grade land in those counties where the survey is available. The soil

11-18 Revised 12/08

survey provides important information on the capabilities and characteristics of soils. The use of this information will help the assessor grade the soil in a consistent and uniform manner. (An in-depth analysis on soils, their uses, characteristics, and capabilities can be found in all soil surveys.)

A soil survey is made by examining the soil from borings made in a systematic coverage of all the land in the county. The borings are done with an auger or spade and allow the professional soil scientist to analyze the soil make up. Detailed examination of the soil is done by examining, and describing when necessary, the soil profile. A soil profile is a vertical cross section in sequence of natural layers (called horizons) from the surface of the soil (surface layer or topsoil) down through the subsoil and into the underlying parent material. In some places, bedrock is encountered within the five foot depth that most soils are examined (see Figure 11-8).



Soils that have similar lower horizons make up a soil series. The surface texture may differ within a series and will be a phase within a series.

11-19 Revised 12/08

Except for different texture in the surface layer, all of the soils of one series have major horizons that are similar in thickness, arrangement, and other characteristics. Soil scientists then classify and name the soil series based on the morphological characteristics (color, texture, structure, consistence) and the arrangement of the various soil horizons present. Many times the name given a soil series relates to the location near where the soil was first examined, described, and mapped with sufficient acreage. For example, the Kewaunee soil series includes soils with similar profiles and is prevalent in northeastern Wisconsin especially around the City of Kewaunee.

Other features, such as slope, degree of erosion, depth, stoniness, substratum features, and flooding are the basis for other kinds of phases besides surface textures. These kinds of features, either individually or in combination affect use and management of the soil. Table 11-1 shows the Kewaunee series separated into soil phases.

Table 11-1

<u>Phase</u>	Slope
Kewaunee loam	2 to 6 percent
Kewaunee loam	6 to 12 percent eroded
Kewaunee loam, gravelly substratum	2 to 6 percent
Kewaunee silt loam	2 to 6 percent
Kewaunee silty clay loam	6 to 12 percent severely eroded

During soil mapping the soil scientist examines the soil properties, as discussed previously, and draws lines and places symbols on an aerial photograph to identify and locate the different phases that he has separated in the landscape as shown in Figure 11-9.


## **Mapping Units**

The black lines on the aerial photo field sheet are the boundary lines between the different kinds of soils. The area enclosed by a soil line with its symbol is termed a mapping unit. Within one of the mapping units on the map in Figure 11-9 you will find the field symbol 92B1. This identifies the mapping unit by soil phase, slope, and degree of erosion in that order. In published soil survey reports, the soil phase is identified by letters rather than numbers, for example Ke. A table of these symbols is provided in each survey.

#### **Mapping Unit Name**

The number "92" in the previous example is the symbol for the soil phase, in this case, Kewaunee silt loam. The letter "B" represents the slope class. The symbol "1" is the degree of erosion. The complete symbol 92B1 translates into the mapping unit name of "Kewaunee silt loam, 2 to 6 percent slope, slightly eroded". In recent years, the "slightly eroded" has not

Figure 11-9



been included in the name but the degree of erosion is understood to be this condition, thus the published symbol would be KeB. In the following paragraphs, soil texture, slope, and degree of erosion are explained more fully.

11-20 Revised 12/08

#### **Soil Texture**

Determination of the soil texture in a soil series is based on the different sized particles in the soil. The Soil Conservation Service groups soil particles into standard categories as defined in Figure 11-10.

An obvious observation from Figure 11-10 is that the sand particles are the largest, silt particles medium-sized, and clay particles the smallest. One method soil scientists employ in measuring the diameters of the particles involves using a series of sieves with screen openings equal to size limits. After dividing a soil into its various particle sizes, the percentage of each size fraction by weight may be calculated and applied to a Soil Conservation Service soil textural triangle in order to determine the soil textural class. Let's use the following example of soils A and B in order to illustrate the proper use of a soil textural triangle. (The Soil Textural Triangle is shown in Figure 11-11).

Soil A				
Size Fraction	Percentage of soil by weight			
Sand	20%			
Silt	60%			
Clay	20%			
	Soil B			
Size Fraction	Percentage of soil by weight			
Sand	20%			
Silt	10%			
Clay	70%			

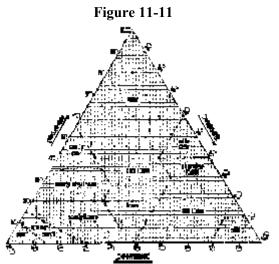


Figure 11-11 shows each side of the soil textural triangle is designed specifically for the percentages of either the sand, silt, or clay size particles. The soil textural class may be determined by extending lines from each side of the triangle at the proper percentage points and locating the intersection. Intersection of the three lines for soil A indicates that the textural class should be a silt loam while soil B falls within the clay region. It seems logical that soil B was determined to be a clay since 70% of the particles by weight are clay size.

Soil texture is a very significant characteristic because it relates to the soil's ability to drain or retain water, ability to retain plant nutrients, potential to erosion, and potential to swell on wetting.

#### Slope

As previously mentioned, the capital letter in the map unit symbol indicates the slope class. Standard slope classes according to the Soil Conservation Service are listed in Table 11-2. Slope range is given in percentages, rather than degrees, and represents the fall per hundred feet or the difference in elevation between two points 100 feet apart on which the soil occurs. In the example, the letter "B" represents a range of slope between 2 and 6 percent. This means that on the less sloping end of this range there is a drop of 2 feet for each 100 feet and on the more sloping end a drop of 6 feet for each 100 feet. Terminology for simple and complex slopes are also given in Table 11-2. Simple slopes are most common while complex slope terminology is most often used for describing morainic areas, dunes, or other extremely irregular land forms where slope changes frequently over short distances.

11-21 Revised 12/08

Table 11-2

Simple Slopes			Complex Slopes		
Class Symbol	Range in %	Slope Description	Class Symbol	Range in %	Slope Description
A	0-2%	Level	M	0-6%	Undulating
В	2-6%	Gently Sloping	CK	6-12%	Rolling
С	6-12%	Sloping	DK	12-18%	Hilly
D	12-20%	Moderately Sloping	EK	18-30%	Steep
E	20-30%	Steep	FK	Over 30%	Very Steep
F	Over 30%	Very Steep			

Slopes, depending upon the severity, may affect the type or size of improvements constructed, the building of roads or highways, the types of on-site waste disposal system allowed, the species of trees and crops grown, and the productivity of the crops presently grown.

## **Degree of Erosion**

As previously explained under "Mapping Unit Name", the third and last figure in the map unit symbol, which is a number, indicates the degree of erosion. The estimated amount of topsoil that has been removed since the soil originally formed determines the degree of erosion that is used. Very brief standard Soil Conservation Service definitions for degree of erosion are given in Table 11-3. In recent years, the "1" used to denote slightly eroded has not been used with the map unit symbol but the degree of erosion is still understood to be slight.

### **Kinds of Soil Maps**

There are numerous kinds of soil maps presently available in Wisconsin with new and updated maps being produced continuously. Most soil maps may be obtained from the United States Department of Agriculture - Soil Conservation Service county office, the Soil Science Department at the University of Wisconsin, or the University Extension Services county office. Four of the most commonly used and readily available maps include the old (pre 1950) surveys, soil association maps, field sheets of on-going soil surveys, and final published (modern detailed soil surveys).

Table 11-3

Erosion Status	Condition of Topsoil
+ (not used in more recent surveys)	Deposition (Soil being deposited)
1 (not used in more recent surveys)	Slight (less than 1/3 of original topsoil gone)
2	Moderate (1/3 to 2/3 or original topsoil gone)
3	Severe (2/3 or more of original topsoil gone)

#### Old (Pre-1950) Surveys

Soil maps published by the United States Department of Agriculture prior to 1950 were generally produced at a scale of 1 inch equals 1 mile and might properly be called semi-detailed. Produced on a county basis for approximately 75 percent of the Wisconsin counties, they may become the best information available in counties that don't presently have the modern detailed soil survey completed. This type of map usually shows the pattern of individual sections of land; more detailed maps or on-site inspections are required for separate parcels of property. Map units for these surveys are a combination of outdated soil phases, currently recognized soil phases and miscellaneous land types all with little reference to slope or erosion.

11-22 Revised 12/08

## **General Soil Maps**

General soil maps show soil associations for the area designated. A general soil map for the state is available from the University of Wisconsin Geological and Natural History Survey at a scale of 1:250,000. Published soil survey reports contain a general soil map for the county at a scale between 1:126,720 to 1:253,440. The general soil map should be used for the analysis of large land areas and not for individual parcels. This is because of the general nature of the map. The mapping units for these kinds of maps are known as soil associations. An association consists of one or more major soils and some minor soils; however it is named for the major soils. For example, an association of Fox-Casco-Matherton contains each of the three soils listed in the name. The soil association shown on the county maps are represented by a number and those on the state map are represented by a letter. With the county general soil maps a percentage is given for the area each soil occupies within the association. Table 11-4 shows soil association 2 (Fox-Casco-Matherton) with the corresponding percentages for each soil and for minor soils.

	Table 11-4	
Map Symbol	Soil Name	Percent of Soil
		Association
2	Fox silt loam	26%
	Casco loam	12%
	Matherton silt loam	12%
	Minor soils	50%

### **On-going Soil Surveys**

Soil surveys in various stages of completion in a county are also a source of soil information prior to the publication of the survey. The survey is mapped on a photobase of either 1:20,000 or 1:15,840. Mapping symbols consist of a number for the kind of soil, a letter for the slope and numbers for the degree of erosion (refer to "Degree of Erosion" for further explanation). Upon publication of the soil map, the number for the kind of soil becomes a pair of letters, but the notation for slope and erosion remains the same. During the course of the survey the field sheets are subject to change until the final correlation processes are completed. This should be kept in mind when using soil maps from an on-going soil survey. The soil survey party leader should be contacted for first hand information regarding information about the soils in the county. Figure 11-12 is an example of a quarter section on a field sheet from the Kewaunee County soil survey with some explanation of a few map symbols. This particular field sheet has not gone through the correlation process and some map symbols and soil lines may change before publication.

**Figure 11-12** 

## Kewaunee County, Town of Casco T24N R24E, Section 35, NE 1/4 1:15, 840



Map Symbol	Soil Type	Slope	Erosion
02	Carbondale Muck	0-2%	Slight
391B	Zurich Silt Loam	2-6%	Slight
223C2	Hortonville Silt Loam	6-12%	Moderate

#### Final Published Surveys (Modern Detailed Soil Surveys)

Modern detailed soil surveys are produced by the Soil Conservation Service on a county basis usually at scales of 1:20,000 or 1:15,840. Presently 46 counties in Wisconsin have modern detailed soil surveys available while the remaining counties are either in the process of being surveyed or are in the planning stages. See Figure 11-13 for the soil survey status of the various counties.

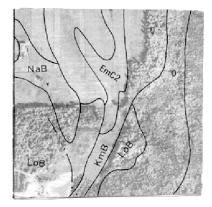
After all correlation and compilation procedures are completed, the final published survey is printed and made publicly available. Soil boundaries and symbols are subject to change up to the time of publication. Normally there is little change other than the conversion of field symbols to publication symbols. The new map symbol will have a group of letters designating the soil type instead of numbers while slope class and erosion status retain the same code format. All map symbols used in the county are included in a soil legend for each on-going soil survey and final published survey.

All soil series correlated in the county will be listed and described in the survey. The procedure for finding sections and towns is listed in the front of the book. A table of contents and description on how the survey was made are also in the book.

Figure 11-14 is an illustration from the Door County final published survey. It shows a quarter section of the map and typical map symbols. An explanation of the map symbols is found below the quarter section.

Figure 11-14

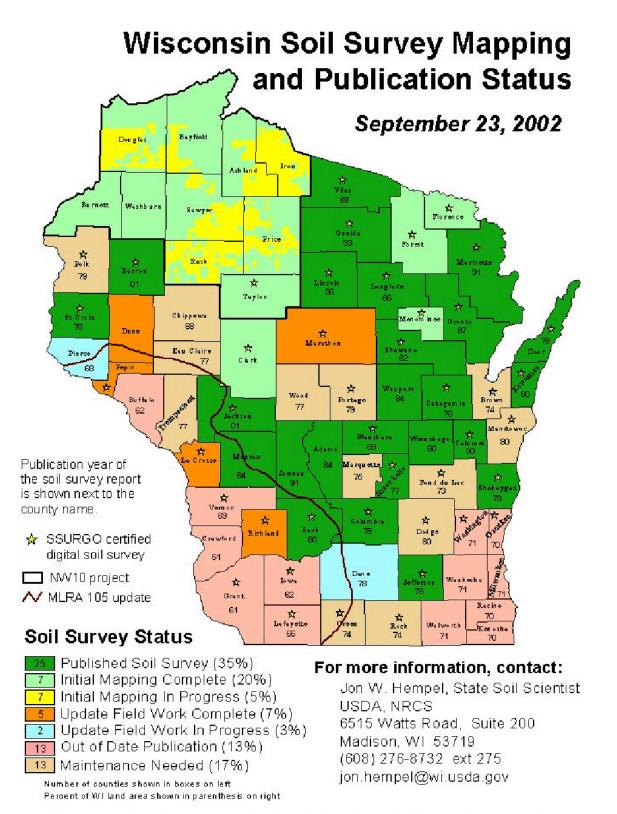
Door County, Town of Sevastopol
T28N R27E, Section 20, NE 1/4 1:15, 840



Map Symbol	Soil Type	Slope	<b>Erosion Status</b>
Bp	Bonduel Wet Variant Loam	0%	Slight
EmC2	Emmet Sandy Loam	6-12%	Moderate
LoB	Longrie Loam	2-6%	Slight

11-24 Revised 12/08

Figure 11-13 Status of Soil Survey



## **USDA - Natural Resources Conservation Service**

A color map is available at the web site - http://www.wi.nrcs.usda.gov/images/maps/mapping status web.jpg

11-25 Revised 12/08

## INFORMATION CONTAINED IN THE SURVEY

## **Drainage (Natural and Artificial)**

Natural soil drainage may be defined as the ability of the soil to accept water at the ground surface and allow it to pass through the soil profile. Soil drainage can directly affect crop production, construction of buildings and roads, and suitability for septic systems. The Soil Conservation Service recognizes seven classes of natural drainage: excessively drained, somewhat excessively drained, well drained, moderately well drained, somewhat poorly drained, poorly drained, and very poorly drained.

Artificial drainage improves the soil's ability to drain the excess water from its profile, which in turn increases its utility. One method known as artificial surface drainage, may be accomplished by forming the land into a system of shallow field ditches which empty into larger ditches and extend to a suitable point of release for the water. A subsurface drainage system, consisting of a series of tile (cement, clay, or plastic) laid at a specific depth and grade, aids the removal of excess water.

Since soil drainage either by natural or artificial means frequently dictates the suitability of potential land uses, it does affect the land value. Because soil drainage is a significant soil characteristic, the assessor must consider it when estimating use-value.

## **Septic System Suitabilities**

The conventional septic tank soil absorption system when properly installed on suitable soils is a satisfactory method of household waste disposal. It works on the premise that after the solids settle out in the septic tank and the effluent or tank overflow is released into the soil, the effluent percolating or slowly draining through the soil profile results in purification. Many Wisconsin soils do not contain the proper characteristics or depth in order to accept and purify septic tank effluent efficiently. To use this system the soil in which it is installed must have the following characteristics as described in the Wisconsin Administrative Code:

- a) a percolation rate faster than 60 minutes/inch (for definition of percolation see the glossary)
- b) a depth of 5 feet or more to high groundwater or bedrock
- c) a surface slope less than 10-20% (exact percentage depends upon the measured percolation rate)
- d) a location outside a flood plain (for definition of flood plain see the glossary)

Detailed soil surveys rate each soil as having either a slight, moderate, severe, or very severe degree of limitation for a septic tank absorption system. Alternate systems such as a mound system, which raises the absorption system above the natural soil surface into a filled area, or a holding tank system that simply stores the waste, are two possible ways to overcome the soil limitations. Contact your county zoning administrator or sanitarian to determine county rules, regulations, and procedures about on-site waste disposal. Assessors should become aware of the septic tank suitability ratings of properties in their municipalities since the future land use, and ultimately the land value, may be dependent upon these ratings.

## **Land Capability Classification**

The capability classification is a grouping of the soils into capability units based upon the most suitable usage for each soil phase. In this system all the kinds of soil are grouped at three levels: the capability class, subclass, and unit. The eight capability classes in the broadest grouping are designated by Roman numerals I through VIII (See Table 11-5). In Class I are the soils that have few limitations, the widest range of use, and the least risk of damage when they are used, while soils in higher classes have progressively greater limitations. In Class VIII are soils and land forms so rough, shallow, or otherwise limited that they do not produce worthwhile yields of crops, forage, or

11-26 Revised 12/08

wood products. The subclasses indicating major kinds of limitations within the classes are illustrated by adding a small letter e, w, s, or c to the class numeral, for example, IIe. The letter e shows that the main limitation is risk of erosion, w means that water in or on the soil interferes with cultivation, s indicates that the soil is limited mainly because it is shallow, droughty, or stony, and c refers to climate as the chief limitation. Within the subclasses are the capability units; groups of soils enough alike to be suited to the same crops, to require similar management, and to have similar responses to management. Capability units are normally identified by numbers assigned locally, for example, IIe-1 or IIIe-4.

#### **Predicted Yields**

The modern detailed survey usually includes a list of the predicted yields for principal crops grown in the county. Recently, surveys have been listing productivities solely for a high level of management while older detailed surveys might show both an average and high management level figure. Principal crops contained in the survey commonly are corn for grain, corn for silage, oats, alfalfa, brome hay, and pasture (mainly bluegrass).

Table 11-5

Major Land Use Suitability	Land Capability Class (Degree of Limitations)	Major Soil Limitations with Management Practices if Applicable
Suited for Cultivation	I Few limitations. Very good land from every stand-point.	
	II Moderate limitations or risks of damage when used for crops.	e Contouring, contour strip cropping, terraces, waterways. s Protect from flooding, drainage. w Maintain good soil structure.
	III Moderate to severe risk of damage, or limitations. Regular cultivation possible if limitations are observed.	e Contouring, contour strip cropping, terraces, diversions w surface and/or tile drainage, diversions. s Wind erosion control, irrigation, moisture conserving practices
	IV Severe limitations. Can be cultivated with special management	e Contour strip cropping, diversions, renovation or top-dressing, woodland w Protect from flooding, surface drainage. s Moisture conserving practices, wind erosion control.
		Adapted to:
Not Suited for Cultivation	V Not suited for cultivation because of wetness, stones, overflows, etc.	Grazing or forestry
	VI Too steep, stony, wet, or droughty for cultivation. Moderate limitations for grazing or forestry.	Grazing or forestry
	VII Very steep, rough, wet, or sandy. Severe limitations for grazing or forestry.	Grazing or forestry
	VIII Extremely rough, swampy, etc.	Wildlife, watershed protection, recreation.

Productivities listed in surveys published some years back might seem unrealistically low due to the many recent technological advances in the agricultural field. These outdated yield figures remain useful on an individual soil comparison basis because the most and least productive soils in each municipality may still be determined. Muck soils, normally existing in the environment as a non-productive entity, should be dealt with cautiously since they become extremely productive under a high level of management (e.g. artificial drainage).

Figure 11-15 shows the interpretation for Kewaunee silt loam soil. This report lists the yield estimates for crops best suited for each capability unit under high level management conditions. An example of high level management conditions would be contour strip-cropping where clean-tilled crops (e.g. corn) are grown in alternating strips with close growing crops (e.g. alfalfa) in order to reduce erosion of the soil. An assessor can use

11-27 Revised 12/08

capability classification information from the soil survey to develop land unit values by analyzing farms that sell in the district. The land unit values can then be used in valuing all agricultural lands in the district on a uniform basis.

## Other Uses of the Soil Survey

Additional information generally included in the survey may be significant to the assessor. The assessor can use this information to estimate the potential and probable uses for a specific parcel. The additional information includes:

- 1. **Woodland groups** (soils grouped according to their suitability for producing various species of woodland shrubs and trees)
- 2. **Wildlife habitat groups** (soils categorized on the basis of their suitability for producing elements of wildlife habitat)
- 3. **Soil suitability ratings** (soils rated on the basis of their suitability as a source of topsoil, sand, gravel, and highway fill)
- 4. **Soil limitation ratings** the estimated degree and kind of soil limitations for various recreational uses, residential development, commercial and light industrial development, agricultural drainage, irrigation, construction of highways, streets, railroads, airports, buildings, and unique purposes like sanitary landfills, sewage lagoons disposal systems, corrosion potential for conduits, reservoir areas, embankments, terraces, diversions, and grassed waterways.)

An assessor can also use the soil survey to grade class 4 tillable land. Slope, capability classification, and predicted yields will assist in the rating of tillable lands. The grading of agricultural land is discussed in more detail later in this chapter.

## **Limitations of the Detailed Survey**

The smallest area shown on the maps is approximately five acres. Individual parcel analysis would have to be performed on site for properties containing less than five acres. The scale of the maps is four inches to the mile. Enlarging the maps to eight inches to the mile would make them easier to read but does not improve the accuracy or detail.

The soil survey may be outdated. Landscape changes and alterations will not be reflected on the survey if they occur after the survey publishing date.

The soil survey is not exact. Users of the soil survey must realize that in a natural landscape the pattern of soils is such that one kind of soil grades into another kind and that soils don't end abruptly and another begin exactly where the boundary line is drawn. Soil boundaries are actually transitional zones where soils gradually change in characteristics; these zones may range from a few feet to several yards wide. Up to 15% of the phase or map unit may consist of different soils than the one indicated by the map symbol simply because the smallest area shown is about five acres in size.

## Soil Survey Availability

An assessor should contact the county office of the Soil Conservation Service for information about the availability of soil surveys. In those counties where maps and survey publications have been available for a long period of time, a check should be made to see if changes have been made. The assessor should always confirm the soil survey information through physical inspection of the land.

11-28 Revised 12/08

### OTHER ASSESSMENT AIDS

## Maps

Maps provide comprehensive information on the existence, location, height, land form, and distances between ground features such as:

1. Populated areas

3. Parcel shapes and sizes

5. Buildings

2. Routes of travel

4. Vegetation cover

6. Natural features

Locating real property is one of the major steps in the assessment process. Maps are a fine resource for locating and analyzing property. A map is defined as a mathematically determined representation of a portion of the earth's surface systematically plotted to scale upon a plane surface. All information for reading a map is given on the outer edges of the map. Since all maps are different, both in subject and scale, it is essential for the marginal information to be examined prior to reading the map.

Many different types of maps have been made to depict the different features of any geographical area. All geographical features cannot be legibly placed on one map, so numerous maps are necessary. Maps which provide helpful information are:

- 1. **Plat Maps** (Comprised of all civil townships within a county. Contains: name of property owner, acreage, roadways, sets or buildings, alphabetical property owner index, rivers, lakes, sections, town, ranges, outer corporate boundaries of villages and cities, railroad lines, and cemeteries.)
- 2. **City and village plat Maps** (Contain information on subdivisions, parcel size and number, and a cross reference to the property owner.)
- 3. **Topographic Maps** (These maps show the relief and vegetation cover for a geographical area. They show the location and shape of the mountains, valleys, and plains. The maps also show the network of streams, rivers, lakes, the principal works of man, and the vegetation cover.)
- 4. **Certified Survey Maps** These are maps which show an area of land that has been surveyed. Once surveyed, the parcel is drawn on a sheet of paper which also contains: a known point; the name, seal, and signature of the surveyor; the date when the survey was done; the inclusion of any roads that the parcel fronts; the position of any structures on the parcel; and a metes and bounds description of the parcel. The map is recorded at the county Register of Deeds Office and is assigned a map number and document number. Once assigned these numbers, the parcel may be legally described by listing the map or document number.
- 5. **Floodplain and Shoreland Mapping** These are maps that show the topography of floodplain and shoreland areas. The maps also delineate floodplain and floodway boundaries, in order to assist in the establishment and administration of floodplain and shoreland ordinances. This mapping program is administered by the Department of Natural Resources and assistance to counties and municipalities is handled by that department. (Chapter 87.31 of the Wisconsin Statutes)
- 6. **Agricultural Maps** These are maps that locate lands in the state which should be considered for preservation because of their agricultural significance. Maps will be prepared first for those portions of the state where the need for agricultural preservation is of the highest priority. The maps are based upon data such as: soil surveys, aerial photography interpretation, existing agricultural zoning, surveys, and may be supplemented by on-site surveys and other studies. The maps are prepared and the program is administered by the Department of Agriculture, Trade, and Consumer Protection and the Department of Local Affairs and Development (Chapter 91.05 of the Wisconsin Statutes).

11-29 Revised 12/08

7. **Wetland Maps** – These are maps that show the locations of wetlands as defined and mapped by the Wisconsin Department of Natural Resources.

Plat books are usually published by the county or on occasion by local banks or businesses who use them for advertising purposes. The county clerk's office usually has a supply. The plats often become outdated as they are published every 2 to 5 years. However, the real property lister usually has an up-to-date map.

City and village plats may be found in different locations such as:

- 1. City or village hall
- 3. Register of Deeds office
- 5. Real property lister's office

- 2. Assessor's office
- 4. Municipal engineer's office

Topographic maps are available in areas which have been surveyed by the U.S. Geological Survey. The source for these maps in Wisconsin is the Geological and Natural History Survey, Mapping Section, 1815 University Avenue, Madison, Wisconsin, 53706.

11-30 Revised 12/08

KEWAUNEE SEPIES

Figure 11-15 (1 of 2)

¥10075

SOIL INTERPRETATIONS RECORD

MLRA(S): 91. 95A. 95B REV. FLA. 5-84 TYPIC HAPLUDALFS. FINE, MIXED. MESIC WELL DRAIMED THE KEWAUNEE SERIES. WELL OPAINED. CONSISTS OF WELL DRAINED SOILS FORMED IN A THIN MANTLE OF LOESS OF LOAMY DEPOSITS AND MODERATELY FINE AND FINE TEXTURED GLACIAL TILL ON UPLANDS. THE SUPFACE LAYER IS VERY DARK GRAYISH BROWN SILT LOAM 8 INCHES THICK. THE SUBSOIL IS DARK BROWN SILTY CLAY LOAM IN THE UPPER 3 INCHES AND REDDISH BROWN CLAY IN LOWER 16 INCHES. THE SUBSTRATUM IS REDDISH BROWN SILTY CLAY LOAM. SLOPES GANGE FROM 0 TO 45 PERCENT. MOST AREAS ARE USED FOR CROPLAND.

							TOBIES	- MMA	_Luzz	ERIIES.										12	٠.
DEPTHI				1						_			The state of the s			TERIA			LIGUID		- 6
(IN.)	US	DA TEXTUR	E		UNIF	IED			AASHT	0						ING_S			FILLIA		
1							ļ					CIL			.10			200		TIABET.	
0-101	SIL. L			CL. C	-ML			. A-								80-1				1 6-11	
0-101	SL		- 1	SM-SC	. sc		14-4		2. 4-	6	10	-5	95-10	0 95	-100	55-7	2 2 5	-40	20-30	1 4-11	ı
0-101	SICL.	C. SIC		CL. C			14-7				10	-5	95-10	0 95	-100	90-1	00 70	-95			
10-291	C. SIC	. SICL	7	CL. C			14-1	•			10	-5	85-10	00 00	-100	75-1	00 60	-95	40-70	125-50	1
29-601	SICL.	SIC. C		CL. C			1 A-3				10	-5	85-10	00 00	-100	75-1	00 60	1-05	40-70	115-45	. !
i							1					1	1					1		.1	٠,
DEPTH	CLAY I	HOIST AUL	KI PER	EA-	AV	AILABLE	1 5	SOIL	1 SA	LINITY	SH	RINE	(-  E9	0510	M AI	ND 10	GAN	ici -	COPPOS	VITY	1
(IN.)	(PCT)	DENSITY	1 PIL	TY	WATE	R CAPAC	ITY RE	CTIO	N CHH	HOS/CH	1 5	WELL	166	CIQS	SIER	00.14	ATTE	1			١.
1		(G/CH3)	_1_C1N	HR)	11	INZINI_	1_	[BH1"			TOST.	ENI	LALL S	-1-	168	DUEL_	1231	1_1_11	LEELIS	DECREIS	, 1
0-161	12-20	1.35-1.55	1 0.6	2.0	0.	19-0-24	15.0	5-7.3		-	1	LOW	1.3	71 3	1	5 1	1-3	1_1	116H1.	-FOX-	١,
0-101	10-20	1.40-1.70	1 0.6	0.5	1 0.	16-0-24	15.0	5-7.3		-	1	LOW	1.2	141 3	1 1	3	1-3	1			
0-101	30-50	1.35-1.65	1 0.2	-0.6	1 0.	10-9-23	15.0	5-7.3		-	1400	ERAT	TE 1.3	371_3		<u></u>	1=2	_1			
		1-45-1-85			0.	07-0-20	15.0	-7.8		-	1 H	TGH	1.3	7							
7 7 7 7 7 7 7 7	HEROTE OF THE PARTY	1.55-1.95				06-0-20	17.4	-8.4	1		HOD	ERAT	TE 1 - 3	371							
			1		1 11				i		1		1_	_1_							
		FLOODIN	G		T	HIG	H WATER	TAB	LE	L_CEM	ENTED	PAI	N. I.	SE	ROCS		SUBS	DENC	-IHVOI	CTFNT "	. 1
			•		i	DEPTH			ONTHS								INIT	. ITOTA	LIGPPI	FROST	
																				ACTION	
FOFO	UENCY.	1 0110	ATION_	MON	THE !	LEI)				_L(1N).				N)_		the second second	LINI	LILINI	the second second	ACTION	- 1

	SANIIARY_EACILIIIES		CONSIDUCTION_MATERIAL
SEPTIC TANK ABSORPTION   FIELDS	0-15%: SEVERE-PERCS SLOWLY  16+%: SEVERE-PERCS SLOWLY-SLOPE  1	i i	0-25%: PODR-LOW STRENGTH 254%: POOR-LOW STRENGTH, SLOWF
SEWAGE LAGOON AREAS	0-2%: SLIGHT 2-7%: MODERATE-SLOPE 7+%: SEVERE-SLOPE	SAND	IMPROBABLE-EXCESS FINES
SAVITARY LANDFILL (TRENCH)	0-15%: SEVERE-TOO CLAYEY 15-%: SEVERE-SLOPE, TOO CLAYEY	GRAVEL	IMPROBABLE-FXCESS FINES
SANITARY LANDFILL (AREA)	0-8%: SLIGHT 8-15%: HODERATE-SLOPE 15-%: SEVERE-SLOPE	TOPSOIL	SIL-L-?L-SICL: POOR-APF4 PECCATH   C-SIC: POOR-APF4 PECLAIM-THO CLAYFY
DAILY COVER FOR LANDFILL	0-15%: POOR-TOO CLAYEY.HARD TO PACK 15-%: POOR-TOO CLAYEY.HARD TO PACK.SLOPE	POND RESERVOIR	MAIER MANAGEMENI  1 0-3x: SLIGHT  3-6x: Moderate-Slope  6*x: Severe-Slope
SHALLOW	8-15%: MODERATE-TOO CLAYEY. DENSE LAYER, SLOPE!	<del> </del>	SEVERE-HARD TO PACK
DWELLINGS WITHOUT BASEMENTS		EXCAVATED PONDS AQUIFER FED	SEVERE-NO WATER
OWELLINGS WITH BASEMENTS	0-8%: MODERATE-SHRINK-SWELL 8-15%: MODERATE-SLOPE SHRINK-SWELL 15+%: SEVERE-SLOPE	DRAINAGE	DEED TO WATER
SMALL COMMERCIAL BUILDINGS	0-8%: SEVERE-SHRINK-SWELL 8+%: SEVERE-SHRINK-SWELL,SLOPE	I IRRIGATION	SIL.L: PERCS SLOWLY, POOTING DEPTH SL.SICL.C.SIC: QROUGHTY, PERCS SLOWLY. 9001ING DEPTH
LOCAL ROADS AND STREETS	0-15%: SEVERE-LOW STRENGTH.SHPINK-SWELL 15+%: SEVERE-LOW STRENGTH.SLOPE.SHRINK-SWELL	TERRACES AND DIVERSIONS	0-8% SIL.L.SICL.C.SIC: PERCS SLOWLY   0-8% SI: SOIL RECOVERGE-PERCS SLOWLY   0-8% SI: SLOPE.SOIL BEOWING.PERCS SLOWLY
LAVNS. LANDSCAPING AND GOLF FAIRWAYS	O DA SICICISCISICE. SCIONI	GRASSED WATERWAYS	0-8%: PERCS SLOWLY   0-%: SLOPE.PERCS SLOWLY

Figure 11-15 (2 of 2)

						BECRE	ALLONAL	DEYE	LOPHEN	L							
	SIL.L.						ı	! !		1 0-5	K SIL.L.						
CAMP AREAS   15+%	SIL.L SIL.L.							   PLAY	GROUND		51L.L.					PE	
0~15%	C.SIC	: SEV	ERE-1	roo CL	AYEY			11		0-6	C.SIC						
	<u>Calici</u> SIL.L.					YEY		ļ <del>ļ</del>			CASICI 5% SIL.					EY	
	SIL.L					OPE		ii P	ATHS		25% SIL					LOPE	
PICHIC AREAS! 15+X :									AND		K STL.L						
	C.SIC							!! *	RAILS		5% C.SIG					00 F	
	Casic: Capaci						CROPS	AND P	ASTURE		X_C.SIC: LEYEL_!					75E	
CLASS-		CAPA		CO		l co		DA		GRAS				SOYE		ī	
DETERMINING	į	BILI	TY	ı		SIL		Ì			HAY !			!		Į.	
PHASE	!			L10!		1710		T		T-TION		TVA		L(B		i	
0-2X		52   1747		100	i ikke-	1 16 1 16	IIBRA	I SO TATER -	TTRRT	1 2.0	IRRLN	7 - 3   FRK - 1.		1 34 1 34	1152*	127287	1165*
2-6X	i	2E	i	95	i	1 15	i	80	ì	5.0 1	i i	1 1.0		30	i	İ	İ
2-6% ERODED		2E	1	92	ļ.	15	! !	78	ļ.	1 5.0 1		3.9 1		28	!	!	ţ
5-12% 5-12% ERODED	- 1	3F   36		85	Į.	1 14	!	75   70	1.5	5.0     4.8		3.7   3.6		25   23	!	!	!
12-20X	- [	45	- }	75	† 	1 13		60	i	1 4.5 1		3.5		-	;	i	ì
2-20% ERODED	ì	4E 1	į	65	j	1 11	i	55	i	1 4.1 1		3.4		i -	i	i	i
20-30X	ţ	6E	į	-	\$		1	1 40	İ	1 3.7	1 :	3.3 [		-	l	ļ.	!
PO-30% ERODED P-6% SEV ER	!	. !			!	1	!	!	į.	! !	! .	!		l 1 25	!	1	1
:-0% SEV ER 5-12% SEV ER	!	3E   4E	1	85 65	1	1 11	;	65   55	ŀ	3.9     3.7	•	3.3   3.3		1 20	i	i	i
2-20%_SEY_ER	i	OE_L		i_=	i	i	1	1_40	i	1_3.2_1	i_i_i	3_0_i		1	İ	1	1
							NO_SUL	IARILI	IX								
CLASS-	ORD		e 7 n			NI_PRQ					MIIAL_P!				TOFE	TO PLA	<b>₩</b> T
DETERMINING PHASE	SYM 		ARD .				WIND				MNDN TRI	623	181  Mil		. ME 2 3	IU MLA	·
	13C										RN RED	DAK	62	IEAS	TERN V	HITE P	INE
12+30% NORTH	3R	HODE	RATE	HODER	ATEINC	DERATE	HODER	ATEÍHO	DERATE	SUGAR	MAPLE		157		TE SPR		
	3R   3R									INHITE		4000	!-	!			
3012	i sk	1 SEV 1	ERE	36 VE	*E   3	EVENE	I HUUE HI	1 2 1 2 1	DENATE	INMERIC	AN 84551	W COD	- 1-	- 1		Q	
LASS-DETERMIN'S PH	L ASE L	is		s			I MINDERI SPECII		TE1	i	SPECIES		i	i ī	SPECI	ES	
LL.				E PIN		IRED P				WHITE					MAPLE		11
																	WO   0
	NO			TE-CE		ILILAC					DOGWOOD		18	IALTER		AF DOG	
	NO	RTHER ITE A		TE-CE		ILILAC IRED M					DOGWOOD RANBERR		18				
	NO			TE-CE									18	IALTER			
P74	NO			TE-CE	130	RED M	APLE		30	IAMER C			18	IALTER			
	NO				1 	RED M	HADIIA		ARILII	IAMER C		YBUSH		IALTER IGRAY I I	00G# 00		1
CLASS- DE TERMINING	NOI	17E A	SH		DIENII 	IRED M  I  L  DLIEE  ALERR	APLE HADIIA HABII	AL_ELE	30   	IAMER C		vbush	10   10   1   -1	IALTER IGRAY I I L	00GW 00	DO	1 1 1 1 1 1 1 1 1 1 1 1 1 1 1 1 1 1 1 1
DETERMINING PHASE	NOI   WH               	ITE A	SH IGRAS	15 51 1 15 51 1	130	LLEEL ALER HARDW	APLE HABITA HABITA O (CON) S (PLA)	AL_ELE IFERIS NIS_L	30   	IAMER C	RANSERR	3 TAT 0 A I Q b 	10   10   1   1   POIE ENLO	IALTER IGRAY I I I WIIAL IWOODL IMILDL	AS HAR D IVET	ITAT F	I I
DETERMINING PHASE	I GR	ITE A	IGRAS	is ci	130	RED M	HARIIA HARII D (CON S 1PLA I GO	AL ELE IFERIS NIS 1	30   	IAMER C	PANSERR  DISHALL  1 MAIE  1 FAIR	1 G 1 A1 0 A1 Ob 	POIE ENLO	IALTER IGRAY I I I I I I I I I I I I I I I I I I I	AS HAR D IVET	ITAL E	I I
DETERMINING PHASE	NOI   WH   1   1   GR/   GR/   GR/	ITE A	IGRAS		I 30	RED M	HADIIA HABII D   CDN S   PLA   GO!	AT ELE IFERIS NIS 1 DD 1	30   	IMER C	RANBERR DISHALL L MAIE FAIR TV. PO	VBUSH	POIE ENLO LOLE DOD	IALTER IGRAY I I I I I I I I I I I I I I I I I I I	AS HAR D IVET	ITAL FILANDIA	II I I I I I I I
DETERMINING PHASE	NOI   WH                           	ITE A	IGRAS	15 61 100 1 00 1 00 1 00 1 00 1 00 1 00	ISG I I I I I I I I I I I I I I I I I I	RED M	HABIIA HABIII D   CDN S   PLA   GO!	AL ELE	30   	IMER C	PANSERR  DISHALL  1 MAIE  1 FAIR	YBUSH OWIOP B LWI ORI G	POIE ENLO	IALTER IGRAY I I I I I I I I I I I I I I I I I I I	AS MAR D IVET	ITAL E	II I I I I I I I
DETERMINING PHASE	NOI   WH                           	ITE A	IGRAS	15 61 100 1 00 1 00 1 00 1 00 1 00 1 00	I 30  I I I I I I I I I I I I I I I I I I I	RED M	HADIIA HABII D   CON S   PLA   GO!   GO!	AL ELE	30   	IMER C	DISHALL  I MAIE  I FAIR  IV. PO	YBUSH OWIOP B LWI ORI G	POIE ENLO	IALTER IGRAY I I I I I I I I I I I I I I I I I I I	AS MAR D IVET	ITAL FILANDIP	II I I I I I I I
DETERMINING PHASE2%12% 2-20% 0+%	Nai   WH.   	ITE A IN & ED JOD OOD AIR POOR	IGRAS LEGUI GOO I GOO I FAI	P(S C   100	JIENIJ WILD WILD WILD WERE GOOD GOOD GOOD GOOD	RED M	HABIIA HABIII D ICON S 1PLA I GOI I GOI I GOI	AI ELE IFERIS NIS 1 DD 1 DD 1 DD 1	ARILII HENIS HRUBS	IMETLAN INTERPOR	RANBERR  DISHALLI MAIE I FAIR IV. PO RIV. PO	YBUSH	POTE ENLO	IALTER IGRAY I I I I I I I I I I I I I I I I I I I	AS MAR D IVET	ITAL FILANDIP	II I I I I I I I
DETERMINING PHASE2%12% 2-20% 0+%	Nai   WH.   	ITE A IN & ED JOD OOD AIR POOR	IGRAS LEGUI GOO I GOO I FAI	PE I	JIENIJ WILD WILD WILD WERE GOOD GOOD GOOD GOOD	RED M	HABIIA HABIII D ICON S 1PLA I GOI I GOI I GOI	AI ELE IFERIS NIS 1 DD 1 DD 1 DD 1	ARILII HENIS HRUBS	IMETLAN INTERPOR	RANBERR  DISHALLI  MAIE  I FAIR  IV. PO RIV. PO RIV. PO RIV. PO RIV. PO	YBUSH	POTE ENLO	IALTER IGRAY I I I I I I I I I I I I I I I I I I I	AS MAR D IVET	ITAL FILANDIP	II I I I I I I I
DETERMINING PHASE	NOI   WH 	ITE A IN & ED JOD OOD AIR POOR	IGRAS LEGUI GOO I FAI I	P(S C   100	JIENIJ WILD WILD WILD WILD WILD WILD WILD WILD	RED M	HABIIA HABIII D ICON S 1PLA I GOI I GOI I GOI	AI ELE IFERIS NIS 1 DD 1 DD 1 DD 1	ARILII HENIS HRUBS	IMETLAN  I FAIR I POOR IV. POO IV. POO IV. POO	RANBERR  DISHALLI  MAIE  I FAIR  IV. PO RIV. PO RIV. PO RIV. PO RIV. PO	YBUSH	POTE ENLO	IALTER IGRAY I I I I I I I I I I I I I I I I I I I	AS MAR D IVET	ITAL FILANDIP	II I I I I I I I
DETERMINING PHASE2% 2-12% 2-20% 0+% CONMON PLANT	NOI   WH 	ITE A IN & ED JOD OOD AIR POOR	JGRAS  LEGUI GOO GOO FAI L	PLANT SYMBOL (NLSP)	I SOME	RED M	HABIIA HABIII D ICON S 1PLA I GOI I GOI I GOI	AI ELE IFERIS NIS 1 DD 1 DD 1 DD 1	ARILII HENIS HRUBS	IMETLAN  I FAIR I POOR IV. POO IV. POO IV. POO	RANBERR  DISHALLI  MAIE  I FAIR  IV. PO RIV. PO RIV. PO RIV. PO RIV. PO	YBUSH	POTE ENLO	IALTER IGRAY I I I I I I I I I I I I I I I I I I I	AS MAR D IVET	ITAL FILANDIP	I I
DETERMINING PHASE2% 2-12% 2-20% 20+% COMMON PLANT	NOI   WH 	ITE A IN & ED JOD OOD AIR POOR	IGRAS ILEGUI I GOO I FAI I I I I I I I I I	PLANT SYMBOL (N.S.P.)	I SOME	RED M	HABIIA HABIII D ICON S 1PLA I GOI I GOI I GOI	AI ELE IFERIS NIS 1 DD 1 DD 1 DD 1	ARILII HENIS HRUBS	IMETLAN  I FAIR I POOR IV. POO IV. POO IV. POO	RANBERR  DISHALLI  MAIE  I FAIR  IV. PO RIV. PO RIV. PO RIV. PO RIV. PO	YBUSH	POTE ENLO	IALTER IGRAY I I I I I I I I I I I I I I I I I I I	AS MAR D IVET	ITAL FILANDIP	II I I I I I I I
DETERMINING PHASE2%12%20%2%	NOI   WH 	ITE A IN & ED JOD OOD AIR POOR	IGRAS ILEGUI I GOO I FAI I I I I I I	PLANT SYMBOL (NLSP) OSCL.	I SOME	RED M	HABIIA HABIII D ICON S 1PLA I GOI I GOI I GOI	AI ELE IFERIS NIS 1 DD 1 DD 1 DD 1	ARILII HENIS HRUBS	IMETLAN  I FAIR I POOR IV. POO IV. POO IV. POO	RANBERR  DISHALLI  MAIE  I FAIR  IV. PO RIV. PO RIV. PO RIV. PO RIV. PO	YBUSH	POTE ENLO	IALTER IGRAY I I I I I I I I I I I I I I I I I I I	AS MAR D IVET	ITAL FILANDIP	I I L L I R I
DETERMINING PHASE PHASE PLIZX	I NOI I WH I I I I I I I I I I I I I I I I I I I	ITE A IN & ED JOD OOD AIR POOR	JGRAS LEGUI GOO GOO I GOO I FAI I	PLANT SYMBOL (N.S.P.)	I SOME	RED M	HABIIA HABIII D ICON S 1PLA I GOI I GOI I GOI	AI ELE IFERIS NIS 1 DD 1 DD 1 DD 1	ARILII HENIS HRUBS	IMETLAN  I FAIR I POOR IV. POO IV. POO IV. POO	RANBERR  DISHALLI  MAIE  I FAIR  IV. PO RIV. PO RIV. PO RIV. PO RIV. PO	YBUSH	POTE ENLO	IALTER IGRAY I I I I I I I I I I I I I I I I I I I	AS MAR D IVET	ITAL FILANDIP	I I L L I R I
DETERMINING PHASE2%12%20%2%2%	I NOI I WH I I I I I I I I I I I I I I I I I I I	ITE A IN & ED JOD OOD AIR POOR	SH IGRAS ILEGUI I GOO I GOO I FAI I I	PLANT SYMBOL INLEP PLANT SYMBOL INLSP OSCL POPE GEMA SMPA HEAC2	JOHN J. L.	RED M	HABIIA HABIII D ICON S 1PLA I GOI I GOI I GOI	AI ELE IFERIS NIS 1 DD 1 DD 1 DD 1	ARILII HENIS HRUBS	IMETLAN  I FAIR I POOR IV. POO IV. POO IV. POO	RANBERR  DISHALLI  MAIE  I FAIR  IV. PO RIV. PO RIV. PO RIV. PO RIV. PO	YBUSH	POTE ENLO	IALTER IGRAY I I I I I I I I I I I I I I I I I I I	AS MAR D IVET	ITAL FILANDIP	1 1 1 1 2 1 2 1 1 1 1
DETERMINING PHASE	I NOI I WH I I I I I I I I I I I I I I I I I I I	ITE A IN & ED JOD OOD AIR POOR	IGRAS ILEGUI I GOC I FAI I I I I I I I I I I I I I I I I I I	PLANT SYMBOL INLSP OSCL POPE SYMBOL S	I SCHE	RED M	HABIIA HABIII D ICON S 1PLA I GOI I GOI I GOI	AI ELE IFERIS NIS 1 DD 1 DD 1 DD 1	ARILII HENIS HRUBS	IMETLAN  I FAIR I POOR IV. POO IV. POO IV. POO	RANBERR  DISHALLI  MAIE  I FAIR  IV. PO RIV. PO RIV. PO RIV. PO RIV. PO	YBUSH	POTE ENLO	IALTER IGRAY I I I I I I I I I I I I I I I I I I I	AS MAR D IVET	ITAL FILANDIP	I I L L I R I
DETERMINING PHASE	I NOI I WH I I I I I I I I I I I I I I I I I I I	ITE A IN & ED JOD OOD AIR POOR	IGRAS ILEGUI I GOC I FAI I I I I I I I I I I I I I I I I I I	PLANT SYMBOL INLEP PLANT SYMBOL INLSP OSCL POPE GEMA SMPA HEAC2	I SCHE	RED M	HABIIA HABIII D ICON S 1PLA I GOI I GOI I GOI	AI ELE IFERIS NIS 1 DD 1 DD 1 DD 1	ARILII HENIS HRUBS	IMETLAN  I FAIR I POOR IV. POO IV. POO IV. POO	RANBERR  DISHALLI  MAIE  I FAIR  IV. PO RIV. PO RIV. PO RIV. PO RIV. PO	YBUSH	POTE ENLO	IALTER IGRAY I I I I I I I I I I I I I I I I I I I	AS MAR D IVET	ITAL FILANDIP	I I L L I R I
DETERMINING PHASE	I NOI I WH I I I I I I I I I I I I I I I I I I I	ITE A IN & ED JOD OOD AIR POOR	IGRAS ILEGUI I GOC I FAI I I I I I I I I I I I I I I I I I I	PLANT SYMBOL INLSP OSCL POPE SYMBOL S	I SCHE	RED M	HABIIA HABIII D ICON S 1PLA I GOI I GOI I GOI	AI ELE IFERIS NIS 1 DD 1 DD 1 DD 1	ARILII HENIS HRUBS	IMETLAN  I FAIR I POOR IV. POO IV. POO IV. POO	RANBERR  DISHALLI  MAIE  I FAIR  IV. PO RIV. PO RIV. PO RIV. PO RIV. PO	YBUSH	POTE ENLO	IALTER IGRAY I I I I I I I I I I I I I I I I I I I	AS MAR D IVET	ITAL FILANDIP	II I I I I I I I
DETERMINING PHASE	I NOI I WH I I I I I I I I I I I I I I I I I I I	ITE A IN & ED JOD OOD AIR POOR	IGRAS ILEGUI I GOC I FAI I I I I I I I I I I I I I I I I I I	PLANT SYMBOL INLSP OSCL POPE SYMBOL S	I SCHE	RED M	HABIIA HABIII D ICON S 1PLA I GOI I GOI I GOI	AI ELE IFERIS NIS 1 DD 1 DD 1 DD 1	ARILII HENIS HRUBS	IMETLAN  I FAIR I POOR IV. POO IV. POO IV. POO	RANBERR  DISHALLI  MAIE  I FAIR  IV. PO RIV. PO RIV. PO RIV. PO RIV. PO	YBUSH	POTE ENLO	IALTER IGRAY I I I I I I I I I I I I I I I I I I I	AS MAR D IVET	ITAL FILANDIP	II I I I I I I I
DETERMINING PHASE	I NOI I WH I I I I I I I I I I I I I I I I I I I	ITE A IN & ED JOD OOD AIR POOR	IGRAS ILEGUI I GOC I FAI I I I I I I I I I I I I I I I I I I	PLANT SYMBOL INLSP OSCL POPE SYMBOL S	I SCHE	RED M	HABIIA HABIII D ICON S 1PLA I GOI I GOI I GOI	AI ELE IFERIS NIS 1 DD 1 DD 1 DD 1	ARILII HENIS HRUBS	IMETLAN  I FAIR I POOR IV. POO IV. POO IV. POO	RANBERR  DISHALLI  MAIE  I FAIR  IV. PO RIV. PO RIV. PO RIV. PO RIV. PO	YBUSH	POTE ENLO	IALTER IGRAY I I I I I I I I I I I I I I I I I I I	AS MAR D IVET	ITAL FILANDIP	II I I I I I I I
DETERMINING PHASE PHASE PLIZE PLIZE PLIZE POPER COMMON PLANT PROTECT CICELY POTTED GERANIUM PLANTER SOLOMON-PLUM PHATHER SOLOMON-PLUM P	I NOI I WH I I I I I I I I I I I I I I I I I I I	ITE A IN & ED JOD OOD AIR POOR	IGRAS ILEGUI I GOC I FAI I I I I I I I I I I I I I I I I I I	PLANT SYMBOL INLSP OSCL POPE SYMBOL INLSP OSCL SWPA MEACZ GAAPZ	I SCHE	RED M	HABIIA HABIII D ICON S 1PLA I GOI I GOI I GOI	AI ELE IFERIS NIS 1 DD 1 DD 1 DD 1	ARILII HENIS HRUBS	IMETLAN  I FAIR I POOR IV. POO IV. POO IV. POO	RANBERR  DISHALLI MAIE I FAIR IV. PO RIV. PO RIV. PO RIV. PO RIV. PO	YBUSH	POTE ENLO	IALTER IGRAY I I I I I I I I I I I I I I I I I I I	AS MAR D IVET	ITAL FILANDIP	II I I I I I I I
DETERMINING PHASE PHASE PLIZE PLIZE PLIZE POPER COMMON PLANT PROTECT CICELY POTTED GERANIUM PLANTER SOLOMON-PLUM PHATHER SOLOMON-PLUM P	I NOI I WH I I I I I I I I I I I I I I I I I I I	ITE A IN & ED JOD OOD AIR POOR	IGRAS ILEGUI I GOC I FAI I I I I I I I I I I I I I I I I I I	PLANT SYMBOL INLSP OSCL POPE SYMBOL INLSP OSCL SWPA MEACZ GAAPZ	I SCHE	RED M	HABIIA HABIII D ICON S 1PLA I GOI I GOI I GOI	AI ELE IFERIS NIS 1 DD 1 DD 1 DD 1	ARILII HENIS HRUBS	IMETLAN  I FAIR I POOR IV. POO IV. POO IV. POO	RANBERR  DISHALLI MAIE I FAIR IV. PO RIV. PO RIV. PO RIV. PO RIV. PO	YBUSH	POTE ENLO	IALTER IGRAY I I I I I I I I I I I I I I I I I I I	AS MAR D IVET	ITAL FILANDIP	I I
DETERMINING PHASE2%12%20%2%	I NOI I WH I I I I I I I I I I I I I I I I I I I	TITE A	IGRASS SH	PLANT SYMBOL INLSP OSCL POPE GEMA HEAC2 GAAP2 ALTRS	I SOUD GOOD GOOD GOOD I COME	RED M	HABIIA HABIII D ICON S 1PLA I GOI I GOI I GOI	AI ELE IFERIS NIS 1 DD 1 DD 1 DD 1	ARILII HENIS HRUBS	IMETLAN  I FAIR I POOR IV. POO IV. POO IV. POO	RANBERR  DISHALLI MAIE I FAIR IV. PO RIV. PO RIV. PO RIV. PO RIV. PO	YBUSH	POTE ENLO	IALTER IGRAY I I I I I I I I I I I I I I I I I I I	AS MAR D IVET	ITAL FILANDIP	I I
DETERMINING PHASE PHASE PLIZE PLIZE PLIZE POPER COMMON PLANT PROTECT CICELY POTTED GERANIUM PLANTER SOLOMON-PLUM PHATHER SOLOMON-PLUM P	INOI ITH I I I I I I I I I I I I I I I I I	TAL N	IGRASS ILEGU I GOO I FAI I I I I I I I I I I I I I I I I I I	PLANT SYMBOL (MLSP) OSCL MEACZ SHPA MEACZ SAPZ ALTR3	I SOUD GOOD GOOD GOOD I COME	RED M	HABIIA HABIII D ICON S 1PLA I GOI I GOI I GOI	AI ELE IFERIS NIS 1 DD 1 DD 1 DD 1	ARILII HENIS HRUBS	IMETLAN  I FAIR I POOR IV. POO IV. POO IV. POO	RANBERR  DISHALLI MAIE I FAIR IV. PO RIV. PO RIV. PO RIV. PO RIV. PO	YBUSH	POTE ENLO	IALTER IGRAY I I I I I I I I I I I I I I I I I I I	AS MAR D IVET	ITAL FILANDIP	I I
DETERMINING PHASE2%12%20%2%	INOI ITH I I I I I I I I I I I I I I I I I	TED DOD ON THE POOR T	IGRASS  ILEGUE I GOOD I GOOD I FAI I I I I I I I I I I I I I I I I I I	PLANT SYMBOL (MLSP) OSCL MEACZ SHPA MEACZ SAPZ ALTR3	I SOUD GOOD GOOD GOOD I COME	RED M	HABIIA HABIII D ICON S 1PLA I GOI I GOI I GOI	AI ELE IFERIS NIS 1 DD 1 DD 1 DD 1	ARILII HENIS HRUBS	IMETLAN  I FAIR I POOR IV. POO IV. POO IV. POO	RANBERR  DISHALLI MAIE I FAIR IV. PO RIV. PO RIV. PO RIV. PO RIV. PO	YBUSH	POTE ENLO	IALTER IGRAY I I I I I I I I I I I I I I I I I I I	AS MAR D IVET	ITAL FILANDIP	I I
DETERMINING PHASE2%12%20%2%	INOI I THE INDIVIDUAL TO THE INDIVIDUAL TO NO CLE FAVOR	TED DOOD AIR POOR	IGRASS SH	PLANT SYMBOL (NLSP) OSCL POPE GEMA HEAC2 GAAP2 ALTR3	I SOUD GOOD GOOD GOOD I COME	RED M	HABIIA HABIII D ICON S 1PLA I GOI I GOI I GOI	AI ELE IFERIS NIS 1 DD 1 DD 1 DD 1	ARILII HENIS HRUBS	IMETLAN  I FAIR I POOR IV. POO IV. POO IV. POO	RANBERR  DISHALLI MAIE I FAIR IV. PO RIV. PO RIV. PO RIV. PO RIV. PO	YBUSH	POTE ENLO	IALTER IGRAY I I I I I I I I I I I I I I I I I I I	AS MAR D IVET	ITAL FILANDIP	I I
DETERMINING PHASE2%2%2%2%2%	INOI ITH I I I I I I I I I I I I I I I I I	TO THE A	IGRAS ILEGGI I GOO I GOO I FAI I I I I I I I I I I I I I I I I I I	PLANT SYMBOL (NLSP) OSCL POPE GEMA HEAC2 GAAP2 ALTR3	I SCHE	RED M  I  L  BLIEE  AL EUR I HAROW I GOOD I GOOD I GOOD I GOOD I GOOD I GOOD I GOOD I GOOD	HADITA HABITA DICON SIPLAM GOO GOO GOO GOO GOO GOO GOO GOO	AI ELE IFERIS NISI DOD   DOD   DOD   DOD   LAND 2 GE_COM	ASILLI HENIS HRUBS	IAMER C	RANSERR  DISHALL I FAIR I FAIR IV. PO RIV. PO RIV. PO RIV. PO	VBUSH  ONI DP  I MI  ONI DP  I MI  I G  ONI G  ONI G  I G  ONI G  I G  I G  ONI G  I G  I G  I G  I G  I G  I G  I G	IS IS IS IS IS IS IS IS IS IS IS IS IS I	IALTER IGRAY IGRAY IL IMITAL I	AS MAR D I WE'T I V.	PHASE	I I
DETERMINING PHASE -12% -12% -20% 0+%  COMMON PLANT MEET CICELY OMMON MAYAPPLE POTTED GERANIUM EATHER SOLOMON-PLUM HARPLOBE HEPATICA ATCHWEED BEDSTRAW ILD LEEK	INOI ITHE IN THE PIE	TITE A  TITE A	IGRASS IG	PLANT PLANT PLANT PLANT PLANT SYMBOI INLSP OSCL GEMA MEAC2 GAAP2 ALTR3	I SOUD GOOD GOOD GOOD GOOD GOOD GOOD GOOD G	IRED M	HADITA HABITA DICON SIPLAM GOO GOO GOO GOO FOOT	AI ELE IFERIS NIS 1 DD   DD   DD   DD   DD   DD   DD   DD	ASILLI HENIS HRUBS	IAMER C	RANSERR  DISHALL I FAIR I FAIR IV. PO RIV. PO RIV. PO RIV. PO	VBUSH  ONI DP  I MI  ONI DP  I MI  I G  ONI G  ONI G  I G  ONI G  I G  I G  ONI G  I G  I G  I G  I G  I G  I G  I G	IS IS IS IS IS IS IS IS IS IS IS IS IS I	IALTER IGRAY IGRAY IL IMITAL I	AS MAR D I WE'T I V.	PHASE	II I I I I I I I

### **Aerial Photographs**

Aerial photographs show the actual countryside as it is. Aerials come in different scales. The most common scales are 1" = 660', which portrays one section per  $9" \times 9"$  sheet, or 1" = 1,320', which portrays four sections per  $9" \times 9"$  sheet. An assessor should choose the scale which is most appropriate for that assessment district. Aerials become very valuable in agricultural valuation as they can aid in the classifying and grading of land. Classes and grades of land can be estimated by analyzing the photographs. The following items can help in this analysis:

- 1. The tones, relief, and vegetation cover (Can indicate that the property is in the agricultural class and can help identify first, second, and third grade tillable land and pasture)
- 2. The presence of trees (Can indicate forest class)
- 3. The system of roads, railroads, and presence of structures, subdivisions or industrial parks (Can indicate "other," residential, commercial, or industrial class)
- 4. The presence of constantly wet soil or cliffs and rock outcroppings (Can indicate the undeveloped land class)

Aerial photos are taken every few years by the Federal government and are available from many federal, state, and local agencies, as well as commercial firms. The County Agricultural Stabilization and Conservation Service office has a county photo (or key) showing the flight pattern, date, and time each photo was taken. The photos may be purchased from the A.S.C.S. office or the U.S.D.A. Aerial photos are also taken as a cooperative effort of the State Department of Administration, Department of Natural Resources, Department of Transportation and the state cartographer. These agencies may also consult with other potential users of the aerials to determine the scope and character of the flights flown. The most recent flight flown may be obtained from the Department of Transportation by writing to: The Special Services Unit, Department of Transportation, Room 5B, P.O. Box 7916, 4802 Sheboygan Avenue, Madison, Wisconsin, 53707.

It is recommended that a tracing of each aerial photograph be made so that all notations can be made on the tracing rather than on the aerial photograph itself. If this is done the aerial photograph will always remain clear and untouched for reference, and fine detail will not be obliterated by ownership lines and other notations. The tracing, along with the aerial photograph, can then be mounted in a ring binder so that they face one another and are both visible when the ring binder is opened.

On the tracing, all roads, streams, wooded areas, and other geographical features should be noted. In addition, property ownership lines should be drawn in accordance with the legal description found in the prior assessment roll or as corrected from the owner's actual deed of record. Occasionally outright errors in the former legal description will be found as well as errors in the total acreage. Such errors should be corrected in the assessor's file. Legal action by the owner is necessary to correct the deed.

The assessor should keep in mind that ownership lines run to the center of all roads except those highways actually owned in fee by the State of Wisconsin, the county, or the municipality. A right-of-ways should have the same classification as the land which it adjoins except in the case of agricultural land. Right of ways adjoining agricultural lands should be classified as 'undeveloped' except where the right-of-way land is being tilled or used as pasture. When tilled or used as pasture, the right-of-way is considered Class 4 agricultural. Right-of-way ownership can be verified in the office of the Register of Deeds or by the district office of the Division of Highways of the Wisconsin Department of Transportation. Counties are also now purchasing county highway lands in fee and their ownership may also be verified in the Register of Deeds Office or in the highway department of the county. In the absence of outright ownership by the municipalities, acreage should include that area covered by the roads (Class 5).

Figures 11-16 and 11-17 are an illustration of an aerial photograph and a tracing of it with appropriate notations and land classification.

11-33 Revised 12/08

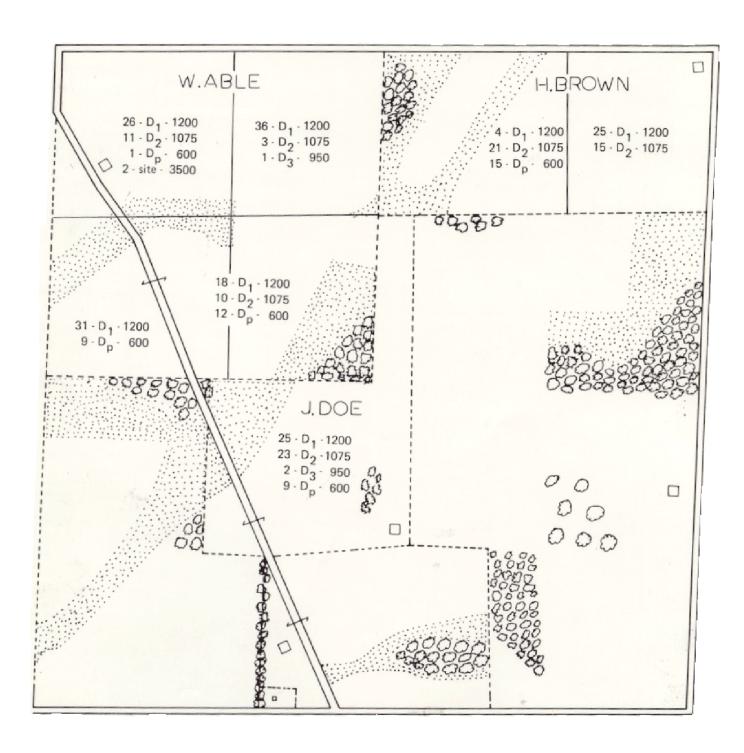
Figure 11-16
Aerial Photograph of a "Section" of Land



Figure 11-17
Tracing of Aerial Photograph with Notations

11-34 Revised 12/08

SEC 15 T 4N R 3E

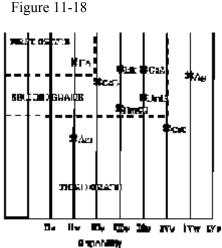


#### GRADING OF AGRICULTURAL LAND

Aerial photographs and soil surveys are valuable aids in the grading of agricultural lands. Aerial photographs show tones, relief, vegetation cover, and topography. Soil surveys provide information on slope, capability classification, and productivity. All of this information is useful when rating and grading agricultural land.

The following is a brief step-by-step outline that the assessor should follow when grading agricultural land:

- 1. Become familiar with the Department of Revenue's land classification system as described in Chapter 5 as well as the sub-classes of agricultural land described on pages 11-7 and 11-8.
- 2. Obtain a set of current aerial photographs for the municipality.
- 3. Obtain a copy of the county's detailed soil survey (46 of the state's counties have published detailed soil surveys). A soil association map or interior report should be available in those counties without detailed soil surveys. The local office of the Soil Conservation Service should be contacted to determine whether a soil survey has been published for the county.
- 4. Read and understand the following areas of the soil survey report:
  - a. General nature of the area
  - b. How the survey was made
  - c. Actual map and location of sections on the map
  - d. Soil descriptions (including productivity and septic limitations)
  - e. Use and management of the soils
  - f. Formation and classification of the soils
  - g. Glossary
  - h. Guide to the mapping units
- 5. Using the soil survey, determine the various kinds of soils found in the municipality and list them.
- 6. After listing each of the soils found in the municipality, look up the capability classification in the soil survey for each soil and record it next to each soil phase. Capability classifications rate soils on their suitability for most kinds of farming; therefore, soils with suitable capability classifications should be rated or graded higher than soils with severe limitations. (Refer to table 11-5 for an example of capability classification.)
- 7. Next, find the alphabetical listing of all soils in the county which shows productivity ratings for each soil phase (as shown in table 11-6). Record the productivity of each soil phase in the municipality on the list prepared in steps 5 and 6 above. Productivity is measured in terms of predicted yields for principal crops in the area; therefore, soils with better yields would be graded higher than soils with lesser productivity. Note: The productivity ratings shown in the soil survey should be used as a guide only. Depending upon the year of the soil survey, the range of productivity for each grade of land will fluctuate. For example, a soil survey published in 1965 may show productivity ratings lower than the actual productivity today. For this reason, it is important to meet with the County Soils Agent to discuss the data found in the soil survey.
- 8. Draw a graph as shown in figure 11-18 whose x-axis represents productivity rating and whose y-axis represents capability rating. Using the data collected in steps 5 through 7 above, chart all of the soils for the municipality on the graph.



9. Determine at what productivity and capability levels soils should be classified as 1st, 2nd, or 3rd grade soils (e.g., establish the break-off points for each grade). Use the graph as a guideline and consult with the County Soils Agent for interpretation of soils and to aid in determining the break-off points for each grade of agricultural land. It is important for the assessor to discuss specific soil capability questions with the County Soil Conservation Service and maintain good communications with the district Supervisor of Equalization Office. This will help the assessor to be more accurate in grading soils and keep the department updated on the municipality's land base.

Table 11-6

#### **SOIL SURVEY**

Predicted average yields per acre of principal crops

[Yields are those obtained under improved, or high level, management. Absence of a yield figure indicates that the crop is not suited to the soil or is not ordinarily grown on the soil. Only arable soils are listed.]

Map Symbol	Soil Name	Co	orn	Oats	Grass- legume hay
		Grain	Silage		_
		Bu	Tons	Bu	Tons
Ag	Adrian muck	90	15	50	
Ak	Adrian-Granby-Oakville complex				
	Adrian soil	90	15	50	
	Granby soil	60	10	50	3.00
	Oakville soil	50	8	40	2.50
Am	Alluvial land	50	8	40	2.25
Ba	Barry silt loam	110	18	95	4.80
Be	Bellevue silt loam	100	17	75	4.50
Bf	Bellevue fine sandy loam, sandy subsoil variant	60	10	45	2.50
Bk	Boots muck	100	16	65	3.00
BmB	Boyer loamy sand, 2 to 6 percent slopes	80	13	60	3.40
BmC2	Boyer loamy sand, 6 to 12 percent slopes, eroded	75	12	55	2.80
CeA	Casco loam, 0 to 2 percent slopes	95	16	80	5.10
CeB	Casco loam, 2 to 6 percent slopes	90	15	75	4.70
CeC2	Casco loam, 6 to 12 percent slopes, eroded	80	13	65	4.00
CrC	Casco-Rodman Complex, 6 to 12 percent slopes	65	10	65	4.00
CrD2	Casco-Rodman Complex, 12 to 20 percent slopes, eroded			55	3.50
CrE	Casco-Rodman Complex, 20 to 30 percent slopes				1.25

- 10. Using the chart as a guide, list all of the soils in the municipality in alphabetical order by grade.
- 11. Having determined the phases of soils that constitute each grade of agricultural land, the next step is to proceed with the grading of all the agricultural land in the municipality. In conjunction with the soil survey data, the assessor should also use aerial photos, available maps, and woodland tax, forest crop, and managed forest orders as aids in grading land. These tools help to identify just which acres of land are agricultural and need to be graded vs. the non--agricultural land (i.e., residential or commercial parcels, forest and undeveloped lands, or forest crop, woodland tax, and managed forest lands).

When developing tentative grading for agricultural land, the assessor uses a template, which is placed on aerial photos to measure the acreage of each of the various soil phases in the municipality. This is done by looking individually at each quarter-quarter section (40 acres). Be sure that the scale of the template used matches the scale of the aerial photos being used. When measuring the acreage of each soil phase, the

11-37 Revised 12/08

tentative grading of the various soils which was compiled in steps 5-10 is referred to determine the grade of that land.

As each "40" is examined, it is outlined on an overlay or tracing, which is placed over the aerial photo, noting the acreage of each grade of agricultural land as well as the acreage of each class of nonagricultural land.

While aerial photographs and soil surveys provide a good indication of property classes and grades, the preliminary grading developed using these aids must be field verified by actually viewing the property. This necessitates that the assessor walk the land, making notations as necessary on the tracing of the aerial photograph regarding any differences between what is shown on the aerial photos and what actually exists. When viewing the land the assessor must determine whether the preliminary grading is accurate in relation to what actually exists in the field and in relation to other parcels. When discrepancies are found to exist it will be necessary to make adjustments to the land grading.

The combined information of various types of maps simplifies the job of the assessor. Plat maps, road maps, topographic maps, soil maps, and aerial photos can all be used to grade and value land within a district. These maps should be an integral part of the assessment process as they show the property to be assessed in its proper setting with reference to surrounding farms and territories.

## TECHNIQUES FOR VALUING OTHER, FOREST, AND UNDEVELOPED LAND

The purpose of this section is to give the assessor guidance in valuing the non-agricultural property on a farm. The examples show how to derive values for building sites and improvements. The same techniques can be used to derive values for undeveloped land, forest, and any other class of property present on a farm.

#### COMPARABLE SALES APPROACH

The basis of this approach is the analysis of property that has been sold. The assessor should be familiar with the geographical, political, social, and economic influences found in the municipality. This will help the assessor make an accurate field investigation and analysis of all agricultural sales. Because various circumstances surround each sale, it is necessary to analyze and weigh each transaction before accepting it as evidence of ordinary market value. The Wisconsin Statutes require the consideration of all sales made under other than normal market conditions, except sales to holders of a mortgage on the land, and to judgement creditors or to lienholders. The land and buildings sold should be viewed in their entirety and, whenever possible, selling price and other details should be verified by personal interview. Other details include such items as total acreage; acreage tillable; acreage not tillable; inclusion of livestock; machinery, or any other personal property in the selling price; additions or alterations to the property that may have taken place since the date of the sale; financing terms that may be abnormal; length of time that the property was on the market; reasons why the grantor was selling the property; and the general condition of the property (for example, the age and condition of the well and septic system). This information will help the assessor in analyzing the sale and determining its validity.

Chapter 14 of this manual explains that some sales which are unusable for sales ratio analysis are useable for market analysis (unit value projection). An example of this is a sale of a property lying in two separate assessment jurisdictions. Since each assessment jurisdiction generally has a different level of assessment, the two separate parcel assessments cannot be added together and compared to the sale price. The ratio that would be generated would not be a true indicator of the assessment to sale relationship for either jurisdiction. However, if the sale is an arm's-length transaction the sale price can be used as an indicator of market value for both jurisdictions.

Analyzing sales is a skill which the assessor needs to acquire. An assessor with this skill will be able to spot market trends, develop the municipality's current level of assessment, develop class ratios, develop unit values, and identify market factors which affect various property classes differently. The understanding of this information is particularly important to the equitable assessment of new construction.

11-38 Revised 12/08

The assessor must analyze all sales. A sale cannot be rejected for being too high or too low until the assessor has analyzed all the sales. This will allow the value established in the region to be determined by buyer and seller interaction rather than the personal feelings of the assessor. Markets are regional. It is necessary for the assessor to become aware of the regional sales patterns, as well as perform the detailed analysis of all sales within the assessment jurisdiction.

Because of the wide range of soil productivity and the wide range of land use, the assessor needs a range of values to make a fair and equal assessment on all classes of farm land and other lands.

It is suggested that the assessor keep a legible and systematic record of the findings and notes regarding each sale investigated in the field. It is also advised that standard ranges of values per acre used in making the assessment be established only after all sales have been viewed in the field and all findings thoroughly correlated and analyzed. Each year's sales must be analyzed to maintain knowledge of current market conditions.

The basic purposes in analyzing sales are:

- 1. To separate useable sales from those that are not "arm's-length" transactions. (See Chapter 14)
- 2. To separate those portions of selling price that are attributable to the land and to the improvements.
- 3. To break down the land into the various classes and subclasses from actual view and to apply trial unit values per acre to each to reconcile the amount of selling price attributable to each.
- 4. To measure the total accrued depreciation as evidenced by the difference between the cost of replacement new and the selling price attributable to the improvements.
- 5. To develop a legible and systematic record of the findings regarding each sale investigated.
- 6. To develop standard ranges of value per acre to be used in making the assessment after all sales have been viewed in the field and all findings thoroughly correlated and analyzed.
- 7. To establish a comparable sales file for valuation of similar properties.
- 8. To determine which market factors affect land values and to what degree.

The following illustrations develop some of the considerations necessary in the field sales analysis and give indication of the type of information summaries that can be developed.

## **Illustration of Fielding Agricultural Sales**

- 1. Become aware that a sale has occurred. An assessor should set up a Real Estate Transfer Return delivery schedule with the District Property Assessment office (See Chapter 17).
- 2. Plot the sales on a map. It is suggested that the sales be plotted on copies of the plat map.
- 3. Verify the sales information at the county Register of Deeds Office. A volume and page number is recorded on each real estate transfer return (See Chapter 17).
- 4. Physically view the property that has sold. Consider:
  - a. Property location
  - b. Highest and best use of the property
  - c. Quality of soil

11-39 Revised 12/08

- d. Topography
- e. Condition and size of buildings
- f. Condition and amount of personal property (if any was included in the sale)
- 5. Talk to the grantor or grantee. Consider:
  - a. Sale date
  - b. Validity of sale (See Chapter 14)
  - c. Selling price
  - d. Number of acres (type and number of sub-classes)
  - e. Condition of well and septic
- 6. Estimate the acreage in each grade of land. Actually viewing the land will determine what the class and subclass acreage breakdown will be. Aerial photographs and soil surveys can be helpful. The agricultural land should be broken down as follows:

1st Grade Tillable 2nd Grade Tillable 3rd Grade Tillable Pasture

Building Site (Other)—In addition to the four grades of agricultural land listed above, that acreage containing the farm buildings and house should be broken out as building site acreage. The number of acres allocated to the building site will depend upon the number of acres actually necessary for the location and convenience of those buildings. The value attributable to the building site should be based upon what is found in the market and will vary depending upon the location of the farm, the location and arrangement of buildings, landscaping, and other factors. Remember, the well and septic, driveway, retaining walls, and other man-made improvements are valued with the improvements and should not be included in the building site land value.

Forest/Undeveloped land/Residential/Commercial-any non-agricultural acreage should also be broken out into the appropriate class.

7. Formulate an estimate of the unit values for the various grades and classes of land.

NOTE: An analysis of sales should always begin with the sales of vacant land (Assuming that there are vacant land sales in the assessment jurisdiction). This will allow the assessor to get a feel for the value per acre of the various grades and classes. A guide which the assessor can use in analyzing sales is that the unit values of the various grades and classes usually have a fairly fixed relationship (e.g., The per acre difference in dollar value between 1st and 2nd grade land will be somewhat constant from one sale to the next).

## **Example of Developing Unit Values**

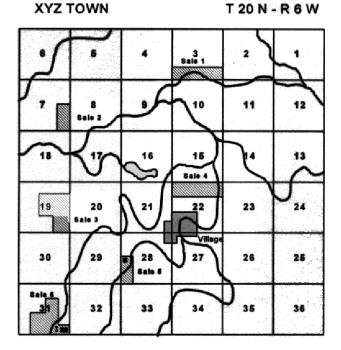
The following examples are for illustration only. The per-acre dollar values are not meant to be standard or average values. The soil types used were picked at random and have no relationship to the per-acre dollar values.

The sales are identified on a copy of the township plat map as shown in Figure 11-19.

11-40 Revised 12/08

Figure 11-19

## 1980 Sales for Town XYZ



#### Town of XYZ - Sales for 1980

Sale #1 S 1/2 SW 1/4, and S 1/2 SE 1/4 Sec 3, T 20 N, R 6 W, 160 acres

Sale #2 E 1/2 SE 1/4 Sec 7, T 20 N, R 6 W, 80 acres Sale #3 S 1/2 NE 1/4, and SE 1/4 SE 1/4 Sec 19, T 20 N, R 6 W, 200 acres

Sale #4 N 1/2 NE 1/4, and NE 1/4 NW 1/4 Sec 22, T 20 N, R 6 W, 120 acres

Sale #5 W 1/2 SW 1/4 Sec 28, T 20 N, R 6 W, 80 acres

Sale #6 SW 1/4 NE 1/4, E 1/2 SW 1/4, W 1/2 SE 1/4, and SE 1/4 SE 1/4 Sec 31, T 20 N, R 6 W, 240 acres

A field analysis of the sales reveal the following:

#### Sale 1

S 1/2 SW 1/4 and S 1/2 SE 1/4 Sec 3, T 20 N, R 6 W, 160 acres

Grantor: Randall and Gretchen Green Grantee: Charles and Carol Smith

Sale Date: July 12, 1980

Type of Conveyance: Warranty Deed

Total Sale Price: \$147,900

### **Information Regarding the Property:**

The property is unimproved. The land is nearly level and growing a corn crop. Mr. Smith, a nearby farmer, stated that the land would be used for agricultural purposes. A soil survey shows that the property contains many soil types. Some are the following:

Tillable. Downs silt loam, Judson silt loam, Chaseburg silt loam, Betrand silt loam, and Lawson silt loam.

Pasture. Dubuque silty clay loam, Ettrick silt loam, and Plainfield loamy fine sand.

Classification of Land: (Derived through physical inspection, contact with owner, and use of an aerial photograph and soil survey.)

100 ac of No. 1 50 ac of No. 2 10 ac of Pasture

#### First Trial of Unit Values:

100 CNI - 1	O0000 -	ድርስ ሰርስ					
100 ac of No. 1	@\$900 =	\$90,000					
50 ac of No. 2	@\$750 =	\$37,500					
10 ac of Past.	$\bar{a}$ \$400 =	\$4,000					
First Trial Total	=	\$131,500					
(First trial does not reach sale value.)							

#### **Second Trial of Unit Values:**

@\$1,000 =	\$100,000
@\$850 =	\$42,500
<u>@</u> \$500 =	\$5,000
=	\$147,500
	@\$850 =

(The second trial provides the assessor with an

indication of what bare land is selling for per subclass.)

#### Sale 2

E 1/2 SE 1/4 Sec 7, T 20 N, R 6 W, 80 acres

Grantor: Charles and Jill Wagon Grantee: James and Sue Madison

Sale Date: June 23, 1980

Type of Conveyance: Land Contract

Interest Rate: 13% Down Payment: \$8,140 Total Sale Price: \$81,400

## **Information Regarding the Property:**

The property is unimproved. The land is characterized as sloping. All 80 acres are in corn. This cropland is similar to that found in sale 1. An analysis of the soil survey shows that the land is mainly comprised of:

Tillable. Arenzville silt loam, Jackson silt loam, Downs silt loam, Chaseburg silt loam, Lawson silt loam, Judson silt loam, Hixton fine sandy loam, and Norden fine sandy loam.

#### **Classification of Land:**

15 ac of No. 1 45 ac of No. 2 20 ac of No. 3

#### First Trial of Unit Values

First Trial of Unit	Values:		Second Trial of Unit	Second Trial of Unit Values:						
15 ac of No. 1	@. \$1,075 =	\$16,125	15 ac of No. 1	@. \$1,150 =	\$17,250					
45 ac of No. 2	(a) \$940 =	\$42,300	45 ac of No. 2	(a) \$1,025 =	\$46,125					
20 ac of No. 3	(a) \$820 =	\$16,400	20 ac of No. 3	(a) \$900 =	\$18,000					
First Trial Total	=	\$74,825	Second Trial Total	=	\$81,375					
(First trial does not reach sale value.)										

(The higher dollar value per acre is an indication of the size factor in market sales. Size of a parcel usually influences the unit value. Large farms have some tendency to sell for a lower price per acre and small farms have a tendency to sell for a higher price per acre.) This tendency can be partially related to two factors:

- A larger number of people are capable of bidding on the small farm versus the large farm. This drives the price of the small farm up.
- The residence or home on the larger farm contributes a smaller portion of the total value of the property and its value is spread over a larger number of acres. This causes the per acre value to be smaller than that found on small farms.

#### Sale 3

S 1/2 NE 1/4, N 1/2 SE 1/4, and SE 1/4 SE 1/4 Sec 19, T 20 N, R 6 W, 200 acres

Grantor: Robert and Rita Brown Grantee: William and Mary Glass

Sale Date: Feb. 8, 1980

Type of Conveyance: Warranty Deed

Total Sale Price: \$153,200

11-42 Revised 12/08

# **Information Regarding the Property:**

The property contains an old bank barn and small pole frame building that are in complete disrepair and of little or no value. There are no other improvements on this property. No positive or negative value will be assigned to the buildings as they sit on pasture land and do affect the tillable property. They are not used for storage. Mr. Stone stated that he could have the buildings torn down by a local contractor. The contractor would do this for the lumber involved. No building value or site value will be assigned in this sale.

The land contains more of a mixture of sloping and level land than the first two sales. An analysis of the soil survey shows that the land contains many of the soils identified in sales 1 and 2. The land classification breakdown is based upon actual observation, Mr. Stone's evaluation, and an aerial photograph and soil survey analysis.

#### **Classification of Land:**

65 ac of No. 1		60 a	c of No. 2	50	ac of No. 3	,	25 ac of Pa	sture
65 ac of No. 1 60 ac of No. 2 50 ac of No. 3 25 ac of Past. First Trial Total	@ \$975 = @ \$850 = @ \$725 = @ \$525 = =	\$63,375 \$51,000 \$36,250 \$13,125 \$163,750	65 ac of No. 1 60 ac of No. 2 50 ac of No. 3 25 ac of Past. Second Trial Total (Second trial total	@ \$900 = @ \$775 = @ \$650 = @ \$425 = = does_not	\$58,500 \$46,500 \$32,500 \$10,625 \$148,125 reach sale	65 ac of No. 1 60 ac of No. 2 50 ac of No. 3 25 ac of Past. Third Trial Total	@ \$925 = @ \$800 = @ \$675 = @ \$450 = =	\$60,125 48,000 33,750 11,250 \$153,125
First trial excee	ds the sale	value.	value.)	4000 1100				

### Sale 4

N 1/2 NE 1/4 and NE 1/4 NW 1/4 Sec 22, T 20 N, R 6 W, 120 acres

Grantor: Jack and Ruth Smith Grantee: Sam and Sally Hanson Sale Date: Aug. 15, 1980

Saic Date. Aug. 13, 1960

Type of Conveyance: Land Contract

Interest Rate: 14.5% Down Payment: \$13,750 Total Sale Price: \$137,500

### **Information Regarding the Property:**

An interview with Mr. and Mrs. Hanson indicated that three adjoining farmers were interested in buying this parcel of land. This interest in the parcel caused spirited bidding. Mr. Hanson said that the location of the subject parcel was such that they could make better use of it than the other farmers. A check of the township plat map revealed this statement to be true. (The circumstances surrounding this sale should indicate to the assessor that this sale's value could be accepted as the upper limit of "ordinary market value.")

The property is unimproved. The land is slightly rolling and has a couple of low spots. The land is planted in corn and is some of the better cropland in the township. The prominent soil types are: Chaseburg silt loam, Down's silt loam, Jackson silt loam, and Lawson silt loam.

Mr. Hanson stated that all of the parcel was tillable. The aerial photograph, soil survey, and on-site inspection confirmed this.

### **Classification of Land:**

75 ac of No. 1	37	7 ac of No. 2	8 ac of No. 3		
75 ac of No. 1 37 ac of No. 2 8 ac of No. 3 First Trial Total (First trial does not	@ \$1,150 = @ \$1,000 = @ \$850 = = reach sale total.)	\$86,250 \$37,000 \$6,800 \$130,050	75 ac of No. 1 37 ac of No. 2 8 ac of No. 3 Second Trial Total	@ \$1,200 = @ \$1,075 = @ \$ 950 = =	\$90,000 \$39,775 \$7,600 \$137,375

**Table 11-7**Bare Land Classification Sales Analysis

From Sales 1-4	Indicated Sales Value Range Per	From Sales 1-4	Acres Sold	Average Sales Value Per
	Acre			Acre
1st Grade Tillable	\$925-\$1200	1st Grade Tillable	255	\$1048
2nd Grade Tillable	\$800-\$1075	2nd Grade Tillable	192	\$919
3rd Grade Tillable	\$675-\$950	3rd Grade Tillable	78	\$761
Pasture	\$450-\$500	Pasture	35	\$464

### Sale 5

W 1/2 SW 1/4 Sec 28, T 20 N, R 6 W, 80 acres

Grantor: Frank and Ellen Badger Grantee: George and Helen Gray Sale Date: April 24, 1980

Type of Conveyance: Land Contract

Interest Rate: 13.5% Down Payment: \$9,860 Total Sale Price: \$98,600

## **Information Regarding the Property:**

The property is improved. The buildings located on the property are:

- 1. 2 story wood frame house (Grade-C, CDU-Average, See Volume II for explanation)
- 2. General purpose flat barn (Grade C, See Volume II for explanation)
- 3. Attached concrete block milkhouse
- 4. Wood pole frame building
- 5. 2 steel grain bins
- 6. 1 concrete stave silo

The building site has no unusual landscaping or other noteworthy features. The house has some grass and shrubs around it. The house and outbuildings are in average condition. Mr. Gray stated that no personal property was included in the sale. A check of the transfer document at the county Register of Deeds Office confirmed this. The land is generally rolling. The soil survey shows that the land is comprised of silt loams and fine sandy loams. Mr. Gray stated that 65 acres were tillable. The majority of the land is in corn and there are a few acres of oats. The soil survey, aerial photograph, and on-site inspection establish the following breakdown:

#### Classification of Land:

20 ac of No. 1 31 ac of No. 2 12 ac of No. 3 15 ac of Pasture2 ac of Building Site

## Assigning Values to the Land Classifications and Improvements

The most important factor determining the type of crops grown, the amount of farm management needed, and to a large extent, the real estate values generated, is the soil or land on a farm. Old buildings can be remodeled and needed structures can be built, but it is very difficult to add new land or to significantly alter the present land. The farm manager can gradually change a soil's productive capacity by adding chemicals and crop rotation, but changing slopes, erosion factors, and other physical soil characteristics which also affect productivity are difficult and very expensive. Analyzing a sale by looking at the land value first and then the building value is called the building residual approach (see Chapter 9). Fielding vacant land sales first provides a range of values and per acre value averages for land. An assessor can assign these land values to an improved sale to derive the total land value. This total land value is subtracted from the sale price and the remaining amount is allocated to the improvements. This amount must be closely analyzed. Each set of farm improvements varies in the extent that they contribute to a farm's market value. As an analysis is made of farm improvements, the assessor should consider:

- 1. How much the buyer wants or needs the improvements.
- 2. If the existing improvements are in balance with the acreage purchased.
- 3. If the improvements can be adopted to the use desired by the buyer.

The assessor should also be aware of current trends in the agricultural market. These trends will affect land values and improvement values. Examples of items that the assessor should watch for are:

- 1. New technology affecting the size and type of machinery and equipment. (Many machine sheds were built 30 to 50 years ago. These sheds may be too small to house the machinery being used today. This reduces their value. New technologies have also led to more efficient methods of handling grain and feeding livestock.)
- 2. Farm changeover from dairy to cash crop. When this occurs the value of improvements used for dairy purposes will be affected. (Two improvements which would not be as vital in a cash crop operation would be the dairy barn and the milkhouse.)
- 3. The size and number of farms. The trend today is toward fewer farms, increased farm size, and the consolidation of farm units. (This has resulted in many leftover farmsteads and farm buildings.)
- 4. The commodity markets. The commodity markets greatly influence real estate values.

The assessor determines that the land in sale 5 is similar to that found in sale 3. The soil survey indicates that the overall productivity rating is slightly higher in sale 5 than in sale 3.

			Analysis of Sale 5	
20 ac of No. 1	@\$970 =	\$19,400	Total Sale Price	\$98,600
31 ac of No. 2	@\$840 =	\$26,040	Value Attributable to land	64,090
12 ac of No. 3	@\$730 =	\$8,760	Remaining Value Attributable to	\$34,510
15 ac of Past.	@\$530 =	\$7,950	Improvements	say 34,500
2 ac of Building Site	@\$970 =	<u>\$1,940</u>	Improvements percentage contribution to total sale price: 35%	
Value Attributable to la	and	\$64,090	•	

(The above ratio, together with others similarly calculated, may prove helpful in estimating the contributory value of farm improvements to land where there are no comparable sales. This ratio may vary greatly depending upon the size

11-45 Revised 12/08

of the farm, the number, quality and type of improvements, and the type of farm operation. Improvements on a dairy farm usually have more contributory value than improvements on a cash crop operation.)

### Sale 6

SW 1/4 NE 1/4, E 1/2 SW 1/4, W 1/2 SE 1/4, and SE 1/4 SE 1/4 Sec 31, T 20 N, R 6 W, 240 acres

Grantor: Gary and Amy Little Grantee: Roger and Mabel Black

Sale Date: Nov. 6, 1980

Type of Conveyance: Warranty Deed

Total Sale Price: \$295,700

# **Information Regarding the Property:**

The property is improved. The buildings located on the property are:

- 1. 2 story wood frame house (Grade B, CDU Good)
- 2. Special purpose dairy barn (Grade B)
- 3. Attached milking house (Concrete Block)
- 4. 2 steel machine sheds
- 5. 1 wood pole frame building
- 6. Cattle feed bunk (concrete)
- 7. 3 steel grain bins
- 8. 2 Harvestore silos
- 9. 1 concrete stave silo
- 10. 1 wood frame corn crib
- 11. 1 granary

The building site is one of the better developed sites in the township. Extensive landscaping has been done along the road frontage, the paved drive, and around all the improvements. Mr. Black stated that the landscaping did influence him to pay a slightly higher price for the property. The house and outbuildings are in good condition. There was some personal property included in the sale. Mr. Black valued the personal property at \$800 This value was confirmed by reviewing recent auction transactions on similar personal property. (Personal property is to be subtracted from the total sales price.) The land is fairly level and is growing corn and oats. Mr. Black stated that approximately 210 to 225 acres are tillable. The soil survey, aerial photograph and physical inspection reveals the following breakdown:

### **Classification of Land:**

145 ac of No. 1

50 ac of No. 2

28 ac of No. 3

15 ac of Pasture

2 ac of Building Site

**NOTE:** The estimated value added to the building site due to the extensive landscaping is \$1500.

# Assigning Values to the Land Classifications and Improvements

The land found in this sale is very similar to that found in sale 5. The size of the sale reduces the dollar value per acre and this is reflected in the breakdown.

145 ac of No. 1	@\$935 =	\$135,575
50 ac of No. 2	@\$815 =	\$40,750
28 ac of No. 3	<b>@</b> \$700 =	\$19,600
15 ac of Past	@\$475 =	\$7,125
2 ac of B.S.		\$935
Plus Landscaping	@	\$1500
Total Building Site	=	\$3,370
Value Attributable to land	=	\$206,420

Analysis of Sale 6	
Total Sale Price	\$295,700
Less Personal Property	\$800
Value Attributable to land	\$206,420
Remaining Value Attributable	\$88,480
to Improvements say	\$88,500
Improvement percentage	
contribution to total sale price:	30%

### Summary

Sales 1 through 6 have been analyzed by "fielding the sales." The principals involved in each transaction were contacted and it was established that the values are the result of arm's-length transactions. All of the property was physically viewed by the assessor and field notes were verified by making use of:

- 1. The Register of Deeds office
- 2. A soil survey
- 3. A plat map
- 4. An aerial photograph
- 5. Any other sources needed such as the A.S.C.S. office, the town officials, or a topography map

The assessor analyzed vacant land sales first (see Table 11-7). The unit values indicated were used on the improved sales. The results of the assessor's work produced a range of values.

## Range of Values Indicated by Analysis of Six Sales

No. 1 land	925-1200
No. 2 land	800-1075
No. 3 land	675-950
Pasture	450-530

Work forms for recording data for each sale analyzed and for correlating the price data from the sales for the various grades of croplands and other classes of land are shown in Figures 11-20 through 11-24. These work forms are suggestive only. Assessors can use these or create other forms. The important thing is to collect the data and maintain it in a summary format. This will provide the assessor with a means of systematically analyzing the sales and obtaining market value knowledge. The assessor can use this knowledge to equitably assess agricultural property. The forms will also be a ready source of written information for the assessor to use in explaining and defending assessments, when necessary.

**NOTE:** The procedures illustrated for analyzing sales are the same as utilized by the Department of Revenue in the Department's Fielded Sales Analysis System. The sales information generated by this system is available to assessors in the Department of Revenue Property Assessment District Offices.

# Use of Sales to Develop an Agricultural Market Grid Analysis

Application of the market grid valuation technique as explained in Chapter 7, can be used in agricultural assessment. This technique uses the information shown in the fielded sales analysis example. The market grid analysis can be used when the subject farm has not sold but comparable properties in the same area have. The sales information used should be no older than three years from the date of appraisal.

11-48 Revised 12/08

# Figure 11-20

# **Worksheet – Fielded Sales**

	County		
	Sales Identification Conveyance		_
Sales Identification Conveyance  Date LC WD	The state of the s	WD	
Fielded	Fielded		
Date By	Grantor: By		-
Grantor:	Grantee:	-	-
Grantee:	Legal Description or Location		
Legal Description or Location			
Consideration #	Ac No. 1 @ \$ =	Consideration	s
Ac No. 1 @ \$ = Consideration \$		Adjustment	\$
Ac No. 2 @ \$ = Adjustment \$			
Ac No. 3 @ \$ = \$	Ac No. 3 @ \$ =		
Ac P @ \$ = Net \$	Ac P @ \$ = _	Net	\$.
Ac E ® \$=	Ac E @ \$ = _		
Ac F @ \$ =	Ac F ® \$ = _	-	
Ac of	Ac of		
Bldg. Site @ \$ =	Bldg. Site @ \$ =		
TOTAL ACRES = BUILDING RESIDUAL \$	TOTAL ACRES =	BUILDING RESIDUAL	\$.
	TOTAL ACRES =		\$.
RESIDUAL \$	TOTAL ACRES =		\$
	Sales Identification Conveyance Date LC		\$.
Sales Identification Conveyance  Date LC WD Fielded	Sales Identification Conveyance Date LC. Fielded	RESIDUAL	\$
Sales Identification Conveyance  Date LC WD Fielded Date By	Sales Identification Conveyance Date LC	RESIDUAL	\$
Sales Identification Conveyance  Date LC WD Fielded Date By  Grantor:	Sales Identification Conveyance  Date LC. Fielded Date By	RESIDUAL	\$
Sales Identification Conveyance  Date LC WD Fielded Date By	Sales Identification Conveyance  Date LC. Fielded Date By  Grantor:	RESIDUAL	\$
Sales Identification Conveyance  Date LC WD Fleided Date By  Grantor: Grantee:	Sales Identification Conveyance  Date LC. Fielded Date By  Grantor:  Grantee:	RESIDUAL	\$
Sales Identification Conveyance  Date LC WD Fleided Date By  Grantor: Grantee:	Sales Identification Conveyance  Date LC. Fielded Date By  Grantor: Grantee: Legal Description or Location	RESIDUAL	
Sales Identification Conveyance  Date LC WD FleIded Date By  Grantor: Grantee: Legal Description or Location	Sales Identification Conveyance  Date LC. Fielded Date By  Grantor:  Grantee: Legal Description or Location  Ac No. 1	WD	\$.
Sales Identification Conveyance  Date LC WD Fielded Date By  Grantor:  Grantee:  Legal Description or Location  Ac No. 1 @ \$ = Consideration \$	Sales Identification Conveyance  Date LC. Fielded Date By  Grantor:  Grantee: Legal Description or Location  Ac No. 1 @ \$ = Ac No. 2 @ \$ =	WD Consideration Adjustment	45. 45
Sales Identification Conveyance  Date LC WD Fleided Date By  Grantor:  Grantee:  Legal Description or Location  Ac No. 1 @ \$ = Consideration \$	Sales Identification Conveyance  Date LC. Fielded Date By  Grantor:  Grantee:  Legal Description or Location  Ac No. 1	WD Consideration Adjustment	\$ \$
Sales Identification Conveyance  Date LC WD FleIded Date By  Grantor:  Grantee:  Legal Description or Location  Ac No. 1 @ \$ = Consideration \$ Ac No. 2 @ \$ = Adjustment \$ Ac No. 3 @ \$ = \$ Ac P @ \$ = Net \$	Sales Identification Conveyance  Date LC. Fielded Date By  Grantor:  Grantee:  Legal Description or Location  Ac No. 1	WD Consideration Adjustment Net	\$ \$
Sales   Identification Conveyance	Sales Identification Conveyance  Date LC. Fielded Date By  Grantor:  Grantee:  Legal Description or Location  Ac No. 1	WD Consideration Adjustment Net	s. s.
Sales   Identification Conveyance	Sales Identification Conveyance   Date	WD Consideration Adjustment Net	\$ \$
Sales   Identification Conveyance	Sales Identification Conveyance  Date LC. Fielded Date By  Grantor:  Grantee:  Legal Description or Location  Ac No. 1	Consideration Adjustment Net	\$ \$

Figure 11-21

# **Worksheet – Fielded Sales**

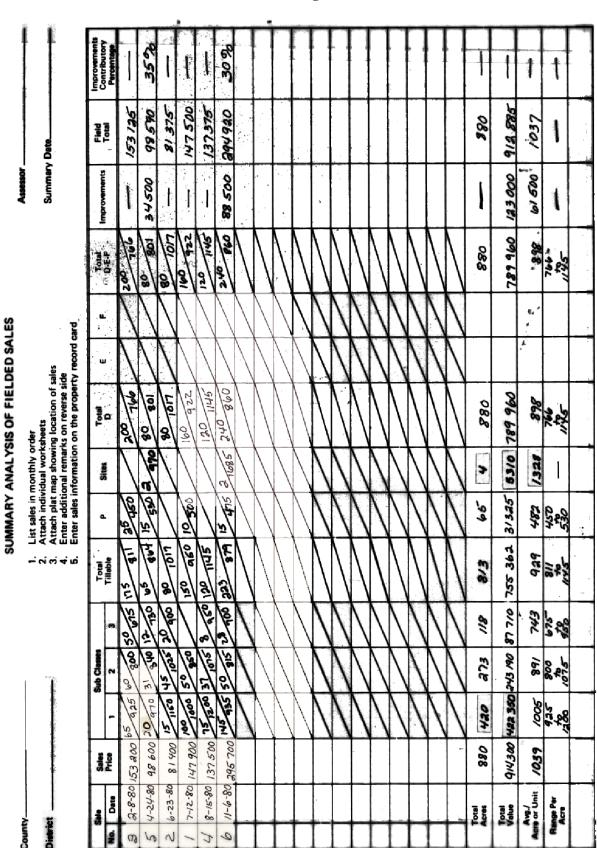
District XYZ Township	CountyEastern
Year	
Sales Identification Conveyance	Sales Identification Conveyance
The Date LC WD X  Fielded Date 7-80 By	#2 Date LC X WD
Grantor: Randall and Gretchen Green	Grantor: Charles and Jill Wagon
Grantee: Charles and Carol Smith	Grantee: James and Sue Madison
Legal Description or Location S是SWA and SZSEXY Sec 3 TAON R6W 160 acres	Legal Description or Location  E1/2 SE1/4 Sec 7 T20N R6W  80 acres
	/5 Ac No.1 @ \$ //50 = /7250 Consideration \$8/ 400
100 Ac No. 1 @ \$1000 = 100000 Consideration \$147 900	45 Ac No. 2 @ \$/025 = 46/125 Adjustment \$
50 Ac No. 2 @ \$ 850 = 42500 Adjustment \$	
Ac No. 3 @ \$ = \$	
<u>// AcP</u> @ \$ <u>500</u> = <u>5000</u> Net \$	Ac P @ \$ = Net \$
Ac E @ \$=	Ac E @ \$ =
Ac F @ \$ =	Ac F @ \$ =
Ac of Bldg. Site @ \$ =	Ac of =
/60 TOTAL ACRES = 147 500 BUILDING RESIDUAL \$	80 TOTAL ACRES = 8/375 BUILDING RESIDUAL \$
Sales Identification Conveyance  Date Lc wb X	Sales Identification Conveyance  Date LC WD Fielded
Date 2-80 By Grantor: 7 A a thank and 2 th Production	Grantor: Jack and Ruth Smith
Grantor: Robert and Rita Brown Grantee: William and Mary Class	Grantee: Sam and Sally Hanson
Grantee: (u)illiam and Mary Glass Legal Description or Location	Legal Description or Location
SH NEXY, NY SEXY, and SEXY SEXY Sec. 19	NE NEX and NEX NWX Sec 22
200 acres TAON RGW	120 acres TON RGW
65 Ac No. 1 @ \$ 935 = 60/25 Consideration \$/53 200	75 Ac No. 1 @ \$/300 = 90 000 Consideration \$/37 500
60 Ac No. 2 @ \$ 800 = 48000 Adjustment \$	37 Ac No. 2 9 \$/025 = 39775 Adjustment \$
50 Ac No. 3 @ \$675 = 33750 \$_	8 Ac No. 3 @ \$ 950 = 7600 \$.
25 ACP @ \$ 450 = 11250 Net \$.	_ Ac P @ \$ = Net _\$.
AcE @\$=	_ Ac E @ \$ =
-AcF @f	-AcF @ f
Ac of Bidg. Site @ 1	Ac of Bldg. Site @ \$_
200 TOTAL ACRES = 153 125 BUILDING RESIDUAL \$	120 TOTAL ACRES = 137 375 BUILDING RESIDUAL \$

# Figure 11-22

# **Worksheet – Fielded Sales**

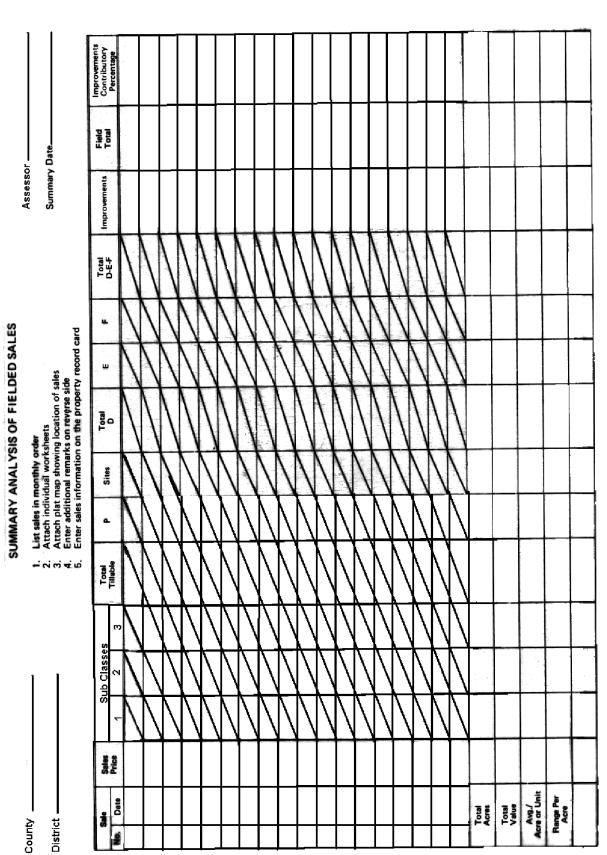
	XYZ Township	_ County_		Lastem	
Year	1980	_			
Sales Identifica	Date LC X WD Fielded By	Sales Identification	Date   Fielded	LC WD_X_	
Grantor: E-	ank and Ellen Bodger	Grantor: Ga	ry and Am		: .
	orge and Helen Grau			Mahel Black	
Legal Description	on or Location	t egal Description	or Location		
W/2 5W/4	Sec 28 TAON ROW		-	wkseky and	
80 ac	les promote and		A STATE OF THE PARTY OF THE PAR	w 24	
	@ \$ 970 = 19400 Consideration \$.			135575 Consideration	<u> 295 70</u> 0
3/_Ac No. 2	@ \$ 840 = 26040 Adjustment \$			40750 Adjustment	\$
12 Ac No. 3	@ <u>\$ 730</u> = <u>8760</u> \$			19600 (less personal	s. 800
15 AC P	@ \$ <u>530</u> = <u>7950</u> Net \$		@ \$ <u>475</u> =	7/25 property)	\$ 294 900
Ac E	@ <b>\$</b> =	Ac E	@ <b>\$</b> =		
_ Ac F	@ <u>\$</u> = _	Ac F	@ p 1 2 -	, e <sup>rt</sup>	
a Ac of	• <u>970</u> = <u>/940</u>	Ac of	• • <u>86</u>		
Bldg. Site	@ \$ <u>970</u> = <u>7940</u>	Bldg. Site	@ \$ <u>/b 63</u> =	33/0	
<b>80</b> тотаі	ACRES = 64090 BUILDING RESIDUAL \$		ACRES = 200	8UILDING RESIDUAL	\$ 88 480
age of the second	Say 3	4500	• .	BUILDING RESIDUAL Say	\$ 88 480
	tion Conveyance		on Conveyance	RESIDUAL	\$ 88 480
	tion Conveyance  Date LC WD Fielded	4500	on Conveyance Date Fielded	RESIDUAL Say	\$ 88 480
Sales Identifica	tion Conveyance  Date LC WD	4500	on Conveyance Date Fielded	RESIDUAL Say	\$ 88 480
Sales Identifica	tion Conveyance  Date LC WD Fielded	Sales Identificati	on Conveyance Date Fielded	RESIDUAL Say	\$ 88 480
Sales Identifica Grantor: Grantee:	tion Conveyance  Date LC WD Fielded	Sales Identificati	on Conveyance Date Fielded Date	RESIDUAL Say	\$ 88 480
Sales Identifica Grantor: Grantee:	tion Conveyance  Date LC WD Fielded Date By  on or Location	Sales Identificati  Grantor:  Grantee:  Legal Description	on Conveyance  Date Fielded Date  n or Location	RESIDUAL Say	\$8500
Sales Identifica Grantor: Grantee: Legal Descripti	tion Conveyance  Date LC WD Fielded Date By  on or Location    \$\text{@ \$ = Consideration } \text{\$\frac{1}{2}}	Sales Identificati  Grantor:  Grantee:  Legal Description	on Conveyance  Date Fielded Date  n or Location	RESIDUAL Say	\$8500
Sales Identifica Grantor: Grantee: Legal Descripti	tion Conveyance  Date LC WD Fielded Date By  fon or Location	Sales Identificati  Grantor: Grantee: Legal Description  Ac No. 1	on Conveyance  Date Fielded Date  n or Location  @ \$=	RESIDUAL Say  LC WD By  Consideration	\$8500
Sales Identification  Grantor:  Grantee:  Legal Descripti  Ac No. 1	tion Conveyance  Date LC WD Fielded Date By  fon or Location	Sales Identificati   Grantor:   Grantee:   Legal Description   Ac No. 1   Ac No. 2   Ac No. 3	on Conveyance  Date Fielded Date  n or Location  @ \$=	RESIDUAL Say  LC WD  By  Consideration Adjustment	\$ \$ \$ \$ \$ \$ \$ \$ \$ \$ \$ \$ \$ \$ \$ \$ \$ \$ \$
Grantor: Grantee: Legal Descripti — Ac No. 1 — Ac No. 2 — Ac No. 3	tion Conveyance  Date LC WD Fielded Date By  fon or Location    \$ = Consideration \$  \$ = _ Adjustment \$	Sales Identificati   Grantor:   Grantee:   Legal Description   Ac No. 1   Ac No. 2   Ac No. 3	on Conveyance  Date  Fielded Date  n or Location	RESIDUAL Say  LC WD  By  Consideration Adjustment  Net	\$ \$ \$ \$ \$ \$ \$ \$ \$ \$ \$ \$ \$ \$ \$ \$ \$ \$ \$
Grantor: Grantee: Legal Descripti  Ac No. 1  Ac No. 2  Ac No. 3  Ac P  Ac E	Say 3   Say	Sales Identificati   Grantor:   Grantee:   Legal Description   Ac No. 1   Ac No. 2   Ac No. 3   Ac P	on Conveyance Date Fielded Date  n or Location	RESIDUAL Say  LC WD  By  Consideration Adjustment  Net	\$ \$ \$ \$ \$ \$ \$ \$ \$ \$ \$ \$ \$ \$ \$ \$ \$ \$ \$
Grantor: Grantee: Legal Descripti  Ac No. 2  Ac No. 3  Ac P	Say 3   Say	Sales Identificati   Grantor:   Grantee:   Legal Description   Ac No. 1   Ac No. 2   Ac No. 3   Ac P   Ac E	on Conveyance  Date Fielded Date  n or Location	RESIDUAL Say  LC WD  By  Consideration Adjustment  Net	\$ \$ \$ \$ \$ \$ \$ \$ \$ \$ \$ \$ \$ \$ \$ \$ \$ \$ \$

**Figure 11-23** 



11-52 Revised 12/08

Figure 11-24



The following example uses sales information for the last three years in the town of XYZ. The subject property is an improved parcel so all of the comparables chosen are also improved. Through an analysis of the market the following information has been developed and displayed in Figure 11-25.

**Figure 11-25** 

### Market Grid Analysis Plus and Minus Dollars per Acre

(The subject property is a 160 acre improved farm with 60 percent of the land being level plowground, 25 percent rolling plowground and the remainder is pasture. Three-fourths of the mineral interest is included with the tract and the farm is located one mile from a paved highway. The legal description is the SE 1/4 of Sec 35 T 20 N R 6 W.)

The analysis includes arm's-length transactions of comparable properties during the last three years in XYZ Township.

Valuation Date January 1, 1981. Comparison with subject property as to adjustments for:

Sale	A	В	C	D	$\mathbf{E}$
Sale Price	\$186,150	41,200	88,000	261,300	255,000
Date of Sale	4/24/80	3/6/79	11/2/79	1/12/80	7/29/80
Acres	170	40	80	260	300
\$ per Acre	1,095	1,030	1,100	1,005	850
Time	(+8%)	(+22%)	(+14%)	(+12%)	(+29%)
Adjustment	+\$88	+\$227	+\$154	+\$121	+\$247
Size	_	-\$70	-\$40	+\$40	+\$55
Location	+\$10	-\$15	_	+\$10	-\$10
Land	\$5	+\$10	-\$25	-\$1	+\$40
Quality					
Buildings	_	-\$15	+\$10	-\$25	-\$20
Minerals	-\$5	+\$30	_	-\$5	-\$10
Net	+\$88	+\$167	+\$99	+\$156	+\$302
Adjustment					
Adjusted	\$1,183	\$1,197	\$1,199	\$1,161	\$1,152
value per					
acre					

Range Indicated \$1.152/acre to \$1,199/acre

**Time adjustments**—Land values of property similar to the subject have been increasing approximately 12% annually during the past three years.

**Size adjustments**—On the average, farms over 300 acres sell for \$55/acre less than 160 acre farms; 220 acre farms and over sell for \$40/acre less than 160 acre farms; 80 acre farms sell for \$40/acre more than 160 acre tracts, and 40 acre farms sell for \$70/acre more than 160 acre tracts.

**Location adjustments**—Sales on paved or blacktopped highways sell for \$25/acre more than tracts located two miles from the highway; \$15/acre more than those located one mile from the highway, and \$5/acre more than those located 1/2 mile from the highway.

**Land Quality**—Measured in productivity and carrying capacity. Typical rental rate is \$100/acre for level plowground; \$55/acre for rolling plow-ground; and \$40/acre for pasture land.

**Buildings**—Typical improvements similar to the subject improvements contribute from \$175/acre to \$400/acre depending upon the size, age, and condition of the improvements.

**Minerals**—Some extraction of minerals is done in this region. Mineral rights are valued at \$15/acre and adjustments are made according to the acres of minerals conveyed.

11-54 Revised 12/08

The assessor should choose the sale property which is most comparable to the subject property. The per acre indicated value of that property could then be applied against the subject's total acreage, and an estimated market value could be derived.

### COST APPROACH

The basic principles and theories of the cost approach to value are discussed in Chapter 7. The cost approach is often called the inventory or summation approach because it requires the assessor to classify the various resources which make up a given farm property. The farm property resources requiring inventory are the various types of land, buildings, and improvements. Once inventoried, the assessor must measure the value of each type of land against comparable sales in the municipality and weigh the value of buildings and improvements with the knowledge of their present day replacement cost and its contribution to the market value of the property.

The cost approach is one in which the assessor values the land separately and then values the buildings separately. The values placed on each of the parts are then added together to get the total value of the farm.

The value assigned to the land will be estimated in the same way as in the sales comparison approach. Since this method has been discussed earlier, the remainder of this section will deal with estimating the value of the improvements.

# **Improvement Analysis**

If all the buildings, including the dwelling, are used entirely for agricultural purposes, they are to be classified as agricultural improvements ("Other"). Buildings or other improvements on a farm are worth only what they add to the value of the bare land on which they are located, regardless of what they cost to erect. They should be valued in conjunction with the farm lands on which they are located. The reason for this is apparent. After the land has been valued and the two totals combined, it may result in an amount that does not represent what the property would ordinarily sell for as a whole. In such cases it becomes necessary to review the assessment in order to determine whether any value considerations have been omitted and to adjust the land or improvement values accordingly.

While the assessment placed on improvements must correspond to what those improvements add to the value of the bare land, no proper valuation of buildings for the district as a whole can be made without some knowledge of the cost of replacement and depreciation. Such knowledge allows the assessor to compare improvements and use the values obtained from buildings which have sold to estimate the value of buildings which have not sold.

## **Developing Improvement Cost Information**

This discussion will deal with the replacement cost of farm improvements. (Please note that there is a marked difference between replacement and reproduction cost. This difference is discussed in Volume II on pages 1-4.) The replacement cost includes the total cost of construction incurred by the builder whether preliminary to, during the course of, or after completion of the construction of a particular building. Among these costs are: material, labor, all subcontracts, builder's overhead and profit, architectural and engineering fees, consulting fees, survey and permit fees, legal fees, taxes, insurance, and the cost of interim financing.

# **Estimating Replacement Cost**

There are various methods that may be used to estimate replacement cost new. The methods often used are the quantity-survey method, the unit-in-place or component part-in-place method, and the model method. The first two methods identify itemized costs and apply these costs against the quantity of the item found in the structure. The third method develops structures which serve as models for actual buildings found in the market. The models have costs per square foot and with some adjustments these costs are applied to the number of square feet found in the actual improvement. (For further information on these three methods read Chapter 7 of this manual or the Real Property Valuation section in Volume II.)

11-55 Revised 12/08

Volume II of this manual provides model cost tables for agricultural property in the state. Volume II is part of the assessment manual referred to in s. 70.32(1), Stats. The volume explains the codes used in the tables and lists the most common structure types found in Wisconsin agriculture today. There are 43 pages of cost tables with corresponding photographs and diagrams. The volume also includes depreciation tables that can serve as a guide for the assessor. Volume II costs are updated on a yearly basis. The yearly update is a result of cost information recorded from sixteen separate cost districts in the state. The information is then compiled and local time and place modifiers are issued for the sixteen districts. The modifiers and the assessor's own local cost surveys will allow the assessor to calculate the most up-to-date cost information available. These costs can then be applied to the agricultural improvements in the assessment district.

The cost information found in Volume II can be "fine-tuned" by contacting individuals in the local market involved in the construction industry.

Once the replacement cost is estimated, the assessor must then estimate the depreciation of each building.

# **Estimating Depreciation**

Simply stated, depreciation can be defined as "a loss in value from all causes." As applied to real estate, it represents the loss in value between market value and the sum of the replacement cost new of the improvements plus the land value at a given time. The causes of depreciation have been discussed in Chapter 7 of this manual.

An estimate of depreciation represents an opinion of the assessor as to the degree that the present and future appeal of a property has been diminished by deterioration and obsolescence. What the assessor is really striving for is an estimate of the present day remaining value which the buildings and improvements can contribute to the market value of the farm. The process used to determine depreciation is one that requires a considerable amount of judgment on the part of the assessor.

There are several items which may or may not affect the contributory value of farm buildings. Some of these items are: the age of the buildings, use of the buildings, the location, the changing technology of farming, and the current purchasing trends.

New methods of farming and an increase in the size of farming equipment have greatly affected the size, type, construction, and arrangement of farm buildings. An increased size in tractors and harvesters has made it necessary to increase the size of machine sheds. Many older machine sheds suffer functional obsolescence because they are too small to house today's modern equipment. New dairy barns and other specialized farm buildings may add a different value to the total farming operation which is greater than the typical contributory value of barns and other outbuildings. New special purpose barns that allow the operator to make better use of the land may indicate a higher contributory value to the overall value. Specialized farming operations such as the raising of feeder pigs, veal calves, and replacement dairy cattle have created farm building and equipment cost returns in sales that are entirely different from the return on farm building costs in the past in sales of the family type dairy farm. The assessor must analyze each building independently to see what it contributes to the overall property value.

There has been a trend for the value of buildings relative to the total value of the farm to decline. This is primarily due to farm consolidation. When a farm tract is added to another farming unit, the need for additional buildings does not necessarily increase proportionately with the acreage increase. The buildings on the add-on unit may actually represent a liability if they are not needed or are functionally obsolete or poorly located with respect to the main set of farm buildings. Another factor involved in determining the contributory value of farm buildings is whether the farm is located in an area of surplus buildings, in an area with a balance of farm land and buildings, or in an area of building shortages. In areas of surplus buildings, unimproved land frequently sells for as much as or more than land with buildings.

Knowledge of construction and equipment costs and depreciation is necessary for the assessor to interpret sale values today and to apply sale values obtained from one property to other comparable improvements in the area.

11-56 Revised 12/08

The assessor should also be aware of cases where the farm improvements add a much larger value to the overall value of the farm in relation to the typical farm's improvements. A case in point would be the gentle-man's farm or country estate where the buildings are an obvious over-improvement in comparison to other farms in the area. Generally, the owner of such property has a major source of income outside of the farming operation. This type of owner is primarily interested in the aesthetic amenities such as the setting, fine quality construction, spacious lawns, and shade trees. Such properties represent a dual use and the test of ordinary market value for a property of this kind is whether it is so located that a market for it can be said to exist. If a market does exist, the buildings will suffer less obsolescence due to over-improvement than is usually the case with ordinary farms.

The contributory value of farm improvements can only be estimated by analyzing farm sales, establishing land values, deriving the replacement cost new of the improvements, and estimating depreciation. The improvement's contributory value will also vary depending upon the size of the farm, the type of farm operation, the quality of the improvements, and the location of the improvements. Each building's contributory value and effect on the total set value should be considered. As an example, the addition of a new silo may make the hay loft of an existing barn of less importance. This would have the effect of decreasing the contributory value of that barn. The same would be true of a new milking parlor decreasing the value of an existing milk house. An analysis of all these factors requires the assessor to look at many sales and apply sound judgment as value estimates are made.

# **Agricultural Property Record Card - Land**

The information for agricultural properties can be listed on the two-page master Property Record Card (PA-500). Side one of the card provides space to enter three years of assessment history by class for land, improvements, and total assessments. It also provides space to enter the number of acres and assessed value for class 4 tillable land, pasture land, homesite (class 7), classes 5 and 6, as well as forest crop lands and woodland tax land for the reason that such lands are commonly owned in conjunction with class 4 lands. The procedures for such lands will be found following this section.

Side four of the Property Record Card provides areas for recording sales information, property factors, and among other items, an area to show land data and computations. In this area, as was done on side one of the card, lines are available for designating the agricultural land subclasses. For each subclass the number of acres, productivity rating, and value per acre can be listed. It is intended that the land value and classification as noted on the tracing of the aerial photos will be posted to the agricultural property record cards for each separate description in the assessment roll containing such lands.

## **Appraisal Illustration**

An analysis of the sales that have occurred in the Town of ABC revealed that land was selling for the values shown in Table 11-8.

A 240 acre farm owned by Mr. John Public, in ABC Township sold for \$340,000. In order to determine the value of the improvements, a building residual analysis of the sale is done (see Table 11-9).

### **Table 11-8**

1st grade tillable	\$1200/ac
2nd grade tillable	\$1075/ac
3rd grade tillable	\$ 950/ac
Pasture	\$ 725/ac
Homesite	\$1700/ac

### **Table 11-9**

80 acres of 1st grade tillable	@\$1200/ac=	\$ 96,000
100 acres of 2nd grade tillable	@\$1075/ac=	107,500
30 acres of 3rd grade tillable	@\$ 950/ac=	28,500
29 acres of pasture	@\$ 725/ac =	21,025
1 acre of homesite	@\$1700/ac=	<u>1,700</u>
240 acres		\$254,725
Sale value attributable to the		85,275
improvements		

11-57 Revised 12/08

To determine the contributory percentage of the improvements the sales value assigned to the improvements is divided by the total selling price. In this case it would be:

The improvements on Mr. Public's farm contribute 25% to the value of the farm. An analysis of all the municipality's sales could be done in this same manner. A range of improvement contributory value could be derived as well as an overall average.

To determine the market adjustment on Mr. Public's improvements the replacement cost new must be established. Based on the Volume II cost tables the replacement cost new of Mr. Public's improvements is \$170,000. (This was derived by costing out each building and applying the appropriate local modifier.)

From actual observation and market indications the overall depreciation of the improvements is 15 percent. This means that 85 percent of the improvements remain good. Application of these figures show:

Replacement cost new for improvements	\$170,000
15 percent depreciation leaves a residual of	<u>x 85%</u>
Replacement cost new less physical	
depreciation (RCNLPD)	\$144,500
Sales value assigned to the improvements	-\$85,275
Difference between replacement cost	
new less depreciation and the sales value	
assigned to the improvements	\$59,225

The \$59,225 is the market adjustment on the improvements. The overall market adjustment expressed in percentage terms is the market adjustment expressed in dollars divided by the replacement cost new of the improvements.

```
$59,225 = 35% Overall market adjustment
$170,000
```

As a percentage of RCNLPD, the calculation would be shown as:

```
$59,225 = 41% Market adjustment to RCNLPD $144,500
```

Analyzing sales in this fashion will permit the assessor to determine the market adjustment necessary in the assessment district. This method can also help the assessor explain the procedure to property owners.

## **Agricultural Property Record Card - Improvements**

The agricultural outbuildings and improvements can be listed on the one-page agricultural work card (PA-703). This card provides an area for listing the basic construction details for agricultural outbuildings such as barns, silos, milkhouses, pole frame buildings, corn cribs, and other improvements. The Agricultural Cost section of Volume II is to be used in estimating the cost of replacement of the farm's outbuildings. This cost section includes agricultural structure type codes which will permit easy use of the card and quick reference to the cost tables. After the replacement cost new of each structure has been estimated, the assessor is faced with the difficult task of estimating accrued depreciation. As mentioned before, this estimate can only be made by keen observation, skill, and experience gained by thoroughly analyzing the farm properties that have been sold. The one-page Agricultural Work Card provides for depreciation in two places. The first is under the column headed "Cond." (Overall condition of the

11-58 Revised 12/08

improvement.). The assessor should indicate whether the overall condition is excellent, good, average, fair, poor, or unsound. Also in the "Cond." column, based upon the overall condition used, the assessor should enter the percent good of the improvement. The percent good is defined as the resultant estimate of the diminishing value of an improvement after subtracting the amount of estimated depreciation from the replacement cost new. Depreciation and percent good are complements of each other and percent good tables are available in Volume II. The second place depreciation is shown is under the column headed "OB/MA" (Obsolescence/Market Adjustment). This refers to the resultant value after deduction of functional obsolescence and deduction or addition of a market adjustment factor. This figure is expressed as a percentage and can range from 0% to 200%.

After the "Cond." percentage and the OB/MA percentage have been applied to the replacement cost new the estimated value of the improvement will be derived. The individual values of all the outbuildings can be totaled and this amount can be placed in the OBI (Other Building Improvements) section of the two-page master property record card. The one-page agricultural work card can be inserted in the two-page property record card.

The agricultural residence should be listed on the two-page master property record card (PA-500) in the same area and fashion as residential homes. The Residential Cost section of Volume II is to be used in estimating the cost of replacement of the farm dwelling. The assessor should analyze the farm residence carefully so that the proper quality grade, grade factor, cost and design factors, and depreciation factors are chosen.

The value that the farm residence contributes to the total property value will depend upon the condition of the house, the age, it's location in reference to the other outbuildings and its location from the nearest village or city. There has been a recent trend toward a higher value return for the farm house. This trend is due to today's roads, road maintenance, cars, and school transportation for children which all combine to make it possible for anyone to live in a rural area and commute to work in a relatively short time. This, coupled with a growing desire for living in a pastoral setting rather than in urban communities, has created a market for agricultural residences. This trend has been tempered by the recent increase in commuter costs. Because of this the assessor must constantly monitor the market to keep pace with current market factors that influence value.

Farm homes can be sold separately from the farm or with the farm buildings and a small amount of acreage for residential use. Forty, sixty, and eighty acre farms are being actively sought for residential usage and as part-time farming operations for supplemental income to other full-time employment. Consequently, the value of farm homes as residential units has been recognized in the buying and selling of farms. They must be assessed accordingly to maintain equity.

If additional field notes or a simple sketch showing the plat plan of the farm improvement site is desired, they may be placed on a separate sheet of paper and placed in the folder. As a further supplement it is desirable to have photographs of the improvements attached to a sheet and included in the data card folder. The total value of the agricultural improvements can be shown on the two-page property record card by adding the residence value to the other building improvements value.

Farm buildings in urban areas, except the residence, may decline rapidly in market value when the land is to be eventually sold for some other use. The outbuildings, in many cases, are permitted to deteriorate. Some farm land also lies idle in anticipation of a sale for some higher use, and farm homes are rented out for residential use. The homesite value is usually comparable to other residential site values.

11-59 Revised 12/08

# **Sources**

American Society of Farm Managers and Rural Appraisers, Inc. Professional Rural Appraisal Manual, Fourth Edition. Champaign, Illinois: Stipes Publishing Company. January, 1975.

Murray, William G. Farm Appraisal and Valuation Fifth Edition. Ames, Iowa: Iowa State University Press, 1969.

Suter, Robert C. The Appraisal of Farm Real Estate. Danville, Illinois: Interstate Printers & Publishers, Inc., 1974.

11-60 Revised 12/08

# SPECIAL PURPOSE AGRICULTURAL LAND VALUATION

### INTRODUCTION

Wisconsin farmers produce a wide variety of crops and livestock on typical cropland and pasture. They also produce two unique agricultural products, cranberries and fish, on lands that are unable to support typical crops or the pasturing of livestock. Therefore, lands used for cranberry production or aquaculture should be categorized under Chapter Tax 18.06 (2)(e) as "specialty land."

#### **CRANBERRY MARSHES**

Cranberries have been grown commercially in Wisconsin for more than 100 years. Early harvesting was confined to wild and natural uncultivated areas. However, over the years, cranberry culture has become a very specialized and technical business. Cranberry beds are usually located on low wet lands which are not generally adaptable to other agricultural endeavors.

Cranberries are usually adaptable to an acid peat soil with the acidity ranging from pH 4.0 to pH 5.0 (compared to a normal pH of 6.5 to 7.5). Newer beds are established in sand marshes or on a minimum three-inch sand lift covering a peat soil base. Sand beds provide better drainage and allow better control of weeds and fertilization. New beds can be productive in four years with proper management. Long beds are better than square beds. The older beds vary in size while the newer beds are generally constructed approximately 160 feet wide and four to six acres in area.

Water supply is critical to a cranberry marsh. Water is used for frost protection, irrigation, harvesting and winter protection. Although water may be available from different sources such as marshes, reservoirs, streams, lakes or rivers, it must have an acid content. A small, deep reservoir is better than a large, shallow reservoir. Sprinkling systems are now commonplace. They offer immediate frost protection and water conservation. Irrigation pipes are disconnected during harvest and removed from the beds for the winter unless the system is underground. Stationary diesel engines or electric motors attached to large pumps supply pressure for operation of the sprinkling systems.

Proper drainage allows efficient movement of water onto and off of the beds. Water is controlled by a series of dikes and bulkheads and is usually drained by gravity flow. A minor slope may help, but overall the bed should be fairly level. This allows an even water depth over the top of the bed for the harvest and winter floods. If water is limited in quantity, it can be pumped back to a holding area to be reused. The use of drain tile in a bed can improve drainage conditions.

It is important that the beds be well sanded. Sanding is a rejuvenating process that anchors the vines and stimulates new growth. It also controls certain soil-bred insects. Sand is applied during the winter months when trucks can drive on the ice covering the beds. The sand is spread across the ice in a 1/4 to 1 inch layer and when the ice melts, the sand settles onto the beds. Established beds are generally sanded once every 2 to 4 years.

Due to the unique nature of this agribusiness, a brief chronological summation of the cyclical productive process follows, starting with the spring months. The cranberry beds may be flooded in the spring to draw the frost out of the ground evenly. Fertilizer, herbicides and fungicides may be applied and new plantings prepared. Following early summer bloom, the plants set the fruit for this year's crop, while producing a bud which will be the following year's fruit. Ongoing maintenance of beds includes pulling weeds, cleaning ditches, mowing and leveling dikes, and maintenance to water control structures. Vines are irrigated as necessary and are sprinkled when frost is imminent. In September and October, the beds are covered with water so the vine tips are sticking out. They are harvested by beating the vines with a machine that detaches the berries from the vines.

Water is brought up so that the berries float free, moved to one corner of the bed, loaded into trucks, and delivered for processing. For berries destined for the fresh fruit market, raking machines are used instead of beaters to minimize bruising. Minor bed maintenance is done after harvest. Following hard freezes in the winter, the beds are once again

11-61 Revised 12/08

flooded with water which protects the vines from the winter air. During the winter, the beds may be sanded. The cycle then begins again with the arrival of spring.

## CRANBERRY BED CLASSIFICATION

The method for valuing cranberries has changed over the last few years. Under use-value assessment, the land improvements are appraised using the cost approach while the land under beds is considered agricultural land. Although the method has changed, we continue to provide descriptions of shape, slope, drainage, water source, bulkheads, soils, dams, dikes and ditches. These descriptions help provide a better understanding of a cranberry operation and help ensure the consideration of these attributes for any adjustment to land or improvement value.

### Shape:

The ideal beds are rectangular and more than 600 feet in length and 100 feet to 160 feet in width.

# Slope:

The most desirable cranberry bed has approximately a 2 or 3-inch slope that tapers toward the outer ditches and eventually to the outlets. This is the most desirable because it uses minimum amounts of water during winter flood and harvest. With a moderate slope, the harvest machinery functions with relative ease and is most cost effective for the grower. The greater the slope, the more water the bed requires for winter flood and harvest.

# **Drainage:**

Drainage is the ability to quickly and adequately drain the flood waters away from the bed. The most desirable situation for draining a bed is for each bed to be drained individually without affecting another bed's flood. This situation is most desirable because it is the most cost effective and efficient way to handle water. If water is limited in quantity, it is usually pumped back to the holding area to be reused.

### **Water Source:**

Adequate water supply is crucial to the production of cranberries. The most desirable water source is directly from a flood ditch as each bed can be flooded independently. It is less desirable to flood from bed to bed with different elevations. The most undesirable water source is the pumping of water onto the bed as this increases the cost of operation.

### **Bulkheads:**

Aluminum and concrete bulkheads have the highest value for controlling water flow. Each bed will have at least one inlet and one outlet bulkhead, possibly more.

# **Soils:**

While cranberry vines can be grown in many types of soils, an acid soil is preferable (pH 4.0 to 5.0). Beds built on sand (minimum of 2 feet) are the easiest to construct and the most economical to manage. Sand beds are less susceptible to freeze and thaw cycles, allow for good drainage, are easier to plant, and are generally uniform in texture. Peat or organic type soils will produce a crop, but require more management, and involve weed and drainage problems.

## Dams or Dikes Surrounding Each Bed:

Dams and dikes are earthen features which are an integral part of bed management. They act as water impoundment structures, serve as flood barriers, and allow for travel of fertilization and harvest equipment. The dams and dikes

11-62 Revised 12/08

should be level, solid, and wide enough for heavy truck traffic. The berms (sides of dikes) should be well sodded to prevent slippage and erosion.

### **Ditches:**

The 12 to 24-inch wide excavation around the perimeter of the beds allows for adequate drainage from the beds to the outlets. These ditches should be level, uniform width, and free of clogging weeds.

Some peat beds also have center ditches. If this situation occurs, the ditches are located approximately every 70 feet.

# **Cranberry Bog Valuation**

The following guidelines describe how to appraise cranberry property. The method uses the cost approach for improvements, use-value figures for agricultural land, and market value figures for non-agricultural land. This method is consistent with the assessment of all other agricultural property in Wisconsin.

## **Cost Approach**

The value resulting from the cost approach is the sum of land value and the improvement value. The land used in the production of cranberries is typically classified as "agriculture," or "other." "Agricultural" land is assessed at use-value rates whereas "Other" land is valued at market value. The improvements are typically beds, dikes, and bulkheads and the value is determined by estimating the reproduction cost then subtracting depreciation from all causes. Depreciation can be in the form of physical deterioration, functional obsolescence, or economic obsolescence.

#### Land

For assessment purposes, cranberry land can be either:

- Agricultural
- "Other"

# **Agricultural Land**

Agricultural land is the land under the beds. We recommend the beds be classified as third grade tillable for property assessment purposes.

## "Other" Land

"Other" land is land necessary for the placement of the improvements. More will be said about this in the following paragraphs.

# **Improvements**

Improvements on cranberry operations should be classified as "Other." The improvements of cranberry operation can either be buildings or land improvements. Land improvements for cranberry operations typically:

- are buildings, beds, dikes, & bulkheads
- require periodic maintenance
- depreciate

Land improvements are assessed at market value.

11-63 Revised 12/08

Unlike dairy farms, the land improvements for cranberry production are not necessarily located in a contiguous area. Therefore, an appropriate and reasonable amount of land must be allocated for placement of the land improvements based on the size of the parcel, number of beds, and so on.

The classification of land improvements have been described in this Chapter where it states, "...the well and septic, driveway, retaining walls, and other man-made improvements are valued with the improvements and should not be included in the building site land value."

Land improvements are appraised using the cost approach which includes both the direct and indirect costs for improvements. The direct costs are those for the "brick and mortar." The indirect costs include such things as architect and permit fees as well as site preparation for such things as excavation, grading, and backfill. Based upon an analysis of construction data, we offer the costs in Table A as a guide.

Table A
Component Construction Costs
For Cranberry Operations Land Improvements

Component	Cost
Bed	\$5,300/bed acre
Dike	\$2,000/dike acre
Drainage Outlet	\$700/bulkhead
Flooding Inlet	\$700/bulkhead

# **Depreciation**

According to the IAAO Property Appraisal and Assessment Administration, depreciation is defined as "Loss in value of an object, relative to its replacement cost, reproduction cost, or original cost, whatever the cause of the loss in value. Depreciation is sometimes subdivided into three types: physical deterioration (wear and tear), functional obsolescence (suboptimal design in light of current technologies or tastes), and economic obsolescence (poor location or radically diminished demand for the product)."

All improvements depreciate. Depreciating cranberry production facilities varies depending on the type of improvement, the quality of construction, the effect of the elements, and so on. It is likely that all three types of depreciation (physical, functional, and economic) apply to the improvements. Economic obsolescence applies to new beds as they develop for production over the first four years. This is recognized in Table B below. Functional obsolescence may apply as technology changes affect utility. Physical depreciation applies as the improvements age and wear out. This is recognized in Table C on page 11-58.

# **Start-up Obsolescence**

Because cranberry beds require four years to be productive, we recommend considering start-up economic obsolescence. We further recommend using a straight-line function shown in Table B. Under this schedule, it is anticipated that the bed should be at full production in year four. Start-up obsolescence also applies to non-productive beds; examples include scalped beds and unplanted beds.

11-64 Revised 12/08

Table B
Start-Up Obsolescence for
Cranberry Operations

Start-Up Time in Years	Obsolescence Percentage
1	75
2	50
3	25
4	0

## **Functional Obsolescence**

Functional obsolescence is a loss in value due to a reduction in utility. According to the IAAO, "Functional obsolescence exists where a property suffers from poor or inappropriate architecture, lack of modern equipment, wasteful floor plans, inappropriate room sizes, inadequate heating or cooling capacity, and so on."

Characteristics specific to cranberry operations that affect functional utility include, but are not limited to, bed shape, soil type, and water source.

# **Physical Depreciation**

Physical depreciation is a loss in value due to the wearing out of a building or land improvement.

The depreciation of improvements is based on a 25-year life as shown in Table C. The source of this schedule is Marshal Valuation Service, copyright 1998 by Marshall & Swift. The Department of Revenue interpolated years 21 and 23.

Table C
Depreciation For Cranberry Operations
25-year Life

Effective Age in Years	<b>Depreciation Percentage</b>
0	0
1	3
2	6
3	9
4	12
5	15
6	18
7	22
8	25
9	29
10	32
11	36
12	40
13	44
14	48
15	52
16	55
17	59
18	63
19	67
20	71
21	74
22	76
23	78
24	79
25	80

11-66 Revised 12/08

# **AQUACULTURE**

Aquaculture is an agricultural business of growing importance in Wisconsin. Ponds used for animal aquaculture qualify as Agricultural (Class 4) by virtue of Sector 11, Subsector 112 Animal Production of the North American Industry Classification System (NAICS) (Appendix 11-A). The NAICS manual describes animal aquaculture (Industry 11251) as "This industry comprises establishments primarily engaged in the farm raising of finfish, shellfish, or any other kind of animal aquaculture. These establishments use some form of intervention in the rearing process to enhance production, such as holding in captivity, regular stocking, feeding, and protecting from predators." In Wisconsin, two common aquaculture ventures are trout farms and minnow farms.

Not all aquacultural operations fit the definitions of agricultural land. Outdoor concrete raceways and indoor hatchery facilities do not meet the definition in Section 70.32(2)(c)1g that agricultural land is "land exclusive of buildings and improvements and the land necessary for their location and convenience, that is devoted primarily to agricultural use as defined by rule."

### FISH POND VALUATION

Fish ponds used in aquaculture are analogous to pasture. Like cattle grazing pasture, fish ponds provide an area for the keeping and feeding of fish being raised for market. Lands covered by the water of a pond should be classified agricultural and categorized as pasture. Lands adjacent to ponds used in aquaculture should be appropriately classified by use. The appraisal steps for aquacultural property and fish ponds are:

- 1. Consider the current guideline use value for pasture land equated to the municipal level of assessment.
- 2. Estimate the depreciated cost of all improvements ("Other").
- 3. Sum all land and improvement values to generate an assessment.

Depreciation of improvements should include physical deterioration, functional and economic obsolescence, where appropriate. All improvements should be listed with associated land classified as "Other" (Class 7).

Improvements are dikes, dams, and other structures used for diverting water. The cost of construction for the improvements should include such things as surveying, site preparation, excavation and earthmoving. Costs should be compiled from typical local market costs.

11-67 Revised 12/08

# **Appendix 11-A**

# NAICS – North American Industry Classification System

# **Introduction**

# **Background**

In 1937, the Central Statistical Board established an Interdepartmental Committee on Industrial Classification "to develop a plan of classification of various types of statistical data by industries and to promote the general adoption of such classification as the standard classification of the Federal Government." The List of Industries for manufacturing was first available in 1938, with the List of Industries for nonmanufacturing following in 1939. These Lists of Industries became the first Standard Industrial Classification (SIC) for the United States.

The SIC was developed for use in the classification of establishments by type of activity in which they are primarily engaged; for purposes of facilitating the collection, tabulation, presentation, and analysis of data relating to establishments; and for promoting uniformity and comparability in the presentation of statistical data collected by various agencies of the United States Government, State agencies, trade associations, and private research organizations. The SIC covered the entire field of economic activities by defining industries in accordance with the composition and structure of the economy.

Since the inception of the SIC in the 1930s, the system has been periodically revised to reflect the economy's changing industrial composition and organization. The last revision of the SIC was in 1987.

Rapid changes in both the U.S. and world economies brought the SIC under increasing criticism. In 1991, an International Conference on the Classification of Economic Activities was convened in Williamsburg, Virginia, to provide a forum for responding to such criticism and to explore new approaches to classifying economic activity. In July 1992, the Office of Management and Budget (OMB) established the Economic Classification Policy Committee (ECPC) and charged it with a "fresh slate" examination of economic classifications for statistical purposes. The ECPC prepared a number of issue papers regarding classification, consulted with outside users, and ultimately joined with Mexico's Instituto Nacional de Estadística, Geografía e Informática (INEGI) and Statistics Canada to develop the North American Industry Classification System (NAICS), which replaces the 1987 U.S. SIC and the classification systems of Canada (1980 SIC) and Mexico (1994 Mexican Classification of Activities and Products (CMAP)).

# **Purpose of NAICS**

NAICS is an industry classification system that groups establishments into industries based on the activities in which they are primarily engaged. It is a comprehensive system covering the entire field of economic activities, producing and nonproducing. There are 20 sectors in NAICS and 1,170 industries in NAICS United States.

NAICS was developed by Mexico's INEGI, Statistics Canada, and the U.S. ECPC (the latter acting on behalf of OMB) to provide common industry definitions for Canada, Mexico, and the United States that will facilitate economic analyses of the economies of the three North American countries. The statistical agencies in the three countries produce information on inputs and outputs, industrial performance, productivity, unit labor costs, and employment. NAICS, which is based on a production-oriented concept, ensures maximum usefulness of industrial statistics for these and similar purposes.

NAICS United States will be used by U.S. statistical agencies to: facilitate the collection, tabulation, presentation, and analysis of data relating to establishments, and to provide uniformity and comparability in the presentation of statistical data describing the U.S. economy. NAICS United States is designed for statistical purposes. Although the classification also may be used for various administrative, regulatory and taxation purposes, the requirements of government agencies that use it for nonstatistical purposes played no role in its development.

11-A-1

<sup>&</sup>lt;sup>1</sup> Pearce, Esther, *History of the Standard Industrial Classification*, Executive Office of the President, Office of Statistical Standards, U.S. Bureau of the Budget, Washington, DC, July 1957 (mimeograph)

# **Development of NAICS**

The U.S. ECPC established by OMB in 1992 was chaired by the Bureau of Economic Analysis, U.S. Department of Commerce, with representatives from the Bureau of the Census, U.S. Department of Commerce, and the Bureau of Labor Statistics, U.S. Department of Labor. The ECPC was asked to examine economic classifications for statistical purposes and to determine the desirability of developing a new industry classification system for the United States based on a single economic concept. On March 31, 1993, OMB published a **Federal Register** Notice (58FR16990-17004) announcing the intention to revise the SIC for 1997, the establishment of the ECPC, and the process for revising the SIC.

The ECPC established seven subcommittees composed of senior economists, statisticians, and classification specialists representing 20 of the Federal agencies that use the SIC for statistical programs. Those subcommittees, which were Agriculture, Forestry, and Fishing; Manufacturing and Mining; Construction; Distribution Networks (retail trade, wholesale trade, and transportation, communications, and utilities); Finance, Insurance, and Real Estate; Business and Personal Services; and Health, Social Assistance, and Public Administration, were responsible for developing the proposed structure of NAICS in cooperation with representatives from INEGI and Statistics Canada. The ECPC also established the U.S. Coordinating Committee that was responsible for coordinating the work of the U.S. subcommittees and the work with INEGI and Statistics Canada.

In July 1994, the OMB announced plans to develop a new industry classification system in cooperation with Mexico's INEGI and Statistics Canada. The new system—NAICS—replaces the current U.S. SIC. The concepts of the new system and the principles upon which NAICS was to be developed were announced in a July 26, 1994 **Federal Register** (59FR38092-38096) notice and were as follows:

- 1. NAICS will be erected on a production-oriented or supply-based conceptual framework. This means that producing units that use identical or similar production processes will be grouped together in NAICS.
- 2. The system will give special attention to developing production-oriented classifications for (a) new and emerging industries, (b) service industries in general, and (c) industries engaged in the production of advanced technologies.
- 3. Time series continuity will be maintained to the extent possible. However, changes in the economy and proposals from data users must be considered. In addition, adjustments will be required for sectors where the United States, Canada, and Mexico have incompatible industry classification definitions in order to produce a common industry system for all three North American countries.
- 4. The system will strive for compatibility with the two-digit level of the International Standard Industrial Classification of All Economic Activities (ISIC, Rev. 3) of the United Nations.

The structure of NAICS was developed in a series of meetings among the three countries. Public proposals for individual industries from all three countries were considered for acceptance if the proposed industry was based on the production-oriented concept of the system. In the United States, public comments also were solicited as groups of subsectors of NAICS were completed and agreed upon by the three countries. The ECPC published the proposed industries for those subsectors in a series of five successive **Federal Register** notices, in 1995 and 1996, asking for comments from interested data users.

# **Conceptual Framework**

NAICS is erected on a production-oriented or supply-based conceptual framework in that establishments are grouped into industries according to similarity in the processes used to produce goods or services. A production-oriented industry classification system ensures that statistical agencies in the three countries can produce information on inputs and outputs, industrial performance, productivity, unit labor costs, employment, and other statistics and structural changes occurring in each of the three economies.

When an industry is defined on a production-oriented concept, producing units within the industry's boundaries share a basic production process; they use closely similar technology. In the language of economics,

producing units within an industry share the same production functions; producing units in different industries have different production functions. The boundaries between industries thus demarcate, in principle, differences in production processes and production technologies. The reasoning behind the three countries' decision to base NAICS on a production-oriented concept is summarized as follows: An industry is a grouping of economic activities. Though it inevitably groups the products of the economic activities that are included in the industry definition, it is not solely a grouping of products; put another way, an industry groups producing units. Accordingly, an industry classification system provides a framework for collecting data on inputs and outputs together.

The uses of economic data that require that data on inputs and outputs be used together and be collected on the same basis, include production analyses, productivity measurement, and studying input usage and input intensities. The North American statistical agencies developed NAICS using a production-oriented concept as the framework for two reasons: an industry classification system groups producing units, not products or services; and groupings of producing units permit the collection of data on inputs and outputs on a comparable basis, which is required for production-oriented analysis, but do not facilitate a comprehensive collection of data on the total output of any particular product or service, which is required for market-oriented analysis. Thus, the efficient organizing concept of an industry classification system is production-oriented rather than market-oriented.

## **Structure of NAICS**

The structure of NAICS is hierarchical, much like that of the 1987 SIC. The first two digits of the structure designate the NAICS sectors that represent general categories of economic activities. NAICS classifies all economic activities into 20 sectors. The NAICS sectors, their two-digit codes, and the distinguishing activities of each are:

- 11 Agriculture, Forestry, Fishing and Hunting—Activities of this sector are growing crops, raising animals, harvesting timber, and harvesting fish and other animals from farms, ranches, or the animals' natural habitats.
- 21 Mining—Activities of this sector are extracting naturally occurring mineral solids, such as coal and ore; liquid minerals, such as crude petroleum; and gases, such as natural gas; and beneficiating (e.g., crushing, screening, washing, and flotation) and other preparation at the mine site, or as part of mining activity.
- **22** Utilities—Activities of this sector are generating, transmitting, and/or distributing electricity, gas, steam, and water and removing sewage through a permanent infrastructure of lines, mains, and pipe.
- **23** Construction—Activities of this sector are erecting buildings and other structures (including additions); heavy construction other than buildings; and alterations, reconstruction, installation, and maintenance and repairs.
- **31-33 Manufacturing**—Activities of this sector are the mechanical, physical, or chemical transformation of material, substances, or components into new products.
- **41-43 Wholesale Trade**—Activities of this sector are selling or arranging for the purchase or sale of goods for resale; capital or durable nonconsumer goods; and raw and intermediate materials and supplies used in production, and providing services incidental to the sale of the merchandise.
- **44-46 Retail Trade**—Activities of this sector are retailing merchandise generally in small quantities to the general public and providing services incidental to the sale of the merchandise.
- **48-49 Transportation and Warehousing**—Activities of this sector are providing transportation of passengers and cargo, warehousing and storing goods, scenic and sightseeing transportation, and supporting these activities.
- **51 Information**—Activities of this sector are distributing information and cultural products, providing the means to transmit or distribute these products as data or communications, and processing data.
- **52 Finance and Insurance**—Activities of this sector involve the creation, liquidation, or change in ownership of financial assets (financial transactions) and/or facilitating financial transactions.

- **53 Real Estate and Rental and Leasing**—Activities of this sector are renting, leasing, or otherwise allowing the use of tangible or intangible assets (except copyrighted works), and providing related services.
- **54 Professional, Scientific, and Technical Services**—Activities of this sector are performing professional, scientific, and technical services for the operations of other organizations.
- **55 Management of Companies and Enterprises**—Activities of this sector are the holding of securities of companies and enterprises, for the purpose of owning controlling interest or influencing their management decision, or administering, overseeing, and managing other establishments of the same company or enterprise and normally undertaking the strategic or organizational planning and decision making of the company or enterprise.
- **56** Administrative and Support and Waste Management and Remediation Services Activities of this sector are performing routine support activities for the day-to-day operations of other organizations.
- **61 Educational Services**—Activities of this sector are providing instruction and training in a wide variety of subjects.
- **62 Health Care and Social Assistance**—Activities of this sector are providing health care and social assistance for individuals
- 71 Arts, Entertainment, and Recreation—Activities of this sector are operating or providing services to meet varied cultural, entertainment, and recreational interests of their patrons.
- **72 Accommodation and Food Services**—Activities of this sector are providing customers with lodging and/or preparing meals, snacks, and beverages for immediate consumption.
- **81 Other Services (except Public Administration)**—Activities of this sector are providing services not elsewhere specified, including repairs, religious activities, grant making, advocacy, laundry, personal care, death care, and other personal services.
- **91-93 Public Administration**—Activities of this sector are administration, management, and oversight of public programs by Federal, State, and local governments.

NAICS uses a six-digit coding system to identify particular industries and their placement in this hierarchical structure of the classification system. The first two digits of the code designate the sector, the third designates the subsector, the fourth digit designates the industry group, the fifth digit designates the NAICS industry, and the sixth digit designates the national industry. A zero as the sixth digit generally indicates that the NAICS industry and the U.S. industry are the same.

The subsectors, industry groups, and NAICS industries, in accord with the conceptual principle of NAICS, are production-oriented combinations of establishments. However, the production distinctions become more narrowly defined as one moves down the hierarchy.

NAICS agreements permit each country to designate detailed industries, below the level of a NAICS industry, to meet national needs. The United States has such industry detail in many places in the new classification system to recognize large, important U.S. industries that cannot be recognized in the other countries because of size, specialization, or organization of the industry.

Typically the level at which comparable data will be available for Canada, Mexico, and the United States is the five-digit NAICS industry; for some sectors (or subsectors or industry groups) however, the three countries agreed upon the boundaries at a higher level of detail rather than the detailed industry structure (five-digit). Agreement was reached at the sector level for construction; wholesale trade; retail trade; and public administration and at the subsector level for finance; personal and laundry services; religious, grant making, civic, and professional and similar organizations; and waste management and remediation services. For insurance and real estate, the three countries agreed on comparability at the industry group level.

Differences in the economies of the three countries or time constraints necessitated these modifications. For each of these sectors, except wholesale trade and public administration, Canada and the United States have agreed upon an industry structure and hierarchy to ensure comparability of statistics between those two countries. Canada

and the United States also have established the same national detail (six-digit) industries where possible, adopting the same codes to describe comparable industries. For this reason, the numbers of the U.S. industries may not be consecutive. In a few cases, it was necessary for the United States to use all of the numbers available to establish its six-digit detail so that the same six-digit codes do not represent comparable industries in the U.S. and Canada. In Appendix A, a "CAN" notation in the first column indicates comparability between the two countries. In Part I, Titles and Descriptions, a superscript or "CAN" at the end of an industry title indicates the same thing. A blank in the first column or no superscript indicates comparability among the three countries.

NAICS with U.S. detail will be known as NAICS United States (denoted by "US" in Appendix A and a superscript "US" at the end of the title in Part I) while Canada and Mexico will produce six-digit detail and will publish that detail as NAICS Canada and NAICS (SCIAN in Spanish) Mexico.

## **Definition of an Establishment**

NAICS is a classification system for establishments. The establishment as a statistical unit is defined as the smallest operating entity for which records provide information on the cost of resources — materials, labor, and capital — employed to produce the units of output. The output may be sold to other establishments and receipts or sales recorded, or the output may be provided without explicit charge, that is, the good or service may be "sold" within the company itself.

The establishment, in NAICS United States, is generally a single physical location, where business is conducted or where services or industrial operations are performed (for example, a factory, mill, store, hotel, movie theater, mine, farm, airline terminal, sales office, warehouse, or central administrative office). There are cases where records identify distinct and separate economic activities performed at a single physical location (e.g., shops in a hotel). These retailing activities, operated out of the same physical location as the hotel, are identified as separate establishments and classified in retail trade while the hotel is classified in accommodations. In such cases, each activity is treated as a separate establishment provided: (1) no one industry description in the classification includes such combined activities; (2) separate reports can be prepared on the number of employees, their wages and salaries, sales or receipts, and expenses; and (3) employment and output are significant for both activities.

Exceptions to the single location exist for physically dispersed operations, such as construction, transportation, and communication. For these activities the individual sites, projects, fields, networks, lines, or systems of such dispersed activities are not normally considered to be establishments. The establishment is represented by those relatively permanent main or branch offices, terminals, stations, and so forth, that are either (1) directly responsible for supervising such activities, or (2) the base from which personnel operate to carry out these activities.

Although an establishment may be identical with the enterprise (company), the two terms should not be confused. An enterprise (company) may consist of more than one establishment. Such multiunit enterprises may have establishments in more than one industry in NAICS. If such enterprises have a separate establishment primarily engaged in providing headquarters services, these establishments are classified in NAICS Sector 55, Management of Companies and Enterprises.

Although all establishments have output, they may or may not have receipts. In large enterprises it is not unusual for establishments to exist that solely serve other establishments of the same enterprise (auxiliary establishments). In such cases, these units often do not collect receipts from the establishments they serve. This type of support (captive) activity is found throughout the economy and involves goods producing activities as well as services.

In the 1987 SIC, auxiliary service establishments, defined as establishments primarily engaged in performing management or support services for other establishments of the same enterprise, were classified to industries based on the industry classification of the establishments they serviced—not the primary activity. However, captive goods producing establishments, defined as operating establishments, were classified based on what they did, not whom they served. This traditional treatment of auxiliary units implied that captive services producing establishments should be treated differently from captive goods producing units.

NAICS changes this traditional classification of auxiliary establishments. NAICS is based on the economic principle that establishments should be grouped together based on their production processes and does not distinguish between captive services and goods establishments. Those units that carry out support activities for the enterprise to which they belong are classified, to the extent feasible, according to the NAICS code related to their own activity and, if possible, to that of the enterprise they support. This means that warehouses that provide storage facilities for their

own enterprise will be classified as a warehouse and not as an automobile assembly plant (if that is the primary unit they serve).

# **Determining an Establishment's Industry Classification**

An establishment is classified to an industry when its primary activity meets the definition for that industry. Because establishments may perform more than one activity, it is necessary to determine procedures for identifying the primary activity of the establishment.

In most cases, if an establishment is engaged in more than one activity, the industry code is assigned based on the establishment's principal product or group of products produced or distributed, or services rendered. Ideally, the principal product or service should be determined by its relative share of current production costs and capital investment at the establishment. In practice, however, it is often necessary to use other variables such as revenue, shipments, or employment as proxies for measuring significance.

There are two types of combined activities that are given special attention in NAICS. They are vertical integration and joint production. These combined activities have an economic basis and occur in both goods-producing and services-producing sectors. In some cases, there are efficiencies to be gained from combining certain activities in the same establishment. Some of these combinations occur so commonly or frequently that their combination can be treated as a third activity in its own right and explicitly classified in a specific industry.

One approach to classifying these activities would be to use the primary activity rule, that is, whichever activity is largest. However, the fundamental principle of NAICS is that establishments that employ the same production process should be classified in the same industry. If the premise that the combined activities correspond to a distinct third activity is accepted, then using the primary activity rule would place establishments performing the same combination of activities in different industries, thereby violating the production principle of NAICS. A second reason for NAICS recognizing combined activities is to improve the stability of establishment classification, both over time and among the various agencies that implement the classification. An establishment should remain classified in the same industry unless its production process changes, and different agencies should code the same establishment or type of establishment in the same way. A consistent treatment of establishments with combined activities is more likely if they are classified to a single industry.

Vertical integration involves consecutive stages of fabrication or production processes in which the output of one step is the input of the next. In general, establishments will be classified based on the final process in a vertically integrated production environment, unless specifically identified as classified in another industry. For example, paper may be produced either by establishments that first produce pulp and then consume that pulp to produce paper or by those establishments producing paper from purchased pulp. NAICS specifically specifies that both of these types of paper-producing processes should be classified in 32212, Paper Mills, the industry, or the final step in paper manufacturing, rather than in NAICS 32211, Pulp Mills. In other cases, NAICS specifies that vertically integrated establishments be classified in the industry representing the first stage of the manufacturing process. For example, steel mills that make steel and also perform other activities such as producing steel castings are classified in NAICS 33111, Iron and Steel Mills and Ferroalloy Manufacturing, the first stage of the manufacturing process.

The joint production of goods or services represents the second type of combined activities. For example, automobile dealers both sell and repair autos; automotive parts dealers may both sell parts and repair automobiles; and musical instrument stores may both sell and rent instruments. In the manufacturing sector, establishments may make two different products such as women's dresses and women's suits, activities that are classified in two different NAICS United States detailed industries. In general, receipts/sales and revenue data are used as a proxy to determine primary activity for these establishments. The assumption is that the activity generating the most receipts is also the activity using the most resources and most indicative of the production process.

In some cases, however, these combined activities have been assigned to a specific NAICS industry. Most of these activities involve either the sale and repair of goods or the sale and rental of goods in the same establishment. For example, establishments that both sell automobile parts and repair automobiles are classified in NAICS 44131, Automotive Parts and Accessories Stores, and those music stores that both sell and rent musical instruments are classified in NAICS 45114, Musical Instrument and Supplies Stores. In other cases, specific industries have been identified for these combined activities, such as 44711, Gasoline Stations with Convenience Stores.

Classification rules related to the agreement to permit individual country detail at the six-digit level for NAICS sometimes results in less comparable NAICS industries at the five-digit level and above. For example in NAICS, the assignment of the industry code is at the most detailed level of the classification (the six-digit U.S. detail code), except for agriculture. That is, if the value of an establishment's production consists of 30 percent from

computers, 30 percent from computer storage devices, and 40 percent from semiconductors and related devices, it will be classified in U.S. detail industry 334413, Semiconductor and Related Device Manufacturing, that will be aggregated to NAICS 33441, Semiconductor and Other Electronic Component Manufacturing, the level at which comparable information is shown for all three countries. If the classification for the above example were at the five-digit NAICS level, that establishment would be classified in NAICS 33411, Computer and Peripheral Equipment Manufacturing. There would then be more comparable information at the NAICS level, but it would be impossible to classify this establishment to a U.S. detail six-digit industry.

In agriculture, however, NAICS coding will be at the five-digit NAICS level. This is possible because of the identification in NAICS of combination farms. Therefore, the above situation does not occur.

# **Comparison of NAICS to the International Standard Industrial Classification (ISIC)**

Recognizing the need for international comparability of economic statistics, the United Nations (UN) first adopted an International Standard Industrial Classification (ISIC) system in 1948. Revisions to the ISIC structure and codes were adopted by the UN's Statistical Commission in 1958, 1968, and 1989.<sup>2</sup>

Similar to NAICS, ISIC was designed primarily to provide classifications for grouping establishments (rather than enterprises or firms), and the primary focus for the ISIC classification system is the kind of activity in which establishments or other statistical entities are engaged. The main criteria employed in delineating divisions and groups (the two- and three-digit categories, respectively) of ISIC are: (a) the character of the goods and services produced; (b) the uses to which the goods and services are put; and (c) the inputs, the process, and the technology of production.

The third classification criterion of the ISIC is the conceptual foundation of NAICS, and thus, NAICS is aligned more closely with ISIC than was the 1987 SIC system. However, there are differences between the NAICS and ISIC classification schemes. Most important, perhaps, is the single (production process) conceptual framework of NAICS. As noted elsewhere, this is unique among industry classifications. Distinctions also were made during ISIC's development with regard to (1) select characteristics of goods and services produced; (2) the range of kinds of activity frequently carried out under the same ownership or control; (3) differences between enterprises in scale, organization of activities, capital requirements, and finance; and (4) the pattern of categories at various levels of classification in national classifications.

The ISIC groups economic activity into 17 broad Sections, 60 Divisions, 159 Groups, and 292 Classes. In the coding system, Sections are distinguished by the letters A through Q and the Divisions, Groups, and Classes are identified as the two-digit, three-digit, and four-digit groupings, respectively. NAICS United States groups economic activity into 20 sectors, 96 subsectors, 311, industry groups, 459 NAICS industries (for which there is comparability among all three countries), and 1,170 U.S. industries corresponding to the two-digit, three-digit, four-digit, and five-digit levels in the coding system. In some cases, the NAICS U.S. industry codes include a sixth-digit to identify an economic type unique to the United States, but within the general NAICS structure.

In the development of NAICS industries, the statistical agencies of the three countries strove to create industries that did not cross ISIC two-digit boundaries. A detailed concordance among NAICS United States and ISIC, Revision 3 will be conducted and the results of that concordance published on the NAICS Internet web site (http://www.census.gov/naics).

United Nations, New York, 1990.

\_

<sup>&</sup>lt;sup>2</sup> International Standard Industrial Classification of all Economic Activities, Statistical Papers, Series M., No. 4, Department of International Economic and Social Affairs, Statistical Office, United Nations, New York, 1958, International Standard Industrial Classification of all Economic Activities, Statistical Papers, Series M., No. 4, Rev. 2, Department of International Economic and Social Affairs, Statistical Office, United Nations, New York, 1968. International Standard Industrial Classification of All Economic Activities, Statistical Papers, Series M., No. 4., Rev. 3, Department of International Economic and Social Affairs, Statistical Office,

# **NAICS United States Structure**

Sector	Name	Sub- Sectors	Industry Groups	NAICS 5- Digit Industries	U.S. 6- Digit Industries	Total U.S. Industries	New Industries
11	Agriculture, Forestry, Fishing and Hunting	5	19	42	32	64	20
21	Mining	3	5	10	28	29	-
22	Utilities	1	3	6	6	10	6
23	Construction	3	14	28	-	28	3
31-33	Manufacturing	21	84	184	408	474	79
42	Wholesale Trade	2	18	69	-	69	-
44-45	Retail Trade	12	27	61	18	72	17
48-49	Transportation & Warehousing	11	29	42	25	57	28
51	Information	4	9	28	12	34	20
52	Finance & Insurance	5	11	32	15	42	23
53	Real Estate & Rental & Leasing	3	8	19	9	24	15
54	Professional, Scientific, & Technical Services	1	9	35	17	47	28
55	Management of Companies & Enterprises	1	1	1	3	3	1
56	Admin. & Support & Waste Management & Remediation Services	2	11	29	23	43	29
61	Educational Services	1	7	12	7	17	12
62	Health Care & Social Assistance	4	18	30	16	39	27
71	Arts, Entertainment, and Recreation	3	9	23	3	25	19
72	Accommodation & Food Services	2	7	11	7	15	10
81	Other Services (except Public Administration)	4	14	30	30	49	19
92	Public Admin.	8	8	29	-	29	2
	Total	96	311	721	659	1170	358

# Sector 11—Agriculture, Forestry, Fishing and Hunting

# The Sector as a Whole

The Agriculture, Forestry, Fishing and Hunting sector comprises establishments primarily engaged in growing crops, raising animals, harvesting timber, and harvesting fish and other animals from a farm, ranch, or their natural habitats.

The establishments in this sector are often described as farms, ranches, dairies, greenhouses, nurseries, orchards, or hatcheries. A farm may consist of a single tract of land or a number of separate tracts which may be held under different tenures. For example, one tract may be owned by the farm operator and another rented. It may be operated by the operator alone or with the assistance of members of the household or hired employees, or it may be operated by a partnership, corporation, or other type of organization. When a landowner has one or more tenants, renters, croppers, or managers, the land operated by each is considered a farm.

The sector distinguishes two basic activities: agricultural production and agricultural support activities. Agricultural production includes establishments performing the complete farm or ranch operation, such as farm owner-operators, tenant farm operators, and sharecroppers. Agricultural support activities include establishments that perform one or more activities associated with farm operation, such as soil preparation, planting, harvesting, and management, on a contract or fee basis.

Excluded from the Agriculture, Forestry, Hunting and Fishing sector are establishments primarily engaged in agricultural research and establishments primarily engaged in administering programs for regulating and conserving land, mineral, wildlife, and forest use. These establishments are classified in Industry 54171, Research and Development in the Physical, Engineering, and Life Sciences; and Industry 92412, Administration of Conservation Programs, respectively.

# 111 Crop Production

Industries in the Crop Production subsector grow crops mainly for food and fiber. The subsector comprises establishments, such as farms, orchards, groves, greenhouses, and nurseries, primarily engaged in growing crops, plants, vines, or trees and their seeds.

The industries in this subsector are grouped by similarity of production activity, including biological and physiological characteristics and economic requirements, the length of growing season, degree of crop rotation, extent of input specialization, labor requirements, and capital demands. The production process is typically completed when the raw product or commodity grown reaches the "farm gate" for market, that is, at the point of first sale or price determination.

Establishments are classified to the crop production subsector when crop production (i.e., value of crops for market) accounts for one-half or more of the establishment's total agricultural production. Within the subsector, establishments are classified to a specific industry when a product or industry family of products (i.e., oilseed and grain farming, vegetable and melon farming, fruit and tree nut farming) account for one-half or more of the establishment's agricultural production. Establishments with one-half or more crop production with no one product or family of products of an industry accounting for one-half of the establishment's agricultural production are treated as general combination crop farming and are classified in Industry 11199, All Other Crop Farming.

Industries in the Crop Production subsector include establishments that own, operate, and manage and those that operate and manage. Those that manage only are classified in Subsector 115, Support Activities for Agriculture and Forestry.

# 1111 Oilseed and Grain Farming

This industry group comprises establishments primarily engaged in (1) growing oilseed and/or grain crops and/or (2) producing oilseed and grain seeds. These crops have an annual life cycle and are typically grown in open fields.

## 11111 Soybean Farming

See industry description for 111110 below.

## 111110 Soybean Farming

This industry comprises establishments primarily engaged in growing soybeans and/or producing soybean seeds.

Cross-References.

Establishments engaged in growing soybeans in combination with grain(s) with the soybeans or grain(s) not accounting for one-half of the establishment's agricultural production (value of crops for market) are classified in U.S. Industry 111191, Oilseed and Grain Combination Farming.

# 11112 Oilseed (except Soybean) Farming

See industry description for 111120 below.

# 111120 Oilseed (except Soybean) Farming

This industry comprises establishments primarily engaged in growing fibrous oilseed producing plants and/or producing oilseed seeds, such as sunflower, safflower, flax, rape, canola, and sesame.

Cross-References. Establishments primarily engaged in—

- Growing soybeans—are classified in Industry 111110, Soybean Farming; and
  - Growing oilseed(s) in combination with grain(s) with no one oilseed (or family of oilseeds) or grain(s) (or family of grains) accounting for one-half of the establishment's agricultural production (value of crops for market)—are classified in U.S. Industry 111191, Oilseed and Grain Combination Farming.

## 11113 Dry Pea and Bean Farming

See industry description for 111130 below.

### 111130 Dry Pea and Bean Farming

This industry comprises establishments primarily engaged in growing dried peas, beans, and/or lentils.

Cross-References.

Establishments primarily engaged in growing fresh green beans and peas are classified in U.S. Industry 111219, Other Vegetable (except Potato) and Melon Farming.

### 11114 Wheat Farming

See industry description for 111140 below.

### 111140 Wheat Farming

This industry comprises establishments primarily engaged in growing wheat and/or producing wheat seeds.

Cross-References.

Establishments growing wheat in combination with oilseed(s) with the wheat or oilseed(s) not accounting for one-half of the establishment's agricultural production (value of crops for market) are classified in U.S. Industry 111191, Oilseed and Grain Combination Farming.

# 11115 Corn Farming

See industry description for 111150 below.

## 111150 Corn Farming

This industry comprises establishments primarily engaged in growing corn (except sweet corn) and/or producing corn seeds.

Cross-References. Establishments primarily engaged in—

- Growing sweet corn—are classified in U.S. Industry 111219, Other Vegetable (except Potato) and Melon Farming; and
- Growing corn in combination with oilseed(s) with the corn or oilseed(s) not accounting for one-half of the establishment's production (value of crops for market)—are classified in U.S. Industry 111191, Oilseed and Grain Combination Farming.

# 11116 Rice Farming

See industry description for 111160 below.

# 111160 Rice Farming

This industry comprises establishments primarily engaged in growing rice (except wild rice) and/or producing rice seeds.

Cross-References. Establishments primarily engaged in—

- Growing wild rice—are classified in U.S. Industry 111199, All Other Grain Farming; and
- Engaged in growing rice in combination with oilseed(s) with the rice or oilseed(s) not accounting for one-half of the establishment's agricultural production (value of crops for market)—are classified in U.S. Industry 111191, Oilseed and Grain Combination Farming.

## 11119 Other Grain Farming

This industry comprises establishments primarily engaged in (1) growing grain(s) and/or producing grain seeds (except wheat, corn, and rice) or (2) growing a combination of grain(s) and oilseed(s) with no one grain (or family of grains) or oilseed (or family of oilseeds) accounting for one-half of the establishment's agriculture production (value of crops for market). Combination grain(s) and oilseed(s) establishments may produce oilseed(s) and grain(s) seeds and/or grow oilseed(s) and grain(s).

*Illustrative Examples:* 

Barley farming, Milo farming, Oat farming., Oilseed and grain combination farming, Rye farming, Sorghum farming, Wild rice farming

Cross-References. Establishments primarily engaged in—

- Growing wheat—are classified in U.S. Industry 11114, Wheat Farming;
- Growing corn (except sweet corn)—are classified in U.S. Industry 11115, Corn Farming;
- Growing sweet corn—are classified in U.S. Industry 11121, Vegetable and Melon Farming; and
- Growing rice (except wild rice)—are classified in U.S. Industry 11116, Rice Farming.

# 111191 Oilseed and Grain Combination Farming US

This U.S. industry comprises establishments engaged in growing a combination of oilseed(s) and grain(s) with no one oilseed (or family of oilseeds) or grain (or family of grains) accounting for one-half of the establishment's agricultural production (value of crops for market). These establishments may produce oilseed(s) and grain(s) seeds and/or grow oilseed(s) and grain(s).

Cross-References.

Establishments engaged in growing one grain (or family of grains) or oilseed (or family of oilseeds) accounting for one-half of the establishment's agriculture production (value of crops for market) are classified in Industry Group 1111, Oilseed and Grain Farming accordingly by the prominent grain(s) or oilseed(s) grown.

#### 111199 All Other Grain Farming US

This U.S. industry comprises establishments primarily engaged in growing grains and/or producing grain(s) seeds (except wheat, corn, rice, and oilseed(s) and grain(s) combinations).

*Illustrative Examples:* 

Barley farming, Oat farming, Rye farming, Sorghum farming, Wild rice farming

Cross-References. Establishments primarily engaged in—

- Growing wheat—are classified in Industry 111140, Wheat Farming;
- Growing corn—are classified in Industry 111150, Corn Farming;
- Growing rice (except wild rice)—are classified in Industry 111160, Rice Farming;
- Growing sweet corn—are classified in U.S. Industry 111219, Other Vegetable (except Potato) and Melon Farming; and
- Growing a combination of grain(s) and oilseed(s) with no one grain (or family of grains) or oilseed (or family of oilseeds) accounting for one-half of the establishment's agricultural production (value of crops for market)—are classified in U.S. Industry 111191, Oilseed and Grain Combination Farming.

#### 1112 Vegetable and Melon Farming

This industry group comprises establishments primarily engaged in growing root and tuber crops (except sugar beets and peanuts) or edible plants and/or producing root and tuber or edible plant seeds. The crops included in this group have an annual growth cycle and are grown in open fields. Climate and cultural practices limit producing areas but often permit the growing of a combination of crops in a year.

#### 11121 Vegetable and Melon Farming

This industry comprises establishments primarily engaged in one or more of the following: (1) growing vegetable and/or melon crops; (2) producing vegetable and melon seeds; and (3) growing vegetable and/or melon bedding plants.

Cross-References. Establishments primarily engaged in—

- Growing sugar beets—are classified in Industry 11199, All Other Crop Farming;
- Growing vegetables and melons under glass or protective cover—are classified in Industry 11141, Food Crops Grown Under Cover;
- Growing dry peas and beans—are classified in Industry 11113, Dry Pea and Bean Farming;
- Growing corn (except sweet corn)—are classified in Industry 11115, Corn Farming;
- Canning, pickling, and/or drying (artificially) vegetables—are classified in Industry 31142, Fruit and Vegetable Canning, Pickling and Drying; and
- Growing fruit on trees and other fruit-bearing plants (except melons)—are classified in Industry Group 1113, Fruit and Tree Nut Farming.

#### 111211 Potato Farming CAN

This U.S. industry comprises establishments primarily engaged in growing potatoes and/or producing seed potatoes (except sweet potatoes).

Cross-References. Establishments primarily engaged in—

- Growing sweet potatoes, cassava, and yams—are classified in U.S. Industry 111219, Other Vegetable (except Potato) and Melon Farming; and
- Canning or drying potatoes—are classified in Industry 31142, Fruit and Vegetable Canning, Pickling and Drying.

#### 111219 Other Vegetable (except Potato) and Melon Farming CAN

This U.S. industry comprises establishments primarily engaged in one or more of the following: (1) growing melons and/or vegetables (except potatoes; dry peas; dry beans; field, silage, or seed corn; and sugar beets); (2) producing vegetable and/or melon seeds; and (3) growing vegetable and/or melon bedding plants.

*Illustrative Examples:* 

Carrot farming, Green bean farming, Melon farming (e.g., cantaloupe, casaba, honeydew, watermelon), Pepper farming (e.g., bell, chili, green, red, sweet peppers), Squash farming, Sweet potato farming, Tomato farming, Vegetable (except potato) and melon farming, Watermelon farming

Cross-References. Establishments primarily engaged in—

- Growing potatoes—are classified in U.S. Industry 111211, Potato Farming;
- Growing sugar beets—are classified in U.S. Industry 111991, Sugar Beet Farming;
- Growing vegetables and melons under glass or protective cover—are classified in U.S. Industry 111419, Other Food Crops Grown Under Cover;
- Growing dry peas and beans—are classified in Industry 111130, Dry Pea and Bean Farming;
- Growing corn (except sweet corn)—are classified in Industry 111150, Corn Farming;
- Canning, pickling, and/or drying (artificially) vegetables—are classified in Industry 31142, Fruit and Vegetable Canning, Pickling and Drying; and
- Growing fruit on trees and other fruit-bearing plants (except melons)—are classified in Industry Group 1113, Fruit and Tree Nut Farming.

# 1113 Fruit and Tree Nut Farming

This industry group comprises establishments primarily engaged in growing fruit and/or tree nut crops. The crops included in this industry group are generally not grown from seeds and have a perennial life cycle.

#### 11131 Orange Groves

See industry description for 111310 below.

# 111310 Orange Groves

This industry comprises establishments primarily engaged in growing oranges.

#### 11132 Citrus (except Orange) Groves

See industry description for 111320 below.

#### 111320 Citrus (except Orange) Groves

This industry comprises establishments primarily engaged in growing citrus fruits (except oranges).

*Illustrative Examples:* 

Citrus groves (except oranges), Grapefruit groves, Lemon groves, Mandarin groves, Tangelo groves, Tangerine groves

Cross-References.

Establishments primarily engaged in growing oranges are classified in Industry 111310, Orange Groves.

#### 11133 Noncitrus Fruit and Tree Nut Farming

This industry comprises establishments primarily engaged in one or more of the following: (1) growing noncitrus fruits (e.g., apples, grapes, berries, peaches); (2) growing tree nuts (e.g., pecans, almonds, pistachios); or (3) growing a combination of fruit(s) and tree nut(s) with no one fruit (or family of fruit) or family of tree nuts accounting for one-half of the establishment's agriculture production (value of crops for market).

Cross-References. Establishments primarily engaged in—

- Harvesting berries or nuts from native and noncultivated plants—are classified in Industry 11321, Forest Nurseries and Gathering of Forest Products; and
- Canning and/or drying (artificially) fruit—are classified in Industry 31142, Fruit and Vegetable Canning, Pickling and Drying.

#### 111331 Apple Orchards US

This U.S. industry comprises establishments primarily engaged in growing apples.

Cross-References.

Establishments engaged in growing apples in combination with tree nut(s) with the apples or family of tree nuts not accounting for one-half of the establishment's agriculture production (i.e., value of crops for market) are classified in U.S. Industry 111336, Fruit and Tree Nut Combination Farming.

#### 111332 Grape Vineyards US

This U.S. industry comprises establishments primarily engaged in growing grapes and/or growing grapes to sun dry into raisins.

Cross-References. Establishments primarily engaged in—

- Drying grapes artificially—are classified in U.S. Industry 311423, Dried and Dehydrated Food Manufacturing; and
- Growing grapes in combination with tree nut(s) with the grapes or family of tree nuts not accounting for one-half of the establishment's agriculture production (i.e., value of crops for market)—are classified in U.S. Industry 111336, Fruit and Tree Nut Combination Farming.

#### 111333 Strawberry Farming US

This U.S. industry comprises establishments primarily engaged in growing strawberries.

Cross-References.

Establishments engaged in growing strawberries in combination with tree nut(s) with the strawberries or family of tree nuts not accounting for one-half of the establishment's agriculture production (i.e., value of crops for market) are classified in U.S. Industry 111336, Fruit and Tree Nut Combination Farming.

#### 111334 Berry (except Strawberry) Farming US

This U.S. industry comprises establishments primarily engaged in growing berries.

*Illustrative Examples:* 

Berry (except strawberries) farming, Blackberry farming, Blueberry farming, Cranberry farming, Currant farming, Raspberry farming

Cross-References. Establishments primarily engaged in—

- Growing strawberries—are classified in U.S. Industry 111333, Strawberry Farming;
- Harvesting berries from native and noncultivated bushes or vines—are classified in Industry 113210,
   Forest Nurseries and Gathering of Forest Products; and
- Growing berries in combination with tree nut(s) with the berries or family of tree nuts not accounting for one-half of the establishment's agriculture production (i.e., value of crops for market)—are classified in U.S. Industry 111336, Fruit and Tree Nut Combination Farming.

#### 111335 Tree Nut Farming US

This U.S. industry comprises establishments primarily engaged in growing tree nuts.

*Illustrative Examples:* 

Almond farming, Filbert farming, Macadamia farming, Pecan farming, Pistachio farming, Tree nut farming Walnut farming

Cross-References. Establishments primarily engaged in—

- Growing coconut and coffee—are classified in U.S. Industry 111339, Other Noncitrus Fruit Farming; and
- Growing tree nut(s) in combination with fruit(s) with no one fruit (or family of fruit or of tree nuts) accounting for one-half of the establishment's agriculture production (i.e., value of crops for market)—are classified in U.S. Industry 111336, Fruit and Tree Nut Combination Farming.

#### 111336 Fruit and Tree Nut Combination Farming US

This U.S. industry comprises establishments primarily engaged in growing a combination of fruit(s) and tree nut(s) with no one fruit (or family of fruit) or family of tree nuts accounting for one-half of the establishment's agriculture production (i.e., value of crops for market).

Cross-References.

Establishments engaged in growing fruit(s) or the family of tree nut(s) accounting for one-half of the establishment's agriculture production (i.e., value of crops for market) are classified in Industry Group 1113, Fruit and Tree Nut Farming accordingly by the prominent fruit(s) or tree nut(s) grown.

#### 111339 Other Noncitrus Fruit Farming US

This U.S. industry comprises establishments primarily engaged in growing noncitrus fruits (except apples, grapes, berries, and fruit(s) and tree nut(s) combinations).

#### *Illustrative Examples:*

Apricot farming, Banana farming, Cherry farming, Coffee farming, Date farming, Fig farming, Noncitrus fruit farming, Peach farming, Pineapple farming, Prune farming

Cross-References. Establishments primarily engaged in—

- Growing apples—are classified in U.S. Industry 111331, Apple Orchards;
- Growing grapes including sun drying of grapes into raisins—are classified in U.S. Industry 111332, Grape Vineyards;
- Growing strawberries—are classified in U.S. Industry 111333, Strawberry Farming;
- Growing berries (except strawberries)—are classified in U.S. Industry 111334, Berry (except Strawberry) Farming;
- Drying fruit artificially—are classified in U.S. Industry 311423, Dried and Dehydrated Food Manufacturing; and
- Growing noncitrus fruit(s) in combination with tree nut(s) with no one fruit (or family of fruits) or family of tree nuts accounting for one-half of the establishment's agriculture production (i.e., value of crops for market)—are classified in U.S. Industry 111336, Fruit and Tree Nut Combination Farming.

#### 1114 Greenhouse, Nursery, and Floriculture Production

This industry group comprises establishments primarily engaged in growing crops of any kind under cover and/or growing nursery stock and flowers. "Under cover" is generally defined as greenhouses, cold frames, cloth houses, and lath houses. The crops grown are removed at various stages of maturity and have annual and perennial life cycles. The nursery stock includes short rotation woody crops that have growth cycles of 10 years or less.

#### 11141 Food Crops Grown Under Cover

This industry comprises establishments primarily engaged in growing food crops (e.g., fruits, melons, tomatoes) under glass or protective cover.

Cross-References.

Establishments primarily engaged in growing vegetable and melon bedding plants are classified in Industry 11121, Vegetable and Melon Farming.

#### 111411 Mushroom Production CAN

This U.S. industry comprises establishments primarily engaged in growing mushrooms under cover in mines underground, or in other controlled environments.

#### 111419 Other Food Crops Grown Under Cover CAN

This U.S. industry comprises establishments primarily engaged in growing food crops (except mushrooms) under glass or protective cover.

#### *Illustrative Examples:*

Alfalfa sprout farming, grown under cover, Fruit farming, grown under cover, Hydroponic crop farming, Melon farming, grown under cover, Vegetable farming, grown under cover

Cross-References.

Establishments primarily engaged in growing mushrooms under cover are classified in U.S. Industry 111411, Mushroom Production.

#### 11142 Nursery and Floriculture Production

This industry comprises establishments primarily engaged in (1) growing nursery and floriculture products (e.g., nursery stock, shrubbery, cut flowers, flower seeds, foliage plants) under cover or in open fields and/or (2) growing short rotation woody trees with a growing and harvesting cycle of 10 years or less for pulp or tree stock (e.g., cut Christmas trees, cottonwoods).

Cross-References. Establishments primarily engaged in—

- Growing vegetable and melon bedding plants—are classified in Industry 11121, Vegetable and Melon Farming;
- Operating timber tracts (i.e., growing cycle greater than 10 years)—are classified in Industry 11311, Timber Tract Operations; and
- Retailing nursery, tree stock, and floriculture products primarily purchased from others—are classified in Industry 44422, Nursery and Garden Centers.

# 111421 Nursery and Tree Production CAN

This U.S. industry comprises establishments primarily engaged in (1) growing nursery products, nursery stock, shrubbery, bulbs, fruit stock, sod, and so forth, under cover or in open fields and/or (2) growing short rotation woody trees with a growth and harvest cycle of 10 years or less for pulp or tree stock.

(Point 2 is <u>not</u> an agricultural use as provided in Chapter Tax 18.05(1)(a). Growing Christmas trees or ginseng <u>is</u> an agricultural use as provided in Chapter Tax 18.05(1)(c).)

Cross-References. Establishments primarily engaged in—

- Growing vegetable and melon bedding plants—are classified in Industry 11121, Vegetable and Melon Farming:
- Operating timber tracts (i.e., growing cycle greater than 10 years)—are classified in Industry 113110, Timber Tract Operations; and
- Retailing nursery, tree stock, and floriculture products primarily purchased from others—are classified in Industry 444220, Nursery and Garden Centers

#### 111422 Floriculture Production CAN

This U.S. industry comprises establishments primarily engaged in growing and/or producing floriculture products (e.g., cut flowers and roses, cut cultivated greens, potted flowering and foliage plants, and flower seeds) under cover and in open fields.

Cross-References.

Establishments primarily engaged in retailing floriculture products primarily purchased from others are classified in Industry 444220, Nursery and Garden Centers.

#### 1119 Other Crop Farming

This industry group comprises establishments primarily engaged in (1) growing crops (except oilseed and/or grain; vegetable and/or melon; fruit and tree nut; and greenhouse, nursery, and/or floriculture products). These establishments grow crops, such as tobacco, cotton, sugarcane, hay, sugar beets, peanuts, agave, herbs and spices, and

hay and grass seeds; or (2) growing a combination of crops (except a combination of oilseed(s) and grain(s) and a combination of fruit(s) and tree nut(s)).

#### 11191 Tobacco Farming

See industry description for 111910 below.

#### 111910 Tobacco Farming

This industry comprises establishments primarily engaged in growing tobacco.

#### 11192 Cotton Farming

See industry description for 111920 below.

#### 111920 Cotton Farming

This industry comprises establishments primarily engaged in growing cotton.

Cross-References.

Establishments primarily engaged in ginning cotton are classified in U.S. Industry 115111, Cotton Ginning.

#### 11193 Sugarcane Farming

See industry description for 111930 below.

#### 111930 Sugarcane Farming

This industry comprises establishments primarily engaged in growing sugarcane.

#### 11194 Hay Farming

See industry description for 111940 below.

#### 111940 Hay Farming

This industry comprises establishments primarily engaged in growing hay, alfalfa, clover, and/or mixed hay.

Cross-References. Establishments primarily engaged in—

- Growing grain hay—are classified in Industry Group 1111, Oilseed and Grain Farming; and
- Growing grass and hay seeds—are classified in U.S. Industry 111998, All Other Miscellaneous Crop Farming.

# 11199 All Other Crop Farming

This industry comprises establishments primarily engaged in (1) growing crops (except oilseeds and/or grains; vegetables and/or melons; fruits and/or tree nuts; greenhouse, nursery and/or floriculture products; tobacco; cotton; sugarcane; or hay) or (2) growing a combination of crops (except a combination of oilseed(s) and grain(s); and a combination of fruit(s) and tree nut(s)) with no one crop or family of crops accounting for one-half of the establishment's agricultural production (i.e., value of crops for market).

#### *Illustrative Examples:*

Agave farming, Algae farming, General combination crop farming (except oilseed and grain; vegetables and melons; fruit and nut combinations), Grass seed farming, Hay seed farming, Maple sap gathering, Peanut farming, Spice farming, Sugar beet farming, Tea farming

Cross-References. Establishments primarily engaged in—

- Growing oilseeds and/or wheat, corn, rice, or other grains—are classified in Industry Group 1111, Oilseed and Grain Farming;
- Growing vegetables and/or melons—are classified in Industry Group 1112, Vegetable and Melon Farming;
- Growing fruits and/or tree nuts—are classified in Industry Group 1113, Fruit and Tree Nut Farming;
- Growing greenhouse, nursery, and/or floriculture products—are classified in Industry Group 1114, Greenhouse, Nursery, and Floriculture Production;
- Growing tobacco—are classified in Industry 11191, Tobacco Farming;
- Growing cotton—are classified in Industry 11192, Cotton Farming;
- Growing sugarcane—are classified in Industry 11193, Sugarcane Farming; and
- Growing hay—are classified in Industry 11194, Hay Farming.

# 111991 Sugar Beet Farming US

This U.S. industry comprises establishments primarily engaged in growing sugar beets.

Cross-References.

Establishments primarily engaged in growing beets (except sugar beets) are classified in U.S. Industry 111219, Other Vegetable (except Potato) and Melon Farming.

#### 111992 Peanut Farming US

This U.S. industry comprises establishments primarily engaged in growing peanuts.

#### 111998 All Other Miscellaneous Crop Farming US

This U.S. industry comprises establishments primarily engaged in one of the following: (1) growing crops (except oilseeds and/or grains; vegetables and/or melons; fruits and/or tree nuts; greenhouse, nursery and/or floriculture products; tobacco; cotton; sugarcane; hay; sugar beets; or peanuts); (2) growing a combination of crops (except a combination of oilseed(s) and grain(s); and a combination of fruit(s) and tree nut(s)) with no one crop or family of crop(s) accounting for one-half of the establishment's agricultural production (i.e., value of crops for market); or (3) gathering tea or maple sap.

#### *Illustrative Examples:*

Agave farming, Algae farming, General combination crop farming (except oilseed and grain; vegetables and melons; fruit and tree nut combinations), Grass seed farming, Hay seed farming, Hop farming, Mint farming, Spice farming

Cross-References. Establishment primarily engaged in—

• Growing oilseeds and/or wheat, corn, rice, or other grains—are classified in Industry Group 1111, Oilseed and Grain Farming;

- Growing vegetables and/or melons—are classified in Industry Group 1112, Vegetable and Melon Farming;
- Growing fruits and/or tree nuts—are classified in Industry Group 1113, Fruit and Tree Nut Farming;
- Growing greenhouse, nursery and/or floriculture products—are classified in Industry Group 1114, Greenhouse, Nursery, and Floriculture Production;
- Growing tobacco—are classified in Industry 111910, Tobacco Farming;
- Growing cotton—are classified in Industry 111920, Cotton Farming;
- Growing sugarcane—are classified in Industry 111930, Sugarcane Farming;
- Growing hay—are classified in Industry 111940, Hay Farming;
- Growing sugar beets—are classified in U.S. Industry 111991, Sugar Beet Farming; and
- Growing peanuts—are classified in U.S. Industry 111992, Peanut Farming.

#### 112 Animal Production

Industries in the Animal Production subsector raise or fatten animals for the sale of animals or animal products. The subsector comprises establishments, such as ranches, farms, and feedlots primarily engaged in keeping, grazing, breeding, or feeding animals. These animals are kept for the products they produce or for eventual sale. The animals are generally raised in various environments, from total confinement or captivity to feeding on an open range pasture.

The industries in this subsector are grouped by important factors, such as suitable grazing or pasture land, specialized buildings, type of equipment, and the amount and types of labor required. Establishments are classified to the Animal Production subsector when animal production (i.e., value of animals for market) accounts for one-half or more of the establishment's total agricultural production. Establishments with one-half or more animal production with no one animal product or family of animal products of an industry accounting for one-half of the establishment's agricultural production are treated as combination animal farming classified to Industry 11299, All Other Animal Production.

#### 1121 Cattle Ranching and Farming

This industry group comprises establishments primarily engaged in raising cattle, milking dairy cattle, or feeding cattle for fattening.

#### 11211 Beef Cattle Ranching and Farming, including Feedlots

This industry comprises establishments primarily engaged in raising cattle (including cattle for dairy herd replacements), or feeding cattle for fattening.

Cross-References. Establishments primarily engaged in—

- Milking dairy cattle—are classified in Industry 11212, Dairy Cattle and Milk Production; and
- Operating stockyards for transportation and not buying, selling, or auctioning livestock—are classified in Industry 48899, Other Support Activities for Transportation.

# 112111 Beef Cattle Ranching and Farming US

This U.S. industry comprises establishments primarily engaged in raising cattle (including cattle for dairy herd replacements).

Cross-References.

Establishments primarily engaged in milking dairy cattle are classified in Industry 112120, Dairy Cattle and Milk Production.

#### 112112 Cattle Feedlots US

This U.S. industry comprises establishments primarily engaged in feeding cattle for fattening.

Cross-References.

Establishments primarily engaged in operating stockyards for transportation and not buying, selling, or auctioning livestock are classified in U.S. Industry 488999, All Other Support Activities for Transportation.

#### 11212 Dairy Cattle and Milk Production

See industry description for 112120 below.

#### 112120 Dairy Cattle and Milk Production

This industry comprises establishments primarily engaged in milking dairy cattle.

Cross-References. Establishment primarily engaged in—

- Raising dairy herd replacements—are classified in U.S. Industry 112111, Beef Cattle Ranching and Farming; and
- Milking goats—are classified in Industry 112420, Goat Farming.

#### 11213 Dual-Purpose Cattle Ranching and Farming

See industry description for 112130 below.

#### 112130 Dual-Purpose Cattle Ranching and Farming

This industry comprises establishments primarily engaged in raising cattle for both milking and meat production.

Cross-References. Establishments primarily engaged in—

- Milking dairy cattle—are classified in Industry 11212, Dairy Cattle and Milk Production;
- Raising cattle or feeding cattle for fattening—are classified in Industry 11211, Beef Cattle Ranching and Farming, including Feedlots; and
- Operating stockyards for transportation and not buying, selling, or auctioning livestock—are classified in U.S. Industry 48899, All Other Support Activities for Transportation.

#### 1122 Hog and Pig Farming

#### 11221 Hog and Pig Farming

See industry description for 112210 below.

#### 112210 Hog and Pig Farming

This industry comprises establishments primarily engaged in raising hogs and pigs. These establishments may include farming activities, such as breeding, farrowing, and the raising of weanling pigs, feeder pigs, or market size hogs.

Cross-References.

Establishments primarily engaged in operating stockyards for transportation and not buying, selling, or auctioning livestock are classified in U.S. Industry 488999, All Other Support Activities for Transportation.

#### 1123 Poultry and Egg Production

This industry group comprises establishments primarily engaged in breeding, hatching, and raising poultry for meat or egg production.

#### 11231 Chicken Egg Production

See industry description for 112310 below.

#### 112310 Chicken Egg Production

This industry comprises establishments primarily engaged in raising chickens for egg production. The eggs produced may be for use as table eggs or hatching eggs.

Cross-References.

Establishments primarily engaged in raising chickens for the production of meat are classified in Industry 112320, Broilers and Other Meat Type Chicken Production.

#### 11232 Broilers and Other Meat Type Chicken Production

See industry description for 112320 below.

#### 112320 Broilers and Other Meat Type Chicken Production

This industry comprises establishments primarily engaged in raising broilers, fryers, roasters, and other meat type chickens.

Cross-References.

Establishments primarily engaged in raising chickens for egg production are classified in Industry 112310, Chicken Egg Production.

#### 11233 Turkey Production

See industry description for 112330 below.

#### 112330 Turkey Production

This industry comprises establishments primarily engaged in raising turkeys for meat or egg production.

#### 11234 Poultry Hatcheries

See industry description for 112340 below.

#### 112340 Poultry Hatcheries

This industry comprises establishments primarily engaged in hatching poultry of any kind.

#### **11239 Other Poultry Production**

See industry description for 112390 below.

#### 112390 Other Poultry Production

This industry comprises establishments primarily engaged in raising poultry (except chickens for meat or egg production and turkeys).

Illustrative Examples:

Duck production, Emu production, Geese production, Ostrich production, Pheasant production, Quail production

Cross-References. Establishments primarily engaged in—

- Raising aviary birds, such as parakeets, canaries, and love birds,—are classified in Industry 112990, All Other Animal Production;
- Raising chickens for egg production—are classified in Industry 112310, Chicken Egg Production;
- Raising broilers and other meat type chickens—are classified in Industry 112320, Broilers and Other Meat Type Chicken Production;
- Raising turkeys—are classified in Industry 112330, Turkey Production; and
- Raising swans, peacocks, flamingos or other "adornment birds"—are classified in Industry 112990, All Other Animal Production.

#### 1124 Sheep and Goat Farming

This industry group comprises establishments primarily engaged in raising sheep, lambs, and goats, or feeding lambs for fattening.

#### 11241 Sheep Farming

See industry description for 112410 below.

# 112410 Sheep Farming

This industry comprises establishments primarily engaged in raising sheep and lambs, or feeding lambs for fattening. The sheep or lambs may be raised for sale or wool production.

Cross-References.

Establishments primarily engaged in operating stockyards for transportation and not buying, selling, or auctioning livestock are classified in U.S. Industry 488999, All Other Support Activities for Transportation.

#### 11242 Goat Farming

See industry description for 112420 below.

#### 112420 Goat Farming

This industry comprises establishments primarily engaged in raising goats.

#### 1125 Animal Aquaculture

#### 11251 Animal Aquaculture

This industry comprises establishments primarily engaged in the farm raising of finfish, shellfish, or any other kind of animal aquaculture. These establishments use some form of intervention in the rearing process to enhance production, such as holding in captivity, regular stocking, feeding, and protecting from predators. *Cross-References*.

Establishments primarily engaged in the catching or taking of fish and other aquatic animals from their natural habitat are classified in Industry 11411, Fishing.

#### 112511 Finfish Farming and Fish Hatcheries US

This U.S. industry comprises establishments primarily engaged in (1) farm raising finfish (e.g., catfish, trout, goldfish, tropical fish, minnows) and/or (2) hatching fish of any kind.

Cross-References.

Establishments primarily engaged in the catching or taking of finfish from their natural habitat are classified in U.S. Industry 114111, Finfish Fishing.

#### 112512 Shellfish Farming US

This U.S. industry comprises establishments primarily engaged in farm raising shellfish (e.g., crayfish, shrimp, oysters, clams, mollusks).

Cross-References.

Establishments primarily engaged in the catching or taking of shellfish from their natural habitat are classified in U.S. Industry 114112, Shellfish Fishing.

#### 112519 Other Animal Aquaculture US

This U.S. industry comprises establishments primarily engaged in farm raising animal aquaculture (except finfish and shellfish). Alligator, frog, or turtle production is included in this industry. *Cross-References*. Establishments primarily engaged in—

- Miscellaneous fishing activities, such as catching or taking of terrapins, turtles, and frogs in their natural habitat,—are classified in U.S. Industry 114119, Other Marine Fishing;
- Farm raising finfish—are classified in U.S. Industry 112511, Finfish Farming and Fish Hatcheries; and
- Farm raising shellfish—are classified in U.S. Industry 112512, Shellfish Farming.

#### 1129 Other Animal Production

This industry group comprises establishments primarily engaged in raising animals and insects (except cattle, hogs and pigs, poultry, sheep and goats, animal aquaculture) for sale or product production. These establishments are primarily engaged in raising one of the following: bees, horses and other equines, rabbits and other fur-bearing animals, and so forth, and producing products, such as honey and other bee products. Establishments primarily engaged in raising a combination of animals with no one animal or family of animals accounting for one-half of the establishment's agricultural production (i.e., value of animals for market) are included in this industry group.

#### 11291 Apiculture

See industry description for 112910 below.

#### 112910 Apiculture

This industry comprises establishments primarily engaged in raising bees. These establishments may collect and gather honey; and/or sell queen bees, packages of bees, royal jelly, bees' wax, propolis, venom, and/or other bee products.

#### 11292 Horses and Other Equine Production

See industry description for 112920 below.

#### 112920 Horses and Other Equine Production

This industry comprises establishments primarily engaged in raising horses, mules, donkeys, and other equines.

#### Cross-References.

- Establishments primarily engaged in equine boarding are classified in Industry 115210, Support Activities for Animal Production; and
- Equine owners entering horses in racing or other spectator sporting events are classified in U.S. Industry 711219, Other Spectator Sports.

#### 11293 Fur-Bearing Animal and Rabbit Production

See industry description for 112930 below.

#### 112930 Fur-Bearing Animal and Rabbit Production

This industry comprises establishments primarily engaged in raising fur-bearing animals including rabbits. These animals may be raised for sale or for their pelt production.

Cross-References.

Establishments primarily engaged in the trapping or hunting of wild fur-bearing animals are classified in Industry 114210, Hunting and Trapping.

#### 11299 All Other Animal Production

See industry description for 112990 below.

#### 112990 All Other Animal Production

This industry comprises establishments primarily engaged in: (1) raising animals (except cattle, hogs and pigs, poultry, sheep and goats, animal aquaculture, apiculture, horses and other equines; and fur-bearing animals including rabbits) or (2) raising a combination of animals, with no one animal or family of animals accounting for one-half of the establishment's agricultural production (i.e., value of animals for market) are included in this industry.

#### *Illustrative Examples:*

Bird production (e.g., canaries, parakeets, parrots), Combination animal farming (except dairy, poultry), Companion animals production (e.g., cats, dogs), Deer production, Laboratory animal production (e.g., rats, mice, guinea pigs), Llama production, Worm production

Cross-References. Establishments primarily engaged in—

- Raising cattle, dairy cattle or feeding cattle for fattening—are classified in Industry Group 1121, Cattle Ranching and Farming;
- Raising hogs and pigs—are classified in Industry Group 1122, Hog and Pig Farming;
- Raising poultry and raising poultry for egg production—are classified in Industry Group 1123, Poultry and Egg Production;
- Raising sheep and goats—are classified in Industry Group 1124, Sheep and Goat Farming;
- Raising animal aquaculture—are classified in Industry Group 1125, Animal Aquaculture;
- Raising bees—are classified in Industry 112910, Apiculture;
- Raising horses and other equines—are classified in Industry 112920, Horses and Other Equine Production; and
- Raising fur-bearing animals including rabbits—are classified in Industry 112930, Fur-Bearing Animals and Rabbit Production.

# **Appendix 11-B**

# Calculating Use-Value Guidelines for Agricultural Land Assessment

Beginning in 1998, the assessed value of farmland for property tax purposes in Wisconsin is based on the productive capacity of the land. Use-values are determined using an income approach to value. Net income generated from farming the land is capitalized to estimate a value-in-use. The basic valuation model is:

#### Value = Income / Rate

Subtracting expenses from gross income determines the net income that the land is capable of generating. Income is related to the productive capability of the soil. The capitalization rate reflects the risks involved in the agricultural investment, which includes the cost of money, the expected rate-of-return, and the municipal effective tax rate.

Chapter Tax 18, which specifies the use-value calculation, has been revised to estimate rental income based upon the income an agricultural landowner receives from a crop-share lease. The revisions are effective for the 2009 assessment year. Under a crop-share lease, landowners and farm operators share the cost and income from growing a crop. In agreement with the agricultural industry standards for crop-share leases, gross income and direct operational costs are equally distributed between the landowner and farm operator. Property taxes are incurred by the landowner and labor and machinery costs are incurred by the farm operator. These specifications, which determine landowner net income, are discussed in further detail below.

This appendix describes how the full use-value of Wisconsin farmland was estimated for 2009 under the provisions of a crop-share lease. It explains the methodology and identifies the sources of the data. The Town of Christiana, located in southeast Dane County, is used as an example municipality.

#### Steps in the Process

#### Determine the Estimated Average Gross Income/Acre For Each County

- 1. Calculate the Five Year Average Base Corn Yield/Acre
- 2. Calculate the Five Year Average Corn Price Received by Farmers in Wisconsin (\$/bu)
- 3. Calculate the Average County Gross Income per Acre Under a Crop-Share Lease (\$/ac) *Yield/Acre x Price/Bushel = Gross Income/Acre*

#### **Determine the Estimated Average Net Income/Acre For Each County**

4. Calculate the Landowner's Net Income per Acre Under a Crop-Share Lease (\$/ac)

Subtract Return to Management and Cost of Production from Gross Income

#### **Determine the Capitalization Rate**

5. Determine the Capitalization Rate Capitalization Rate = Municipal Tax Rate + 5 Year Average Ag Loan Rate or 11%, whichever is greater

#### **Estimate Use-Value**

- 6. Calculate the Return for Grade 2 and Grade 3 Land in the Municipality
- 7. Calculate the Return for Pasture Land in the Municipality
- 8. Determine Preliminary Use-Values (\$/ac)
  Net Income/Cap Rate = Use Value/Acre
- 9. Determine the statewide use-value percentage change.

  Calculate the Annual Statewide Percentage Change in the Agricultural Use-Values.

  Calculate the Annual Statewide Percentage Change in Equalized Values.
- 10. Determine Final 2006 Use-Values

# **Determine the Estimated Average Gross Income/Acre For Each County**

The use-value law requires that the value of agricultural land be determined by the income that is or could be generated from its rental for agricultural use. The economic rent of agricultural land is related to the productivity of the soil. Many factors influence crop yields including weather conditions, technological change, and local soil conditions. With equivalent effort, productive soils will generally produce greater yields per acre than poor soils. Productive lands are generally more profitable and more valuable commanding higher rents in the agricultural marketplace.

County corn yields reported by the Wisconsin Agricultural Statistics Service are the chosen measure of productivity for estimating an average gross income/acre. Annual county corn yields reflect variability in weather, changes in technology, and the prevalent soil conditions in each county. Reliable corn yield data is only available at the county level. Therefore, the calculation of a *county* average gross income/acre is the base value in the model

#### 1) Calculate the Five-Year Average Base Corn Yield/Acre

The Wisconsin Agricultural Statistics Service (WASS) of the Wisconsin Department of Agriculture, Trade, and Consumer Protection collects data on Wisconsin crop production. WASS annually reports the acres of corn planted and harvested and the bushels of corn produced in each county in the state<sup>1</sup>. WASS aggregates Wisconsin's counties into nine agricultural statistical districts (see Attachment A). In any given year, some northern counties may not have yield figures published due to a low number of planted acres. In such cases, data from a county near the subject county will serve as a proxy. The tabulated average is adjusted by the relationship between the subject county and the substituted county. This relationship is established through the measurement of the difference between the subject county and the substitute when data was available for the subject county in the past. The yield function for Douglas County is:

```
Y(D) = 5.2629 + 0.8038*(Sawyer County Yield)
```

The value of 5.2629 is the intercept term and the slope coefficient is 0.8038. The slope coefficient implies the yield for Douglas County changes 0.8038 bushels for each change of 1 bushel in the yield for Sawyer County. Table 1 provides the linear yield equations for counties without yield data.

**Table 1 Counties Without Corn Yield Data** 

Counties Without Data	Replacement County	Linear Yield Equations
Ashland County	Price County	Y = 18.3696 + 0.7292 (Price County Yield)
Bayfield County	Sawyer County	Y = 26.7056 + 0.7033 (Sawyer County Yield)
Douglas County	Sawyer County	Y = 5.2629 + 0.8038 (Sawyer County Yield)
Florence County	Langlade County	Y = 28.1449 + 0.5812 (Langlade County Yield)
Forest County	Langlade County	Y = -5.6450 + 1.0088 (Langlade County Yield)
Iron County	Price County	Y = 0.2958 + 0.9233 (Price County Yield)
Oneida County	Langlade County	Y = 34.9032 + 0.5326 (Langlade County)
Vilas County	Langlade County	Y = 12.4664 + 0.7170 (Langlade County)

Figure 1 shows Dane County's reported corn yield for the last five years and the five-year moving average. The calculated average yield for Dane County is 144 bushels per acre (rounded to the nearest whole bushel).

Figure 1 Calculation of 5-Year Average Corn Yield (Dane County)

<u>Year</u>	Yield (bu/ac)
2001	146
2002	135
2003	135
2004	163
2005	<u>161</u>
5-Year Average	<u>148</u>

11-B-2 REVISED 11/08

<sup>&</sup>lt;sup>1</sup> CORN FOR GRAIN: Acreage, Yield, and Production, By Counties, Wisconsin (WASS)

#### 2) Calculate the Five-Year Average Corn Price Received by Farmers in Wisconsin

The five-year moving average corn price per bushel is calculated on a 60-month basis. Use of a 60-month average price incorporates monthly market price fluctuations resulting in a smoother year-to-year average price than five annual averages or five single-month prices. The price of corn, like other commodities, may exhibit volatility within any particular year. A 60-month average (five years) will dampen the effect of unusual monthly price changes within a year, yet preserve the general price trend within the five-year moving average period. The United States Department of Agriculture's National Agricultural Statistics Service (NASS) reports monthly corn prices for Wisconsin (see Figure 2).

Figure 2 Prices Received by Farmers, by Year, by Month (Wisconsin Corn for Grain, 2002-2006)

	YEAR			JAN	FEB	MARCH	APRIL	MAY	JUNE	JULY	AUG	SEPT	ОСТ	NOV	DEC
CORN	2002	WI	55	1.86	1.99	1.84	1.88	1.85	1.98	2.08	2.29	2.41	2.21	2.19	2.18
CORN	2003	WI	55	2.19	2.20	2.22	2.29	2.35	2.25	2.18	2.15	2.17	2.09	2.11	2.23
CORN	2004	WI	55	2.31	2.52	2.72	2.80	2.79	2.78	2.59	2.34	2.29	2.25	2.19	2.11
CORN	2005	WI	55	2.15	2.06	2.11	2.20	2.11	2.12	2.17	2.01	1.95	1.84	1.74	1.85
CORN	2006	WI	55	1.94	1.96	1.94	2.02	2.08	2.05	2.11	2.06	2.09	2.45	2.80	2.86

60 Month Average = 2.19

#### 3) Calculate the Average County Gross Income per Acre for a Landowner's Crop-Share Lease

The average gross income per acre (GI) is calculated for agricultural land within each county. Corn yield data from WASS does not include production information by tillable soil grade. The model assumes that corn is only grown on the best soils, namely Grade 1. Once a value for Grade 1 soil is estimated, the estimated values for other soil grades will be determined from the relationship between the productivity ratings<sup>2</sup> of each grade across the state. Figure 3 is an example of the gross income calculation for Grade 1 land in Dane County. Based on reported statistical data over the five-year period from **2002 Through 2006** the average corn yield per acre of land in Dane County was **153** bushels (Y). The five-year average income received by a landowner under a crop-share lease, where income and direct operating costs are equally shared between the landowner and farm operator, is \$2.19 ÷ 2, or \$1.095 per bushel (P). As illustrated in Figure 3, a yield of **153** bushels generates a landowner an average gross income of \$167.54 per acre.

**Figure 3 Gross Income Formula** 

$$GI = Y_{5-Year} \times P_{5-Year}$$
  
 $GI = 153$  bu/acre  $\times \$1.09$  /bu  $= \$167.54$  /acre

# Determine the Estimated Average Net Income per Acre for Each County

#### 4) Calculate the Landowner's Net Income per Acre Under a Crop-Share Lease

Once gross income per acre is calculated, production and management expenses must be subtracted. The US Department of Agriculture publishes cost data for corn production. The five-year average cost of production is estimated to be \$287.18 per acre. The cost of production per acre is not constant across all soils and counties. Costs will vary depending upon the yield expected given local soil and weather conditions (factors in productivity). Therefore, we calculate a unit cost (cost per bushel) by dividing the average cost per acre by the

11-B-3 REVISED 11/08

<sup>&</sup>lt;sup>2</sup> Land Capability and Yields Per Acre of Crops and Pasture from USDA/NRCS county soil surveys.

average yield per acre. The unit cost per bushel is derived from five-year averages for the Northern Crescent Region. The five-year average corn yield for the Northern Crescent Region (2002-2006) is 135 bushels per acre. The five-year average direct production costs for corn is \$122.03/acre, which includes the cost of seed, fertilizer, soil conditioners, manure, chemicals, custom operations, other variable cash expenses, and interest on operating capital. The unit cost of production per bushel is  $$122.03 \div 135$ , or \$0.90 per bushel. The amount incurred by a landowner under a crop-share lease agreement, where income and direct operating costs are equally shared between the landowner and farm operator, is  $$0.90 \div 2$ , or \$0.45 per bushel.

The per acre cost of production for Dane County is \$0.45 x 153 bu/acre, (5yr ave of corn 2002-2006) or \$68.85/acre. A management expense of 7.5 percent is deducted from gross income. The management expense accounts for administrative and land maintenance expenses that are incurred by the landowner. Land maintenance expenses will typically include weed eradication, laser leveling, irrigation ditch construction, and any other costs of maintaining or improving the agricultural productivity of the land. The management expense (M) is \$12.50/acre. Figure 4 shows that the average net operating income (NOI) is calculated at \$86.19 by subtracting the cost of production and management expense from gross income. Because the purpose of the calculation is property assessment, property taxes are realized in the capitalization rate and not as an expense.

Figure 4 Net Income per Acre

$$NOI = GI - OE - ME$$
  
 $NOI = \$167.54 - \$68.85 - \$12.50 = \$86.19$ 

# **Determine the Capitalization Rate**

#### 5) Determine the Capitalization Rate

Now that net operating income has been determined, a capitalization rate is constructed. The capitalization rate is the sum of an agricultural loan interest rate and the effective full value tax rate, or 11 percent, whichever is greater. The administrative rule<sup>3</sup> for the assessment of agricultural property specifies the interest rate component as the five-year average of the effective 1-year adjustable rate mortgage interest rate for medium-sized agricultural loans. The rate is set as of January 1 of the five years prior to the assessment year. The rates are derived from a survey of each federal land credit associations (FLCA) and each agricultural credit association (ACA) in Wisconsin. For example, the current five-year interest rate history in Wisconsin is shown in Figure 5.

Figure 5 Agricultural Interest Rates

Interest Rate on	January 1 <sup>4</sup>
2004	4.64%
2005	6.15%
2006	7.64%
2007	8.18
2008	6.42
5-Year Average =	<u>6.60%</u>

The second component of the capitalization rate is specified as the effective full value tax rate. This is the net full value tax rate of each municipality for the property tax levied two years prior to the assessment year (the most recent data). The 2008 effective tax rate for the Town of Christiana in Dane County was 0.01477 or 1.477 percent. The overall capitalization rate (OCR) is the sum of the agricultural loan interest rate and the effective full value tax rate, or 11 percent, whichever is greater. As shown in Figure 6, the calculated rate for 2008 is 8.077 percent and lower than 11 percent. The actual capitalization rate for 2009 is 11 percent.

11-B-4 REVISED 11/08

\_

<sup>&</sup>lt;sup>3</sup> Chapter Tax 18.07 - Use-Value

The statutory assessment date is January 1. The Interest rate is determined on the first business day of the new year.

Figure 6 Capitalization Rate Construction

#### Overall Capitalization Rate for 2009, Town of Christiana, Dane County

Agricultural Loan Interest Rate:	<b>6.600</b> %
Effective Full Value Tax Rate:	<u>1.477%</u>
Calculated Rate =	<u>8.077%</u>

Actual Rate =	<u>11.00</u>
	<u>%</u>

# **Estimate Use-Value**

The traditional capitalization formula used to convert income into value is:

#### Value = Income / Rate

The first step in the process was to determine the estimated income that farmland is capable of generating from agricultural use. As it is used here, income from farming is synonymous with "rent." The model estimates the net return to the land from farming, or economic rent. The economic rent, sometimes referred to as market rent, is the rental income that a property would most probably command in the open market. Net return to the land is the amount a lessee could pay in rent and still be compensated for their work effort after expenses. Economic rent, in economic terms, refers to the "rent" payments landowners received for the services of their land. Gross income is the amount of money that the land can generate before expenses. Net income, or net return to the land, is derived from gross income. The estimated average county gross income for this process is the product of the five-year average corn price (per bushel) times the county five-year average corn yield.

#### 6) Calculate the Return for Grades 2 and Grade 3 Land in the Municipality

The Wisconsin Agricultural Statistics Service's nine agricultural districts are grouped into 3 latitudinal "tiers," North, Central and South. The use-value of grades 2 and 3 are determined by the relationships between the average soil productivity for each grade of soil within each agricultural tier. Soil productivity ratios (PR) are established by dividing the average grade 1 productivity by the average grade 2 productivity and the average grade 2 productivity by the average grade 3 productivity in each tier. The productivity ratios for Dane County by grade are shown in Figure 7.

Figure 7 Soil Productivity Ratios (PR)

Dane County - Southern Tier				
Average Productivity = Productivity Ratio 1:2 = Productivity Ratio 2:3 =	<u>Grade 1</u> 153	Grade 2 125 1.1854	Grade 3 94 1.3734	

Once the productivity relationships have been determined, the 5-year average corn yield (grade 1) in any county can be extended to impute corn yields for grades 2 and 3. Imputed corn yields on grade 2 and 3 lands are substituted into the equation from Figure 3 to derive the estimated gross income from each soil grade. Net income for each grade is calculated following the formula in Figure 4 Figure 8 summarizes these calculations for the Town of Christiana in Dane County.

Figure 8 Return Calculation for Grades 1, 2, & 3

Town of Christiana - Dane County - Southern Tier						
	Grade 1	Grade 2	Grade 3			
5-Year Average Corn Yield (Y <sub>5-Year</sub> )	153					
Productivity Ratio (PR)		1.1854	1.3734			
Imputed Yield (Y)		129	94			
5-Year Average Corn Price (P <sub>5-Year</sub> )	\$ 1.09	\$ 1.09	\$ 1.09			
Gross Income/Acre (GI)	\$167.54	\$141.26	\$102.93			
Management Expense (ME)	(\$12.57)	(\$10.59)	(\$7.72)			
Production Cost (OE)	(\$81.09)	(\$68.37)	(\$49.82)			
Net Return/Acre	\$ 73.88	\$ 62.29	\$ 45.39			

#### 7) Calculate the Return for Pasture Land in the Municipality

Data on Wisconsin cropland and pasture rents have been analyzed and a relationship between average cropland rents and average pasture rents established. The rent data indicate that typical pasture rents at approximately 30% of an area's prevailing average cropland rent. This statistical relationship can be extended through the use-value model. The average cropland rent for each county is estimated as the simple average of the net returns to grades 1, 2 and 3 land. Following the cropland/pasture relationship, the average pasture rent is 30% of average net return to land across all three grades of cropland. Figure 9 shows the pasture value calculation for the Town of Christiana.

Figure 9 Pasture Return for T. of Christiana

\$ 73.88
\$ 62.29
\$ 45.39
\$ 60.52
\$ 18.16

#### 8) Determine Preliminary Use-Values (\$/ac)

The model assumes that corn is primarily grown on the best soils (Grade 1). Therefore, the previously calculated net income per acre of \$73.88 capitalized by the rate of 0.110 results in an estimated use-value for Grade 1 land in the Town of Christiana of \$672 per acre.

Figure 10 Grade 1 Use-Value Calculation

$$NOI / OCR = UV_{Grade 1}$$
  
\$73.88 / 0.11 = \$671.64  
or \$672.00 / acre

The returns calculated for Grade 2, Grade 3, and Pasture are capitalized in Figure 11.

Figure 11 Use-Value

	Grade 1	Grade 2	Grade 3	Pasture
Return	\$73.88	\$62.29	\$45.39	\$18.16
Capitalization Rate	0.11	0.11	0.11	0.11
Use Value	\$671.64	\$566	\$412.64	\$165.10
Rounded	\$672/acre	\$566/acre	\$413/acre	\$165/acre

#### 9) Determine the Statewide Use-Value Percentage Change

As specified in Tax 18.07, annual changes in the use-value guidelines for agricultural land assessment shall be limited to the annual statewide change in equalized values less the value of agricultural land and new construction. Figure 12 provides the statewide change from 2008 to 2009 of the calculated use-value guidelines.

Figure 12 Annual Statewide Percentage Change in Agricultural Use-Values

2009 Assessment Year 2008 Assessment Year	State Ave Grade 1 \$240acre \$237acre	State Ave Grade 2 \$203/acre \$200/acre	State Ave Grade 3 \$152/acre \$150/acre	State Ave Pasture \$59/acre \$59/acre
Amount of Change	\$3/acre	\$3/acre	\$2/acre	\$0/acre
Percent Change	<u>1.2%</u>	<u>1.5%</u>	<u><b>2.0%</b></u>	<u><b>0.0%</b></u>

Figure 13 provides the statewide change from **2007 to 2008** of the equalized values less the value of agricultural land and new construction. The percentage change in the use-value guidelines for agricultural land assessment from **the 2007 assessment year to the 2008 assessment** year is **1.369** percent.

Figure 13 Annual Statewide Percentage Change in Equalized Values

Equalized Value Less Net New Construction*	2007 \$497,920,348,700 N/A	2008 \$514,393,963,700 \$9,611,583,650			
Less Agricultural Land Total	(\$2,208,640,500) \$495,711,708,200	(\$2,280,590,300) \$502,501,789,750			
Amount of Change \$6,790,081,550					
Percentage Change 1.369%					
*Net new construction equals the amount of new construction less all building demolitions and destructions.					

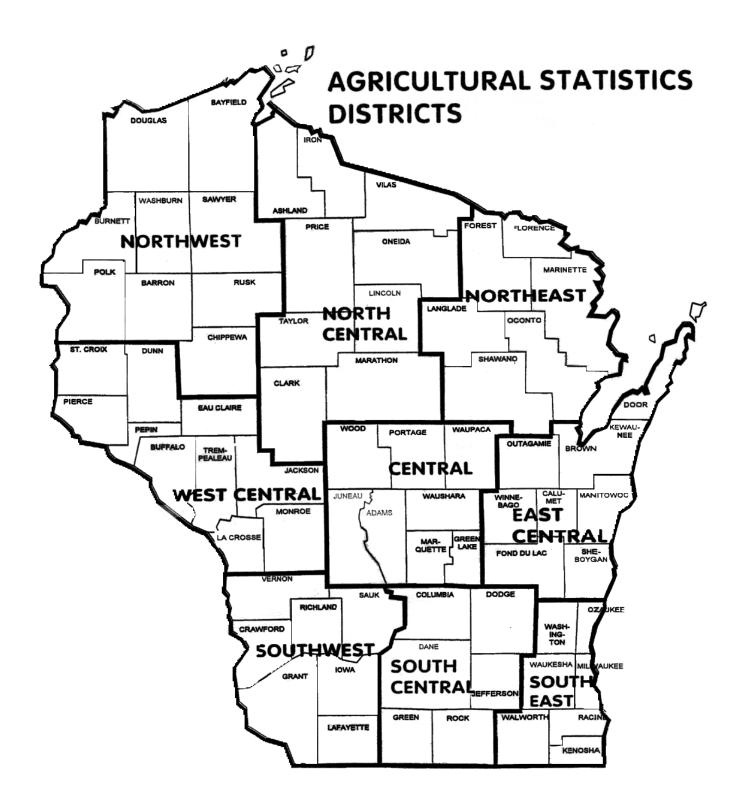
# 10) Determine Final 2009 Use-Values

Figure 14 provides the 2009 use-value guidelines for the Town of Christiana, which are increased by **1.369%** to produce the 2009 guidelines.

Figure 14 Town of Christiana, Dane County, Final 2006 Use-Values

2008 Use-Value	<b>Grade 1</b> \$314.13	<b>Grade 2</b> \$265.10	<b>Grade 3</b> \$199.64	<b>Pasture</b> \$77.19
Amount of Change at 1.369 % 2009 Use-Value	\$4.30 \$318.43	\$3.63 \$268.73	\$2.73 \$202.37	\$1.06 \$78.25
Rounded	\$318/acre	\$269/acre	\$202/acre	\$78/acre

#### Attachment A



# Attachment B Sources of Data

#### UNITED STATES DEPARTMENT OF AGRICULTURE - Corn Price, Corn Yield

**National Agricultural Statistics Service** 

Room 5829

1400 Independence Avenue, SW

Washington D.C. 20250

(202) 727-2707

NASS Hotline: 1-(800)-727-9540

Internet: http://www.nass.usda.gov/About NASS/index.asp

#### **Economic Research Service -** Corn Cost of Production

1800 M St., NW

Washington, DC 20036-5831

(202) 219-0515

Internet: http://www.ers.usda.gov/

#### USDA Economics and Statistics System at Mann Library, Cornell University.

USDA Data Available On-line

Internet: http://usda.mannlib.cornell.edu/MannUsda/homepage.do

#### WISCONSIN DEPARTMENT OF AGRICULTURE, TRADE, AND CONSUMER PROTECTION

Wisconsin Agricultural Statistics Service - Corn Price, Corn Yield

P.O. Box 8934

Madison, WI 53708-8934

(608) 224-4848

Contact: Robert J. Battaglia, State Statistician

Internet: http://www.nass.usda.gov/wi/

#### WISCONSIN DEPARTMENT OF REVENUE - Capitalization Rate Components

**Division of State and Local Finance** 

**Bureau of Assessment Practices -** Agricultural Loan Rate

P.O. Box 8971

Madison, WI 53708-8971 Contact: Mark Paulat (608) 266-2317

#### Local Government Services Section- Municipal Property Tax Rate

P.O. Box 8971

Madison, WI 53708-8971 Contact: Stan Hook

(608) 261-5360

Internet: <a href="http://www.revenue.wi.gov/">http://www.revenue.wi.gov/</a>

11-B-10 REVISED 11/08

# Attachment C Farmland Advisory Council Members

Richard G. Chandler Chair, Secretary of Revenue

Herb Tauchen Farmer

Carl Axness Agricultural Lender

Bruce Jones Agricultural Economist - UW System

Tim Hanna Mayor - City of Appleton

Linda Bochert Environmental Expert

Vacant Non-Agricultural Business Person

Steven Hintz Professor of Urban Studies

Vacant Agribusiness Person

Melvin Raatz Assessor

11-B-11 REVISED 01/11

#### **Appendix 11-C**

#### **Use Conversion Charge**

In 1996 the Wisconsin Legislature provided for the assessment of Agricultural Land based on its "Use", rather than its "Market", value. The goal is to keep land in agricultural use by reducing the tax burden. A penalty was created, sec. 74.48, for converting agricultural land to another use. Effective January 1, 2003, Wisconsin Act 109 repealed sec. 74.48 and created sec. 74.485. Similar to the previous penalty, Act 109 penalized owners of agricultural land that has been valued under sec. 70.32(2r) who change its use such that it is no longer classified and valued as agricultural land. Land changing from an agricultural use (Class 4) to Undeveloped (class 5), Agricultural Forest (class 5m), Forest (class 6), or Other (class 7) is not subject to penalty. In 2007, Wisconsin Act 210 modified the language of sec. 74.485, so that what was previously referred to as a 'penalty' is now called a 'conversion charge'. The statutory language follows.

**74.485** Charge for converting agricultural land. (1) DEFINITION. In this section, "agricultural land" has the meaning given in s. 70.32 (2) (c) 1g.

- (2) CONVERSION CHARGE. Except as provided in sub. (4), a person who owns land that has been assessed as agricultural land under s. 70.32 (2r) and who converts the land's use so that the land is not eligible to be assessed as agricultural land under s. 70.32 (2r), as determined by the assessor of the taxation district in which the land is located, shall pay a conversion charge to the county in which the land is located in an amount, calculated by the county treasurer, that is equal to the number of acres converted multiplied by the amount of the difference between the average fair market value of an acre of agricultural land sold in the county in the year before the year that the person converts the land, as determined under sub. (3), and the average equalized value of an acre of agricultural land in the county in the year before the year that the person converts the land, as determined under sub. (3), multiplied by the following:
  - (a) Five percent, if the converted land is more than 30 acres.
  - (b) Seven and one-half percent, if the converted land is 30 acres or less but at least 10 acres.
  - (c) Ten percent, if the converted land is less than 10 acres.
- (3) VALUE DETERMINATION. Annually, the department of revenue shall determine the average equalized value of an acre of agricultural land in each county in the previous year, as provided under s. 70.57, and the average fair market value of an acre of agricultural land sold in each county in the previous year based on the sales in each county in the previous year of parcels of agricultural land that are 38 acres or more to buyers who intend to use the land as agricultural land.
- (4) EXCEPTIONS AND DEFERRAL. (a) A person who owns land that has been assessed as agricultural land under s. 70.32 (2r) and who converts the land's use so that the land is not eligible to be assessed as agricultural land under s. 70.32 (2r) is not subject to a conversion charge under sub. (2) if the converted land may be assessed as undeveloped under s. 70.32 (2) (a) 5., as agricultural forest under s. 70.32 (2) (a) 5m., as productive forest land under s. 70.32 (2) (a) 6., or as other under s. 70.32 (2) (a) 7. or if the amount of the conversion charge determined under sub. (2) represents less than \$25 for each acre of converted land.
- (b) If a person owes a conversion charge under sub. (2), the treasurer of the county in which the person's land is located may defer payment of the conversion charge to the succeeding taxable year if the person demonstrates to the assessor of the taxation district in which the land is located that the person's land will be used as agricultural land in the succeeding taxable year. A person who receives a deferral under this paragraph is not subject to the conversion charge under sub. (2) related to the deferral, if the person's land is used as agricultural land in the succeeding taxable year. If the land of a person who receives a deferral under this paragraph is not used as agricultural land in the succeeding taxable year, the person shall pay the conversion charge with interest at the rate of 1% a month, or fraction of a month, from the date that the treasurer granted a deferral to the date that the conversion charge is paid.

11-C-1 R. EFF 1/09

- (5) PAYMENT. Except as provided in sub. (4), a person who owes a conversion charge under sub. (2) shall pay the conversion charge to the county in which the person's land related to the conversion charge is located no later than 30 days after the date that the conversion charge is assessed. A conversion charge that is not paid on the date it is due is considered delinquent and shall be paid with interest at the rate of 1% a month, or fraction of a month, from the date that the conversion charge is assessed to the date that the conversion charge is paid. The county shall collect an unpaid conversion charge as a special charge against the land related to the conversion charge.
- (6) DISTRIBUTION. A county that collects a conversion charge under this section shall distribute 50% of the amount of the conversion charge to the taxation district in which the land related to the conversion charge is located. If the land related to the conversion charge is located in 2 or more taxation districts, the county shall distribute 50% of the amount of the conversion charge to the taxation districts in proportion to the equalized value of the land related to the conversion charge that is located in each taxation district. A taxation district shall distribute 50% of any amount it receives under this subsection to an adjoining taxation district, if the taxation district in which the land related to the conversion charge is located annexed the land related to the conversion charge from the adjoining taxation district in either of the 2 years preceding a distribution under this subsection.
- (7) NOTICE. A person who owns land that has been assessed as agricultural land under s. 70.32 (2r) and who sells the land shall notify the buyer of the land of all of the following:
  - (a) That the land has been assessed as agricultural land under s. 70.32 (2r).
- (b) Whether the person who owns the land and who is selling the land has been assessed a conversion charge under sub. (2) related to the land.
- (c) Whether the person who owns the land and who is selling the land has been granted a deferral under sub. (4) related to the land.
- (8) TAXATION DISTRICT ASSESSOR. The assessors of the taxation districts located in the county shall inform the county treasurer and the real property lister of all sales of agricultural land located in the county.
- **(9)** ADMINISTRATION. The county in which the land as described in sub. (1) is located shall administer the conversion charge under this section.

History: 2001 a. 109; 2003 a. 33.

Since the statutes require administration of the conversion charge by the county, DOR will not be directly involved in its collection. However, you may feel free to contact DOR with procedural questions. The form for conversion is PR-298 and can be found on the DOR website under state-prescribed forms. This form should be sent to the person who converted the use from agricultural to another classification. If the person converting the land is also the property owner, form PR-298 should be mailed along with the Notice of Assessment Change.

Click on <a href="http://www.revenue.wi.gov/faqs/slf/usevalue.html">http://www.revenue.wi.gov/faqs/slf/usevalue.html</a> to view frequently asked questions regarding the use-value conversion charge.

For use-value conversion charges per acre by county see <a href="http://www.revenue.wi.gov/report/a.html#ag">http://www.revenue.wi.gov/report/a.html#ag</a>

11-C-2 R. EFF 1/09

# **Appendix 11-D**

# **Agricultural Forest**

Sec. 70.32(2)(c)1d, which defines the "agricultural forest" class of property, was amended by 2003 Wisconsin Act 230. The following definition of "agricultural forest" is effective January 1, 2005.

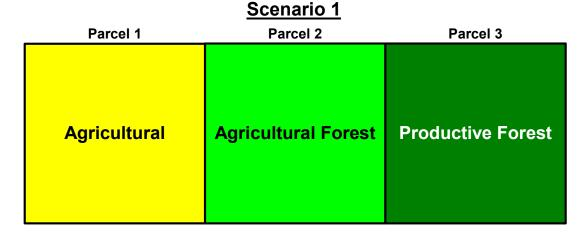
Sec. 70.32(2)(c)1d defines "agricultural forest" as "land that is producing or is capable of producing commercial forest products, if the land satisfies any of the following conditions:

- a. It is contiguous to a parcel that has been classified in whole as agricultural land under this subsection, if the contiguous parcel is owned by the same person that owns the land that is producing or is capable of producing commercial forest products. In this subdivision, 'contiguous' includes separated only by a road.
- b. It is located on a parcel that contains land that is classified as agricultural land in the property tax assessment on January 1, 2004, and on January 1 of the year of assessment.
- c. It is located on a parcel at least 50 percent of which, by acreage, was converted to land that is classified as agricultural land in the property tax assessment on January 1, 2005, or thereafter."

The following pages contain classification scenarios. For purposes of these scenarios, a solid line designates a parcel's boundary while a dashed line designates a change in classification within the same parcel.

Please refer to the DOR web site, <a href="http://www.revenue.wi.gov/">http://www.revenue.wi.gov/</a>, for updates.

11-D-1 REVISED 12/04



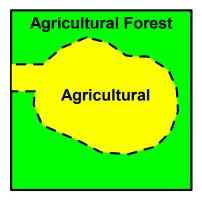
Scenario 1 contains three parcels that have the same owner. Parcel 2 is classified as Agricultural Forest and is assessed at <u>50%</u> of its full value for all of the following reasons:

- 1. Parcel 2 is producing or is capable of producing commercial forest products.
- 2. Parcel 2 is contiguous to Parcel 1, a parcel that is classified in its entirety as agricultural.
- 3. The same person owns Parcel 2 and Parcel 1.

Parcel 3 is classified as Productive Forest and is assessed at its **<u>full</u>** value because it is <u>not</u> contiguous to Parcel 1.

Parcel 1 is categorized as tillable grade 1, tillable grade 2, tillable grade 3 or pasture based upon soil productivity and assessed at the corresponding use-value.

# Scenario 2



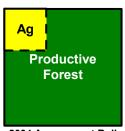
Scenario 2 contains one parcel. The forest area is classified as Agricultural Forest and is assessed at **50%** of its full value for all of the following reasons.

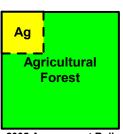
- 1. The area of forest is producing or is capable of producing commercial forest products.
- 2. The area of forest is located on a parcel that contains land that was classified as agricultural land for the 2004 assessment year.
- 3. The area of forest is located on a parcel that contains land that is classified as agricultural for the current assessment year.


The agricultural acres are categorized as tillable grade 1, tillable grade 2, tillable grade 3 or pasture based upon soil productivity and assessed at the corresponding use-value.

11-D-2 REVISED 12/04

# Scenario 3











2004 Assessment Roll

2005 Assessment Roll

2006 Assessment Roll

2007 Assessment Roll

2008 Assessment Roll

Scenario 3 contains one parcel over a 5-year period. The forest in 2005 and 2008 is classified as Agricultural Forest and is assessed at 50% of its full value for all of the following reasons.

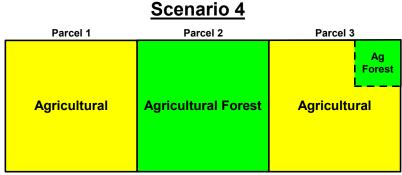
- 1. The areas of forest are producing or are capable of producing commercial forest products.
- 2. The areas of forest are located on a parcel that contains land that was classified as agricultural land for the 2004 assessment year.
- 3. The areas of forest are located on a parcel that contains land that is classified as agricultural for the current assessment year.

In 2004, the forest is classified as Productive Forest and is assessed at its **full** value for the following reasons.

- 1. The area of forest is not contiguous to a parcel that is classified in its entirety as agricultural.
- 2. 2003 Wisconsin Act 230 is effective for the 2005 assessment, not the 2004 assessment.

In 2006 and 2007, the forest is classified as Productive Forest and is assessed at its full value because the forest is not on a parcel with land that is classified as agricultural for the current assessment year. The land classified as undeveloped is assessed at 50% of its full value.

The agricultural acres in 2004, 2005, and 2008 are categorized as tillable grade 1, tillable grade 2, tillable grade 3 or pasture based upon soil productivity and assessed at the corresponding use-value.



Scenario 4 contains three parcels that have the same owner. Parcel 2 is classified as Agricultural Forest and is assessed at <u>50%</u> of its full value for all of the following reasons.

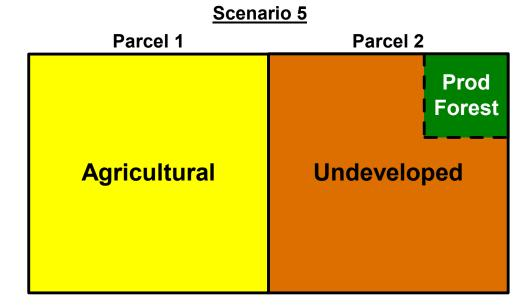
- 1. Parcel 2 is producing or is capable of producing commercial forest products.
- 2. Parcel 2 is contiguous to Parcel 1, a parcel that is classified in its entirety as agricultural.
- 3. The same person owns Parcel 2 and Parcel 1.

The forest area of Parcel 3 is also classified as Agricultural Forest and is assessed at 50% of its full value for all of the following reasons.

- 1. The area of forest is producing or is capable of producing commercial forest products.
- 2. The area of forest is located on a parcel that contains land that was classified as agricultural land for the 2004 assessment year.
- 3. The area of forest is located on a parcel that contains land that is classified as agricultural for the current assessment year.

The agricultural acres in Parcel 1 and Parcel 2 are categorized as tillable grade 1, tillable grade 2, tillable grade 3 or pasture based upon soil productivity and assessed at the corresponding use-value.

> 11-D-3 REVISED 12/05



Scenario 5 contains two parcels that have the same owner. The forest area of Parcel 2 is classified as Productive Forest and is assessed at its **full** value because of the following reasons.

- 1. The area of forest is not contiguous to a parcel that is classified in its entirety as agricultural.
- 2. The area of forest is not located on a parcel with land that is classified as agricultural for the 2004 assessment year and the current assessment year.

The agricultural acres in Parcel 1 are categorized as tillable grade 1, tillable grade 2, tillable grade 3 or pasture based upon soil productivity and assessed at the corresponding use-value.

The land classified as undeveloped in Parcel 2 is assessed at  $\underline{\bf 50\%}$  of its full value.

11-D-4 REVISED 12/04

# Agricultural Agricultural Forest Productive Forest Parcel 4 Parcel 5

Scenario 6 contains five parcels that have the same owner. The forest area of Parcel 2 is classified as Agricultural Forest and is assessed at <u>50%</u> of its full value for all of the following reasons.

- 1. The area of forest is producing or is capable of producing commercial forest products.
- 2. The area of forest is located on a parcel that contains land that was classified as agricultural land for the 2004 assessment year.
- 3. Parcel 2 is contiguous to Parcel 1, a parcel that is classified in its entirety as agricultural.
- 4. The same person owns Parcel 1 and Parcel 2.

Parcel 4 is classified as Agricultural Forest and is assessed at <u>50%</u> of its full value for all of the following reasons.

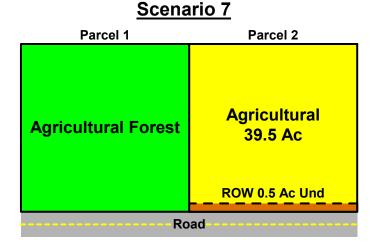
- 1. Parcel 4 is producing or is capable of producing commercial forest products.
- 2. Parcel 4 is contiguous to Parcel 1, a parcel that is classified in its entirety as agricultural.
- 3. The same person owns Parcel 4 and Parcel 1.

Parcel 5 is classified as productive forest and is assessed at its **<u>full</u>** value because it is <u>not</u> contiguous to Parcel 1.

Parcel 3 and undeveloped land in Parcel 2 are assessed at **50%** of full value.

Parcel 1 is categorized as tillable grade 1, tillable grade 2, tillable grade 3 or pasture based upon soil productivity and assessed at the corresponding use-value.

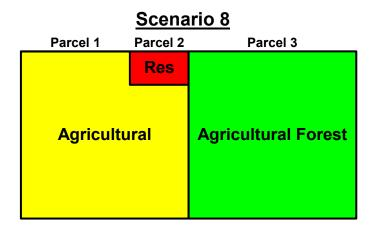
11-D-5 REVISED 12/10



Scenario 7 contains two parcels that have the same owner. Parcel 1 is classified as Agricultural Forest and is assessed at <u>50%</u> of its full value for all of the following reasons.

- 1. Parcel 1 is producing or is capable of producing commercial forest products.
- 2. Parcel 1 is contiguous to Parcel 2, a parcel that is classified as agricultural except an area of road right of way. While this example does not involve separation by a roadway, the principle is the same. Since contiguity is maintained with the separation by a road, a road that runs adjacent to or bisects a parcel should be treated similarly.
- 3. The same person owns Parcel 1 and Parcel 2.

The agricultural area of Parcel 2 is categorized as tillable grade 1, tillable grade 2, tillable grade 3 or pasture based upon soil productivity and assessed at the corresponding use-value. The area of Undeveloped is assessed at <u>50%</u> of its full value.



Scenario 8 has three parcels that have the same owner. Parcel 3 is classified as Agricultural Forest and is assessed at **50**% of its full value for all of the following reasons.

- 1. Parcel 3 is producing or is capable of producing commercial forest products.
- 2. Parcel 3 is contiguous to Parcel 1, a parcel that is classified in its entirety as agricultural.
- 3. The same person owns Parcel 3 and Parcel 1.

Parcel 1 is categorized as tillable grade 1, tillable grade 2, tillable grade 3 or pasture based upon soil productivity and assessed at the corresponding use-value. Parcel 2 is assessed at its full value.

11-D-6 REVISED 12/04

# Scenario 9 Parcel 1 Parcel 2

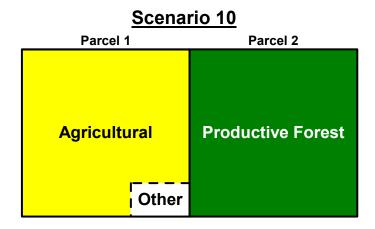
**Productive Forest** 

Parcel 1 and Parcel 2 are owned by the same owner. Parcel 2 is classified as Productive Forest and is assessed at its **full** value because Parcel 1 is not classified in its entirety as agricultural. Parcel 1 has multiple classifications, agricultural and undeveloped.

Und

**Agricultural** 

The class 4 acres of Parcel 1 are categorized as tillable grade 1, tillable grade 2, tillable grade 3 or pasture based upon soil productivity and assessed at the corresponding use-value. The Undeveloped area of Parcel 1 is assessed at 50% of its full value.



Scenario 10 contains two parcels that have the same owner. Parcel 2 is classified as Productive Forest and is assessed at its **<u>full</u>** value because Parcel 1 is not classified in its entirety as agricultural. Parcel 1 has multiple classifications, agricultural and "other."

The agricultural acres of Parcel 1 are categorized as tillable grade 1, tillable grade 2, tillable grade 3 or pasture based upon soil productivity and assessed at the corresponding use-value. The area classified as "other" is assessed at its full value.

11-D-7 REVISED 12/04

# Scenario 11

	Parcel 1	Parcel 2	Parcel 3	Parcel 4
				Agricultural Forest
	Agricultural	Agricultural Forest	Productive Forest	Agricultural
Ownership				
Line				Agricultural Forest
	Productive Forest	Productive Forest	Productive Forest	Agricultural
	Res			
	Parcel 5	Parcel 6	Parcel 7	Parcel 8

Scenario 11 contains eight parcels with a line that designates separate ownership. The top four parcels have one owner and the bottom four parcels have a different owner. Parcel 2 is classified as Agricultural Forest and is assessed at <u>50%</u> of its full value for the following reasons:

- 1. Parcel 2 is producing or is capable of producing commercial forest products.
- 2. Parcel 2 is contiguous to Parcel 1, a parcel that is classified in its entirety as agricultural.
- 3. Parcel 1 and Parcel 2 are owned by the same person.

The forest areas of Parcel 4 and Parcel 8 are classified as Agricultural Forest and are assessed at <u>50%</u> of their full value for all of the following reasons.

- 1. The forest areas are producing or are capable of producing commercial forest products.
- 2. The forest areas are located on parcels that contained land that was classified as agricultural land for the 2004 assessment year.
- 3. The forest areas are located on parcels that contained land that is classified as agricultural land for the current assessment year.

Parcel 3 is classified as Productive Forest and is assessed at its **<u>full</u>** value because it is not contiguous to a parcel that is classified in its entirety as agricultural.

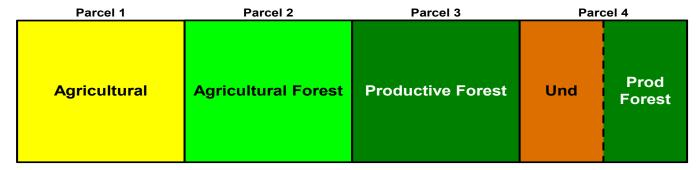
Parcels 6 and 7 and the forest area of Parcel 5 are also classified as Productive Forest and are assessed at their <u>full</u> value. They are not contiguous to a parcel, with the same owner, that is classified in its entirety as agricultural.

Parcel 1 and the agricultural areas of Parcel 4 and Parcel 8 are categorized as tillable grade 1, tillable grade 2, tillable grade 3 or pasture based upon soil productivity and assessed at the corresponding use-value.

The Residential area of Parcel 5 is assessed at its full value.

11-D-8 REVISED 12/04

# Scenario 12



Scenario 12 contains four parcels that have the same owner Parcel 2 is classified as Agricultural Forest and is assessed at <u>50%</u> of its full value for the following reasons:

- 1. Parcel 2 is producing or is capable of producing commercial forest products.
- 2. Parcel 2 is contiguous to Parcel 1, a parcel that is classified in its entirety as agricultural.
- 3. Parcel 1 and Parcel 2 are owned by the same person.

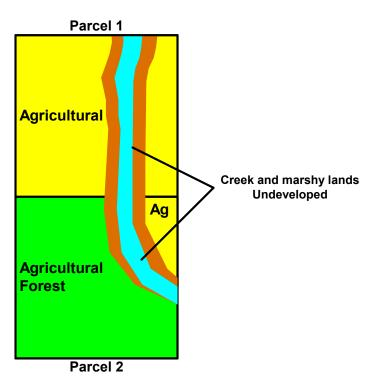
Parcel 3 and the forest area of Parcel 4 are classified as Productive Forest and assessed at **<u>full</u>** value for the following reasons.

- 1. The forest is not contiguous to a parcel that is classified in its entirety as agricultural.
- 2. The forest is not on a parcel with land that is classified as agricultural for the 2004 assessment year and the current assessment year.

Parcel 1 is categorized as tillable grade 1, tillable grade 2, tillable grade 3 or pasture based upon soil productivity and assessed at the corresponding use-value.

The Undeveloped land is assessed at 50% of full value.

# Scenario 13



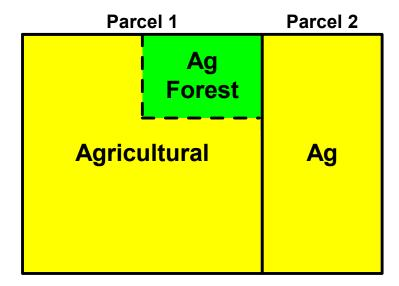
Scenario 13 contains two parcels that have the same owner. The forest area of Parcel 2 is classified as Agricultural Forest and is assessed at <u>50%</u> of its full value for all of the following reasons.

- 1. The forest area is producing or is capable of producing commercial forest products.
- The forest area is located on a parcel that contained land that is classified as agricultural land for the 2004 assessment year.
- 3. The forest area is located on a parcel that contained land that is classified as agricultural land for the current assessment year.

The agricultural areas in Parcel 1 and Parcel 2 are categorized as tillable grade 1, tillable grade 2, tillable grade 3 or pasture based upon soil productivity and assessed at the corresponding use-value.

The creek and marshy land classified as Undeveloped is assessed at <u>50%</u> of its full value.

11-D-9 REVISED 12/04



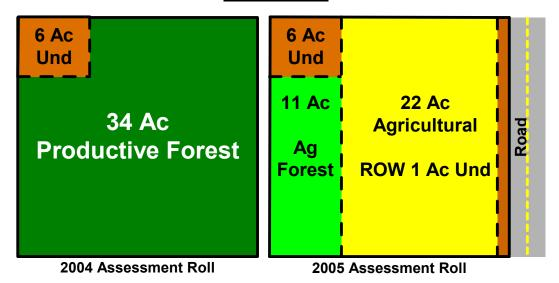
Scenario 14 contains two parcels that have the same owner. The forest area of Parcel 1 is classified as Agricultural Forest and is assessed at <u>50%</u> of its full value for all of the following reasons.

- 1. The area of forest is producing or is capable of producing commercial forest products.
- 2. The area of forest is located on a parcel that contains land that was classified as agricultural land for the 2004 assessment year.
- 3. The area of forest is located on a parcel that contains land that is classified as agricultural for the current assessment year.

The forest area of Parcel 1 also qualifies as Agricultural Forest because it is contiguous to Parcel 2, a parcel that is classified in its entirety as agricultural, which have the same owner.

Parcel 2 and the agricultural areas in Parcel 1 are categorized as tillable grade 1, tillable grade 2, tillable grade 3 or pasture based upon soil productivity and assessed at the corresponding use-value.

11-D-10 REVISED 12/04



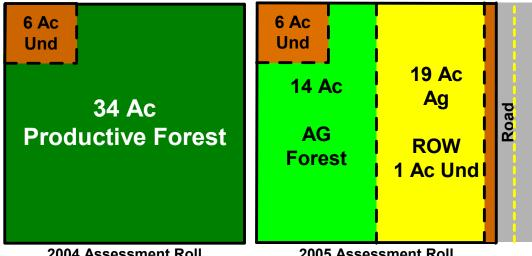
Scenario 15 contains one parcel over a two-year period. The 2004 assessment illustrates 34 acres of forest that is classified as Productive Forest and is assessed at its **full** value because it is not contiguous to a parcel that is classified in its entirety as agricultural.

The 2005 assessment illustrates 11 acres of forest that is classified as Agricultural Forest and is assessed at **50%** of its full value for the following reasons.

- 1. The 11 acres is producing or is capable of producing commercial forest products.
- 2. The 11 acres is located on a parcel where 50 percent of the acreage was converted to land that is classified as agricultural for the 2005 assessment.

The agricultural area for the 2005 assessment is categorized as tillable grade 1, tillable grade 2, tillable grade 3 or pasture based upon soil productivity and assessed at the corresponding use-value. The Undeveloped areas for the 2004 and 2005 assessment years are assessed at **50%** of full value.

# Example 16



2004 Assessment Roll

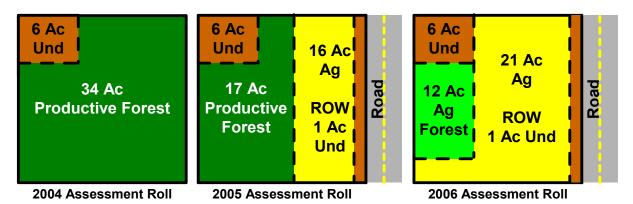
2005 Assessment Roll

Scenario 16 contains one parcel over a two-year period. The 2004 assessment illustrates 34 acres of forest that is classified as Productive Forest and is assessed at its full value because it is not contiguous to a parcel that is classified in its entirety as agricultural.

The 2005 assessment illustrates 14 acres of forest that is classified as Agricultural Forest and is assessed at 50% of its full value for the following reasons.

- 1. The 14 acres is producing or is capable of producing commercial forest products.
- 2. The 14 acres is located on a parcel where 50 percent of the acreage was converted to land that is classified as agricultural for the 2005 assessment or thereafter. Include any road right of way when determining the 50% agricultural acreage eligibility.

The agricultural area for the 2005 assessment is categorized as tillable grade 1, tillable grade 2, tillable grade 3 or pasture based upon soil productivity and assessed at the corresponding use-value. The Undeveloped areas for the 2004 and 2005 assessment years are assessed at 50% of full value.



Scenario 17 contains one parcel over a three-year period. The 2004 assessment illustrates 34 acres of forest that is classified as productive forest and is assessed at its **full** value because it is not contiguous to a parcel that is classified in its entirety as agricultural.

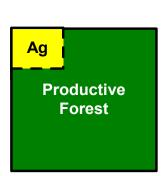
The 2005 assessment illustrates 17 acres of forest that is classified as productive forest and is assessed at its **full** value for the following reasons.

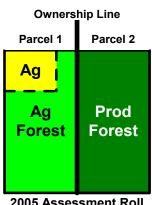
- 1. The 17 acres of forest is not contiguous to a parcel that is classified in its entirety as agricultural.
- 2. The 17 acres of forest not located on a parcel where 50 percent of the acreage was converted to land that is classified as agricultural for the 2005 assessment.

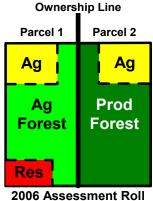
The 2006 assessment illustrates 12 acres of forest that is classified as agricultural forest and is assessed at **50%** of its full value for the following reasons.

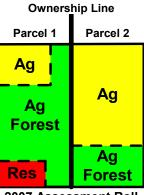
- 1. The 12 acres is producing or is capable of producing commercial forest products.
- 2. The 12 acres is located on a parcel where 50 percent of the acreage was converted to land that is classified as agricultural for the 2006 assessment. The forest land is now classified as Agricultural Forest, because more than half the acreage of the parcel is now Agricultural.

The agricultural area for the 2005 and 2006 assessments are categorized as tillable grade 1, tillable grade 2, tillable grade 3 or pasture based upon soil productivity and assessed at the corresponding use-value. The undeveloped areas are assessed at **50%** of full value.









2004 Assessment Roll

2005 Assessment Roll

2007 Assessment Roll

2004: The 2004 assessment illustrates 35 acres of forest that is classified as productive forest and is assessed at its full value because it is not contiguous to a parcel that is classified in its entirety as agricultural.

2005: The 2005 assessment illustrates that the forty acre parcel has split into two twenty acre parcels with different owners. The forest in Parcel 1 is classified as agricultural forest and is assessed at 50% of its full value for the following reasons.

- The area of forest is producing or is capable of producing commercial forest products.
- The area of forest is located on a parcel that contains land that was classified as agricultural land for the 2004
- The area of forest is located on a parcel that contains land that is classified as agricultural for the current assessment year.

Parcel 2 is classified as productive forest and is assessed at its **full** value for the following reasons.

- 1. Parcel 2 is not contiguous to a parcel that is classified in its entirety as agricultural with the same
- 2. Parcel 2 does not contain agricultural land.

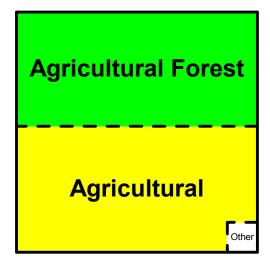
2006: The 2006 assessment illustrates a portion of Parcel 1 is now classified as residential and a portion of Parcel 2 is now classified as agricultural. The forest in Parcel 1 is classified as agricultural forest and is assessed at 50% of its full value for the following reasons.

- 1. The area of forest is producing or is capable of producing commercial forest products.
- 2. The area of forest is located on a parcel that contains land that was classified as agricultural land for the 2004 assessment year.
- 3. The area of forest is located on a parcel that contains land that is classified as agricultural for the current assessment year. The residential site acres do not impact this determination.

The forest area of Parcel 2 is classified as productive forest and is assessed at its full value because the agricultural acreage does not constitute 50 percent of the total acreage.

2007: The 2007 assessment illustrates no changes in Parcel 1 and an increase in the amount of agricultural land for Parcel 2. The forest in Parcel 2 is classified as agricultural forest and is assessed at 50% of its full value for the following reasons.

- 1. The area of forest is producing or is capable of producing commercial forest products.
- 2. The area of forest is located on a parcel where 50 percent of the acreage was converted to land that is classified as agricultural for the 2007 assessment. The forest land is classified as Agricultural Forest, because more than half the acreage of the parcel is now Agricultural.



Scenario 19 contains one parcel. The forest area is classified as Agricultural Forest and is assessed at **50%** of its full value for all of the following reasons.

- 1. The area of forest is producing or is capable of producing commercial forest products.
- 2. The area of forest is located on a parcel that contains land that was classified as agricultural land for the 2004 assessment year.
- 3. The area of forest is located on a parcel that contains land that is classified as agricultural for the current assessment year.

The agricultural acres are categorized as tillable grade 1, tillable grade 2, tillable grade 3 or pasture based upon soil productivity and assessed at the corresponding use-value. The area classified as "other" is assessed at its full value.

11-D-15 REVISED 12/05

# CHAPTER 12 RESIDUAL LAND VALUATION

## **CLASS 5 – UNDEVELOPED LAND**

#### STATUTORY CHANGES

Wisconsin Act 33 renamed the Swamp or waste class of real property to Undeveloped under sec. 70.32(2)(a)5. "Undeveloped land" retained the definition of Swamp or waste under sec. 70.32(2)(c)4.

Wisconsin Act 33 also specified how "Undeveloped land" is valued for assessment purposes under sec. 70.32(4). Sec. 70.32(4) states "Beginning with the assessments as of January 1, 2004, agricultural forest shall be assessed at 50% of its full value, as determined under sub. (1), and undeveloped land shall be assessed at 50% of its full value, as determined under sub. (1)."

After determining the full value of the "Undeveloped land" in accordance with sec. 70.32(1), state case law, and professionally accepted appraisal practices, the value is reduced by 50% under sec. 70.32(4).

#### **CLASSIFICATION OF UNDEVELOPED LAND**

Undeveloped land is defined under sec. 70.32(2)(c)4 to include bog, marsh, lowland brush, uncultivated land zoned as shore-land under s. 59.692 (Wis. Stats.) and shown as a wetland on a final map under s. 23.32 (Wis. Stats.) or other non-productive lands not elsewhere classified. Land with buildings or improvements cannot be classified as undeveloped (s. 70.32(2)(a), Stats.).

This class includes areas commonly called marshes, swamps, thickets, bogs, or wet meadows; areas with soils of the type identified on soil maps as histosols (peat and muck) or as mineral soils that are "somewhat poorly drained," "poorly drained," or "very poorly drained," or "water," and areas where aquatic or semi-aquatic vegetation is dominant. This class also includes land that, because of soil or site conditions, is not producing or capable of producing commercial forest products.

Impounded surface water areas (flooded land behind dams) used for storage within defined project boundaries are not to be included in this classification. These impoundments along with their associated buildings and structures are to be separately described and classified as commercial.

In a few areas of central Wisconsin certain swamplands produce a species of moss that grows in a wild state, is harvested, and has a commercial use. This crop is very slow growing, is not cultivated, and is not regarded as an agricultural pursuit. Assessors should classify such lands as Undeveloped.

A small amount of land in the state is regarded as truly waste. Such lands are barren, inaccessible, totally non-productive, or not useable for any present purpose or need.

Some lands formerly classified agricultural will need reclassification to undeveloped. The laws governing the preferential assessment of agricultural land (use-value) require that agricultural lands be "devoted primarily to agricultural use," means land in an agricultural use for the production season of the prior year, and not in a use that is incompatible with agricultural use on January 1 of the assessment year (Chapter Tax 18.05(4)). Farmland that has been abandoned or converted to recreational use no longer qualifies as agricultural land and should be classified undeveloped, as it cannot be classified elsewhere. In addition, road right-of-way fronting agricultural land should be classified undeveloped if it is not in an agricultural use. Due to its restricted use, right-of-way should be given a nominal value. Right-of-way fronting any other class of land should remain in that class.

12-1 Revised 12/08

## **VALUATION OF UNDEVELOPED LANDS**

The wide variety prices paid for undeveloped lands may require that the assessor set several different unit values depending on the use and location of the property. The sales comparison approach is generally the preferred method to value class 5 lands.

Undeveloped lands command a wide range of prices because of the varied uses being made of this class of property. When such lands serve as a useful adjunct to a commercial cranberry bog, for example, they are much more valuable than similar lands not so located. Undeveloped lands throughout the state harbor wildlife. State and federal conservation agencies recognize the recreational potential of these lands and have acquired much of this type of acreage in recent years. Although sales to these agencies do not necessarily reflect ordinary market value, they should alert the local assessor to the potential value of similar lands.

Certain undeveloped lands have a potential value for muck farming where the muck is of sufficient depth and the area can be successfully drained. If they are put into agricultural production they should be reclassified agricultural.

In some areas of the state, smaller, unprofitable farms are often sold and used for private recreation. By definition, these lands are no longer "agricultural." If they cannot be classified elsewhere, they are considered undeveloped. The prices paid for these lands may be considerably more than that of other less desirable undeveloped land.

After determining the full value of the "Undeveloped land" in accordance with sec. 70.32(1), state case law, and professionally accepted appraisal practices, the value is reduced by 50% under sec. 70.32(4).

## **Lakebeds of Natural Navigable Waterways**

Lakebeds should be classified as undeveloped land. Valuation of the lakebed will depend on whether the lakebed is owned by the State. The value of the parcel will be determined, not by the lakebed itself, but by the value accruing to the land surrounding and/or abutting the lakebed.

Section 30.10 Wis. Stats., as well as the Supreme Court case State v. Bleck, 114 Wis. 2d 454, 338 N.W.2d 492 (1983), states that if a natural lake is navigable ("...any lake, stream, or river capable of floating a canoe or boat") the State of Wisconsin owns title to the lakebed to the high water mark. The State owns the bed in trust for the people and cannot sell this right. Since the State owns title to the bed of all natural navigable lakes, there is no need for the assessor to value the bed of the lake. The assessor should treat lake bottom of a natural navigable lake as exempt property, assigning zero value (or a nominal \$100 value) to the portion of the parcel that is lakebed.

Only that portion of the parcel that is actually lakebed should be classified as undeveloped. The remainder of the parcel should be classified as residential, commercial, undeveloped, or forest lands, depending on its use or probable use, based on the criteria for that class. In cases where the parcel contains a lakebed surrounded by land that meets other criteria for undeveloped land (swamp or wetlands, etc) the acreage for all undeveloped lands, including the lakebed, are identified as undeveloped in the assessment roll with an assessment that reflects zero value for the portion that is state-owned lakebed. The assessor's files should contain the details of which portion of undeveloped lands is lakebed and which portion is other undeveloped lands.

## CLASS 6 – PRODUCTIVE FOREST LAND

## STATUTORY CHANGES

Since the classification of land as "agricultural forest land" versus productive forest land will affect value, the assessor will need to verify ownership and location to determine which forest class is appropriate. "Agricultural forest land" classification and valuation is discussed in Chapter 11, *Agricultural Valuation*.

## **CLASSIFICATION OF FOREST LANDS**

Forest lands are identified in the assessment roll as productive forest land (6). All non-productive lands should be classed as undeveloped. Forested land with buildings or improvements cannot be classified in Class 6 (s. 70.32(2)(a), Stats.).

Productive forest lands and related services in this classification are determined primarily by the use of the land. Forested areas used for hunting, fishing, recreation, or in the operation of a game preserve, should be classified as forest unless clearly operated as a commercial enterprise or are exempt.

Forest lands include those forested areas, not on farms or ranches, which are being managed or set aside to grow tree crops for "industrial wood" or to obtain tree products such as bark or seeds. Forested areas on farms, ranches, or estates, with no commercial use made of the trees are to be included in this classification, including cutover. Cherry orchards, apple orchards, and Christmas tree plantations are classified as agricultural property.

Lands designated "Forest Crop Land," "Woodland Tax Land," and "Managed Forest Land" by entry order of the Department of Natural Resources are entered separately in the assessment roll (See Chapter 6).

Establishments primarily engaged in performing services related to timber production, wood technology, forest economics and marketing, and other forestry services such as cruising timber, fire fighting, pest control, and reforestation, should be classified as commercial.

#### **VALUATION OF FOREST LANDS**

The valuation of forest lands requires as much care and knowledge as the other classes of property. To cope with this challenge the assessor should be equipped with knowledge of tree species and kinds of forest products harvested in the taxing jurisdiction. The Department of Natural Resources has a forester assigned to each county who may be able to provide the assessor with help and information.

The assessor may be able to use the sales comparison approach in valuing forestland, if there are sales of forestland with the same type, size, volume, and stocking of tree. The highest and best use of both the subject and the sale must be forestland. The assessor analyzes the sale in the same manner as the sales of other types of property in order to determine its comparability to the subject. If the assessor finds enough sales that are comparable to the subject, they can then be used to value the subject property. However, if there are no comparable sales, the assessor can resort to the following method.

In using this method of estimating the value of forest land, the first step is to estimate the value of the bare land. Bare land values are best found by analyzing sales of recently clear cut or cutover land sold for forest plantation purposes. The second step is to estimate the market value of the standing forest crop. The information needed for this is:

- 1. Kind and amount of merchantable forest products found on the land.
- 2. Respective unit market prices of the forest products (The Department of Natural Resources makes available annual estimates of stumpage value of forest products in section NR 46.09(2) of the Wisconsin Administrative Code).

Multiplying the amount of merchantable forest products times the unit price produces the market value of the forest crop (also called the stumpage value). This figure is added to the value of the bare land to yield the value of the forestland.

The kind and amount of merchantable forest products is most accurately determined from reports of skilled timber cruisers, who are experts in this process. Satisfactory results are also obtained through the interpretation of special aerial photographs by specialists. Lacking this information, the assessor must establish the kind and amount of merchantable forest products by visual inspection and use of a volume table.

#### Size Classes - Definitions

Seedlings and Saplings. Trees less than 5 inches in diameter at breast height (d.b.h.), and capable of developing into pole-timber trees.

Pole-Timber Trees. Live merchantable trees of softwood species 5.0-8.9 inches (d.b.h.), and hardwood species (including aspen) 5.0-10.9 inches (d.b.h).

Saw Timber Trees. Live merchantable trees of softwood species 9.0 inches or larger (d.b.h.) and in hardwood species (including aspen) 11.0 inches or larger (d.b.h.) Saw timber trees are divided into two classes:

- 1. Small saw timber-softwood (9-15 inches d.b.h.) and hardwoods (11-15 inches d.b.h.).
- 2. Large saw timber-all trees 15 inches or larger (d.b.h.).

## **Stocking Density**

The stocking density is the number of trees per acre for the various tree classes. Figures 12-1 and 12-2 are provided as guidelines for the assessor.

It will usually be necessary to view or sample several areas within a forty-acre tract in order to determine whether the stand is uniform. If the stand is not uniform, an average estimate for the entire forty acres can be made by using the following method:

- 1. Count the number of trees within a circle with a radius of 1 rod (16 ½ feet). This count multiplied by 50 will provide an estimate of the number of trees per acre.
- 2. Repeat this procedure in a number of strategically selected test circles.
- 3. Take the average of the several counts and apply it to the 40 acre tract.

A more rapid method for obtaining the information on volume is the Bitterlich System, devised in 1948, and also referred to as the point sampling method of measuring basal area. Basal area is the area in square feet of the cross section of a tree at breast height (4 1/2 feet). This method requires the use of an angle-gauge or a wedge prism. In using an angle-gauge, the cruiser counts the number of trees around a sampling point whose diameters at breast height appear larger than the cross-arm of the angle-gauge. When using a wedge prism, the cruiser counts the number of trees whose stem sections at breast height when viewed through the prism do not appear to be detached from the main stem. The tree count is obtained around a given point. There is a definite correlation between tree basal area and tree volume. An expert can use this technique to estimate the volume of merchantable timber in a tract. Further information on this method may be obtained from the technical bulletins provided by the Department of Natural Resources.

**Table 12-1** 

	Stocking Class or Density		
	Good	Medium	Poor
Area Covered by Growing Trees	70-100%	40-69%	10-39%

**Table 12-2** 

	Stocking Class or Density			
Size Class	Good	Medium	Poor	
	Number of trees per acre			
		800-		
Seedling-Sapling	1400+	1400	200-800	
Pole Timber	100-330	60-325	25-225	
Small Saw Timber	50-175	30-170	15-85	
Large Saw Timber	60-80	35-65	10-35	

Figure 12-3 Photo Illustration of Stocking Classes for Various Tree Sizes – CONIFERS

# **SEEDLING-SAPLING**



GOOD





**MEDIUM** 










Figure 12-4
Photo Illustration of Stocking Classes for Various Tree Sizes – CONIFERS
SMALL SAW TIMBER
LARGE SAW TIMBER

GOOD





MEDIUM









Figure 12-5
Photo Illustration of Stocking Classes for Various Tree Sizes – HARDWOODS

SEEDLING -SAPLING

POLE

**TIMBER** 

GOOD





**MEDIUM** 









Figure 12-6
Photo Illustration of Stocking Classes for Various Tree Sizes – HARDWOODS

SMALL SAW TIMBER

LARGE SAW TIMBER

GOOD





**MEDIUM** 









## VOLUME PER ACRE BY TREE SIZE AND STOCKING CLASS

			Stocking		
Size Class	Diameter Range	Volume Range	Good	Medium	Poor
	Inches		Bd. Ft. <sup>1</sup> Cords	Bd. Ft. Cords	Bd. Ft. Cords
Seedlings	0-1		0 0	0 0	0 0
Saplings	1-5	Low Average High	0 2.5 2.9	0 2.2 2.8	0 1.5 2.0
Pole Timber	5-9	Low Average High	13.0 20.0 24.0	7.0 12.1 12.9	3.0 5.2 7.0
Small Saw Timber	9-15	Low High	5,000	2,500 5,000	1,300 2,500
Large Saw Timber	15+	Low High	8,500	4,300 8,500	1,300 4,300

<sup>&</sup>lt;sup>1</sup>Board feet as measured by the Scribner Rule

## **Volume Tables**

After the size class (diameter range) and the stocking class have been established the number of board feet or cords of the various forest products can be read from the volume table. The range in volume is caused by the variation in tree height and diameter within each size class. Generally, if the average diameter at breast height (4 1/2 feet) is at the lower end of the diameter range, the lower end of the volume range should be used. However, the height of the tree also affects the volume range and only experience will sharpen the assessor's judgment.

The number of cords or board feet of each forest product multiplied by the unit stumpage value yields the additional value that must be added to the bare land value. The following example illustrates how this method can be used:

The assessor is valuing a 40-acre tract of forestland. The land is not suitable for any other use. The land contains 30 acres of spruce trees with a diameter at breast height of 14 inches and good stocking. There is also 10 acres of aspen with a d.b.h. of 7 inches and good stocking. The assessor has found that bare land is selling for approximately \$200 per acre. Using the volume table and stumpage values the following values are determined.

Value of Land:		
40 acres at \$200 per acre	=	\$ 8,000
Value of Forest Products: spruce: 30 acres x 5,000 Bd. Ft. per acre =150,000 Bd. Ft. x \$32 per 1,000 Bd. Ft.	=	\$ 4,800
aspen: 10 acres x 20 cords per acre = 200 cords x \$5 per cord	=	\$ 1,000
Value of forest land	=	\$13,800

## **CHAPTER 13**

# PUBLIC RELATIONS IN THE ASSESSMENT OFFICE

The assessor's job goes beyond the discovery, valuation, and the listing of property. When communicating with the public, the assessor needs to demonstrate professionalism, accuracy, honesty and integrity. Good public relation skills are essential to the assessor's office.

Property taxes continue to receive attention from property owners, politicians, and the media. It's important for the assessor to demonstrate fairness and equity in the assessment process. This can be achieved by implementing a good public relations program that encourages interaction between the public and the assessor that develops a spirit of cooperation and understanding.

Many people do not understand property assessment and may be afraid, anxious, angry, or confused about the process. The assessor can help property owners understand the assessment function by using good public relations. Although total satisfaction may not be possible, the property owner should feel they have been treated fairly and in a professional manner. Good public relations will yield the benefits of cooperation, understanding, and acceptance making the assessor's job easier. The Department of Revenue provides several informational guides, which explain assessment procedures, appeals, and taxation. These guides are available on the DOR website at <a href="https://www.revenue.wi.gov">www.revenue.wi.gov</a> under Publications – Local Government.

The Guide for Property Owners provides an overview of property assessment and taxation. The Agricultural Assessment Guide for Wisconsin Property Owners covers how agricultural land is assessed under use value assessment. The appeal process is discussed in the Property Assessment Appeal Guide for Wisconsin Real Property Owners. Information on how mobile homes are assessed and taxed is explained in the Property Tax Guide for Wisconsin Mobile Home Owners.

The Internet has become a valuable tool for the assessor. Many municipalities have established web sites to provide the public with access to information. Having property assessment information on the web has reduced the volume of phone calls in many municipalities.

#### THE PUBLIC

The assessor will be communicating with many people including property owners, attorneys, real estate appraisers and brokers, lending institutions, government officials and agencies and tax representatives. Each person has a different level of knowledge about property assessment and may be seeking different information from the assessor. For example, individual property owners will usually be concerned with only their properties, while a neighborhood owners association will be interested in an entire neighborhood. Real estate appraisers are usually interested in properties that have sold; whereas, lending institutions are interested in properties that they are financing.

The level of knowledge will vary greatly, from property owners who may know little about property assessment to real estate professionals who may understand the assessment function as well as the assessor. The assessor must be flexible enough to adjust the level of conversation and type of information to suit the particular individual.

13-1 Revised 12/10

## **PUBLIC RELATIONS TECHNIQUES**

There are various techniques, or skills that can be used to promote good public relations. The use of these techniques will establish a rapport with the public that will create understanding and cooperation.

The basic technique of public relations is to treat people with respect and treat them the way you want to be treated. This means showing consideration and understanding for the property owner's position. It's best to try to look at the situation from the property owner's point of view and to respond accordingly. If the assessor knows, or can sense, that the property owner has little knowledge of the assessment function, jargon and technical words should be avoided. The assessor should be prepared to spend time explaining the basic fundamentals of the assessment process.

The following are specific techniques that the assessor can use to develop good public relations.

## **AVAILABILITY**

The availability of the assessor to the public is a crucial element to good public relations. Property owners become frustrated when they have questions and are not able to contact the assessor. All of the good intentions, assessment knowledge, and other public relations techniques will be of little use if the people are unable to reach the assessor.

The Open Book provides an opportunity to discuss the assessment process with property owners. The assessor should be available when Notices of Changed Assessment are mailed. The assessor must be able to explain why the assessment was changed, how the assessment was determined, and what factors influenced the decision. In addition, the property owner should have an opportunity to provide additional evidence, which the assessor did not have. By being available to discuss assessments at this time, the number of appeals to the Board of Review may be reduced.

The assessor should also be available when the tax bills are sent out. Although the assessment cannot be changed at this time, the assessor must be able to explain how the assessment was determined and arrange to review the next year's assessment with the property owner.

Availability should not be a problem for the full-time assessor with regular office hours. Part-time assessors will have to make a special effort to be available to the public; and may consider establishing regular hours to meet with property owners. Local officials should have the assessor's phone number so that the public can contact the assessor. All phone calls to the assessor should be returned promptly.

### **HONESTY**

The assessor must always be honest in all dealings with the public. Honesty is the basis of effective public relations. Once the assessor is perceived as dishonest or untruthful, it is extremely difficult to regain the public's understanding and cooperation. If the assessor develops and maintains a reputation for honesty and integrity, the public will develop faith and trust the accuracy of the assessments. This will lead to fewer complaints and better cooperation.

To establish credibility, the assessor must follow through on a promise. If an assessor promises to review the assessment of a property next year, the assessment must be reviewed. Being honest is also being consistent. Public trust will be lost if one property owner is told that the assessment is based on one set of facts and the neighboring property owner is told something else. When these two property owners discuss their assessments and find out that each has been told a different story, the assessor's creditability would be seriously damaged.

The assessor must also be honest when asked questions for which there is no immediate answer. In these cases, tell the property owner the question requires some research and promise to get back to the property owner with the answer. Once the information is obtained, contact the property owner as soon as possible. If there is a delay, the assessor should contact the property owner and explain the reason for the delay, and get back to the property owner as soon as the information is obtained.

## LISTENING SKILLS

Listening is an important skill that will also help the assessor develop good public relations. Careful listening to the property owner will ensure prompt and accurate service to the public. Don't try to anticipate what the property owner means. Let the person express everything that is on their mind. The assessor needs to pay close attention to what is said, and give the property owner his/her undivided attention. The assessor must not be working on other matters or give the appearance of being uninterested. Giving complete and undivided attention to the property owner conveys the message that what is being said is important. Careful listening will enable the assessor to determine what the property owner wants so the assessor can satisfy the property owner's concerns. The assessor may want to restate what the property owner has said to make sure that both parties understand the request. This may prevent the assessor from spending time gathering the wrong information or answering the wrong question.

## **KNOW THE FACTS**

The assessor must have accurate facts, since the assessor is presumed to be an expert on the assessment process. When the assessor meets with a property owner and does not have the correct facts, the assessor's creditability is severely damaged. For example, if the assessor has the wrong lot size, the wrong building size, the wrong number of bedrooms or bathrooms, or other inaccurate information, it will be very difficult to convince the property owner that the assessment is accurate. The possession of accurate information will help convince the property owner of the assessment's accuracy.

This is particularly true at the Board of Review. Assessors are required to provide the Board specific information about the validity of the valuation being objected to and provide to the Board the information used to determine the assessment under section 70.47(8)(h). If the assessor goes before the Board of Review with accurate information, it will be much easier to convince the Board to sustain the assessment. However, if the assessor testifies to inaccurate information or is unsure of the facts, this casts a cloud over the assessor's ability and makes it difficult to defend the accuracy and fairness of the assessment.

Accuracy becomes even more important if the Board of Review decision is appealed to court. The court will usually review only the written record of the Board of Review. If the record shows that the assessor testified to inaccurate information or was unsure of the facts, the court will be unlikely to support the assessment.

#### APPROPRIATE LANGUAGE

The assessor must use the appropriate language for the public being addressed. When talking to a property owner, who is inexperienced in the assessment field, the assessor should use simple words when explaining the basics of the assessment function. Technical terms such as "comps" or "comparable sales" should not be used without explaining what they mean and why they are important. These and other words that the assessor uses every day may not be understood by the average property owner. The goal is to inform the public, not to confuse it. Periodically asking questions will help determine if the property owner understands the material. The assessor must be willing to explain any material that the property owner finds confusing. Even though the assessor is trying to simplify the process, the assessor must not be perceived as being condescending, and should always treat the property owner with dignity and respect.

The assessor needs to be aware of the level of knowledge of real estate brokers, appraisers, and other assessors. Most of these professionals will be familiar with the assessment function and the related technical language. There will always be individuals that do not have the same level of experience and understanding as the assessor.

One of the principle duties of the assessment office is to educate the public about the property assessment function. Any effort to make the assessment process easier to understand will increase the public's appreciation of and cooperation with the assessor's office.

#### **FLEXIBILITY**

The assessor will be dealing with people with a wide variety of knowledge of the assessment function. Some people will have no understanding of the assessment function, while others will be as sophisticated as the assessor. Therefore, the assessor must have the flexibility to be able to deal with these varied groups. In some cases, the assessor will have to meet with one property owner who has no knowledge of assessment, followed by a meeting with a very knowledgeable property owner.

Being flexible is the key to dealing with individual property owners. If a property owner has information that affects the assessment or shows an error, the assessor must admit the mistake and correct the error. The assessor should not present a rigid and inflexible image. This does not mean the assessor "caves in" to the property owner. It means that the assessor approaches each situation with an open mind and a willingness to admit and to correct a mistake. For example, if the property owner has sales that the assessor was not aware of or can show that the assessor has the wrong lot or building size, the assessor must have the flexibility to admit the mistake and make the appropriate correction. However, if the property owner has no new information or cannot show any errors in what the assessor did, the assessor must not change the assessment just to avoid controversy.

#### **PATIENCE**

Patience is another important characteristic in the public relations process. The assessor will encounter many circumstances and individuals that will test the assessor's patience. The ability to remain calm and understanding in the face of trying situations will greatly increase the assessor's effectiveness in dealing with the public.

There are many situations that will require patience. The assessor may have a number of property owners who have similar questions or similar complaints coming into the office or calling on the phone on the same day. Each property owner must be treated with dignity and shown the same degree of attention and interest, even though the assessor may have answered the same question or complaint numerous times.

Property owners may not be able to clearly state their questions or to quickly get to the point. Most people know very little about property assessment. Because of this lack of knowledge, it may be difficult for property owners to say what they mean. The assessor must be patient and allow property owners to state their concerns in their own words. In trying to rush the property owner or jump in with an answer, the assessor may confuse the property owner or answer the wrong question. The assessor may also have to go over an answer several times before the property owner completely understands what the assessor is saying.

These techniques form the basis for good public relations. The assessor who can master these techniques will build a spirit of goodwill, understanding, and trust with the public that will make the assessment process easier for everyone. The assessor should strive to constantly improve these techniques, and periodically evaluate the performance of the assessor's office and note those areas that need to be improved. Improving public relations is a continuous process that will pay great dividends.

## **APPLYING THE TECHNIQUES**

The individual techniques listed in the previous section are the basis of good public relations. However, these techniques are rarely used alone. The assessor will usually apply a combination of some or all of these techniques to the individual situation. This section will deal with how to apply these techniques to the various public relations situations of the assessor's office.

## **AVOIDING CRIMINAL TRESPASS**

The 1995 Act 451 revised Wisconsin Statutes Section 943.13 and changed the definition of what constitutes trespassing. In the past, trespass law required the property owner to post the land with "no trespass" signs before someone could be charged with trespassing. Current law defines a trespasser as one who enters any enclosed, cultivated or undeveloped land of another without the express or implied consent of the owner or occupant. No provision was made in the law to exempt assessors or any other public official from obtaining express or implied consent before entering another's land.

The trespass law, which was signed November 12, 2009, entitles the assessor to enter a property once during an assessment cycle unless the property owner authorizes additional visits. There are conditions regarding the entering of property. For more complete information regarding those conditions, please refer to page 19-1 of this manual. If the property owner denies the assessor access to the property, the assessor must maintain a list of denied entries

## **Understanding Express Consent and Implied Consent**

**Express consent** is positive, direct, unequivocal consent made verbally or in writing from the property owner or occupant to the assessor. Express consent requires verbal or written permission from each property owner or occupant. Obviously, this is impractical for mass appraisal. An alternative to express consent is **implied consent**.

According to Section 943.13(az), Wis. Stats., 'Implied consent' means conduct or words or both that imply that an owner or occupant of land has given consent to another person to enter the land. One of the circumstances that Section 943.13(1s) mentions to help determine whether a person has implied consent or not is to examine "whether the owner or occupant acquiesced to previous entries by the person or by other persons under similar circumstances." This means if the assessor has been permitted access from property owners or occupants in the past, the assessor has implied consent to lawfully enter the land again. This consent continues until the property owner or occupant denies access. The assessor must be aware of new property owners or occupants as continued access relies on continued ownership.

## **Obtaining Implied Consent**

An assessor can obtain implied consent by notifying the property owner or occupant that assessment staff will be entering their lands at a future date to perform assessment duties unless a written refusal is provided stating assessors are to keep off their land. Once the assessor sends proper notification and a reasonable response period elapses, the assessor can then conclude the property owners who do not provide written refusals have provided their implied consent.

Property owners or occupants who respond to the assessor's notice and refuse permission to enter their land can be sent a certified letter notifying them that the refusal may result in forfeiture of their right to appeal their assessments to the board of review as stated in Section 70.47(7)(aa), Stats. You can find a sample of a certified letter in Chapter 18.

## **Practical Suggestions to Obtain Implied Consent**

- Notify property owners that you will be assessing in a particular area of the municipality on a certain day of the week.
- Provide your telephone number on the notice so the property owner can schedule a time to meet with you for the inspection.
- Publish a notice in the local newspaper of the dates you intend to view property and explain how to arrange appointments.

Regardless of whether assessors have implied or ex press consent to view pr operty, all assessors are recommended to consider the following:

- Enter properties by going directly to the dwelling entrance to identify yourself.
- Use some type of photo identification and notice from the municipality authorizing your inspection.
- If possible, have identification on your vehicle-such as "Municipal Assessor."
- Notify the local police or sheriff of your presence in a particular area and explain your activities.
- Do not enter any buildings or dwellings without consent directly from the property owner.
- Do not remain on the land after a property owner asks you to leave.
- Do not enter lands after darkness or at unreasonable times of day, except by appointment with the property owner.
- Do not enter dangerous or potentially confrontational areas alone.

#### PERSONAL CONTACTS AND TELEPHONE CALLS

Personal contacts and telephone calls are the most frequent opportunities that the assessor will have to apply public relations techniques.

As mentioned previously, the assessor should be available to handle personal contacts and phone calls. The full-time assessor will have established regular office hours to handle these contacts. The part-time assessor may consider establishing office hours or a specific time to handle personal contacts. The assessor should promptly respond to any personal contact or phone call. If the information is readily available, the assessor might be able to answer the question immediately. If it will take some time to gather the information, the assessor should tell the property owner this and get back to them as soon as possible.

The assessor should consider the following suggested steps when dealing with a personal contact or telephone call:

1. **Listen** – Allow the property owners to state everything that they feel is important. Give the property owner your undivided attention. The property owner considers it important, and you should too. You may want to take notes of what is said to help you understand the request and to respond. If this is a personal contact, meet in an office, conference room, or some area that is free of distraction.

- 2. **Ask** "Is there anything else?" Give the property owner every chance to provide new information or ask questions. You want to get everything out in the open at this time. You don't want to think that you have solved the problem only to have the property owner bring up new information or questions that require you to repeat your answer or redo your work.
- 3. **Restate the issue** State in your own words what you understand the issue to be. This gives you the chance to express what you feel is the problem or request. This also gives the property owner the chance to correct any misunderstandings you may have. In many cases, the property owner may not be perfectly clear in stating the problem or request. Restating the problem in your own words helps to ensure that both you and the property owner understand the issue.
- 4. **Address the issue** This is where you provide the property owner with the information that is requested, explain how the assessment was developed, or respond to the issue. If you are explaining the assessment, make sure that you have all the information that you based the assessment on available for the property owner to see. Go over that information with the property owner to help them understand it. It is important to be prepared to spend as much time as necessary to assure the property owner understands the assessment. A strong effort at this step to ensure the property owner understands the assessment will often mean one less appeal to the Board of Review.

The assessor must also remain flexible. The property owner will occasionally bring forth new information or point out errors that the assessor was not aware of. The assessor should consider this information and, if the information warrants, change the assessment accordingly. If the information does not justify a change in the assessment, the assessor must be prepared to explain why the assessment will not be changed.

Not all problems can be solved immediately. The assessor may need to reinspect the property or review the assessment. If a decision has to be postponed, the assessor should explain what additional information is needed and how long it will take to reach a decision. The assessor should set a specific time when a decision will be reached and then follow through. Only in rare situations should the assessor not keep the deadline.

There will also be problems that cannot be resolved when the assessor and the property owner cannot agree and the issue will have to go to the Board of Review. The assessor should explain what the Board of Review is and how it works so that the property owner will be prepared to present relevant testimony. There will be times where the assessor does not have the authority to act. For example, sometimes the property owner will contact the assessor after the property owner has received the tax bill. The assessor cannot change the assessment at this time, and can explain the property owner's appeal rights under the Statutes.

One other point should be mentioned regarding personal contacts. This concerns the assessor's inspection of the property owner's property. When the assessor inspects the property, the assessor should show consideration for the property owner's rights and feelings. During a revaluation, the assessor can use the newspaper and other media to publicize the revaluation and schedule an appointment only for properties that the assessor is otherwise unable to gain entrance. When scheduling an appointment, the assessor should state the purpose of the visit, what will be inspected, what the assessor will do, how long it will take, and what information will be needed from the property owner.

For example, assume that the assessor wants to inspect a new garage built on the property owner's property. The assessor may schedule the appointment as follows: "Good afternoon Mr. Jones. This is John Smith, assessor for the City of Badger. I am doing my annual inspection of new construction in the city. I have a building permit that indicates that you have built a new garage. I would like to stop by your property next week to inspect your garage, to check the measurements and the type and quality of construction. This inspection will take approximately one hour. I would also like to look at any building plans, contracts, bills, or receipts that you have for the garage. What time would be convenient for you?" This gives the property owner a clear idea of what the assessor will be doing and how long it will take. This should make the property owner feel more comfortable about the assessor's visit.

When visiting the property, the assessor must treat both the property and the owner with respect and courtesy. If the assessor has to do some outside measurements before inspecting the interior of the home, the family should know that the assessor is there. Assessors must be careful around shrubbery, trees, and new grass, and, if the ground is muddy, make sure their footwear is clean before entering the home. These are simple, common sense procedures. However, the assessor can easily destroy the property owner's goodwill by breaking a branch on a favorite tree or walking on a freshly cleaned carpet or floor with muddy shoes.

## WRITTEN CORRESPONDENCE: LETTERS AND NOTICES

Letters and notices are the second most frequent contact with the public. Written correspondence allows time to research issues before responding. Letters and notices, however, generally require more time. Written correspondence should be used when it is important to "set the record" for an official notice or when a decision needs to be documented. Correspondence is especially important when setting up an appointment or when promising a property owner that a change will be made.

## **INITIATING CONTACT**

Sometimes assessors need to initiate contact with property owners. Assessors should initiate contact with property owners before starting a revaluation. Contact can be in the form of a notice in the local paper or a notice included with a recent tax bill. This initial contact also helps assessors avoid being charged with criminal trespass (see page 13-5). After notices are sent or posted, some assessors choose to leave cards on the doors of property owners who were absent at the time the assessor attempted an interior inspection. These cards request the property owner to contact the assessor's office within a specified period to set up an appointment. Sending a letter instead of leaving cards may provide better service to property owners.

## **CORRESPONDENCE**

The following is suggested language for a call-back appointment for an interior inspection.

Date Mailed: February 1, 2004

Dear Property Owner,

The Town of Badger Assessment Office is performing a revaluation of all property for 2004. Because you were not available when we arrived for an interior inspection at [address], we would like to schedule an appointment. Please call our office at [telephone number] between the hours of [hours], Monday through Friday, to schedule an appointment.

We need to perform interior inspections before [date] to complete our work. The inspection will consist of walking through and around your property to measure and list. The inspection should take less than 40 minutes.

Please note that failure to make an appointment may be considered a refusal to allow an interior inspection in which case we will estimate the quality, condition, and attributes of the interior of your property.

If the property we are inspecting is rental property, please inform your tenants about the inspection.

Your cooperation will help ensure a fair assessment process throughout the municipality.

Sincerely,

Assessor Town of Badger Assessors may want to address other issues in their letter (see the PUBLIC RELATIONS IN REVALUATION section in this chapter).

Another strategy to address other issues is to write a short letter and simply wait for property owners to call for an inspection appointment. For example, if the property owner wants the assessor to show special identification upon arrival, then the assessor and property owner could agree on using a code word or phrase when they meet. Moreover, the assessor may want to know if an adult will be present if the property owner cannot attend the inspection. Issues like these are best addressed over the telephone.

If the assessor does not receive a response to a letter similar to the above sample letter, then it is necessary to send certified letters to these property owners explaining the consequences of refusing a property inspection (failure to respond within a reasonable period may be considered a refusal). Certified letters could also be sent to property owners if the assessor does not receive a response to a card or notice left at the property owner's door, or if the assessor receives a verbal refusal denying an inspection. Even after certified letters are mailed to property owners, assessors must allow property owners the opportunity to schedule an inspection within a reasonable period (see Chapter 18 for detailed instructions).

## **ANSWERING LETTERS**

A time limit for answering letters should be established. Unless there are unusual circumstances, all letters should be answered within 10 days. The assessor will improve public relations by providing prompt written response to letters. The assessor should always respond to a letter in writing unless a simple question is asked. For example, if the property owner writes a letter asking for the assessed value, the assessor may handle that request through a telephone call, and then note on the letter the date of the phone call, who the assessor talked to, and what was said.

The assessor should keep a correspondence file containing the original letter and a copy of the response. Correspondence may be kept in one file, or with the individual property file. The advantage of having a correspondence file is that the assessor has all correspondence in one place for easy reference and can use previous letters as models for future letters. The advantage of keeping the letters with the property file is that each time the assessor looks at the file all correspondence relating to the property is immediately available. An alternative is to maintain a correspondence log which contains the subject of the letter, the date received, the date the response was sent, the author, and the name or number of the property file in which the correspondence is kept. This way the assessor can keep the correspondence with the property file and can look through the log to find the location of letters written on similar subjects.

When answering a letter, the assessor can follow this three-step approach:

- 1) Research
- 2) Write
- 3) Revise

## RESEARCH

The first part of this step is to determine what information is being asked for in the letter. At times, the letter may not clearly state what information is requested and the assessor will have to contact the property owner to clarify the issue. For letters requesting a great deal of information, the assessor should list the points covered in the property owner's letter and check them off as the research is done and the letter is written. This will ensure that the assessor provides all of the requested information. Since most of the letters will be requesting information regarding the property assessment, the major sources of research will consist of the property assessment files, the Wisconsin Property Assessment Manual, and Chapter 70 of the Statutes. The assessor will need to refer to the individual property files to explain the assessment and may need to refer to the Manual and Chapter 70 to explain the procedures and laws. Specific parts of the Manual or Chapter 70 may need to be quoted to explain the assessor's actions. After determining the issue and gathering the necessary information, the assessor is ready to write the letter.

## **WRITING**

There are many formats that can be used to write a letter. The correct format is the one that the assessor finds to be the most effective. The following format is recommended for the assessor's use. If the assessor does not find this format effective, there are numerous sources available on writing techniques in books or on the Internet.

**Opening** – The first paragraph needs to identify the issues or questions. The assessor should try to establish a feeling of empathy, or understanding, for the property owner's situation.

**Answer the Questions** – After acknowledging the property owner's question and building a feeling of understanding the assessor should proceed to answer the questions or address the issues. The response should completely answer the questions. Avoid going into too much detail or getting so technical or the owner will get overwhelmed and confused. Explain the assessment without going into a lengthy explanation of the assessment process. It is not always easy to know what is enough information and what is too much information. This can only be learned through experience.

**Closing** – After answering all the questions and addressing all the issues, close the letter by rebuilding goodwill. Offering to meet with the property owner or providing additional sources of information will show goodwill.

The following sample letter and response demonstrate how this format can be used.

John Jones, Assessor City of Badger

Dear Mr. Jones:

I have just received my notice of changed assessment that shows that my assessment has doubled since last year. I cannot understand how my assessment could have increased so much when the property has not changed at all since last year. I am a retired person who does not have a lot of money to spend on increased taxes. Please lower my assessment back to what it was.

Jane Smith

Jane Smith 2408 Green Acres Drive Badger, WI

Dear Ms. Smith:

Thank you for your letter regarding the notice of changed assessment for your property. I can certainly understand how a person on a limited income would be concerned over a doubling of the assessment.

My staff has made a revaluation of all of the property in the city this year. The purpose of the revaluation was to have all assessments at market value and to correct any inequitable assessments. Market value is the amount that a property would sell for if placed on the open market. Your assessment is based sales of similar properties in the city. Your assessment increased from \$37,000 to \$75,000, an increase of 103%. The average increase for the entire city was 101%. I will be happy to meet with you to further explain how your assessment was arrived at.

You also may appeal your assessment to the Board of Review. You will need to contact the clerk to get an appeal form and schedule a hearing at the Board of Review. Please complete the form and bring it to the Board of Review.

The problem of property taxes has become an increasing concern of the elderly. The State of Wisconsin has developed two programs to help the elderly with their property taxes. The Department of Revenue can provide you with information on the Homestead program at (608) 266-1961. The Property Tax Deferral Loan Program provides loans of up to \$2,500 to help qualified individuals age 65 or older pay their property taxes. For more information or a loan application, contact the Wisconsin Housing and Economic Development Authority at (800) 755-7835.

I hope this information is helpful to you. Please feel free to contact me if I can be of further assistance.

Sincerely,

John Jones

In the opening paragraph, the assessor acknowledges the property owner's letter, shows understanding, and sympathy for the property owner's situation.

The following paragraph explains why the property owner's assessment increased. The assessor does this without getting technical and offers to meet with the property owner to provide more detailed information.

The next two paragraphs provide the property owner with additional options. One paragraph explains the property owner's right to appeal to the Board of Review. The other paragraph informs the property owner of possible financial assistance for handling the property taxes.

The closing paragraph attempts to rebuild goodwill by offering further assistance. Throughout the letter, the assessor attempts to establish a feeling of understanding, assistance, empathy, and availability. This will help to build good public relations between the assessor and the property owner.

## **REVISE**

One of the greatest faults in writing is attempting to write a perfect letter on the first try. The assessor should expect to have to revise the letter. Trying to write a perfect letter can inhibit the writing process. It usually works best to get everything down on paper and then revise it. Revising consists of correcting spelling, grammar, and punctuation. During the revision process, the material can be rearranged or additional information can be added for greater clarity.

This material is meant to be an introduction to the basics of the writing process. There are numerous resources and courses available to the assessor who wishes to become more skilled in the writing process.

#### SPEAKING ENGAGEMENTS

The primary contact with individual property owners is through personal visits, phone calls, and letters. The advantage of these contacts is it ensures the property owner understands the assessment. The disadvantage is that only one property owner is reached at a time and the message has to be repeated. Speaking engagements provide the opportunity to reach a large number of property owners with the same message. The assessor can take advantage of opportunities to speak before various groups to improve public understanding and cooperation.

Numerous groups and civic organizations can be addressed. These include business organizations such as the Chamber of Commerce, civic organizations such as Kiwanis and Rotary Clubs, as well as organizations such as senior citizen groups and neighborhood ownership associations. The type of organization being addressed will dictate the type of information to be conveyed. When addressing a business organization, the focus will be on the assessment of commercial property; for a senior citizen's group, the emphasis will be the assessment of residential property and property tax relief programs designed for the elderly.

The assessor should limit the discussion to the basic functions of the assessor's office and the assessment process. The assessor should explain what an assessment is, how it is determined, what market value is, what uniformity and equity are, and how an assessment is contested. Trying to cover too many topics or details will tend to confuse the audience rather than increase the public's understanding of the assessment process. The type of audience and the amount of time available will dictate the topics and the depth of coverage.

## **MEDIA CONTACTS**

Occasionally, the assessor will receive inquiries from the media about the assessment process. This is particularly true when there is a change in a large value property, such as a shopping center or office complex, a change in a specific neighborhood, or a revaluation. Media contacts are an opportunity to get assessment information to many people at one time. Providing the media with accurate and relevant information may reduce the number of phone calls and letters to the assessor's office.

The most important factor in dealing with the media is to have the correct facts. Public relations can be seriously damaged if the assessor is quoted in the newspaper giving one set of facts and later states a different set of facts. If unsure of the facts, the assessor should say so and promise to look into the situation and get back to the media. Since almost everything in the assessor's office is a public record, and open to public inspection, the assessor should not make it difficult for the media to obtain information. Being open and honest with the media will increase the public's confidence in the credibility and competence of the assessment office.

The assessor should avoid commenting on areas that are not part of the assessor's duties or responsibilities. The assessor needs the cooperation of other departments and officials to perform the duties required of the assessment office. This cooperation can be lost or damaged if the assessor issues statements that involve the functions of other departments. Tax bills are prepared by the clerk or treasurer, refer all tax related inquires to them. This will prevent the assessor from making erroneous statements that could frustrate or irritate the property owner and the other official.

There are times when the assessor can use the media to inform the public. The media can be used to inform business owners of the need to complete the statement of personal property. When changing the assessments in one area or for one type of property, the media can inform the public of what is being done and the reasons for it. The media can inform property owners of what the Board of Review is and how the property owner can prepare for the hearing. The assessor should utilize the media as much as possible to keep the public up to date on what is being done by the assessment office.

Use of the media is an effective way to disseminate public information. This is especially true during a revaluation when the public anxiety is at its greatest. By providing updates during the revaluation, the assessor can ease the public's anxiety and gain the understanding and cooperation needed to make the revaluation run smoothly. The use of the media during the revaluation is discussed in the next section.

## **PUBLIC RELATIONS IN REVALUATION**

The revaluation offers the assessor the opportunity to use all of the public relations techniques discussed in this chapter. The assessor will have to master the techniques of availability, honesty, listening, appropriate language, knowledge of facts, flexibility, and patience. These techniques are applied to personal contacts, phone calls, letters, speaking engagements, and media contacts in order to perform an effective revaluation. The various public relations efforts can be divided into three steps: before, during, and after the revaluation.

## BEFORE THE REVALUATION

The assessor should use the media to inform the public of what the revaluation involves. A press release or information statement should be issued to the local newspapers that contains the following information:

- 1. Explain why the revaluation is necessary, e.g., to comply with s. 70.05 Wis. Stats.; because there are inequities between types and classes of property; because there are no property record cards; or the cards are outdated.
- 2. Explain who will do the revaluation. Is it the assessor or an appraisal firm? If it is an appraisal firm, explain how and why it was selected and the experience of the firm and the individuals involved. Include pictures of the individuals who will be doing the field work, even if they are members of the assessor's staff.
- 3. Explain how the revaluation will be done. Explain the steps involved in the field review, such as, the measuring of the improvements and the interior inspection. Explain what elements of the property are important and why. Explain what market value is and how it is determined.
- 4. List the date that the revaluation will start and when it will end. State when the Notices of Assessment will be sent. Explain what the "open book" is and when it will be held.

The assessor may also arrange to be on local radio talk and public affairs shows to explain the revaluation process. If the community has cable television with a local access or government channel, the assessor should arrange to appear on that channel to explain the revaluation. The assessor can also arrange to appear before local civic groups and other organizations, and should consider providing a booklet containing the above information to distribute to the property owners.

The more information the assessor can convey before the revaluation, the smoother the revaluation will go. If the property owners are well informed about what to expect, they will be more cooperative and understanding during the revaluation. NOTE: If a private appraisal firm is performing the revaluation, the firm's representative or project supervisor must be deeply involved in the public relations effort. The assessor should still remain involved in the public relations aspect of the revaluation. Since the assessor will have to live with the results of the revaluation for a number of years, good public relations should be are practiced during the revaluation. The assessor needs to know what was said and why so that the assessor will be able to explain the revaluation in future years.

The trespass bill, which was signed November 12, 2009, states in part "Before a city, village, or town assessor conducts a revaluation of property under this paragraph [Section 70.05(5)(b) Wis. Stats.], the city, village or town **shall** publish a notice on its municipal Web site that a revaluation will occur and the approximate dates of the property revaluation. The notice **shall** also describe the authority of an assessor, under Section 943.13, Wis. Stats. and Section 943.15, Wis. Stats., to enter land. If a municipality does not have a Web site, it **shall** post the required information in at least 3 public places within the city, village or town." (Emphasis added)

#### **DURING THE REVALUATION**

It is important that someone from the assessor's office is available to property owners who have questions during the revaluation. The assessor, or another individual, should have a thorough knowledge of the status and process of the revaluation to be able to answer the property owners' questions.

Progress reports to the public are important during the revaluation. These reports keep the public informed of what is happening, what areas have been field reviewed and what areas are next to be reviewed. The assessor should keep the public aware of the time schedule of the revaluation. Is it on schedule or not? If the project is not on schedule, what is the reason and when will the project be completed.

The assessor should provide "call-back" cards or send letters to those property owners who are not home during the field review. (See INITIATING CONTACT).

#### AFTER THE REVALUATION

After the new values are determined, assessment notices are sent to property owners as required by Wisconsin Statutes section 70.365. When the assessment has changed from the previous year, a notice must be sent to the property owner. This should cover all property when a revaluation is performed. The assessor should inform the property owners of what the average increase was for the municipality and for each class of property.

The assessment roll is a public document. The assessor can make the assessment roll available to the public by publishing it in the local newspaper. Some communities have copies of the assessment roll at various locations throughout the municipality, such as banks or libraries. The assessment roll should be available for property owners to review their assessment and compare it with their neighbors. This may eliminate a lot of questions that property owners will have concerning the fairness of their assessment and will allow property owners to point out obvious errors to the assessor.

An "open book" session must be held each year so the property owners can talk to the assessor or those who have performed the revaluation. This allows property owners to discuss the factors that affected the value and give the assessor the chance to correct any errors that were made. The assessor must be thoroughly prepared for the "open book." This means that all property record cards should be accurately completed and available. The assessor should have any land value maps, sales information, or other information that will help the property owners understand how the assessments were derived.

The assessor might consider meeting with civic groups and neighborhood associations. This will allow the assessor to explain what the revaluation accomplished and how different classes of property and different neighborhoods were valued.

#### CHAPTER 14

# ASSESSMENT/SALES RATIO ANALYSIS

This chapter discusses the use of assessment/sales ratios as a tool for measuring and improving real estate assessment. A major objective of assessment/sales ratio studies is to determine the degree of assessment uniformity. The ratios also assist in measuring the degree to which assessments conform to the statutory mandate of market value assessments.

The first half of the chapter discusses the selection of appropriate sales to be used in analysis. The second half of the chapter discusses development of the assessment/sales ratio and various statistical analyses that can be performed to evaluate the quality of assessments for a given municipality.

#### INTRODUCTION

Statute 70.32 requires that assessments be based on market value. Market value assessments ensure that the property tax burden will be equitably distributed according to the statutory mandate. Typically, the best indicator of market value is the price for which a property recently sold. Comparing the current assessed value of a parcel with the sale price for that same parcel provides a good measure of whether the goal of market value assessment has been met. When this process is applied to multiple sales in a municipality, an assessment-to-sales ratio emerges that provides important information on whether the municipality is meeting the statutory requirement of market value assessments.

Ideally, each and every sale would be compared to assessed value, thereby contributing to the assessment/sales ratio. However, not all sales meet the criteria of arms-length transactions. As discussed in Chapter 7, those sales that don't reflect market value should not be used in the sales comparison method, nor should they be used in developing the assessment/sales ratio. The following section discusses how to evaluate sales data to ensure that only those sales most reflective of market value are selected for assessment analysis.

#### SALES DATA

A good source of sales data is the real estate transfer return, which is filed at the County Register of Deeds office. The Supervisor of Equalization is provided with these returns and in turn provides a copy to the local assessor. Assessors are asked to provide specific data for each sale. In addition, assessors are asked to identify those sales that do not meet the criteria of an arms-length transaction and sales that, for any other reason, may not be representative of market value. See Chapter 17 for further information on the electronic real estate transfer return.

In using sales data to determine assessment levels, it is essential that the sales meet certain requirements. Each sale included must arise from a situation in which the buyer has alternatives available and the seller is not dependent upon a single purchaser for the disposal of the property; transfers in which there is any element of compulsion on the buyer or the seller must be eliminated.

In general, sales conveyed through warranty deed or land contract are most likely to yield market values. Experience indicates that in many areas quitclaim and other types of deeds are largely used for involuntary and convenience transfers and those in which the consideration is indeterminate.

The information collected through the electronic transfer return system will enable the assessor to evaluate many of the sales however additional information will frequently be required. The assessor should contact sales agents, lenders, buyers, sellers, and any other relevant parties, to ascertain whatever additional information may be required to determine whether or not a market value transfer occurred. A sample letter is included in this section to assist assessors in gathering additional data for recent sales.

The following two sections discuss the types of transactions presumed to be unsuitable for use in an assessment-sales ratio study. Sales may be unusable because they fail to meet the definition of 'arms-length transaction' or they may be rejected because the terms of the sale make it difficult or impossible to accurately isolate the value of the land and improvements. The reasons for rejecting recent sales are summarized in the grid 'Reasons to Reject Sales for Market Comparable and/or Ratio Purposes' found later in this chapter. *Note: When valuing agricultural land please refer to Chapter 11*.

14-1 Revised 12/10

## **UNUSABLE SALES DATA**

## **Transfers Involving Duress**

Buyers are most commonly under compulsion when it is necessary for them to acquire a particular parcel of real estate for which no substitute is available. Sellers are most commonly under compulsion when they have a very short time frame in which they must dispose of the property or face significant economic consequences.

Transfers to the federal, state, county, or local governments and to public utilities generally should be excluded. The exclusion of all transfers to any government for the purpose of a right-of-way is generally advisable. Although condemnation proceedings are supposed to establish the fair market value of property taken under the right of eminent domain, such transfers of title are frequently complicated by extraneous considerations and hence are excluded.

Transfers made to avoid the foreclosure of a mortgage or to effect the payment of some other debt to the grantee are deemed to be under compulsion. Deeds given by an administrator, executor, or trustee of a decedent's estate also are not useable.

Compulsion ordinarily characterizes the sale of real estate by judicial order, decree, or proceeding. Foremost in this category are sales in foreclosure of mortgage and trust deeds, and sales by receivers, commissioners, masters in chancery, bailiffs, or other court officers. In the past sales by banks, insurance companies, building and loan associations, mortgage companies, and the like, that were acquired through foreclosure proceedings were traditionally considered non-market sales however these should be considered in light of other market activity. If these sales represent the predominant activity in a given neighborhood, they may well represent current market value and should therefore *not* be excluded.

## **Transfers Between Related Parties**

Transfers involving duress are not the only types that fail to meet the tests of a fair and voluntary sale. Transfers between relatives and corporate affiliates also are not acceptable because of the close connection between the buyer and seller. The presumption is strong, for example, that transactions between relatives do not result in an objective consideration of the value of the property such as is attained when unrelated buyers and sellers are involved. It is frequently true that deeds between relatives will mention a consideration, but the intangible elements associated with such a transaction are too difficult to evaluate to permit translating the entire consideration into monetary terms. Obviously when the deed states that part of the consideration is "love and affection" it is impossible to derive from it the cash value of the transferred property.

Similarly, a sale from one corporation to another when the two are in relationship of parent and subsidiary will often involve business transactions in which the consideration for the transfer is an item of purely incidental concern. For example, it may be designed simply to effect some adjustment in the books of account. On the same order are sales to insurance companies, universities, etc., when the property is leased back to the seller.

In such cases the sale price is not ordinarily a reliable evidence of market value because the price received is tied up with the amount of rental provided for by the lease.

Sales between relatives are ordinarily detected by the correspondence of surnames of the grantor and grantee. In smaller counties, the acquaintance of field workers and county officials with residents is useful in uncovering instances in which relatives have different surnames. It is impossible to detect all such transfers except through contact with the individuals involved in the transaction. There are cases in which people with identical surnames are not related and, in some sections of the country, where there are large numbers of people only remotely related but with the same surname. The rejection of all transfers having this characteristic has been known to eliminate a large portion of truly useable sales.

Detection of a relationship between corporations rests largely on the familiarity of the assessment staff with companies doing business in the community. There are relatively few such sales and they can usually be checked through questionnaires or other means.

14-2 Revised 12/10

## Sales to Nonprofit Institutions

Sales to charitable, educational, and religious institutions are subject to question because they are often made at less than market price. The grantors in some of these transactions are donors, their gift being in the form of a low price for real estate.

## **Transfers of Convenience**

The most common transfers of convenience relate to technical changes in the character of the title. For instance, a husband and wife change their titleship from tenancy in common to joint tenancy; to accomplish this the property is transferred to a third party who immediately reconveys to the husband and wife in joint tenancy. Another typical case occurs when a property owner deeds the real estate to a third party to avoid a financial judgment.

The greatest difficulty is in identifying that a convenience transfer has occurred. One way is to sort transfers by legal description and examine those parcels that have transferred multiple times during the year. Transfers to avoid a judgment can be located by a search of the judgment record under the name of the grantor.

#### Transfers of Doubtful Titles

When transfer of title is made without a warranty there is a serious doubt that the title is good and not open to question. If the deed specifies that the grantor warrants or "will forever defend" the title, then the transfer presumably gives good marketable title. Under certain conditions, other forms of deeds may also be taken as evidence of the transfer of good title. A trustee's deed very often does not give a warranty because the trustee insists on limiting personal liability to the period of the trusteeship. In these cases it is usual that the deed is accompanied by an abstract and opinion of title, or by a title guarantee insurance policy. Furthermore, the deed usually is given in fulfillment of a contract for sale wherein it has been specified that a good title be transferred by the deed.

In many instances, where the grantor wishes to avoid personal liability of any sort, good title is transferred by a quitclaim deed. The marketability of such title is established by means other than the deed itself. This evidence is usually difficult to discover. However, if the existence of a title guarantee policy can be established, the transfer can be accepted. Often large and valuable properties are transferred by a deed without complete warranty or by quitclaim. Such transfers, if they meet all other requirements, should be included in the sample. For the class of property typically transferred by quitclaim deeds, selecting sales exclusive from warranty deed transfers would often result in a sample too small to be used with confidence. The procedure generally should be to examine only those quitclaim transfers having large considerations and then obtain by interview or questionnaire the evidence necessary to determine whether or not the particular transfer should be included in the sample. Whenever a contract for deed has been filed the necessary information is available from that document.

14-3 Revised 12/10

Where the grantee (buyer) is any one of the following types of parties, the transfer is excluded. Where such a party is grantor (seller), the transfer is excluded in the cases marked "Omit" and included in cases marked "Include."

Figure 14-1

Parties	As Grantor	As Grantee
Administrator	Include	Omit
Executor	Include	Omit
Lending agencies (Banks when not acting as trustees, mortgage companies, building loan associations, insurance companies)	Include	Omit
Non-profit organizations (Religious, fraternal, educational, charitable)	Include	Omit
Family and corporate affiliates	Omit	Omit
Guardian	Omit	Omit
Conservator	Omit	Omit
Master	Omit	Omit
Commissioner	Omit	Omit
Receiver or trustee in bankruptcy or equity	Omit	Omit
Sheriff	Omit	Omit
Bailiff	Omit	Omit
County Clerk (Tax Deed)	Omit	Omit

## **Other Exclusions**

- Trades an exchange of property between the same parties.
- Convenience transfers transfer and reconveyance of the same property.
- Transfers where re-recording or correction of errors has occurred.
- Transfers of cemetery lots.

١	Jame	and	A	dd.	ress
Ι.	Name	ann	$\neg$		しいつつ

Dea	ar;
Ass	u have recently been involved in the sale/purchase of the property indicated below. Please assist the sessor's Office by completing the data requested in this correspondence. Your information along with er sales will be used to develop valuation models of similar properties in the municipality.
offi iter An	e information listed below was obtained from the real estate transfer return that was recently filed with our fice under Wisconsin Statute 77.21. Please correct any of the information by crossing out the incorrect m(s) and writing the correct information next to it. y information you can provide will be appreciated. If a pro forma or operating statement is available, ase submit them also. If you have any questions concerning the information requested, please contact me.
	RCEL NUMBER: SITUS:
	RANTOR: GRANTEE:  LES PRICE (real estate only): SALE DATE:
Ple	ase answer the following additional questions:
1.	Do you consider this to be a fair market sale?YesNo If no, why not?
2.	Are the buyer and seller related in any manner?YesNo If yes, how?
3.	Was this sale an Arm's-Length Transaction <sup>1</sup> ?YesNo
4.	Was this sale part of a 1031 exchange?YesNo
5.	Do you anticipate additional expenses to bring the property in compliance with State, Federal and Local code requirements?YesNo If yes, please elaborate and state anticipated costs.
6.	State any other unusual circumstances concerning the sale.
7.	Reason for transaction
	How was this property advertised?
AN	IY INFORMATION YOU SUBMIT WILL BE USED FOR ASSESSMENT PURPOSES ONLY AND OPT CONFIDENTIAL TO THE FULL EXTENT ALLOWED BY LAW

# Yours truly,

Assessor Phone number Email address

1) An arm's length transaction is a sale between two parties neither of whom is related to or under abnormal pressure from the other.

14-5 Revised 12/10

## **DETERMINATION OF SALE PRICE**

After it has been ascertained with reasonable certainty that a particular transfer represents a useable transaction with a good marketable title, it is necessary to determine the amount of the consideration or sale price. In many transactions the considerations involved are definitely stated in the deed, parties to the transfer are unrelated, and intangible factors involved in the transaction do not seriously distort the stated price. However, there are numerous instances in which it is impractical to determine the consideration.

# Sales Where Rights are Reserved

Where sales are subject to long-term leases or when the deed reserves essential rights, such as a life estate, it may be impractical to convert the value of the reservation into dollars and add it to the stated consideration.

# Sales Including Chattel

There are numerous cases where chattels (machinery, household goods, furnishings, equipment, stock crops, etc.) are included in the sale: conversion of these into monetary terms presents serious difficulties. Hence, if the chattels are given as part of the purchase price, the transfer will ordinarily be omitted. An attempt may be made to evaluate these considerations through interview or questionnaire when the transfer is in a locality or a type of property inadequately represented in the sample. Thus, sales of hotels and multi-story apartments typically include furnishings and fixtures; the exclusion of all transactions involving these elements would preclude the use of most of the available evidence of the value of such property.

# **Exchange of Properties**

Another type of transfer in which determination of the consideration is impractical is the exchange of properties. The transaction may meet the necessary requirements, but since no conversion of the consideration to monetary terms is made, except for state transfer tax purposes, transfers involving trades are usually excluded. The consideration might be used when the sale is needed to expand the sample; in such instances, it should be checked by questionnaire or interview with one of the parties.

# **Sales of Partial Interests**

Transactions involving partial interests in real estate present several complications in the determination of the consideration. It is necessary to assume, of course, that the value of the entire interest is in proportion to the fractional part being sold. Fractional interests aggregating the entire equity in the property are often conveyed at approximately the same time; a memorandum record of such sales permits their consolidation to obtain the consideration for the entire property. As a working rule, interests of less than one-fourth of the whole should be excluded from the sample and the transfer of interests of one-fourth or more carefully examined to make sure that no element of compulsion was involved and that the price for the fractional interest may be imputed to the whole.

# **Liens Against the Property**

The determination of the selling price in each transaction from the official document on file in the recorder's office requires that the fair cash value of liens against the property be ascertained and, for those transfers where the instrument does not explicitly state the consideration, the amount of transfer fee be employed to fix a sale price within reasonably accurate limits. The consideration in a real estate transaction typically consists of cash or cash and the amount of outstanding encumbrances and liens against the property which existed prior to the sale but were not removed. A portion of the consideration may also consist in the present worth of all liens and encumbrances on the property at date of sale which are not removed by sale. Usually the deed is given subject to such liens and encumbrances or states that the grantee "assumes and agrees to pay" such obligations when due. These liens and encumbrances may consist of a mortgage or mortgages against the property which were not removed by the sale, delinquent taxes, and all delinquent and unmatured special assessments together with interest penalties and costs. A purchaser of real estate must eventually pay such obligations to obtain clear title, free of all liens and encumbrances. Thus, the consideration for a property in a hypothetical case might consist of the following items:

14-6 Revised 12/10

Cash	\$ 82,500
Outstanding mortgage at sale but not removed	52,107
Taxes and penalties	2,518
Unpaid special assessments and penalties	1,725
Total sale price	\$138,850

The breakdown of the purchase price is not needed in itself, but it is essential that none of the above elements be overlooked in determining the total sale price. Often the largest item is an outstanding mortgage, for which the amount remaining due on the sale date is stated in the deed or in the contract. When this amount is not specified, it is necessary to examine the mortgage itself to determine the terms of payment so that the indebtedness on the sale date may be computed. When a warranty deed is given subject to a mortgage and the amount involved is not expressly stated, a careful scrutiny must be made of the transaction to determine the amount that should be added to the consideration for the encumbrance on the property. If the warranty deed is given subject to a mortgage the final payment of which, according to its terms, is not due until after the date of the transfer, the amount of the outstanding indebtedness should be calculated on the presumption that all payments have been made according to schedule, provided that:

- a. No chancery bill to foreclose the mortgage is of record in the tract book,
- b. No release has been filed which would indicate that the mortgage was removed by the sale, whether in payment of the debt, i.e., in lieu of foreclosure, or otherwise.
- c. The record of tax payment does not show the property to be tax delinquent and hence does not suggest that the mortgage is in default.

If a warranty deed is given subject to a mortgage, final payment of which was due before the date of transfer, the tract book or other records should be checked for a release or extension of the mortgage. If the mortgage has been released, it may be presumed that the transfer was in lieu of foreclosure and that the grantor limited the warranty to protect against any possible liability in connection with the payment of the mortgage. If a record of extension is found, the amount of the outstanding balance should be determined according to the terms of the extension and treated as part of the consideration.

If neither a release nor an extension is of record, it is presumed that the mortgage is still in effect, but the amount of outstanding indebtedness is indeterminate unless information by questionnaire or interview from the grantor or grantee supplies a basis for definite determination.

It is also important at the same time to make certain that no release of the mortgage has been filed at or near the sale date. The phrase "subject to all mortgages, liens, and encumbrances of record" often is inserted in the deed as a formal protection for the grantor where, in fact, no outstanding liens or encumbrances exist. On the other hand, there are a few instances in which the deed fails to refer to an outstanding mortgage though such a mortgage exists and may or may not properly be part of the consideration. These cases require special study of the tract index or mortgage records and the pertinent documents therein referred to. In many instances no satisfactory conclusion can be drawn except on the basis of information obtained from a party to the transaction. Deeds frequently are given subject to the lien of taxes when taxes for all prior years have been paid and only those for the current year are involved. Typically, current taxes are less than 2 1/2 to 3% of the sale price and it is common practice to divide the taxes for the current year between the grantor and grantee by prorating them on the basis of the date of sale. Where there is an accumulation of delinquent taxes together with penalties and costs, this obligation may represent an important part of the purchase price. In determining this amount, particular attention must be given to the current practice, if any, with respect to the abatement of penalties. In certain communities, some purchasers have acquired property with a very large amount of accumulated taxes and penalties which they expect will be reduced through some sort of legal proceedings which will result in a compromise settlement.

14-7 Revised 12/10

The determination of the amount of special assessment obligations presents similar problems. Not only should all delinquent installments plus interest costs and penalties be included but also the present worth of all future payments to be made on existing warrants. In many localities, the face value of special assessment installments cannot be accepted as the amount required to liquidate them. Under some circumstances, bonds outstanding against those installments can be purchased at a fraction of their face value and used in payment of the installments at face value. Unless someone with a thorough knowledge of the condition can appraise the actual liability imposed by the assumption of these liens, the transfer must be discharged.

Chapter 14 Assessment/Sales Ratio Analysis

# **Plottage**

To accommodate a development or to expand an existing commercial, agricultural, or industrial operation it may be necessary to assemble adjoining smaller plots, often from different owners. This procedure may well create extra costs. Key parcels may command more than their independent values. For the whole to be worth more than the sum of its parts a higher and better use must be created. These sales require special study and if plottage has increased the prices paid for the individual parcels without creating a higher and better use, they should be rejected.

# **Irregular Assessments**

Transfers that must be rejected because of an irregular assessment are as follows:

- Transfers of property for which no assessment can be found.
- Transfers of part of a description (parcel) for which there is no separate assessment.
- Transfers of property where additions have been made to the improvements or the improvements removed between the time of assessment and the time of the sale.
- Transfers of property where additions will be made to the improvements after the time of sale and after the date of assessment when the value of the yet to be completed additions have been included in the total consideration.

**NOTE:** Transfers should not be rejected in cases where the assessment can be accurately divided or prorated to cover the identical property sold or where the sale price is so prorated in the deed that the price can be determined for the identical property assessed.

## **REJECTION CRITERIA**

Not all real estate transactions are arms-length sales and useable as comparable sales. Not all real estate transactions that are useable arms-length sales for comparative market analysis are appropriate for use in ratio analysis. Therefore, the Department of Revenue has established criteria for analyzing sales. These guidelines will assist the assessor in determining which sales are arms-length (useable market sales) and which sales are useable for ratio purposes.

Analyzing a sale involves determining if the sale price represents market value. According the *Uniform Standards of Professional Appraisal Practice*, the definition of market value is the most probable price which a property should bring in a competitive and open market under all conditions requisite to a fair sale, the buyer and seller each acting prudently and knowledgeably, and assuming the price is not affected by undue stimulus. Implicit in this definition is the consummation of a sale as of a specified date and the passing of title from seller to buyer under conditions whereby:

- 1. Buyer and seller are typically motivated;
- 2. Both parties are well informed or well advised, and acting in what they consider their own best interests:
- 3. A reasonable time is allowed for exposure in the open market;
- 4. Payment is made in terms of cash in U.S. dollars or in terms of financial arrangements comparable thereto; and
- 5. The price represents the normal consideration for the property sold unaffected by special or creative financing or sales concessions granted by anyone associated with the sale.

14-8 Revised 12/10

Sales may be rejected for use as an arms-length sale and for ratio purposes if a component of the "bundle of rights" is not present or the circumstances of the transaction produce a "sale price" which is not indicative of the full market value of the property.

Analyzing a sale in the "Provide Assessment Data" system is a 2-step process:

- 1. The assessor must determine if the sale is an arms-length (market) transaction.
- 2. The assessor must determine if the sale us usable for ratio purposes.
  - If the sale is rejected as an arms-length sale, it is always rejected for ratio purposes.
  - If the sale is usable as an arms-length sale, the sale and corresponding assessment must then be reviewed for ratio comparison. If the January 1 assessment is not representative of the property that sold, the sale should be rejected for ratio purposes.

The following description of reject codes reflects categories of real estate transfers which are typically non-market sales (i.e. rejected for arms-length). These descriptions are not rigid rules used to always reject sales. The assessor, during the sale verification process, needs to determine whether the specific sale is, in fact, a market or non-market transaction. If the assessor determines the sale is non-market, the most appropriate reject code should be used. If a sale has initially been rejected, but upon further verification is determined to meet reasonable market criteria, the assessor should notify the appropriate Equalization district office of their change in opinion, along with the basis for that change.

**Note**: The rejection code shown in parenthesis after each reason corresponds to the rejection codes assigned by DOR to identify the reason a sale is not being used in the assessment process. These codes are entered into the automated PAD system by local assessors and DOR staff in order to identify the reason that a sale submitted through the property transfer return system is not appropriate for use in valuation. This process is further discussed in Chapter 14. Instructions for using the PAD system in sales analysis can be found at <a href="http://www.revenue.wi.gov/eretr/training/viewpad.pdf">http://www.revenue.wi.gov/eretr/training/viewpad.pdf</a>

#### **INSUFFICIENT MARKET EXPOSURE** (REJECT SERIES 10)

## Fulfillment of Land Contract (Reject Code 11)

If the original land contract was established in a prior year, the deed in satisfaction should be rejected. If the original land contract and the deed in satisfaction are occurring in the same year, the original land contract should be used if it is an arms-length sale in other regards.

#### Gift (Reject Code 12)

A transfer of this type is not a sale at all but a transfer of title made without compensation. It may be a total or partial gift, but if the transfer is made without full consideration, the sale should be rejected.

## To an Exempt Organization or Government (Reject Code 13)

This type of transfer is more likely to be a reject if the exempt (charitable/non-profit) organization or government body is purchasing the property. Many times the "sale" to such an organization is part gift due to a donated value. Transfers to a government agency may be forced sales, such as condemnation or tax deeds. If the government is acquiring the property for specific purposes the sale price may include other compensation such as damages.

14-9 Revised 12/10

#### **Exempt from fee** (Reject Code 14)

Transfers that are exempt from the Real Estate Transfer Fee are by definition not arms-length transactions. The exemptions are found in Chapter 77.25 of the Wisconsin State Statutes. Some transfers that are exempt from the payment of fee are more clearly defined in other reject codes on this list (such as correction deeds, foreclosure, etc.). Those types of transactions should be coded to the reject code which more clearly defines the reason for rejection.

# Family, Inheritance, Will (Reject Code 15)

Sales between family members must be verified to determine whether they should be rejected or whether they are acceptable as comparables. Sales between some family members for nominal or no consideration are exempt from the transfer fee (reject code 14, Chapter 77.25(8) and (8m)) and should be identified with this reject code. A family sale should be considered an arms-length sale if the consideration is consistent with other sales or is based on appraisal value.

Sales in which the estate is the grantor must be verified to determine whether the transfer of title is due to the will/inheritance or if there is duress involved to satisfy the debts of the deceased. If the grantee is an executor or trustee, the sale may not be an arms-length sale with nominal consideration.

Note that conveyances "By will, descent or survivorship" are exempt from the real estate transfer fee (77.25(11) and are also exempt from even filing the Real Estate Transfer Return so the change in ownership may not be readily evident.

## Intercorporate/Shareholder (Reject Code 16)

The sale is transferring title to another party under the same company umbrella. Sales to shareholders are not arms-length sales. Both types of transfers are usually made at prices favorable to the buyer or may indicate a value assigned for accounting purposes. The presence of corporate names as grantors and grantees does not by itself indicate rejection as an arms-length sale but indicates that further investigation may be necessary.

#### Convenience, Joint Tenancy or Trust (Reject Code 17)

Transfers of property to simply change the legally titled ownership such as joint tenancy for marital property or trust for estate planning are not actual sales of the property. There is usually an indication on the deed or real estate transfer return when a transaction occurs to create joint tenancy. A transfer from an individual to a trust they created may be easy to identify if the trust name includes the names of the individuals. If a trust is the grantee and it is not evident that the grantor(s) are trustees, some investigation is necessary to determine if it is simply a transfer of title or if it is truly an arms-length sale. If the trust existed prior to the sale, any property purchased by the trustees could be titled to the trust rather than the trustees individually.

# **Insufficient Market Exposure – Other** (Reject Code 19)

If a sale is not an arms-length transaction because of insufficient market exposure for reasons other than those above, it should be rejected.

14-10 Revised 12/10

# **INSUFFICIENT KNOWLEDGE OF BUYERS/SELLER (REJECT SERIES 20)**

## **About Real Estate in General** (Reject Code 21)

While it may be rare to find grantor or grantee so ill informed about the value of real estate that the sale is deemed to be a reject, it is a possibility. Verification of the knowledge of the buyer or seller will probably only be discovered by questioning the parties involved and most likely both the buyer and seller need to be questioned in this situation. In the event of a low selling price, the grantee may not admit that the seller was uninformed and the grantee "got a good deal".

# **About the Specific Property** (Reject Code 22)

This situation may arise if there are conditions that affect the value of the sale property whether the conditions are physically located on the property or not. The conditions would not normally be readily evident, for example, contamination, hidden defects, economic factors, etc. For a sale to be rejected as a non-market sale, either the buyer or seller needs to be unaware of the condition and therefore, unaware of its effect on the value of the property.

# **Insufficient Knowledge – Other (Reject Code 29)**

If a sale is not an arms-length transaction because of an uninformed buyer or seller and that reason is not identified by codes 21 or 22, use reject code 29 and explain the reason for rejection.

# **COMPULSION (REJECT SERIES 30)**

# Plottage/Assemblage (Reject Code 31)

Plottage is the combining of two or more sites under a single ownership in order to develop one site having greater utility and unit value in the aggregate than when each is separately considered. Assemblage is simply the merging of adjacent properties into one common ownership or use.

## Tax, Sheriff or Judicial (Reject Code 32)

Tax deeds, sheriffs' sales or judicial sales all imply transfer of title without the consent of the owner. The tax deed referenced here is the transfer of property to the county because of delinquent property taxes. This transfer is exempt from the real estate transfer fee and also exempt from filing the transfer (Chapter 77.25(4). Counties selling the property may convey the title with a quit claim deed issued to the highest bidder on sealed bids. These re-sales usually indicate the market value of the property.

Sheriff or judicial sales usually result from a foreclosure action by the party who holds the mortgage to the property. If the property was used as security for a debt, foreclosure is the creditor's means of recouping an investment when the financial obligations have not been met. The consideration for this type of sale may have no relationship to the value of the property itself and more likely indicates the financial interest of the mortgager.

# To a Relocation Company (Reject Code 33)

A relocation company facilitates the relocation of individuals and families for employment-related moves. The relocation company handles the sale of the employee's home and purchase of a new home. Some companies buy the employees' property directly without the relocation company. These sales should be investigated to determine whether the sale should be rejected.

## **Compulsion – Other** (Reject Code 39)

If a sale is not an arms-length transaction due to compulsion by either the buyer or the seller for a reason other than those identified above, it is not an arms-length transaction.

14-11 Revised 12/10

## **NON-TYPICAL FINANCING (REJECT SERIES 40)**

# Exchange (Reject Code 41)

"Exchange" on the Real Estate Transfer Return may be indicated for various types of property transfers or sales. One could be the simple swap of properties with or without additional consideration. It is important to verify the type of exchange that took place and the total value of the real estate involved. If the consideration shown on the Real Estate Transfer Return is only the additional consideration above and beyond the value of the property involved in the exchange, the sale should be rejected.

Another type of exchange is the Deferred Like-Kind Exchange described in Section 1031 of the Internal Revenue Code. This exchange is essentially the sale of one investment property and the purchase of another within certain time periods. The transactions must follow the strict rules contained in Section 1031 including the types of property and allowable time frames. The advantage of this "exchange" is that the payment of the capital gains tax due is postponed. Generally, both the sale of the relinquished property and the purchase of the replacement property are separately negotiated transactions. These transactions should not be rejected.

Automatic reject based on Real Estate Transfer Return information.\*

# Excess Liens (Reject Code 42)

A lien is a claim against a property where the property itself is security for payment of the debt. It is an encumbrance on the title. It may be voluntary (with the consent of the owner) as with a mortgage, or involuntary, such as a mechanic's lien.

A lien may entitle the creditor to have the property sold to satisfy the debt. In this situation the sale should be rejected as a non-arms-length sale.

## Non-typical Financing – Other (Reject Code 49)

Any other factors related to the financing of sale property that render the sale non-arms-length.

# **INCOMPLETE BUNDLE OF RIGHTS (REJECT SERIES 50)**

There are additional reasons an assessor may choose to reject a transaction even when it doesn't violate the conditions of an arms-length transactions. For example, correction deeds are not sales and no transfer of property actually occurs. Below are some of the types of transfers that the assessor should not consider in the evaluation of market sales.

## **Correction Deed** (Reject Code 51)

Correction deeds are used to correct errors in a prior deed. The correction may be in the legal description, names, consideration or other areas of the original document. It is important to check the original sale, if possible, and determine whether the original sale's use or reject status has changed with the corrected information. If the original sale is a current year's sale and has not yet been processed in the PAD (Provide Assessment Data), the corrections should be noted in the Comments section as the sale is processed. If the sale has already been processed, the Department of Revenue should be notified of the correction and any change in the assessment and the use/reject status of the sale. The correction deed should be rejected.

14-12 Revised 12/10

#### Life Estate (Reject Code 52)

A life estate is defined as the total rights of use, occupancy, and control, limited to the lifetime of a designated party (<u>The Appraisal of Real Estate, Eleventh Edition</u>, page 137). This type of partial interest is usually, but certainly not always, indicated on the Real Estate Transfer Return. A sale that has a life estate retained by a party other than the grantee should be rejected.

# Partial Interest (Reject Code 53)

A partial interest sale is the conveyance of a fractional share of a property by the named grantor. It may be all of the interest of the named grantor such as a one-half interest or a conveyance of some specific ownership interest such as timber, mineral or air rights. This does not include an original land contract which sometimes indicates "land contract interest" because a warranty deed in satisfaction has not yet been filed.

*Transferable Development Right (TDR)* is a development right that is separated from a landowner's bundle of rights and transferred to another landowner. (<u>The Appraisal of Real Estate, Eleventh Edition</u>, page 137). Perhaps the most common current use of TDRs is for preservation of agricultural production or open space.

The sale of the TDR itself would be rejected as a partial interest sale. The existence or absence of the TDR on any particular piece of property is not a reason to reject the sale of that property for partial interest.

A conservation easement is a voluntary, legally binding agreement that limits certain types of uses or prevents development from taking place on a piece of property now and in the future, while protecting the property's ecological or open-space values. The grantee of the easement conveyance is typically a conservation group or trust or a government agency. The "sale" of the easement may be a partial or complete gift with income tax benefits for the grantor. The conveyance of the easement itself should be rejected under code 53 (partial interest). Sales of property with existing easements are likely arms-length transactions and should not be rejected simply because of the existing easement.

# Time Share (Reject Code 54)

Timesharing involves the sale of either limited ownership interests in, or rights to use and occupy residential apartments or hotel rooms. Any time share transfer should be rejected with this reject code.

#### **Business Value** (reject code 55)

Business value is sometimes referred to as business enterprise value, going-concern value, blue sky or goodwill. It is a value enhancement that results from items of intangible personal property, such as marketing and management skill, an assembled work force, working capital, trade names, non-realty related contracts or leases, and some operating agreements. In summary, it is the value created by an established operation.

It is important to note that this value may or may not be included in the total value of the real estate listed on the Real Estate Transfer Return. For the purpose of determining whether the sale is a usable, armslength sale for real estate valuation, it is important to separate any non-real estate components of the sale, such as the "business value" which may be included in the sale price.

If this "business value" is included in the consideration on the Real Estate Transfer Return and cannot be determined and separated from the value of the real estate the sale should be rejected.

14-13 Revised 12/10

## **Personal Property** (reject code 56)

Personal property as defined by 70.04 of the Wisconsin State Statutes includes all goods, wares, merchandise, chattels, and effects, of any nature or description, having any real or marketable value, and not included in the term "real property". For the purpose of determining whether the sale is a usable, arms-length sale for real estate valuation, it is important to separate any non-real estate components of the sale, including any personal property or inventory which may be included in the sale price.

If the value of these items is included in the consideration on the Real Estate Transfer Return and cannot be determined and separated from the value of the real estate the sale should be rejected.

# **Incomplete Bundle of Rights – Other** (reject code 59)

If there is a component of the bundle of rights that is not present in the sale and is not addressed in reject codes 51 through 56 the sale should be rejected using code 59.

## ASSESSMENT / SALE RATIO REJECTION CODES (REJECT SERIES 70)

#### Parcel Split (reject code 71)

A sale that involves a parcel that is not separately described in the assessment roll should be rejected with code 71. This would be a sale of a portion of a parcel described in the assessment roll. The legal description should be reviewed to be sure of a valid comparison rather than relying simply on the parcel number supplied on the Real Estate Transfer. The assessment should NOT be prorated to use for comparison in the assessment/sales ratio. This would include a condominium sale that does not have a separate land assessment.

# Multiple Districts (reject code 72)

If the sale contains property in two or more municipalities, there is not a usable assessment/sales ratio and the sale must be rejected using reject code 72.

# Non-Market Class of 4 or 5 or 5m (reject code 73)

The law dictates that classes 4, 5 and 5m are not assessed at market value. Therefore, there is no valid assessment/sales ratio of these classes and the sale of properties that contain Class 4, 5 or 5m property should be rejected using reject code 73.

# Exempt Classes: MFL, PFC, or Other Exempt (reject code 74)

A sale that includes any land taxed under the Forest Crop Law (entered into the program prior to January 1, 1986) or Managed Forest Law has no assessment to compare for ratio purposes. Even though a value is listed in the assessment roll the assessment is not valid for ratio purposes.

Any other property that is exempt from general property tax (Federal, State, County or Other) that does not have an assessed value should be reject under code 74 for ratio purposes.

#### New Construction/Remodel after January 1 (reject code 75)

If the improvements on the sale property have been changed between January 1 and the sale date, the sale should be rejected for ratio purposes. This reject code is for sales which include changes to the improvements after January 1 of the current year. This includes new construction, remodeling, or demolition. Verification of the change in the improvement status is necessary before rejecting a sale for reason 75. Changes to the property prior to January 1 of the year of sale are not a basis for rejecting a sale.

14-14 Revised 12/10

## Mixed Classes (Reject Code 76)

Sales of property with more than one property class are usually rejected. Any sale containing classes 4, 5 and 5m should be rejected (see Reject Code 73.)

There is an exception to this rule. Improved sales totaling less than 20 acres that are a combination of either Classes 1 and 6, or Classes 2 and 6 should not be rejected as a mixed class sale. Please refer to the follow chart for specific examples.

# of Acres	Vac/Imp	<b>Property Classes</b>	Use/Reject
Any	Vacant	All combinations	Reject
0-19	Improved	1 & 6 or 2 & 6	Predominant Class must be 1 or 2
0-19	Improved	All other combinations	Reject
20+	Improved	All	Reject

#### **Present Value of Subdivision Lots** (Reject Code 77)

The sale of subdivision lots valued using a discounted cash flow analysis should be rejected for ratio purposes.

## **Prior Year Sale** (reject code 78)

Includes sales that were conveyed prior to the current year.

#### Other (reject code 79)

Includes any other reason not identified in codes 71 through 78 that an assessment does not correspond to the property sold in a Market Value sale. Comments must be made when using this reject code. *This code should not be used solely because the ratio is out of line with other ratios in the municipality*.

#### The Assessment Sales Ratio

An assessment/sales ratio is the result of two estimates of value - the assessor's and the buyer/seller's. Through the proper interpretation and use of the information found on the Real Estate Transfer Return, the assessor should be able to refine the buyer/seller's estimate of value. This is done by using only valid or arm's-length sales. It should be pointed out that just because a sale fits one of the rejection criteria it is not necessarily totally invalid. Sometimes sales, such as those between relatives, do reflect the market. The assessor must use professional judgment in making this determination.

When sales data has been adjusted (or removed) to reflect market conditions, any error remaining is attributable to the assessment. Evaluating assessment performance is a major goal of assessment sales ratio studies.

# Market – Market imperfections = Assessment Judgment

An assessment/sales ratio can be defined as the percentage derived by dividing the assessed value of a property by the selling price of the same property. The ratio is therefore the result of two estimates of market value, the assessor's and the buyer/seller's.

# Assessment Sales Ratio = Assessor's Estimate of Market Value Buyer/Seller Estimate of Market Value

A group of individual assessment/sales ratios forms the basis for an assessment/sales ratio analysis. Take the example of the nine sales (hence nine ratios) for a tax district shown in Figure 14-2. The assessor, in keeping with s.70.32, Stats., is attempting to assess at 100% of market value. Even if the assessor achieves an overall average of 100%, not every ratio will be at 100%. In this example, the assessment meets the average of 100% however the individual assessments range from 70% to 130%.

14-15 Revised 12/10

Figure 14-2

<b>Property</b>	Assessments	Sales Price	Ratio
1 '	\$250,800	\$228,000	110
2	235,000	235,000	100
3	239,400	266,000	90
4	221,000	221,000	100
5	184,450	217,000	85
6	161,350	230,500	70
7	260,000	200,000	130
8	256,450	223,000	115
9	260,000	260,000	100
	,	Total	900

Average = 100%

Later in this section we will see how the ratio can be refined by using only sales that were not rejected as invalid or compulsive. The Department of Revenue has established formal criteria for the rejection of sales.

The assessment process is not an exact science. A specific assessment can be low, average, or high with respect to the average level assessment just as a sale can be low, average, or high within the open market.

Figure 14-3

CASE	ASSESSMENT	SALE	RATIO
1	Average	Low	High
2	Average	Average	Average
3	Average	High	Low
4	Low	Low	Average
5	Low	Average	Low
6	Low	High	Very Low
7	High	Low	Very High
8	High	Average	High
9	High	High	Average

This is a starting point for discussing ratios because "low," "average," or "high" have not been defined in a meaningful way. However, an important message comes through. Ratios are expected to differ (sometimes substantially) from the average. Estimation error by both the assessor and buyer/seller contribute to these variations.

The crucial question arises: Should low and/or high ratios be discarded as being non-representative? Without further information on the sale, the answer is no. Sales should not be rejected solely on the basis of having a "low" or "high" ratio.

The possible results of two sources of value estimates when each source can have a low, average, or high opinion of value is shown in Figure 14-4. The ratios ranged from 83% to 121% depending on the assessor's and buyer/seller's estimate of value.

Can the sales ratios be directly used to determine the uniformity of assessment? If the sales were perfect indicators of market value, and market value was a single concrete value, the answer would be yes. The problem becomes more difficult because the sale price of an individual property is only an estimate of market value within a range of values from low to high just as assessment is an estimate of value for a specific property within a range of low to high.

14-16 Revised 12/10

To isolate assessment error, the first step is to remove raw sales determined to be poor or questionable estimates of market value. For this review it is crucial that the assessor apply established formal criteria for the rejection of sales.

The Department of Revenue has established formal criteria for the rejection of sales in its Sales Analysis System (SAS) and Provide Assessment Data (PAD) system. These criteria should be used for ratio development. When the assessor is doing market analysis to establish an assessment for an individual property, all the rejection criteria may not apply. For example, a sale of property located in two municipalities would be rejected from a ratio study because of the separate assessments, but the sale may still be valid when doing comparative market analysis.

The primary principle is that a sale should not be rejected arbitrarily or because the assessor 'feels' it isn't indicative of market value. This amounts to accepting sales which justify (rationalize) the assessor's own beliefs. The worst possible procedure is to reject sales solely on the basis of the ratio. Obviously, any kind of assessment can be made to look uniform if all (or most) sales with "unwanted" ratios are rejected.

Figure 14-4

Value Estimates:	\$166,000 - Low
	\$220,000 - Average
	\$260,150 – High

CASE	ASSESSMENT	SALE	RATIO
1	\$250,800	\$228,000	110
2	220,000	220,000	100
3	239,400	266,000	90
4	220,000	220,000	100
5	198,000	220,000	90
6	166,000	200,000	83
7	260,150	215,000	121
8	220,000	200,000	110
9	260,000	260,000	100

If all sales that are not indicative of market value are rejected by the formal criteria then the variations in ratios for the remaining sales are largely due to errors in assessment. The assessment/sales ratios can then be used as direct measures of assessment performance.

## **USE OF ASSESSMENT/SALES RATIO STUDIES**

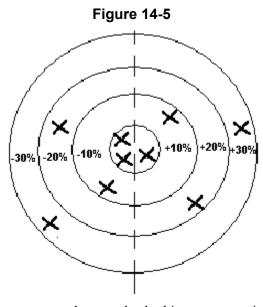
The Wisconsin property tax system operates on two levels: state and municipal. Assessment/sales ratio studies are used at both levels. At the state level the studies are used for equalization of value among local jurisdictions, creating a base for fiscal distribution. The state also uses the results of ratio studies to reveal uniformly assessed values among and within municipalities.

The use of assessment/sales ratio studies can be beneficial to the municipal assessor in a number of ways. The studies can be used as a general appraisal tool to indicate the need for a particular neighborhood, specific class of property, or whole municipality to be reassessed. In conjunction with the reassessment uses, the studies can be used to evaluate mass appraisal methods and budget needs such as manpower and training. Assessment/sale ratios can be used to project the total market value of a specific class of real property or all the real property in a municipality. The use of ratio studies to make annual market equalizations is discussed in depth later in this section. This use, sometimes referred to as trending, helps to maintain uniformity between properties by adjusting the properties not currently reassessed to the level of the most recent appraisals.

14-17 Revised 12/10

A major objective of assessment/sales ratio studies is to determine the degree of assessment uniformity. This measure of assessment performance is gauged by looking at the level of assessment and the degree to which individual assessments differ from that level. This can be more easily understood by thinking of the assessor as a marksman shooting at a target. The bull's-eye represents market value assessments; the concentric rings represent percentages away from the bull's-eye. Each shot represents an individual assessment. The target diagram for Figure 14-2 is shown in Figure 14-5.

Consider the 9 attempts to hit the bull's-eye in Figure 14-5. The ratios range from 70% to 130% with an average of 100%. If the assessment is uniform, it is expected that most of the ratios would be close to 100%, the average. Although there are extreme ratios, the assessment will be uniform if most of the ratios are near the average. In this example, 7 out of 9 ratios are between 85% and 115% of the bull's-eye; or within  $\pm 15\%$  of the bull's-eye. Up to this point, the bull's-eye has only been defined as market value assessments. The assessment would be non-uniform if most of the ratios are far from the bull's-eye.



The effect of non-uniform assessments can be seen by looking at properties A and B from Figure 14-6. If both properties are assessed at the sale price (\$20,000), then the tax with a mill rate of .034 is \$680 for each property owner. The total tax for both properties is \$1,360. In this case, one property is assessed at 70% of the sale price and the other property is assessed at 130% of the sale price. The distribution of the tax burden is shown in Figure 14-8.

Figure 14-6

	Sale Price	Assessed Value	Ratio	Mill Rate	Tax
Property A	\$20,000	\$14,000	70%	.034	\$ 476
Property B	20,000	26,000	130%	.034	884
	\$40,000	\$40,000	100%	.034	\$1,360

The total tax collection for the two properties when one is assessed at 70% and the other at 130% is the same as before, \$1,360. The issue is not total tax collection but rather inequity. The overassessed property owner is paying \$408 more in taxes for the same priced home as the underassessed property owner. This inequity can only be corrected when each property is assessed in relation to market value (sale price in this example).

14-18 Revised 12/10

## STATISTICAL METHODS

A series of ratios by itself does not tell much about assessment performance. A basic understanding of statistics is needed to successfully interpret the ratios. Statistics provides a method to understand data by the use of numbers. There are three steps in the studying of statistical data:

- 1. Collecting
- 2. Describing
- 3. Interpreting

This discussion deals with describing and interpreting the data from ratio studies. The following information, provides a basic introduction to statistics. These statistics are meant to aid the assessor in understanding the information available from ratio studies. Additional information on the topics in this section can be found in any introductory statistics text such as the following: Moore, David S., *Statistics: Concepts and Controversies*, W.H. Freeman and Company, San Francisco, 1979.

#### **GRAPHIC STATISTICS**

Many times the easiest understanding of statistics comes when the numbers are graphically displayed. The first step in displaying the numbers is to make a Frequency Distribution Chart. In making this chart intervals are chosen into which the data can be divided, then the number of occurrences in each interval are recorded and counted. A frequency distribution chart for Figure 14-2 could look like this:

Tally	Frequency
1	1
İl	2
İİI	3
ii'	2
j.	1
	Tally            

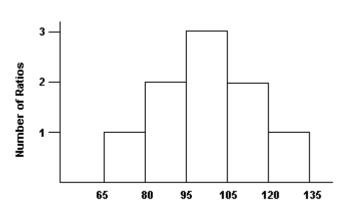
A frequency distribution chart indicates the most common level of assessment. A symmetrical distribution that included every ratio would indicate that the same number of properties is overassessed as underassessed. The uniformity of assessments can be determined by looking at the degree and nature of the spread near the most common level. If there is a higher concentration of occurrences near the common level then the assessment is more nearly uniform and vice versa. A histogram is another type of graphic representation. Using the same information as in the above frequency distribution chart, the histogram for Figure 14-2 is shown in Figure 14-7.

Two things should be remembered when using a histogram. One, the class intervals on the horizontal axis must be of equal length (eg. the distance between 65 and 80 must be the same as the distance between 120 and 135). If the distances are not the same, the results will appear distorted. Two, class intervals that do not contain any ratios must not be deleted from the histogram. To do so would make the assessment/sales ratios appear more concentrated than they are. Frequency charts and histograms can help the assessor get an initial feeling for the uniformity of the assessment in the municipality. Assume that the assessor has calculated the following assessment/sales ratios and arranged them from lowest to highest:

14-19 Revised 12/10

Figure 14-7

98	109
99	111
101	112
102	114
103	116
103	125
104	
105	
106	
107	
	99 101 102 103 103 104 105 106



Ratio

The assessor then constructs the following frequency chart and histogram:

Ratio Interval	Tally	Frequency
71 - 85%		2
86 - 100%	iiII IIII II	12
101 - 115%		12
116 - 130%		2

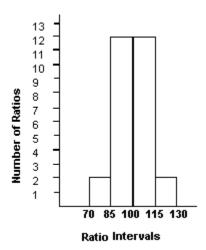
From looking at the frequency chart and the histogram, it can be seen that most of the assessment/sales ratios cluster around 100% and that the assessment is quite uniform.

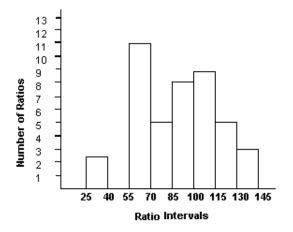
Contrast that with these assessment/sales ratios from another municipality:

33%	71%	102%	122%
38	75	103	129
56	78	103	132
56	82	105	134
57	84	107	137
58	86	109	
59	87	110	
61	90	111	
63	91	112	
64	93	117	
65	94	119	
66	96	121	
68	98		

The frequency chart and histogram for these ratios is:

Ratio Interval	Tally	Frequency 2
41 - 55%	II	0
56 - 70% 71 - 85%		11 5
86 - 100%		8
101 - 115%	iiiii iiii	9
116 - 130% 131 - 145%		5 3





Revised 12/10

The assessor can look at the frequency chart and the histogram and see that the ratios do not cluster around 100% as they did in the previous example. The wide range of ratios, from 33 to 137% indicates a lack of uniformity in the assessments. The large hump in the interval between 55-70% could indicate that a particular class or type of property is being assessed at a level other than the general level of assessment.

Another type of graphic representation that the assessor can use to measure uniformity is a scatterplot. A scatterplot is a graph consisting of a dot or point indicating the relationship between a sales price and the assessment for each sale. The scatterplot also gives an indication of inequities in the assessment.

Assume that the assessor has gathered the following information:

	Assessme	nt		
Sale No.	Sales Price	Ratio		
1	\$140,000	80%		
2	145,000	82%		
2 3	147,800	83%		•
4	149,500	85%		130
5	150,000	75%		٠. "
6	150,000	82%		120
7	150,500	80%		•
8	151,000	90%	0	110
9	155,000	95%	A/S RATIO	•
10	156,000	100%	≥	100
11	159,000	107%	8	
12	160,000	105%	_	90
13	163,000	110%		80 .
14	164,500	120%		80 0
15	164,900	119%		70
16	165,000	117%		
17	165,000	123%		40,000 45,000 50,000 55,000 60,000 65,000 70,000
18	166,000	125%		
19	166,500	118%		
20	166,900	120%		

The scatter plot is to the right:

By displaying this data on a scatter plot (graph), it is noticeable that lower priced property tends to be underassessed and higher priced property tends to be overassessed. This gives the assessor an indication that there are inequities in the assessment.

While the assessor can get an initial feel for the uniformity of assessment in the municipality through the use of frequency charts, histograms, and other graphic presentations, there is much more information that can be obtained from the assessment/sales ratios. The next section deals with the statistical methods and procedures recommended to further interpret these ratios.

## STATISTICAL TESTING OF SALES SAMPLES

While the assessor can gain a great deal of insight by examining histograms and frequency charts and comparing assessment/sales ratios of various classes and types of properties, there are limits to these analyses. The assessor must remember that an assessment/sales ratio is only a sample of the entire population of the properties in the municipality. While the assessor can, and often must, make assumptions about the entire population based on assessment/sales ratios from a sample, the assessor can never be completely sure that the ratio is representative of the entire population. For the assessor to be completely sure that the assessment/sales ratio truly represents the population, all properties would have to be involved in arms-length sales. The assessment/sales ratio would then be the ratio of the entire population. Even if 95 percent of the properties sold, the assessor could still not be completely sure that the assessment/sales ratio is truly representative of the entire population since the sale of the remaining five percent could potentially cause some change in the ratio. Of course if 95 percent of the properties sold, the assessor would feel much more confident of the ratio than if only 5 percent of the properties sold.

14-21 Revised 12/10

The assessor is usually working with a small percentage of the total properties in the municipality and this sample is rarely representative of the entire population. Generally, the types of properties that have sold make up a somewhat disproportionate share of the sales sample then they do of the entire population. For example, three bedroom homes may make up 40 percent of the sample, but be only 30 percent of the entire population; one or two neighborhoods may have a great deal of sales activity with the other neighborhoods having little activity; lower value properties may sell more frequently than higher value properties. The assessor can think of many other situations that may affect the ratio. Even though there may be difficulties associated with the use of the assessment/sales ratio from such samples, since ordinary market value is the statutory standard, the assessor would be unwise not to use it to evaluate the assessment level of the municipality and to compare different groups of properties. There are various statistical tests that the assessor can use in conjunction with assessment/sales ratios to aid in making these evaluations. This section explains how the assessor sets up, performs, and uses these tests to evaluate the representativeness of the derived assessment/sales ratio.

## HYPOTHESIS TESTING

A hypothesis is a supposition tentatively accepted to explain certain facts or to provide a basis for further investigation.

In order to make use of the statistical tests, the assessor states a hypothesis to be tested. For example, the assessor could state the hypothesis that residential and commercial properties are assessed at the same level of assessment.

The assessor would then follow these steps in testing the hypothesis:

# **Steps in Hypothesis Testing**

- 1. State the Hypothesis. The hypothesis is the statement that the assessor will choose to accept unless the test produces contrary evidence. For this example, the hypothesis will be: "There is *no difference* between the assessment levels of the residential and commercial classes." This is called a *null hypothesis* because it will be accepted unless the test provides contrary evidence.
- 2. State the Alternative Hypothesis. The alternative hypothesis is simply the opposite of the null hypothesis. In the example (in step 1) the alternative hypothesis is: "The residential and commercial classes of property are assessed at different levels of assessment." The statistical test will provide the evidence to accept one or the other hypothesis.
- 3. Select the Statistical Test. There are various statistical tests that can be used depending on the type of hypothesis to be tested. This section explains the various tests that can be used.
- 4. Specify a Confidence Level. As mentioned previously, the assessor can never say with 100 percent confidence that an assessment/sales ratio from a sample is the ratio of the entire population. In the same manner, the assessor can never say with complete certainty that one or the other stated hypothesis is true. To control for this, a desired level of confidence must be selected. The most commonly used confidence levels are 90, 95, 98, and 99 percent. The one most frequently used is the 95 percent confidence level.
- 5. Perform the Statistical Test. Make the calculation associated with the selected test.
- 6. Determine from the table whether the calculated number or inferential statistic lies within the desired Confidence Interval. The confidence level selected in step 4 establishes a range. If the calculated number lies within the range, then the assessor cannot reject the null hypothesis. If the calculated number lies outside of this range, then the assessor must reject the null hypothesis and accept the alternative hypothesis. Assume that the assessor selects the 95 percent confidence level and the calculated number lies within the established range. The assessor can then accept the null hypothesis; there is a 95 percent chance that the null hypothesis is true. When the calculated number lies within the acceptable range at the 95 percent confidence level, there is still a 5 percent chance that the assessor has accepted the null hypothesis as true when it is not. As long as the assessor uses a sample of the population, there is always some chance that the sample is not totally representative of the entire population.

14-22 Revised 12/10

# **Nonparametric Statistics**

There are two branches of statistics: parametric and nonparametric. The tests used in this section will utilize nonparametric statistics. Parametric statistics are based on the mean ratio and assume a "normal" distribution. Nonparametric statistics are based on the median ratio. The differences between the mean and median ratio are discussed in the section on Measures of Central Tendency in this chapter. Nonparametric statistics are easy to calculate and understand. They involve ranking, sorting, counting, and relatively straightforward mathematics.

# **Testing the Level of Assessment**

Each municipality is assessed at some level of market value. Section 70.32, stats., requires that all property be assessed "at the full value which could ordinarily be obtained therefor at private sale" or 100 percent.

The purpose of this statistical test is to determine, at a specified confidence level, whether the calculated assessment/sales ratio from a sample meets the statutory overall level of assessment.

When the sample of sales is 25 or less, the assessor can simply count the number of ratios that are below the desired level of assessment and the number that are above. The assessor can then refer to Table A.

#### **Example**

An assessor attempting to assess property at 100 percent of market value has a sample of 21 ratios; 5 are below 100 percent and 16 are above. The assessor wishes to determine, at the 95 percent confidence level, what the probability is of obtaining this type of a distribution when the desired assessment level is 100 percent. Table A indicates that the probability of obtaining this type of distribution is .013. The .013 indicates that there is only 1.3 percent chance that the distribution is normally distributed around the median. Therefore, the assessor can reject the hypothesis that the desired level of assessment is 100 percent. To not reject the hypothesis at the 95 percent confidence level, the Table would have to yield a probability of .05 or higher. (See note at bottom of table).

When the sample size is greater than 25, the assessor should use the following formula:

$$z = -\sqrt{\frac{0.5 (n-1) - x}{(0.25n)}}$$

n =the total number of ratios in the sample

x = the number of ratios in the smaller group

/ = the square root of the number

Assume that the assessor has 35 ratios, 13 of which are below the target median ratio of 100 percent. The assessor again selects the 95 percent confidence level. The use of the formula gives the following result:

$$z = \sqrt{\frac{0.5 (34) - 13}{[(.25)(35)]}} = 1.36$$

To interpret this number, the assessor must refer to Table B. In a normal distribution, 50 percent of the ratios lie above the target median ratio and 50 percent below. To allow for this, divide the desired confidence level by 2.

In the example, the assessor would divide .95 by 2 = .475. The assessor would find .475 in Table B and note that this gives a value for z of 1.96. This z value is for half the ratios. To account for all of the ratios, establish a range of +1.96 to -1.96. When the calculated value of z lies within this range, the assessor cannot reject the hypothesis. If the calculated value of z lies outside of this range, then the assessor can reject the hypothesis. In this case, the z value, 1.36, lies within the acceptance range. Therefore, the assessor can, at the 95 percent confidence level, accept the hypothesis that the level of assessment is 100 percent. **NOTE:** Observe from Table B that the critical values for the 90 percent confidence level are  $\pm$  1.65 and at the 99 percent level are  $\pm$  2.58. e.g.:  $.90 \div 2 = .45$ ,  $.99 \div 2 = .495$ 

14-23 Revised 12/10

# Testing for Differences in the Level of Assessment Between Property Groups

One goal of the assessor is to achieve the statutory level of assessment. The principal goal is to assure that there is equity within and between the various classes of property. The assessor can calculate assessment/sales ratios for various classes and types of properties and by looking at the ratios the assessor can get some idea of the equity between the various classes. However, this does not tell the assessor whether the differences between ratios is due simply to sampling chance and is acceptable or whether the difference is due to a difference in the assessment of the various groups. There are two statistical tests that the assessor can use to evaluate the differences between property groups. The *Mann Whitney Test* is used when evaluating *two* groups. The *Kruskal Wallis Test* is used when evaluating *three or more* groups.

# 1. Mann-Whitney Test

This test is used when evaluating two property groups. It involves sorting the assessment ratios into two groups, ranking the ratios, and then calculating several straightforward formulas. In this example, the assessor wants to determine whether vacant properties are assessed at a different level of assessments than improved properties. The assessor first states the hypothesis: "Vacant and improved properties are assessed at the same level of assessment." This is the null hypothesis that will be accepted unless the test indicates that it should be rejected. The assessor then calculates and sorts the ratios into the following two groups:

**Group 1** VACANT: .517, .528, .531, .539, .548, .549, .555, .574, .581, .588, .594, .600, .608, .613

**Group 2** IMPROVED: .495, .503, .524, .529, .536, .542, .550, .556, .561, .569, .573, .577, .584, .595, .597, .603, .610

The next step is to rank each of the ratios with 1 being the lowest. Then sum the rankings in each property group. This is shown in the following chart:

TABLE A
Probabilities Associated with Binomial Test

						x					
n	0	1	2	3	4	5	6	7	8	9	10
5	.031	.188	. 500								
6	.016	. 109	. 344								
7	.008	.062	.227	. 500							
8	.004	.035	.145	. 363							
9	.002	.020	.090	254	. 500						
10	.001	.011	.055	.172	.377						
11		.006	.033	. 113	. 274	. 500					
12		.003	.019	.073	. 194	. 387					
13		.002	.011	.046	. 133	. 291	. 500				
14 15		.001	.006	.029	.090	. 212	. 395				
15			.004	.018	.059	.151	. 304	.500			
16 17			.002	.011	.038	. 105	. 227	. 402			
17			.001	.006	.025	.072	. 166	.315	. 500		
18			.001	.004	.015	.048	.119	. 240	.407		
19				.002	.010	.032	.084	. 180	.324	. 500	
20 21				.001	.006	.021	.058	. 132	. 252	. 412	
21				.001	.004	.013	.039	.095	. 192	. 332	. 50
22					.002	.008	.026	.067	.143	. 262	. 41
23 24					.001	.005	.017	.047	. 105	. 202	. 33
24					.001	.003	.011	.032	.076	154	. 27
25						.002	.007	.022	. 054	. 115	. 21

Note.—n = total number of observations and x = number of observations occurring in the smaller group. Table entries are the probabilities of observations which is small or smaller than the indicated value under the assumption that  $H_0$  is true. Probabilities are for a two-tailed test. Probabilities for a one-tail-nultiplying by 0.50, with  $H_0$  accepted whenever one-half or more of the observations do not fall in the direction indicated in  $H_1$ .

14-24 Revised 12/10

Vacant		Improved	
A/S Ratio	Rank	A/S Ratio	Rank
.517	3	.495	1
.528	5	.503	2
.531	7	.524	4
.539	9	.529	5
.548	11	.536	8
.549	12	.542	10
.555	14	.550	13
.574	19	.556	15
.581	21	.561	16
.588	23	.569	17
.594	24	.573	18
.600	27	.577	20
.608	29	.584	22
.613	31	.595	25
	235	.597	26
		.603	28
		.610	30
			261

The assessor can then use either of the following formulas:

= The number of ratios in group 1.

$$U_1 = n_1 n_2 + \frac{n_1(n_1+1)}{2} - R_1$$
 or

$$U_2 = n_1 n_2 + \frac{n_2 (n_2 + 1)}{2} - R_2$$

= The number of ratios in group 2.= The sum of the ranks in group 1.= The sum of the ranks in group 2.

Using the numbers from the example for the equation.

$$U_{1} = (14)(17) + \frac{(14)(15)}{2} - 235 = 108$$

$$U_2 = (14) (17) + \frac{(17) (18)}{2} - 261 = 130$$

The assessor can now calculate the z value using the following formula:

$$z = \sqrt{\frac{(n_1 n_2 (n_1 + n_2 + 1) / 12)}{n_1 n_2 (n_1 + n_2 + 1) / 12}}$$

Using  $U_1$ , the z value is:

$$z = \frac{108 - (14) (17) / 2}{\sqrt{[(14) (17) (14 + 17 + 1) / 12]}} = -.437$$

Using  $U_2$ , the z value is:

$$z = \sqrt{\frac{130 - (14) (17) / 2}{[(14) (17) (14 + 17 + 1) / 12]}} = .437$$

Notice the z value is the same regardless of which equation is used. The only difference is the sign. Consult Table B to determine the critical value of z. The assessor uses the 95 percent confidence level, so the critical value of z is  $\pm$  1.96. Since our calculated value of z is either + or - .436, and lies within the range of  $\pm$  1.96, the assessor cannot reject the null hypothesis: "vacant and improved properties are assessed at the same level of assessment." To use this test either (1) both  $n_1$  and  $n_2$  must contain at least 8 ratios or (2) the larger of the two groups  $n_2$  must contain at least 20 ratios.

This test can also be used to evaluate the levels of assessment between two classes of property. Assume that the assessor wished to determine if there is a significant difference between the levels of assessment for the two classes and had calculated and ranked the following ratios:

Residential		Commercial	
A/S Ratio	Rank	A/S Ratio	Rank
.857	16	.756	1
.862	17	.761	2
.864	18	.764	3
.913	24	.768	4
.921	25	.772	5
.926	27	.781	6
.933	28	.785	7
.938	30	.793	8
.945	31	.801	9
.949	32	.804	10
.961	33	.809	11
.968	34	.812	12
.975	35	.817	13
.981	36	.825	14
.984	37	.831	15
.988	38	.865	19
.991	39	.871	20
.997	40	.893	21
	540	.897	22
		.901	23
	·	.924	26
		.936	29
			280

The assessor can now calculate the value of U, in this case we will use the formula for U<sub>1</sub>:

$$U_{\uparrow} = (18)(22) + \frac{(18)(19)}{2} -540 = 27$$

The value of z would then be:

$$z = \frac{27 - (18) (22) / 2}{\sqrt{[(18) (22) (18 + 22 + 1) / 12]}} = -.465$$

Assume that the assessor wants to use the 95 percent confidence level with a z value of  $\pm$  1.96. Since the calculated z value lies outside the acceptance range, the assessor would reject the hypothesis that the residential and commercial classes are assessed at the same level of assessment.

#### 2. Kruskal-Wallis Test

This test is used to check the level of assessment between three or more groups. This test is similar to the previous test in that the assessor sorts the individual ratio, ranks them, and then applies a formula.

The assessor wants to determine at the 95 percent confidence level whether residential, commercial, and forest properties are assessed at the same level of assessment. The assessor would state the null hypothesis: "Residential, commercial, and forest properties are assessed at the same percentage of market value." The assessor then sorts and ranks the following 36 ratios:

Residential		Commercial		Forest	
A/S Ratio	Rank	A/S Ratio	Rank	A/S Ratio	Rank
.874	3	.892	10	.858	1
.883	6	.898	14	.867	2
.886	7	.901	15	.976	4
.889	9	.914	20	.881	5
.895	11	.919	22	.888	8
.897	13	.924	24	.896	12
.905	17	.930	27	.903	16
.917	21	.933	29	.909	18
.925	25	.939	31	.913	19
.929	26	.950	34	.920	23
.936	30	.956	35	.932	28
.947	33	.959	36	.940	32
	201		297		168

The assessor then uses the following formula:

$$H = \frac{12}{N(N+1)} \left[ \frac{(R_1)^2}{N_1} + \frac{(R_2)^2}{N_2} + \frac{(R_3)^2}{N_3} \right] - 3(N+1)$$

**NOTE:** If there are additional groups, the assessor would add the total rank of that group, square that number, divide it by the number of observations in that group and add it to the groups in the brackets. For example, if there were 5 groups the part of the formula in the brackets would be the following:

$$\frac{(R_1)^2}{N_1} + \frac{(R_2)^2}{N_2} + \frac{(R_3)^2}{N_3} + \frac{(R_4)^2}{N_4} + \frac{(R_5)^2}{N_5}$$

Substituting the numbers in the example gives these results:

$$H = \frac{12}{(36)(37)} \left[ \frac{(201)^2}{12} + \frac{(297)^2}{12} + \frac{(168)^2}{12} \right] - 3(37) = 6.74$$

14-27 Revised 12/10

Refer to Table C to determine the critical value for the 95 percent confidence level. The "d.f." on the table represents the "degrees of freedom" of the sample and is the number of property groups minus 1. In this case, the d.f. is 2. Then look across the table from 2 under the 95 percent confidence level to get the critical value of 5.99. Since the calculated value of 6.63 is greater than the critical value of 5.99, the assessor can, at the 95 percent confidence level, reject the hypothesis that residential, commercial, and forest properties are assessed at the same percentage of market value. **NOTE:** There must be at least 5 observations in each property group to use this test.

# **MEASURES OF CENTRAL TENDENCY**

Suppose you were to ask someone to summarize the information in a ratio study by use of a single number. Most people would provide you with an average (a measure of central tendency) of some kind. **CAUTION:** Averages can be misleading. Take the example of the player heights in the two basketball teams below:

Team 1	Team 2
72"	71"
71"	71"
70"	78"
72"	70"
75"	70"
360"	360
$360" \div 5 = 72"$	$360" \div 5 = 72"$

The average height for both teams is 72" but the heights of the individual players vary by as much as 8".

The three most common measures of central tendency are: the simple mean, the weighted mean, and the median.

The simple mean (average) is computed by adding up the ratios in the sample and dividing by the number of ratios. All sales regardless of dollar amounts are given equal weight. For example, a \$10,000 sale counts as much as a \$200,000 sale when a simple average is used. The simple mean for Figure 14-8 is: 42 + 48 + 50 + 53 + 58 + 63 + 400 = 714 divided by 7 equals a simple mean of 102%.

Some of the characteristics of the simple mean are the following:

- 1. It is an easily calculated average using every ratio in the sample.
- 2. It is easily understood and is the most widely known measure of central tendency.
- 3. It can be treated algebraically. For example, if two simple means have been calculated for subgroups of the same size, then the overall mean is the simple average of the two-subgroup means.
- 4. It is sensitive to extreme ratios and thus may not be typical. The simple mean of Figure 14-8 is 102%, which is clearly not a typical ratio in the sample. The extreme ratio of 400% has caused this.

The weighted mean, as the name suggests, is related to the simple mean. The weighted mean when used by the Department of Revenue is known as the aggregate ratio. It is calculated by dividing the total of all the individual assessments in a sample by the total of all the individual sale prices in the sample. The weighted mean or aggregate ratio for Figure 14-8 is 277%.

$$\frac{4,200 + 9,600 + 5,000 + 15,900 + 11,600 + 12,600 + 800,000}{10,000 + 20,000 + 10,000 + 30,000 + 20,000 + 20,000 + 200,000} = \frac{858,900}{310,000}$$

14-28 Revised 12/10

In calculating the aggregate ratio, large dollar value sales count more heavily than small dollar value sales. For example, a \$200,000 sale counts ten times as much as a \$20,000 sale. Some characteristics of the weighted mean are the following:

TABLE C Critical Values of Chi-Square

	.90	.95	.975	.99	.995	.9995
		C	onfidence Level f	or Two-tailed Tes	st	
d.f.	.80	.90	.95	.98	.99	.999
1	1.64	2.71	3.84	5.41	6.64	10.83
2	3.22	4.60	5.99	7.82	9.21	13.82
1 2 3 4 5	4.64	6.25	7.82	9.84	11.34	16.27
4	5.99	7.78	9.49	11.67	13.28	18.46
5	7.29	9.24	11.07	13.39	15.09	20.52
6	8.56	10.64	12.59	15.03	16.81	22.46
6 7	9.80	12.02	14.07	16.62	18.48	24.32
8	11.03	13.36	15.51	18.17	20.09	26.12
9	12.24	14.68	16.92	19.68	21.67	27.88
10	13.44	15.99	18.31	21.16	23.21	29.59
11	14.63	17.28	19.68	22.62	24.72	31.26
12	15.81	18.55	21.03	24.05	26.22	32.91
13	16.98	19.81	22.36	25.47	27.69	34.53
14	18.15	21.06	23.68	26.87	29.14	36.12
15	19.31	22.31	25.00	28.26	30.58	37.70
16	20.46	23.54	26.30	29.63	32.00	39.29
17	21,62	24.77	27.59	31.00	33.41	40.73
18	22.76	25.99	28.87	32.35	34.80	42.31
19	23.90	27.20	30.14	33.69	36.19	43.82
20	25.04	28.41	31.41	35.02	37.57	45.37
21	26.17	29,62	32.67	36.34	38.93	46.80
22	27.30	30.81	33.92	37.66	40.29	48.27
23	28.43	32.01	35.17	38.97	41.64	49.73
24	29.55	33.20	36.42	40.27	42.98	51.18
25	30.68	34.38	37.65	41.57	44.31	52.62
26	31.80	35.56	38.88	42.86	45.64	54.03
27	32.91	36.74	40.11	44.14	46.96	55.48
28	34.03	37.92	41.34	45.42	48.28	56.89
29	35.14	39.09	42.56	46.69	49.59	58.30
30	36.25	40.26	43.77	47.96	50.89	59.70

Note.—The region of rejection consists of all values greater than the indicated values.

14-29 Revised 12/10

# Figure 14-8

Ratio	42%	48%	50%	53%	58%	63%	400%
Sale Price	\$10,000	\$20,000	\$10,000	\$30,000	\$20,000	\$20,000	\$200,000
Assessment	4,200	9,600	5,000	15,900	11,600	12,600	800,000
			Simple Mean Weighted Me Median				

- 1. It is an easily calculated ratio using every sale in the sample.
- 2. It is not as easily understood or widely known as the simple mean.
- 3. It can be treated algebraically.
- 4. It is sensitive to extreme ratios and thus may not be typical. In fact, it can be even more sensitive than the simple mean.

The aggregate ratio (weighted mean) is an appropriate measure of central tendency for estimating the market value of all property (the universe) when given a sufficient sample of sales. It is also appropriate for measuring the relative tax liability of individual taxpayers. This relative tax liability may be computed by dividing the specific assessment/sales ratio by the aggregate ratio. The aggregate ratio measures the level of assessment on a dollar by dollar basis, while the median and simple mean measure on a property by property basis.

It is reasonable that the aggregate ratio of the sample be used to estimate the aggregate ratio of the universe. Therefore, when sales are adequate in number, the Department of Revenue uses the sample aggregate ratio to project full market value for equalization purposes.

For the ratios in Figure 14-8 the aggregate ratio is 277% while the simple mean ratio is 102%. The aggregate ratio in this case is even less typical of the sample than is the simple mean. The aggregate ratio is very sensitive to extreme ratios if the extreme sales are large value properties. Conversely, the aggregate ratio is not very sensitive to extreme sales of small dollar value.

The median is quite different from the simple mean and the aggregate ratio (weighted mean). To calculate the median, arrange the ratios in ascending order (from lowest to highest). The median is the ratio located in the middle. If there are an odd number of ratios, the median is an actual ratio. If there are an even number of ratios, the median is the simple average of the two centrally located ratios.

Since there are an odd number of ratios in Figure 14-8, the median is the middle ratio when the ratios are arranged from lowest to highest.

If the total number of ratios had been an even number, the median is the average of the two central numbers. For example, the median of the following ratios is 54.

42 48 50 58 63 400

Median
$$\frac{50 + 58}{2} = 54$$

Some of the characteristics of the median are:

- 1. It is easy to calculate as long as the ratios can be readily arranged in order by size.
- 2. It is easily understood although not as widely known as the simple mean.
- 3. It cannot be treated algebraically which limits severely its use for further statistical calculations.
- 4. Being an average of position, it is not sensitive to extreme ratios and in this sense tends to be typical. The median is affected by the number of ratios, not by the size of ratios. The extreme ratio of 400% does not distort the median of 53%.

The median is a commonly used measure of central tendency for assessment/sales uniformity studies. To measure uniformity, specific assessment/sales ratios should be compared to an average ratio that is typical of all sales ratios in the sample. As previously discussed, the median tends to be typical because it is not sensitive to extreme ratios. Uniformity studies are discussed in detail under the heading of Dispersion.

Three measures of central tendency have been defined:

Simple mean of Weighted mean of Median of 53%

For the small sample size used in Figure 14-8, the three measures of central tendency that were used were not very close. When the simple and weighted means are larger than the median, there are more high ratios than low ratios or as in the example, one extremely high ratio. When the weighted mean is larger than the simple mean, there are large dollar values associated with high ratios. For a large number of sales the three measures will generally be close. Where the ratios are expected to vary, the choice as to the single "best" ratio hinges on what the problem is and how the ratios are to be used. The previously discussed definitions and uses of each measure should aid in the choice. The Department of Revenue computes and uses all three.

#### DISPERSION

The major goal of the assessment/sales analysis is to measure assessment performance. The goal of equity dictates that assessments be uniform. Does the measure of central tendency, whether it is the mean or median, indicate the degree of uniformity? Evidently not. A statistical measure of the dispersion (the variation of specific assessment/sales ratios around the average ratio) is needed. Referring back to the target diagram, dispersion measures how far away from the bull's-eye the assessments are. Perhaps the easiest display of variation is the previously discussed frequency chart and histogram. The procedure used by the Department of Revenue is outlined and detailed below.

First, arrange the assessment/sales ratios in ascending order; the median is used as the measure of central tendency. If the median ratio is 90%, the objective is to determine whether the individual ratios are generally close to the 90% ratio. Closeness is the degree to which the ratios lie within intervals of  $\pm$  15% of the median. Since 90 (the median) x .85 (- 15% of the median) = 76.5 and 90 x 1.15 (+ 15% of the median) = 103.5, ratios to be considered close would have to be within the two intervals:

76.5% to 90.0% 90.0% to 103.5%

In this example, assume these intervals contain 5 and 10 sales respectively.

The concept of dispersion can be extended to define further intervals. For example, how many sales lie in the intervals defined by  $\pm$  15% to 30% of the median? Since 90 x 1.30 = 117 and 90 x.70 = 63.0%, the two additional intervals are:

63.0% to 76.5% 103.5% to 117.0%

In the sample, assume that there are 7 and 3 ratios within these intervals respectively.

In this case, all 25 ratios fall within  $\pm$  30% so it is not necessary to define further intervals (30% to 45%, etc.).

# Summarizing,

Interval	Number of Sales (Frequency)
63.0% - 76.5%	7
76.5% - 90.0%	5
90.0% - 103.5%	10
103.5%- 117.0%	3
	25

It is useful to graph this frequency table as shown in Figure 14-9. Let the horizontal axis designate the ratio intervals and let the vertical axis designate the number of sales (frequency) within the intervals. Draw a bar to indicate the frequency of sales in each interval. If the assessment is uniform, the bar chart (histogram) will be tall and narrow. If the assessment is not uniform, the bar chart will be short and wide.

To show the contrast between uniform and non-uniform assessment, two hypothetical frequency charts are illustrated in Figures 14-10 and 14-11. The median (90%) and the number of sales (25) is the same for both samples.

For the uniform assessment, Figure 14-10, a unimodal frequency distribution is formed. The chart is unimodal because the two intervals bracketing the median (76.5% to 90.0% and 90.0% to 103.5%) contain a large percentage of the total sales. In simplest terms, a frequency chart is unimodal when a single major "hump" is observed. If the "hump" is in the middle, many properties are being assessed properly.

A more technical reason for the desirability of unimodal frequency charts (centered in the middle) relates to statistical theory. For such statistical determination as that of "adequate" sample size, it is usually assumed that an assessment is "well behaved," that is, the ratios in the universe are normally distributed. (See a basic statistics text for description of the normal curve). The normal curve is bell-shaped and illustrated in Figure 14-12.

Since the normal curve is unimodal, it is encouraging when the frequency charts are found to be similarly shaped. When properties are assessed uniformly, a bell-shaped frequency chart is expected.

The assessment performance shown in Figure 14-11 is undesirable because many assessment sales ratios fall in an interval which does not bracket the median. This indicates that many properties are inequitably assessed.

Figure 14-13 is a skewed frequency chart. A frequency chart is skewed when there is a major hump (concentration of frequency) on one side or the other of the median. This would again indicate that many properties are inequitably assessed. A certain neighborhood or class of property may be dramatically over or underassessed when compared to the other property in the municipality.

In previous frequency charts the intervals have been specified by the endmost ratios. From now on the intervals are denoted by percentage distance from the median. The first plus interval is 0 to + 15% while the first negative interval is 0 to -15%, etc.

14-32 Revised 12/10

Figure 14-11
FREQUENCY GRAPH

Median

7

5

63.0% 76.5% 90.0% 103.5% 117.0%

Figure 14-12
UNIFORM ASSESSMENT

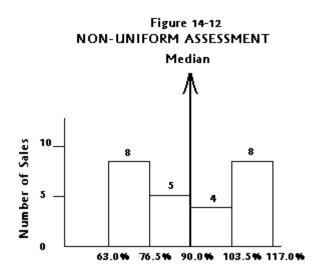
Median

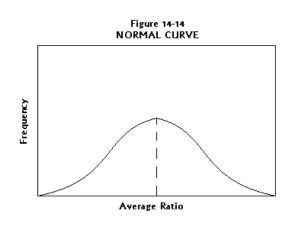
12

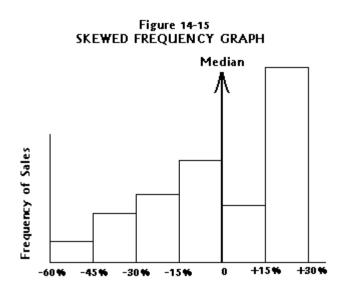
10

2

63.0% 76.5% 90.0% 103.5% 117.0%







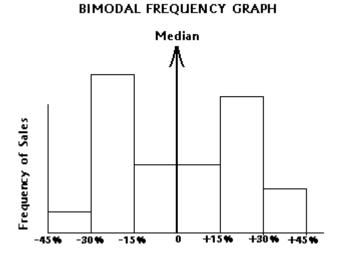
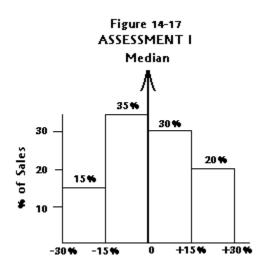
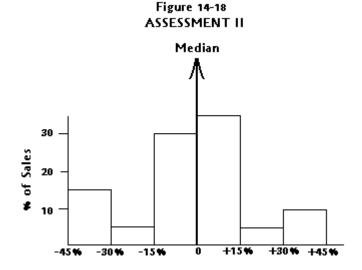


Figure 14-16

14-33 Revised 12/10





A bimodal frequency distribution is illustrated in Figure 14-16. A frequency chart is bimodal when there are two major humps. The term bimodal refers to a measure of central tendency not previously discussed: the mode. The mode is the ratio that occurs most frequently. The mode is not normally used by the Department since it records only the most frequent ratio, and this ratio may be far from the center of distribution.

Such a bimodal frequency chart indicates poor assessment. This poor assessment may come from several causes. First, the assessor may just be "all over the map" in the assessments. Second, there may be systematic bias in the assessment of different kinds of property. For example, if all classes of property are included in the sales sample, then the tall bar to the left of the median may correspond to commercial property being underassessed. The tall bar to the right of the median may correspond to overassessed residential property. Alternatively, the two property classes might be reversed. As a further example, suppose the sales sample is solely residential; then perhaps old property is systematically underassessed while new property is systematically overassessed. Third, assessor turnover may have occurred and the two assessors may have vastly different perceptions of market value. Assessor 1 may be responsible for the "hump" to the left whereas Assessor 2 may be responsible for the "hump" to the right.

Such non-uniformity can arise when a local roll is copied from one year to the next and/or when only those properties which have sold are reassessed.

Obviously, much can be learned from the frequency chart, which visually displays the information in a sales sample. The Department of Revenue commonly uses the coefficient of concentration and relative coefficient of dispersion to summarize the degree of assessment uniformity to a single number.

The simplest and easiest way to measure uniformity is the coefficient of concentration. This measure is expressed as the percentage of ratios, which lie within  $\pm$  15% of the median. Return to the example in Figure 14-11. There were 25 total sales; 5 ratios were within 15% below the median and 10 ratios were within 15% above. The frequency in percentage terms is the following:

$$5/25 = 20\%$$
 within -15% of median  
 $10/25 = 40\%$  within +15% of median  
 $60\% = \text{coefficient of concentration}$ 

Therefore, 60% of the ratios are within  $\pm$  15% of the median.

In another example, using the information from Figure 14-2, the coefficient of concentration is 78%, that is, 7 out of 9 of the ratios are within  $\pm$  15% of the median.

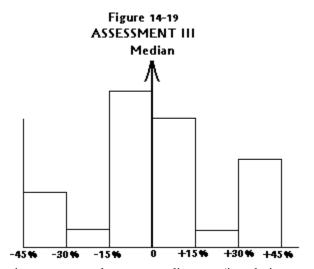
If the goal is to assess property at no greater than  $\pm$  15% from the average assessment level, then the coefficient of concentration tells the extent to which the goal is met.

Note that the coefficient of concentration is related to the discussion on the desirability of unimodal frequency distributions centered around the median. The coefficient of concentration is a single statistic that summarizes the degree to which assessment/sales ratios bracket the median.

The coefficient of concentration does not use all of the information in the frequency chart because it is not concerned with the other intervals (+15% to +30%, +30% to +45%, etc.)

To illustrate how the lack of concern for intervals other than -15% to +15% can result in misleading coefficients of concentration, plot two hypothetical frequency charts but change the vertical axis to percentage of sales rather than number of sales and also add another interval on each end. The basic interpretation of the frequency chart remains the same.

The coefficient of concentration for Assessments I and II are both 65%, but it can be seen that Assessment I is superior in overall dispersion. Since the coefficient of concentration loses some dispersion information, one should also examine another measure, the coefficient of dispersion.



The relative coefficient of dispersion measures the average distance (in relative terms) that individual ratios lie from the median. It is calculated by taking each ratio below the median and subtracting it from the median, then taking each ratio above the median and subtracting the median from it. The result is a series of positive differences (deviations). Total these differences and divide by the total number of sales to obtain the absolute coefficient of dispersion. The absolute coefficient is divided by the median to obtain the relative coefficient of dispersion. This calculation for Figure 14-2 with a median of 100% is the following:

100	-	70	=	30
100	-	85	=	15
100	-	90	=	10
100	-	100	=	0
13	-	100	=	30
115	-	100	=	15
110	-	100	=	10
100	-	100	=	0
100	-	100	=	0
Total	Devi	ation	= -	110

Absolute coefficient of dispersion is 110/9 = 12.22 Relative coefficient of dispersion is 12.22/100 = .12 .12 x 100 = 12%

The relative coefficient of dispersion is a percentage variable, in this case 12%. Is 12% good or bad? The answer to this question doesn't come easily. It is always possible to make relative comparisons of two assessment performances.

14-35 Revised 12/10

Figure 14-20
ASSESSMENT IV

Median

**Figure 14-18** 

Assessment I (Figure 14-15) can be said to be more uniform than Assessment II (Figure 14-16) if Assessment I has a smaller relative coefficient of dispersion.

But an absolute criterion is desirable. Extensive assessment/sales ratios studies for the State of Wisconsin show that a reasonable degree of uniformity corresponds to a coefficient of dispersion between 10% and 15%. A coefficient of dispersion less than 10% indicates good assessment uniformity.

Although the coefficient of dispersion is a summary of all the variations in the sample, this does not mean that the coefficient of concentration should be ignored. To see this, consider Figures 14-17 and 14-18.

The coefficient of dispersion can be identical for Assessments III and IV. Even so, one might argue that Assessment III is superior. This follows because Assessment III has more closely met the particular objective of being within  $\pm$  15% of the median; this assessor's coefficient of concentration is higher. On the other hand, Assessment IV might be considered better because fewer ratios are far from the median (that is within the third intervals away). The question as to which assessment is superior is, therefore, one of assessment performance goals. To sum up, it is useful to employ both the coefficient of concentration and the relative coefficient of dispersion in conjunction with the frequency chart.

Relative coefficients of dispersion can be compared across tax districts, property classes, or years. They have the tremendous advantage of overcoming the difficulty created by different medians from different universes. Figure 14-19 reflects the Department of Revenue's evaluation of coefficients of dispersion.

**Figure 14-19** 

Range of Coefficient of Dispersion	Indicated Performance
0 - 9%	Excellent
10 - 14%	Good
15 - 20%	Fair
Above 20%	Poor
Beyond 35%	Unacceptable

14-36 Revised 12/10

## PRICE RELATED DIFFERENTIAL

Sales data can also be used to indicate the degree to which assessments are regressive or progressive. An assessment is defined to be regressive if low dollar value property is generally overassessed while high dollar value property is generally underassessed. Progressivity is the reverse situation. A useful statistical measure of regressivity/progressivity is the price related differential. The calculation is simple: Divide the simple mean ratio by the aggregate ratio. If the answer is greater than 1, the assessment is regressive. Conversely, an answer below 1 indicates progressive assessment.

Looking at the information in Figure 14-8, the simple mean is 102% and the aggregate ratio is 277%. The price related differential is 102/277 = .37. The result is less than 1 which indicates a progressive assessment. The high dollar values are overassessed and the low dollar values are underassessed. This can be seen by looking at the \$200,000 sale that is assessed for \$800,000.

The intuition behind this statistic can be developed based on the discussion of central tendency measures. The simple mean counts each sale the same regardless of dollar magnitude. The aggregate ratio places greater weight on sales of large dollar value. If assessments are regressive, the larger value properties are being underassessed. Consequently, the aggregate ratio will be below the simple mean. The price related differential will in turn be greater than 1.

#### **ASSUMPTIONS**

The statistical methods discussed above do not yield accurate conclusions unless some assumptions are met:

- 1. The sales in the sample are selected on a purely random basis (no bias) from the larger universe of all real property.
  - It is known that not all properties in a given class have an equal chance to be selected (to sell). Consider, for example, residential property in a tax district that has a lake. If there is a great demand for recreational property, lakeshore property has a greater chance to sell. A second example is the mercantile class in which some types of real estate such as bank property turn over slowly, if at all. Hence, we are making a strong assumption when we assume random sampling.
- 2. The universe from which the sample is selected is fairly homogeneous (the properties are similar).

Homogeneity of the universe (all the real property) refers primarily to the way in which property is assessed. If vacant and improved properties are assessed differently, there are two universes in a class rather than one. In such cases it may become necessary to stratify the sales sample into subsamples that are homogeneous. Though such stratification is ideal in theory, it breaks down in actual practice where we usually have at best a moderate volume of sales. It can be bad practice to stratify to the point that each subsample contains few sales. In the face of a limited number of sales, one is generally forced to make the assumption of a homogeneous universe and proceed.

# **SUMMARY**

The purpose of the procedure outlined in this section is to provide a comprehensive analysis of an assessment ratio series.

The graphical profile provides a universal comparative picture of any assessment/ratio distribution, since the vertical axis is stated in terms of relative deviation from the median.

The coefficient of concentration is an added refinement, which permits one to look more closely at the inner core of the distribution.

It may be said that any distribution, with a higher coefficient of concentration, regardless of the overall coefficient of dispersion is superior to one with a lower coefficient of concentration.

14-37 Revised 12/10

If it is assumed that the median is the best approximation to the common level of assessments in the primary assessment district under analysis, it follows in our example that since 52% of the properties are within  $\pm 15\%$  of the median, that 48% of the properties are paying in excess of 15% too much or too little of their fair share of the tax burden.

The purpose of the frequency chart is to provide a meaningful profile of the various assessment ratios, thus permitting a more refined and sensitive analysis of assessment conditions than would a single figure such as the coefficient of dispersion. On the following pages are found four frequency charts (profiles) of various dispersions. The charts are constructed based on a symmetrical distribution of the area under the "normal curve."

Figures 14-20, 14-21, 14-22, and 14-23 represent theoretical symmetrical distributions having a coefficient of dispersion of 10, 15, 25, and 35 respectively. While actual assessment/sales ratios will not, in most cases, present such symmetrical profiles, they will tend to approximate them. Gross variations from the theoretical distributions shown may also indicate further imperfections in either the assessment or the sales sample that was used.

#### **USE OF ASSESSMENT/SALES RATIOS**

We have looked at how assessment/sales ratios are developed and how statistical methods can be used to add meaning and understanding to these ratios. Next we will look at how the assessor can use these ratios and statistical methods to achieve better assessment uniformity within the municipality.

Assume that the assessor has calculated the following assessment/sales ratio analysis of the municipality:

Total Ass'd Total Sales Coefficient of Dispersion Value Value A/S Ratio Class 2.450.000 3.000.000 Residential 81.7% 21% 1,395,000 1,415,000 98.6% 8% Commercial 254,750 249,625 102.1% 7% Undeveloped

**Figure 14-20** 

If the goal of the assessor is to assess all property at 100% of market value, the assessor would conclude from the analysis that this goal has been met for the Commercial and Swamp/Waste classes; the assessment/sales ratios for the two classes are quite close to 100% and the coefficients of dispersion are excellent. However, the Residential class stands out as not meeting the goal; the assessment/sales ratio is not close to 100% and the coefficient of dispersion is poor. The assessor should further analyze the sales of the Residential class to determine why it is poorly assessed. Assuming that there are an adequate number of sales, the assessor should stratify the sales by neighborhood, by style, by age, and other features to determine whether just one or two types or locations of residential property are underassessed or if it is the entire class that is underassessed. Care must be taken to assure that each substrata contains more than just a few sales. The assessor may find it necessary to use prior years' sales in order to have an adequate number of sales for analysis. The prior years' sales would have to be adjusted for time as required.

Assume that the assessor calculates the following assessment/sales ratios for the various residential neighborhoods:

**Figure 14-21** 

Neighborhood	Assessed Value	Sales Value	Ratio	Dispersion
A	405,000	400,000	101.3%	8%
В	445,000	450,000	98.9%	3%
С	245,000	475,000	51.6%	26%
D	515,000	525,000	98.1%	7%
Е	540,000	550,000	98.2%	4%
F	300,000	600,000	50.0%	32%

14-38 Revised 12/10

From looking at the various ratios, the assessor could conclude that neighborhoods A, B, D, and E are quite close to 100% and the coefficient of dispersion is excellent. However, neighborhoods C and F are both underassessed and have poor coefficients of dispersion. The assessor can now concentrate on revaluing these two neighborhoods to bring them and thus the entire Residential class up to 100%.

The assessor could also stratify the sales by style, age, or other features to determine if there is any particular type of property that is poorly assessed. Again, care must be taken to assure that there is an adequate number of sales for each substrata for meaningful analysis. The more substrata that the assessor can identify and analyze, the easier it will be for the assessor to correct assessment problems. If, in our previous example, the assessor can also stratify the sales within the neighborhoods by style, age, and other features, the assessor may further narrow the properties that need attention. For example, if analysis of neighborhood C shows that all property meets the market value goal except for property built within the last two years, the assessor's efforts can be concentrated on that substrata. Efforts by the assessor to define and analyze various substrata can focus the attention of the assessor on those substrata that are in need of revaluation and prevent the assessor from spending time and effort on those areas that already meet the criteria of market value assessment.

The assessor can also use the assessment/sales ratio analysis to show the need for a revaluation of the entire municipality. Assume the assessor calculates the following assessment/sales ratios for the municipality:

Total Ass'd **Total Sales** Coefficient of Class Value Value A/S Ratio Dispersion 2,987,000 4,754,000 Residential 62.87% 23% 1.348,000 1,500,000 89.9% 18% Commercial Undeveloped 322.000 655,000 49.2% 25%

**Figure 14-22** 

The assessment/sales ratios are far apart and the coefficient of dispersion is fair to poor. Unlike the previous example, the assessor cannot concentrate on just one class or type of property. All classes and types of property will have to be reviewed by the assessor. A complete revaluation of the municipality may be the best way to provide the necessary resources to complete this overall review in a timely manner.

In a similar manner, the Department of Revenue uses assessment/sales ratios to ensure equity between municipalities. Assume that County "K" has only three assessment districts: Town "T," Village "V," and City "C." County "K" wishes to levy a property tax in the amount of \$40,000. Since the county has no assessment roll of its own, it will allocate or apportion the total levy among the three districts. The following chart shows the county tax being apportioned based on the assessed values of the municipalities:

% of Total Assessed County **County Tax** Municipal Portion of **County Levy** Value Assessed Value Levy Town "T" 800,000 19.5% x \$40,000 = 7.800= 2.920Village "V" 300 000 7.3% x \$40,000 City "C" 3,000,000 73.2% x \$40,000 = 29,280County "K" \$4,100,000 100% \$40,000

**Figure 14-23** 

If all three municipalities are assessing property at 100% of market value, then this is a fair allocation of the county levy and equity is achieved. However, not all municipalities assess at full market value. Assume that the Department of Revenue through analysis of the sales in the three municipalities has calculated the following assessment/sales ratios: Town "T": 40%, Village "V":30%, City "C":60%. The full or equalized value for each of the municipalities can be determined by dividing the assessed value by the assessment/sales ratio:

14-39 Revised 12/10

**Figure 14-24** 

	Assessed Value	A/S Ratio	Full or Equalized Value
Town "T"	800,000	40%	\$2,000,000
Village "V"	300,000	30%	1,000,000
City "C"	3,000,000	60%	5,000,000
County "K"	\$4,100,000		\$8,000,000

The county levy can then be calculated based on the full or equalized value:

**Figure 14-25** 

	Equalized Value	% of Total County Equalized Value		County Tax Levy		Municipal Portion of County Levy
Town "T"	\$2,000,000	25%	X	\$40,000	=	\$10,000
Village "V"	1,000,000	12.5%	X	\$40,000	=	5,000
City "C"	5,000,000	<u>62.5%</u>	X	\$40,000	=	25,000
County "K"	\$8,000,000	100%				\$40,000

It can be seen that by using the assessed values to apportion the county levy, the municipality that assesses at a lower level of assessment pays a smaller share of the county levy and, conversely, the municipality that assesses at a higher level of assessment pays a higher share of the county levy. However, by using the full or equalized value, each municipality bears its fair share of the county levy. While the illustration above relates to the apportionment of the county tax, the apportionment of school tax, sanitary districts, and other apportionments would be done in a similar manner.

# ANNUAL ASSESSMENT REQUIREMENT

In as much as Section 70.10 requires the assessment of all real and personal property each year and property taxes are levied annually and the property tax is an ad valorem tax, assessments should be set annually in order that property tax burdens may be distributed equitably.

This annual assessment requirement implies a conscious reevaluation of all appraisal factors used and, when one or more factors have changed, a recalculation of the appraisal upon which the assessment is based.

#### **ACTUAL VIEW**

The statutes require that real and personal property be valued from actual view or the best information obtainable. In the case of real property, actual view requires a detailed inspection of the interior and exterior of all buildings and improvements and the recording of complete cost, age, use, and accounting treatments. The state prescribed property records cards for use of assessing officers in the appraisal of real estate and the state prescribed personal property annual report forms are designed to aid in these processes.

14-40 Revised 12/10

## TRENDING FACTORS

The application of an across-the-board factor to all property of a class does not satisfy the annual reassessment requirement. (See; State of Wisconsin ex. rel., Phillis J. Kaskin and Yvonne L. Sokolski v. Board of Review, Kenosha Co.; 91 Wis. 2d, 272, 282 NW.2d. 620 (1979).

The annual reassessment requirement does not demand that all properties must be revisited or that an on-site reinspection be performed annually, although the more frequent the reinspections the better. For manufacturing property a five-year cycle is required; for counties under a county assessor system, a four-year cycle is mandated.

The application of assessment trending factors has been accepted by the court as long as different factors are applied to different subsets of properties and encompass the same factors that were considered in establishing the initial assessment.

14-41 Revised 12/10

## **GLOSSARY**

#### **TERM** HOW CALCULATED/USED

Coefficient of Concentration assessment uniformity.

Percentage of ratios which lie within  $\pm$  15% of the median; measures

Coefficient of Dispersion (relative) Take each ratio below the median and subtract it from the median, then take each ratio above the median and subtract the median from it. Sum the differences and divide by the total number of ratios. Then divide this result by the median; measures the average distance (in relative terms)

that individual ratios lie from median.

Coefficient of Variation Standard deviation divided by the mean times 100; indicates the degree

of concentration or spread in the distribution of assessment ratios.

(95%) Confidence Interval 1.96 times the standard error of the mean; establishes interval in which

the assessor can be 95% confident that population mean ratio will be

included.

Mean, simple Add up the ratios in the sample and divide by the number of ratios;

measure of central tendency (average).

Mean, weighted (aggregate ratio) The total of all individual assessments divided by the total of all

individual sales; measure of central tendency (average).

Median Arrange ratios in ascending order; if there are an odd number of ratios

> the median is the ratio located in the middle, if there are an even number of ratios the median is the average of the two; a measure of central

tendency for uniformity.

Mode Ratio that occurs most frequently.

Price related differential The simple mean divided by the aggregate ratio; indicates the degree to which

assessments are regressive (if greater than 1) or progressive (if less than

Standard deviation The square root of the variance; measures dispersion and variability of

normally distributed data.

Variance Take the difference of each ratio from the mean, square each of the

> differences and total the squares, then divide the sum by the number of ratios (n); needed to arrive at the standard deviation and to measure spread or variability. In some situations, n-1 is used as the divisor to

provide a more unbiased estimator of the population variance.

#### Sources

International Association of Assessing Officers. Property Appraisal and Assessment Administration. Chicago, Illinois, 1990.

Elzey, Freeman F. A First Reader in Statistics, Second Edition. Monterey, California: Brooks/Cole Publishing Company, 1974.

Moore, David S. Statistics, Concepts and Controversies. San Francisco, California: W. H. Freeman and Company, 1979.

## CHAPTER 15

## PERSONAL PROPERTY ASSESSMENT

Section 70.34, Stats., requires that "All articles of personal property shall, as far as practicable, be valued by the assessor upon actual view at their true cash value." The term "personal property" as defined in s. 70.04, Stats., includes all goods, wares, merchandise, chattels, and effects, of any nature or description, having any real or marketable value, and not included in the term "real property."

Section 70.30, Stats., states that "Every assessor shall ascertain and set down in separate columns prepared for that purpose on the assessment roll and opposite to the names of all persons assessed for personal property the number and value of the... items of personal property assessed to such person, which shall constitute the assessed valuation of the several items of property therein described..." The items of personal property with which the assessor must be concerned are:

- The number and value of steam and other vessels (boats and watercraft).
- The value of machinery, tools, and patterns.
- The value of furniture, fixtures, and equipment.
- The value of all other personal property except such as is exempt from taxation.

These basic items will be more fully described later in this chapter.

To properly perform the personal property assessments, the assessor must be able to distinguish between real and personal property. The correct classification of property as realty or personalty is important, for in some cases it determines whether the property is taxed at all. The question of whether a particular kind of property is assessed as real or personal property is not a question of optional choice on the part of the assessor. It is a matter of definition as written in the statutes and as clarified by interpretation of the courts. There will be cases where it is not clear whether a property is realty or personalty; therefore, the assessor must have a sound understanding of the law of fixtures and applicable court cases and opinions which may prove helpful in making the distinction. These have been discussed in detail in Chapter 21-Legal Reference.

Another area that sometimes poses problems for the assessor is how to distinguish merchants' stock-in-trade and manufacturers' materials and finished products (which are exempt) from the various items of personal property which are assessable. This issue has also been addressed in some detail in the Legal Reference (Chapter 21). The assessor should carefully study that section.

## WHEN ASSESSMENT MADE

The rule for the assessment of personal property is the same as that for real property, that is, as of the close of January 1. The timetable on page 15-2 is included to aid the assessor in planning the work schedule.

#### WHERE PERSONAL PROPERTY ASSESSED

Section 70.13(1), Stats., says "All personal property shall be assessed in the assessment district where the same is located or customarily kept except as otherwise specifically provided. Personal property in transit within the state on the first day of January shall be assessed in the district in which the same is intended to be kept or located, and personal property having no fixed location shall be assessed in the district where the owner or the person in charge or possession thereof resides, except as provided in subsection (5) of this section." Thus, the tax situs of personal property may or may not be the tax district in which it happened to be physically present as of the close of January 1.

15-1 Revised 12/10

Section 70.13, Stats., would appear to establish a very strong presumption in favor of the assessment district where the personal property is located at the close of the first day of January. However, if other facts can be established which overcome that presumption, then the property may be legally assessed in another assessment district. But, if no one comes forth with facts to rebut this presumption, then the physical location of the property on January 1 is the assessment district where the property should be assessed for that year. In most cases the assessor will have no problem in this respect; however, the law has provided rules for the exceptional cases. See the legal section (Chapter 21) for further definition.

## ASSESSOR'S TIMETABLE PERSONAL PROPERTY ASSESSMENT

Period or Date	Activities or Comment
September-October	Obtain personal property forms from County Clerk or refer property owners to the online form available on DOR's website at <a href="http://www.revenue.wi.gov/forms/govasr/spflist.html">http://www.revenue.wi.gov/forms/govasr/spflist.html</a> . The online form is an excel spreadsheet that computes totals from the values entered by the property owner. City, town or village forms that vary from the state prescribed form must be approved by the department of revenue.
September-December	Occupancy Check: Prepare names and addresses of personal property accounts for next year's roll. Add new accounts, do address changes, remove accounts that moved out of district or went out of business. Make note of vacant business locations.
December	Mail personal property returns timely so taxpayer has receipt of forms prior to January 1.
January 1 thru March 1	Receive, date, and office audit all forms as they are returned. Note any address and/or owner changes.
February 1	Send delinquent notice to occupational tax accounts.
March 1	Personal property filing due date. Mailing a delinquency notice to non-filers is advised. Contact filers of unacceptable reports for additional information.
March-April	Finalize value and enter into the roll. Mail notice of assessment to the following:
	<ol> <li>Doomages</li> <li>New Accounts</li> <li>All Accounts (Highly Recommended)</li> </ol>
May 1	Deadline to file a Computer Exemption Report (PA-004) with the Department of Revenue. The form is available on DOR's website and must be filed electronically. Failure to file the electronic form by midnight, May 1 will result in taxation districts forfeiting the opportunity to receive a municipal or TID computer exemption reimbursement.
1st Monday in May	Assessment roll completed and submitted to Municipal Clerk. Assessment roll open for public inspection.
2nd Monday in May	Assessor signs affidavit in assessment roll and attends board of review.
August 1	Deadline to amend the electronic Computer Exemption Report provided the original report was timely filed by May 1. Amendments are accomplished by printing "Amended" across the top of a printed copy of the initial report, printing the correct amounts next to each entry, and mailing the amended form to the appropriate equalization district office.
Year-Round	Review of media reports, telephone book, city directory, newspaper ads, etc. for new accounts or deletion of old accounts.

15-2 Revised 12/10

#### WHEN NO FIXED LOCATION

When personal property is determined to have no fixed location, s. 70.13(1), Stats., says it "...shall be assessed in the district where the owner or the person in charge or possession thereof resides, except as provided in subsection (5) of this section." Subsection (5), Stats., says, "As between school districts, the location of personal property for taxation shall be determined by the same rules as between assessment districts; provided, that whenever the owner or occupant shall reside upon any contiguous tracts or parcels of land which shall lie in two or more assessment districts, then the (personal property)... of such owner or occupant used, kept, or being upon such contiguous tracts or parcels of land, shall be assessed in the assessment district where such personal property is customarily kept."

## WHEN IN TRANSIT

Saw Logs. Section 70.13(2), Stats., "Saw logs or timber in transit, which are to be sawed or manufactured in any mill in this state, shall be deemed located and shall be assessed in the district in which such mill is located..."

## TO WHOM PERSONAL PROPERTY IS ASSESSABLE

Personal property may be assessed to the owner or to some other person who is in charge or in possession of the personal property. Frequently, leases state whether the owner or the lessee is responsible for the personal property taxes. The assessor may wish to consider the lease provisions when determining who to assess for the personal property. The following material discusses the provisions of Chapter 70 relating to whom personal property is assessable.

#### **TO ACTUAL OWNER**

Normally, "Personal property shall be assessed to the owner thereof, except that when it is in the charge or possession of some person other than the owner it may be assessed to the person so in charge or possession of the same. . . . ", as provided by s. 70.18(1), Stats.

#### WHEN A PERSON IS CONSIDERED TO BE AN "OWNER"

Since the term "owner" has several meanings such as legal, equitable, complete, and beneficial, it is necessary to know what the legislature meant by the term "owner". A strong clue to the legislative meaning of "owner" can be found in s. 70.19, Stats., which equates the term "owner" to the person beneficially entitled to the property. Therefore, the term "owner" means more than the mere holder of the bare legal title.

#### WHEN "OWNER" IS A PARTNERSHIP

Section 70.21, Stats., says, "The personal property of a partnership may be assessed in the names of the persons composing such partnership, so far as known or in the firm name or title under which the partnership business is conducted, and each partner shall be liable for the taxes levied thereon. . . ."

## WHEN "OWNER" IS DECEASED

Section 70.21, Stats., says, "Undistributed personal property belonging to the estate of a person deceased shall be assessed to the executor or administrator if one shall have been appointed and qualified, on the first day of January in the year in which the assessment is made; otherwise it may be assessed to the estate of such deceased person, and tax thereon shall be paid by the executor or administrator if one be thereafter appointed, otherwise by the person or persons in possession of such property at the time of the assessment."

Section 70.22(1), Stats., lists several alternate ways in which personal property of an estate which is being administered may be assessed by the local assessor. In case one or more of the executors of a will, or administrators or trustees of the estate are no longer residents of the state, the taxable personal property of the estate is assessed to the executors, administrators or trustees residing in the state. If there are two or more executors, administrators, or trustees residing in the state but in different assessment districts, the assessment of the personal property is in the name of all such executors, administrators or trustees. When none of the executors, administrators or trustees live in the state, the personal property assessment is in the name of either the estate, or the executors, administrators, or trustees.

For personal property which a deceased person owned but was omitted from the assessment roll, it was held in the case of *Bogue v. Laughlin*, 149 Wis. 271 (1912) that such property can be assessed against the executors.

## SOME OTHER PERSON IN CHARGE OR POSSESSION

Section 70.18(1), Stats., also provides that "Telegraph and telephone poles, posts, railroad ties, lumber, and all other manufactured forest products shall be deemed to be in the charge or possession of the person in occupancy or possession of the premises upon which the same shall be stored or piled, and the same shall be assessed to such person, unless the owner or some other person residing in the assessment district, shall be actually and actively in charge and possession thereof, in which case it shall be assessed to such resident owner or other person so in actual charge or possession; but nothing contained in this clause shall affect or change the rules prescribed in s. 70.13 respecting the district in which such property shall be assessed."

When personal property is assessed to someone other than the "owner", then, according to s. 70.19(2), Stats., "The person so assessed is personally liable for the tax on the property. The person has a personal right of action against the owner or person beneficially entitled to the property for the amount of the taxes and has a lien for that amount upon the property with the rights and remedies for the preservation and enforcement of that lien provided in sections 289.45 and 289.48 and is entitled to retain possession of the property until the owner or person beneficially entitled to the property pays the tax on the property or reimburses the person assessed for the tax if paid by that person."

However, by virtue of the language in s. 70.20(1), Stats., an "owner" of personal property can have a personal property tax liability even though the property was assessed to a different person who was "in charge or possession" on January 1. Section 70.20(1), Stats., says, "When personal property shall be assessed to some person in charge or possession thereof, other than the owner, such owner as well as the person so in charge or possession shall be liable for the taxes levied pursuant to such assessment; and the liability of such owner may be enforced in a personal action as for a debt. Such action may be brought in the name of the town, city or village in which such assessment was made. . . . "

#### **DISCOVERY OF PERSONALTY**

Personal property, as a class, presents problems in discovery and valuation that are not present in real estate. The many items to be valued, the movable nature of the property owned or leased, and the fact that property owners are not required to come to the assessor, requires that the assessor be alert and resourceful to be certain that all taxable property has been discovered, valued and listed on the assessment roll. Chapter 70 should be reviewed regularly for statutory changes affecting taxation or exemption of personal property.

When preparing to assess personal property, one of the first things to be done each year is to draw up a list of personal property owners as of January 1, using the previous year's personal property assessment roll as a beginning. The alert assessor will have made observations during the past year as to those opening a new business or a business that has changed hands or has been discontinued and can make additions or deletions to the list as necessary. Additional personal property may also be located when visiting business locations, or by checking telephone listings, a street address directory, license lists, building permits, newspaper ads, trade directories, professional directories, and private rating companies (i.e., Dunn & Bradstreet). A check should also be made of exempt institutions since they may contain assessable personal property owned by others. When making a check to locate personal property, it is recommended that a record be maintained of vacant locations, exempt institutions, and construction in progress for future reference.

#### **ACTUAL VIEW**

Section 70.34, Stats., states in part that "all articles of personal property shall, as far as practicable, be valued by the assessor upon actual view. . . ." This is a requirement which should be followed as much as possible. There is no good substitute for a personal inspection of the property. A personal visit often discloses facts which an office examination of the return does not reveal. Additional new accounts may be discovered, claims for obsolescence and depreciation may be discounted after discussion with the owners. The property owners may also have questions to be answered. The personal visit has a beneficial effect on property tax administration work in general as well as from a public relations standpoint.

## PERSONAL PROPERTY RETURNS

It may not always be practical for the assessor to view all personal property in the district. The legislature, as an aid to the assessor, has authorized the assessor to require certain property owners to furnish information on a personal property form as to the value of the personal property, owned by them and in their possession including the fair market value of property exempt under section 70.11(39), Stats. Section 70.35(1), Stats., states in part "To determine the amount and value of any personal property for which any person, firm or corporation should be assessed . . . the assessor may require such person, firm or corporation to submit a return of such property and of the taxable value thereof. There shall be annexed to such return the declaration of such person or of the managing agent or officer of such firm or corporation that the statements therein contained are true."

The personal property form, called the "Statement of Personal Property," is not required from farmers, firms, or corporations assessed under Chapter 76 (utilities), or any person, firm, or corporation whose personal property is not used for the production of income in industry, trade, commerce, or professional practice. Any property owner required to file a statement of personal property who fails to do so shall be denied any right of abatement at the Board of Review hearing unless the form is filed at that time with a statement of the reasons for failure to file in the manner required.

The form of the personal property statement is described by s. 70.35(2), Stats., and reads as follows: "The return shall be made and all the information therein requested given by such person on a form prescribed by the assessor with the approval of the Department of Revenue which shall provide suitable schedules for such information bearing on value as the Department deems necessary to enable the assessor to determine the true cash value of the taxable personal property, and of the personal property that is exempt under s. 70.11(39) or (39m), that is owned or in the possession of such person on January 1. The return may contain methods of deriving assessable values from book values and for the conversion of book values to present values, and a statement as to the accounting method used. No person shall be required to take detailed physical inventory for the purpose of making the return required by this section."

The personal property forms are available from the county clerk and should be mailed or delivered to owners of property shortly before January 1. This should allow property owners enough time to properly complete the forms and return them by the March 1 statutory due date as provided in s. 70.35(3), Stats. It states: "Each return shall be filed with the assessor on or before March 1 of the year in which the assessment . . . is made. The assessor, for good cause, may allow a reasonable extension of time for filing the return. All returns filed under this section shall be the confidential records of the assessor's office, except that the returns shall be available for use before the Board of Review as provided in this chapter. No return required under this section is controlling on the assessor in any respect in the assessment of any property."

The assessor may find it practical to personally deliver the statements to personal property owners. By doing so, the assessor can more readily discover address changes, changes in existing accounts, new accounts, accounts which no longer exist, and can be sure that each taxpayer required to file a statement of personal property actually receives the statement.

Whether the statements are mailed or hand-delivered, the assessor should follow-up on any which are not returned in a timely manner. This will help to avoid delay in completion of the assessment roll and Board of Review proceedings.

When a personal property return is received by the assessor, it should be checked for accuracy in arithmetic and procedure by someone familiar with accounting principles and property tax laws. This must not be neglected. The return should be signed and dated. The correct name of the owner is important. Trade names such as "Jack's Tap" should not be used for a sole proprietorship, rather the owner's name, should be used.

There may be times when the assessor is unable to determine the amount of personal property owned by a taxpayer. This may be due to the taxpayer's failure to file the statement of personal property, improper completion of the statement, and/or inability or unwillingness on the part of the taxpayer to submit to examination under oath or to allow the assessor to view the personal property for the purpose of making an assessment. When this happens, it will be necessary for the assessor to arrive at an assessment independent of these means, from whatever information is available. In such cases, there may be very little information upon which to base the assessment; however, this does not relieve the assessor of responsibility for making the assessment. In fact, if the assessor is reasonably certain that unreported personal property exists, it is a procedural error to omit that property from assessment. The intentional omission of any property could result in revocation of certification proceedings on the basis of misconduct or negligence.

The process of making an assessment without actually viewing the property or receiving the taxpayer's declaration of personal property is known as a "doomage assessment." This term dates back to the days of early England when property owners were required to declare the extent and value of their holdings which were recorded in the "Doomsday Book." Any landowners who did not report their holdings by the designated "Doomsday" were given what was called a "doomage assessment."

A notice of doomage assessment, although not required by statute, should be sent to the property owner. Many districts, as a matter of good public relations, send out notices showing current assessed values in any case. This procedure is highly recommended. The Department of Revenue prescribes an assessment notice form for personal property. A sample copy of the form is included in Chapter 17. Copies of the notice form can be obtained from the county clerk.

Section 70.35(6), Stats., states in part, "The return required by this section shall not be demanded by the assessor from . . . any person, firm or corporation whose personal property is not used for the production of income in industry, trade, commerce, or professional practice." If an individual or firm owns personal property for the purpose of producing gross income, the owner must file a return even though the business may have operated at a loss for the year.

This means the assessor cannot require a return for personal property owned by individuals for their personal use or by individuals or entities exempt under ss. 70.11, 70.111, or 70.112, Stats. If an individual or firm owns personal property for the purpose of producing gross income, the owner must file a return even though the business may have operated at a loss for the year. Returns should also be required from seasonal operations that are closed on January 1.

Personal property must meet the statutory criteria, primarily ss. 70.11, 70.111, and 70.112, to be exempt. If the property is converted to an exempt use, such as a personal use of a hobby, it may qualify for exemption. However, if the property is used for business purposes, it is assessable. For example, a real estate appraisal firm operating out of the owner's home uses office furniture which is assessable. If the firm goes out of business and the furniture is converted to personal, non-business use, it would be exempt as household furnishings.

On the other hand, assume an appraisal firm operating out of an office building has desks, tables, and file cabinets. If this firm goes out of business, and if this furniture is not converted to an exempt use it remains assessable.

#### **FORFEITURES**

Section 70.36 (1), Stats., defines a forfeiture for "Any person, firm, or corporation in this state owning or holding personal property of any nature or description, ..., which property is subject to assessment, who shall intentionally make a false statement to the assessor of that person's, firm's, or corporation's assessment district or to the board of review thereof with respect to such property, or who shall omit any property from any return required to be made under s. 70.35, with the intent of avoiding the payment of the just and proportionate taxes thereon, shall forfeit the sum of \$10 for every \$100 or major fraction thereof so withheld from the assessor or board of review."

Additionally, section 70.36(1m), Stats., says, "Any person, firm or corporation that fails to include information on property that is exempt under s. 70.11(39) on the report under s. 70.35 shall forfeit \$10 for every \$100 or major fraction thereof that is not reported."

Under section 70.36(2), Stats., it is the duty of the district attorney to investigate complaints made by the assessor or by a member of a board of review regarding an owner of personal property subject to assessment, who intentionally make a false statement to the assessor regarding that property, or who fails to report information on property exempt under s. 70.11(39) or (39m), Stats. All forfeitures collected under the provisions of s.70.36(1) and s. 70.36(1m) are paid to the treasury of the taxation district in which such property had its situs for taxation.

## **CLASSIFICATION OF PROPERTY**

As part of the discovery process, the assessor should be sure that all items are properly classified as real or personal property. This is often a gray area and is discussed more fully in Chapter 21. The important point is that both the assessor and the taxpayer know the classification of various items for report purposes. Misunderstandings between the assessor and the taxpayer can lead to double assessments and omitted property.

For example, the assessor may have considered the heating system boiler to be part of the real property and assessed it as such while the taxpayer carried this boiler as personal property on the company books and included it on the personal property return as machinery and equipment. The result would be double assessment.

To help prevent this from happening, the assessor must carefully review the taxpayer's personal property return and all notes made during the actual view of the property. The assessor must review this schedule with the owner and resolve any items on which the assessor and the taxpayer disagree. Problems can be resolved either by the assessor adjusting the assessment to coincide with the taxpayer's return or by the taxpayer changing the way the items are reported. For some items there is no choice (see s. 70.04, Stats.) as the Legislature has defined them as personal property and they must be assessed as such.

## LEASEHOLD IMPROVEMENTS

Any alterations, additions or improvements made by a tenant to leased or rented premises which add value to a property, are subject to assessment as personal property or real estate; the nature of the leasehold improvements and terms of the lease notwithstanding. Leasehold improvements are a cost to the tenant and represent an added increment of value to the property. This is not to say that the tenant cost necessarily adds value to the building in the same amount. This increment of value relates only to the tenant improvement, as there may also be an additional lessee's interest as evidenced by an uneconomic (low) rent. One must remember that the value for tax purposes represents the total of all interests to the property.

Tenant leasehold improvements should be included in the real estate assessment.

- 1. The valuation of real estate should be based on market rent, irrespective of the fact the tenant has an interest in the property due to the improvements.
  - a. This rent includes tenant improvements of a real estate nature.
  - b. Specialized equipment such as dental chairs, laboratory fixtures, etc., would be assessable on the personal property roll as Furniture and Fixtures or Machinery and Equipment.
- 2. The reporting of leasehold improvements on personal property returns is necessary so that the leasehold improvements in question can be identified in order to avoid taxation of these items both as real and personal property.
- 3. It should be recognized that items other than basic real estate items may have limited value to subsequent tenants.

The assessor should, at the very least, include "Vanilla Shell" items in the real estate assessment. Vanilla Shell is a term used to describe the condition a landlord delivers rentable premises. The term can have different meanings for different landlords or different commercial real estate brokers. For real estate assessment purposes the term shall include the following:

- Four walls, including two demising walls, ready for paint and/or wall covering.
- Finished floor system, to include concrete floor and floor covering.
- Finished ceiling system, to include drop ceiling system and panels or drywall ceiling.
- Standard electrical system with adequate output capacity and adequate/standard lighting.
- Standard plumbing system to include restroom(s) which are fully functional and to code.
- Standard HVAC system to include ductwork for heating/cooling and air conditioning system with adequate output capacity.
- Fire sprinklers.
- All work exterior to the rentable premises completed, to include storefront entries commensurate with the quality of the development, and rear employee/ delivery entrances.

This definition <u>does not</u> include wall coverings, interior partitions and trade fixtures.

## **CLASSIFICATION GUIDE - REAL VS. PERSONAL**

In most cases, a particular piece of property is clearly personal property or unquestionably real property. In some instances, however, the lines appear blurred. When this happens, distinguishing between real and personal property becomes a significant challenge.

#### **DEFINITIONS**

Real property as described in s. 70.03, Wis. Stats., includes not only the land itself but all buildings and improvements thereon, and all fixtures and rights and privileges appertaining thereto.

Personal property as defined in s. 70.04, Wis. Stat., includes all goods, wares, merchandise, chattels, and effects, of any nature or description, having any real or marketable value and not included in the term "real property".

The conclusion that can be drawn from these two definitions is that classification as real estate is the primary focus for the assessor, as personal property is defined by the statutes as those items <u>not</u> included in the term real property. The thought process that the assessor should give primary consideration to classifying assets as real estate is consistent with established practices and Wisconsin case law.

The basic factors for determining whether an item should be classified as real or personal property are designed use and purpose. Normally, the land and all permanent structures on the land, all mechanical and other features within the structures designed for the safety and comfort of the occupants, and all permanent land improvements added for the utilization of the land are considered real estate.

Land improvements generally considered real property include retaining walls, piling and mats for general improvements of the site, private roads, paved areas, culverts, bridges, viaducts, subways, tunnels, fencing, reservoirs, dikes, dams, ditches, canals, private storm and sanitary sewers, private water lines for drinking, sanitary and fire protection, fixed wharves and docks, permanent standard gauge railroad tracks, and yard lighting.

Building components generally considered real property include foundations, walls, floors, roof, insulation, stairways, catwalks, skywalks, partitions, loading and unloading platforms and canopies, systems designed for occupant comfort such as heating, lighting, air conditioning, ventilating, sanitation, fixed fire protection, plumbing and drinking water, elevators, and escalators.

Personal property includes all process machinery and equipment, furniture, fixtures, and inventory.

#### **TESTING TO DETERMINE CLASSIFICATION**

Wisconsin case law (please see the Fixtures Section in Chapter 21) suggests three tests to determine whether a piece of property should be classified real or personal.

**FIRST TEST – Anne xation.** Is the method of attachment such that removal from the real estate will not damage the article being removed or to the realty from which it is removed? (Damage implies loss in value). Attachment may be by:

- a. Gravity or weight of the object itself.
- b. Physical connection.
- c. Incorporation to the real estate.

Examples of physical attachment include: water pipes, electrical wiring, linoleum, heavy industrial machinery kept in place by their own weight.

**SECOND TEST - Intention of the Parties**. Is the article attached with the intention of making it a permanent part of the building? Would the average person consider this article a permanent fixture?

For example, wall-to-wall carpeting, whether hardwood, concrete slab or masonite is underneath, is generally considered part of the real estate.

**THIRD TEST - Relationship of the P roperty**. Is there any special adaptation between the article and the premises? Personal property designed for and used in the "normal use" of a parcel of land may be classified as real property. Permanent physical attachment is not always necessary for personal property to become a fixture to the real estate.

Examples include storms and screens, specifically built for a house, a built-in oven which merely sits in a cabinet specifically built to hold it, house keys, church pews.

In summary, in order to decide whether items are assessable as real estate, you must ask yourself in each particular instance:

- 1. How attached is this article to the real estate?
- 2. Would there be damage to the article and/or the real estate if the article were removed?
- 3. What would the typical owner's intent be in installing this article? Would it remain as an integral part of the real estate if sold?
- 4. Was this article specifically adapted to this particular real estate?

It should be recognized in classifying items, that a particular property may have unique characteristics and circumstances, such as buildings on leased land.

The assessor should also be aware that the use of a particular valuation approach does not automatically preclude classification as real or personal property. For example, leasehold improvements are appropriately classified as real estate for all the above stated rationale <u>and</u> the assessor uses a market rent for improved space when using an income approach. If a cost approach is used, items can be costed out for real estate as well as personal property.

Suggested classifications for certain items follow. This is to be used as a general guide only. However, the rationale as described in this section, clarifies that such items as tavern bars and back bars, gas station pumps and tanks, safe deposit boxes, apartment furnishings and appliances, are properly classified as real property. Consult the laws and your real estate costing manual for further reference. Refer to this Chapter and the Fixtures Section in Chapter 21.

## REAL PROPERTY VS. PERSONAL PROPERTY CLASSIFICATION GUIDE

The use and purpose determine whether items should be classified as real or personal property. Normally, the land and all permanent structures on the land and all permanent land improvements are considered real estate.

For example, land improvements generally considered real property include retaining walls, piling and mats for general improvements of the site, private roads, paved areas, culverts, bridges, viaducts, subways, tunnels, fencing, reservoirs, dikes, dams, ditches, canals, private storm and sanitary sewers, private water lines for drinking, sanitary and fire protection, fixed piers, fixed wharves, and fixed docks, permanent standard gauge railroad tracks, and yard lighting.

Building components generally considered real include foundations, walls, floors, roof, insulation, stairways, catwalks, skywalks, partitions, loading and unloading platforms and canopies, systems designed for occupant comfort such as heating, lighting, air conditioning, ventilating, sanitation, fixed fire protection, plumbing and drinking water, elevators, and escalators.

Personal property includes all process machinery and equipment, furniture, fixtures and inventory not classified as realty.

Section 70.03, Stats., defines real property as the land, buildings, improvements, and fixtures thereon. Section 70.04, Stats., defines personal property as all goods, wares, merchandise, chattels, and effects that are not real property.

The following guidelines contain recommendations for classifying individual items. The assessor should also consider the specific facts of each situation when determining the classification of individual items. The assessor should also refer to Section 21.5 for relevant court cases and Attorney General opinions concerning this subject.

CATEGORY	ITEM	CLASSIFICATION
Buildings	Air Conditioning – Central	Real
J	Air Conditioning – Wall	
	Air Conditioning – Window	
	Security system (cameras, monitors, alarms)	Personal
	Boiler – for heating building	Real
	Cold Storage—Built-in	Real
	Cold Storage- Walk-in Coolers	Personal
	Cold Storage - Free standing	Personal
	Cold Storage - Movable (knock-down type)	Personal
	Dock Leveler	Real
	Door - Automatic	Real
	Dumbwaiter	Real
	Elevator	Real
	Escalator	Real
	Man Lift	Real
	Internal Wiring for sound, intercom, surveillance & music	systemsReal
	Equipment for sound, intercom & music systems—Free sta	inding Personal
	Sidewalk Lift	Real
	Sprinkler System	Real
	Cooking Range—Free standing	
	Cooking Range—Built-in	Real

	Furnace—Free standing.	Personal
	Furnace—Built-in	
	Surveillance Equipment—Free standing	
	Water Heaters – General Purpose.	
	Water Heaters – Special Purpose Only (Laundromats, car wash)	
	water freaters Special Furpose only (Edunationials, car wash)	1 61501141
Yard Items	Loading Docks	Deal
raru mems	7	
	Bulkheads	
	Fencing	
	Incinerator	
	Overhead Walkway	
	Satellite Dish	
	Satellite Receiver	
	Scale House	Real
	Scale—Platform—Built-in	Real
	Scale - Platform - Portable	Personal
	Sign – Attached to Building	Personal
	Sign – Billboard	Personal
	Sign – Pylon (Sign Face)	
	Sign – Pylon (Footing, Foundation, Pole Structure)	
	Tower - Communication.	
	Tower - Radio station	
	Tower - Television station	
	Railroad Siding	
	Tunnel	
	Skywalk	
	Utility shed	Keai
Powling Lange	I and and Daturn	D <sub>oo</sub> 1
<b>Bowling Lanes</b>	Lane and Return	
<b>Bowling Lanes</b>	Lane and Return	
J	Pinspotter	Personal
Bowling Lanes  Car Washes	Pinspotter  Equipment	Personal
J	Pinspotter	Personal
Car Washes	Pinspotter  Equipment Plumbing, Piping & Wiring	Personal Personal Real
Car Washes Commercial	Pinspotter  Equipment Plumbing, Piping & Wiring  Glass on Framing	Personal Personal Real Real
Car Washes	Pinspotter  Equipment Plumbing, Piping & Wiring  Glass on Framing Plastic on Framing	Personal Personal Real Real Real
Car Washes Commercial	Pinspotter  Equipment Plumbing, Piping & Wiring  Glass on Framing	Personal Personal Real Real Real
Car Washes  Commercial Greenhouses	Pinspotter  Equipment Plumbing, Piping & Wiring  Glass on Framing Plastic on Framing Heating System	Personal Personal Real Real Real Real Real
Car Washes  Commercial Greenhouses  Commercial	Pinspotter  Equipment Plumbing, Piping & Wiring  Glass on Framing Plastic on Framing Heating System  Nets	Personal Personal Real Real Real Real Personal
Car Washes  Commercial Greenhouses	Pinspotter  Equipment Plumbing, Piping & Wiring  Glass on Framing Plastic on Framing Heating System  Nets Boat Hoists (portable)	Personal Personal Real Real Real Real Personal Personal
Car Washes  Commercial Greenhouses  Commercial	Pinspotter  Equipment Plumbing, Piping & Wiring  Glass on Framing Plastic on Framing Heating System  Nets Boat Hoists (portable) Boat Hoists (fixed)	Personal Personal Real Real Real Real Personal Personal Personal
Car Washes  Commercial Greenhouses  Commercial	Pinspotter  Equipment Plumbing, Piping & Wiring  Glass on Framing Plastic on Framing Heating System  Nets Boat Hoists (portable)	Personal Personal Real Real Real Real Personal Personal Personal
Car Washes  Commercial Greenhouses  Commercial Fishing	Pinspotter  Equipment Plumbing, Piping & Wiring  Glass on Framing Plastic on Framing Heating System  Nets Boat Hoists (portable) Boat Hoists (fixed) Processing Tables or Benches	Personal Personal Real Real Real Real Personal Personal Personal Personal
Car Washes  Commercial Greenhouses  Commercial Fishing	Pinspotter  Equipment Plumbing, Piping & Wiring  Glass on Framing Plastic on Framing Heating System  Nets Boat Hoists (portable) Boat Hoists (fixed) Processing Tables or Benches  In Community, Check local ordinances	Personal Personal Real Real Real Personal Personal Personal Personal
Car Washes  Commercial Greenhouses  Commercial Fishing	Pinspotter  Equipment Plumbing, Piping & Wiring  Glass on Framing Plastic on Framing Heating System  Nets Boat Hoists (portable) Boat Hoists (fixed) Processing Tables or Benches	Personal Personal Real Real Real Personal Personal Personal Personal
Car Washes  Commercial Greenhouses  Commercial Fishing  Manufactured or Mobile Home	Pinspotter  Equipment Plumbing, Piping & Wiring  Glass on Framing Plastic on Framing Heating System  Nets Boat Hoists (portable) Boat Hoists (fixed) Processing Tables or Benches  In Community, Check local ordinances Owner's lot, Permanent foundation & Utilities	Personal Personal Real Real Real Personal Personal Personal Personal Real
Car Washes  Commercial Greenhouses  Commercial Fishing  Manufactured or Mobile Home  Manufactured or	Pinspotter  Equipment Plumbing, Piping & Wiring  Glass on Framing Plastic on Framing Heating System  Nets  Boat Hoists (portable) Boat Hoists (fixed) Processing Tables or Benches  In Community, Check local ordinances Owner's lot, Permanent foundation & Utilities  Laundry Building, Bathhouse, Swimming Pool, etc	Personal Personal Real Real Real Personal Personal Personal Personal Personal Real Personal
Car Washes  Commercial Greenhouses  Commercial Fishing  Manufactured or Mobile Home  Manufactured or Mobile Home	Pinspotter  Equipment	Personal Personal Real Real Real Personal Personal Personal Personal Personal Personal Personal Personal
Car Washes  Commercial Greenhouses  Commercial Fishing  Manufactured or Mobile Home  Manufactured or	Pinspotter  Equipment Plumbing, Piping & Wiring  Glass on Framing Plastic on Framing Heating System  Nets Boat Hoists (portable) Boat Hoists (fixed) Processing Tables or Benches  In Community, Check local ordinances Owner's lot, Permanent foundation & Utilities  Laundry Building, Bathhouse, Swimming Pool, etc Poles and Lighting Sewer System	Personal Personal Real Real Real Personal Personal Personal Personal Real Personal Real Personal
Car Washes  Commercial Greenhouses  Commercial Fishing  Manufactured or Mobile Home  Manufactured or Mobile Home	Pinspotter  Equipment Plumbing, Piping & Wiring  Glass on Framing Plastic on Framing Heating System  Nets Boat Hoists (portable) Boat Hoists (fixed) Processing Tables or Benches  In Community, Check local ordinances Owner's lot, Permanent foundation & Utilities  Laundry Building, Bathhouse, Swimming Pool, etc. Poles and Lighting Sewer System Water System	Personal Personal Real Real Real Personal Personal Personal Personal Real Personal Real Real Real Real Real Real
Car Washes  Commercial Greenhouses  Commercial Fishing  Manufactured or Mobile Home  Manufactured or Mobile Home	Pinspotter  Equipment Plumbing, Piping & Wiring  Glass on Framing Plastic on Framing Heating System  Nets Boat Hoists (portable) Boat Hoists (fixed) Processing Tables or Benches  In Community, Check local ordinances Owner's lot, Permanent foundation & Utilities  Laundry Building, Bathhouse, Swimming Pool, etc Poles and Lighting Sewer System	Personal Personal Real Real Real Personal Personal Personal Personal Real Personal Real Real Real Real Real Real
Car Washes  Commercial Greenhouses  Commercial Fishing  Manufactured or Mobile Home  Manufactured or Mobile Home Community	Pinspotter  Equipment Plumbing, Piping & Wiring  Glass on Framing Plastic on Framing Heating System  Nets Boat Hoists (portable) Boat Hoists (fixed) Processing Tables or Benches  In Community, Check local ordinances Owner's lot, Permanent foundation & Utilities  Laundry Building, Bathhouse, Swimming Pool, etc. Poles and Lighting Sewer System Water System Walk, Driveway and Parking Area, Streets	Personal Personal Real Real Real Personal Personal Personal Personal Personal Personal Real Real Real Real Real Real Real Real
Car Washes  Commercial Greenhouses  Commercial Fishing  Manufactured or Mobile Home  Manufactured or Mobile Home Community	Pinspotter  Equipment Plumbing, Piping & Wiring  Glass on Framing Plastic on Framing Heating System  Nets Boat Hoists (portable) Boat Hoists (fixed) Processing Tables or Benches  In Community, Check local ordinances Owner's lot, Permanent foundation & Utilities  Laundry Building, Bathhouse, Swimming Pool, etc. Poles and Lighting Sewer System Water System	Personal Personal Real Real Real Personal Personal Personal Personal Personal Personal Real Real Real Real Real Real Real Real

	Piping	Real
Restaurants & Bars	Bar and Back Bars—Built-in	
	Equipment	
	Sink used in conjunction with business operation—Built-in	Real
Theaters - Indoor	Equipment	Personal
	Seats	Personal
Theaters - Outdoor	Concession Stand & other buildings	Real
	Screen	
	Speaker, Post and Underground Wiring	Real
Special Items	Craneway - Independent of building structure	Personal
•	Craneway - Integrated with building structure	
	Crane Motor and Mechanism	
	Grain Elevator	Real
	Kiln	Real
	Silo - Farm only	Real
	Swimming Pool - Inground	
	Tank – Storage – Above Ground	
	Tank – Storage – Underground	Real
<b>Auto Services</b>	Compressor	Personal
	Lift/Hoist—Built-in	Real
	Lift/Hoist - Surface Mounted	Personal
	Pump	Personal
	Service Station Yard Lighting	
	Tank - Above Ground	Personal
	Tank - Underground	Real
Apartments	Carpeting - Installed and attached	Real
•	Appliances—Built-in (ranges, dishwashers, etc.)	Real
	Appliances—Freestanding	Personal
Banks	Counter—Built-in	Real
	Alarm Systems	Personal
	Night Depository	Real
	Safe—Built-in	Real
	Safe - Movable	Personal
	Safe Deposit Boxes	Real
	Surveillance System	
	Vault	Real
	Vault Door	Real
	Window - Tellervue	Personal
	Window - Walk-up	Real
<b>Beauty &amp; Shop</b>	Built-in Basins and Sinks used in conjunction with business	Real

## **DATA COLLECTION AND REVIEW**

To aid the assessor in determining the amount and value of personal property for which any person, firm, or corporation should be assessed, section 70.35 of the statutes gives the assessor the authority to examine such person or the managing agent or officer of any firm or corporation under oath as to all such items of personal

property and the taxable value. In the alternative, the assessor may require such person, firm, or corporation to submit a personal property return.

Traditionally, there has been difficulty getting taxpayers to properly complete and return the statement of personal property; however, this is not the only alternative available to the assessor. Where it is anticipated that a personal property statement will not be returned, or returned with insufficient data, the assessor should consider examining the taxpayer under oath as to the items of personal property and the taxable value instead of sending the taxpayer a statement of personal property to complete. By doing this, the assessor can ask the taxpayer questions about types of equipment, dates acquired, original acquisition costs, etc. The taxpayer can be examined at the same time the assessor views the personal property.

If the taxpayer refuses to discuss the amount and value of personal property, or to allow the assessor to view the personal property, the assessor is forced to make a "doomage" assessment, based on the best information available. When the Board of Review meets, whether or not the taxpayer appeals the assessment, the assessor may then request the Board of Review to subpoena from the taxpayer the production of all books, inventories, appraisals, documents, and other data which may throw light upon the value of property as provided by section 70.47(8)(d). Keep in mind that at this point, the assessor has signed the assessment roll and cannot impeach the affidavit. It would then be up to the Board of Review to call upon the assistance of an expert to review the taxpayer's books, come up with an opinion of market value, and then present sworn testimony to the Board regarding the value of the property. The taxpayer must be given proper notice as required by section 70.47(10) and be given an opportunity to present testimony if so desired.

In cases where the taxpayer is willing to meet and provide information on the property or even allow access to the books, the assessor must be prepared to ask the right questions and know what to look for when reviewing the taxpayer's books and viewing the property. The following information on audit procedures is provided to assist the assessor in preparing to meet with the taxpayer.

#### **AUDIT PROCEDURES**

- 1. Contact the taxpayer and find out where the accounting records are located and the name of the person to contact.
- 2. Contact the taxpayer ahead of time so the taxpayer has time to prepare and gather together all of the necessary records.
- 3. During the initial contact, specify exactly what records you want to see and for what time period.
- 4. Prior to beginning the audit, hold an interview with the contact person to get general types of information:

#### A. Capitalization policy

- 1) Does the company expense or capitalize asset purchases? If the assets are recorded as expenses, they will not show up on the personal property form. The assessor will have to add these items to the asset accounts to get a true valuation of the assets.
- 2) Does the company expense or capitalize sales and use taxes and freight charges? These items are a normal part of the acquisition cost of the assets and should be added to the assets cost.
- 3) Does the company write off fully depreciated assets? Assets may be fully depreciated for accounting purposes and still be used. Therefore, the value of fully depreciated assets must be included with other assets.

- 4) What is the company policy for writing off scrapped or sold assets? The assessor must make sure that scrapped or sold assets have been disposed of prior to the assessment date. If these items are still located on the company's premises, the assessor should include them in the valuation of assets.
- 5) Does the company capitalize or expense equipment repairs? Any repair that increases the value of the asset, i.e., lengthens its life or improves its productivity, must be capitalized or added to the value of the asset. Normal maintenance, such as minor adjustments or tune-ups, may be expensed.
- 6) What is the company policy for trade-in allowances? The trade-in allowance should be used to offset the salvage value of the asset traded in. It should not be a deduction from the value of the asset purchased.
- B. Is there a reconciliation schedule between book amounts and the amounts reported on the statement of personal property? The amounts reported on the personal property statement should be the original cost of acquisition. Any differences should be closely scrutinized to verify their validity.
- C. Are purchases recorded as goods are received, as goods are ordered, or as goods are invoiced? The assessor is required to assess the property that is located at the company as of January 1. If the purchases are recorded as goods are ordered, the asset may be on the books but not at the company as of January 1. If the purchases are recorded as goods are invoiced, they may be at the company and in use but not on the books
- D. Find out if the company is carrying assets on the books that are normally located outside of the municipality (be sure that assets which are located in another municipality are not assessed in your district).
- E. Ask general questions about the company including: number of employees, how long the company has been in operation, sources of supplies and types of equipment used.
- 5. After the interview, take a tour of the company's facilities and view property to verify condition. Ask questions. Try to find out the age, type of equipment, whether there have been improvements to that type of equipment which would render the present equipment obsolete. Observe smaller items that may have been expensed at the time of purchase and do not appear on the books--they are assessable. When viewing property, ask which equipment, if any, is leased (be sure that it is assessed to the proper person). When viewing the property, it will be helpful to use some type of data collection form on which to record information.

During the tour, select some very old and some very new equipment for tracing through the records to determine whether the old equipment is on the books or written off. Trace new equipment to the invoices to determine whether the date received coincides with the date entered in the records. Trace a sampling of the more expensive pieces of equipment to the purchase invoices to verify that the recorded costs incorporate taxes (including sales taxes) and freight. Be sure that installation costs are also included.

- 6. Following the interview and tour of facilities, begin the audit. There are a number of different types of records you may encounter:
  - A. General ledger—This is used by the company to prepare financial statements.
  - B. Subsidiary ledger–Supports the general ledger.
  - C. Books of original entry-These are the sales, purchases, cash disbursements and general journals

from which the ledger entries are derived.

- D. Primary source documents-i.e., invoices.
- E. Substantiating Documentary Evidence–Sales orders, shipping records, bills of lading, sales contracts, purchase orders, receiving records, etc.
- F. External Evidences—Tax returns, fire insurance policies, statements for credit reports.
- G. Company policies and practices–Minutes of board meetings, budgets, accounting procedures.
- H. Computer generated records.
- 7. Select one year to audit and request a chart of accounts, financial statements prepared around January 1, the general ledger, and the supporting ledgers. Using these documents, verify the accuracy of the property statement.
  - A. Be sure that all purchases received prior to January 1 and any goods purchased but in-transit on January 1 are included (this may require a check of suppliers invoices and the purchase journal). Verify that all purchases have been reported. Remember that inventories are exempt from property taxes.
  - B. Be sure that supplies are not included as exempt inventory. Supplies may be charged to a separate inventory account or they may be expensed as they are purchased. Supplies on hand are assessable.
  - C. Verify the machinery and equipment account. Your primary concern is acquisition cost and the year acquired. Review credit entries to the equipment accounts. Verify that all scrapped, fully depreciated, or sold items have been disposed of. If they are still in use, they are assessable. Be sure that all new acquisitions have been posted (some companies don't do it until several months after purchase). Be sure to find out if the company expenses or capitalizes equipment. If the equipment is expensed, the investment in equipment will be understated if the total is taken from the machinery and equipment account.
  - D. Leasehold improvements and building accounts should be reviewed for items that qualify as machinery and equipment.
  - E. Verify the amounts reported and the year acquired as shown on the property statement against the detail equipment ledger.
  - F. Remember that the asset costs of acquisition as listed on the books are historical costs.

## LISTING OF PERSONAL PROPERTY

Section 70.29, Stats., says, "The assessor shall place in one distinct and continuous part of the assessment roll all the names of persons assessed for personal property, with a statement of such property in each village in his assessment district, and foot up the valuation thereof separately; otherwise he shall arrange all names of persons assessed for personal property on his roll alphabetically so far as he conveniently can. He shall also place upon the assessment roll, in a separate column and opposite the name of each person assessed for personal property, the number of the school district in which such personal property is subject to taxation."

The assessor should take special note of s. 70.19(1), Stats., which relates to listing personal property which is to be assessed to some person in charge or possession who is not the owner or person beneficially entitled to

the property. It says, "...the assessment thereof shall be entered upon the assessment roll separately from the same person's assessment of the person's own personal property, adding to the person's name upon such roll words briefly indicating that such assessment is made to the person as the person in charge thereof as occupant or possessor of the premises on which such property is stored or piled or as the spouse, agent, lessee, occupant, mortgagee, pledgee, executor, administrator, trustee, assignee, receiver or other representative of the owner or person beneficially entitled thereto; but a failure to enter such assessment separately or to indicate the representative capacity or other relationship of the person assessed shall not affect the validity of the assessment."

## **VALUATION OF PERSONAL PROPERTY**

The statutory standard for the valuation of personal property is true cash value. In view of the fact that many districts assess property at some fraction of full value, the assessor must exercise particular care so that the assessments of personal property as a class bear the same relation to statutory value as real property as a class. Of note: The assessor is not limited to using the value submitted by the property owner. If the assessor has sales or rental income on like property, that information can be used to determine value. In the case of rented boat slips and airplane hangers, if there are sales or rent information available, it may be the best evidence of value. See *State ex rel. Berg Equipment Corp. v. Board of Review, Town of Spencer* in Chapter 21, "Tax assessment must be based on market value and not on depreciated book value." The personal property has value if it is still in use regardless of the accounting book value. To assist the assessor in determining the relationship between real and personal property, the Department of Revenue makes available to local assessor's information on the level of assessments.

## **BOATS AND OTHER WATERCRAFT NOT EXEMPT**

Section 70.111(3), Stats., exempts watercraft employed regularly in interstate traffic, watercraft laid up for repairs, all pleasure watercraft used for recreational purposes, and commercial fishing boats and equipment that is used by commercial fishing boats, charter sailboats, other that sailboats, that are used for tours. Outboard motors used for recreational purposes are also exempt. Recreational purposes do not include renting boats or watercraft to others for their recreational use, nor use by businesses for customer pleasure.

Section 70.111(3m), Stats., exempts motor boats, and the equipment used on them, which are regularly employed in carrying persons for hire for sport fishing in and upon outlying waters as defined in s. 29.01, Stats., and the rivers and tributaries specified in s. 29.15(1)(a) 1 and 2 if the owner and all operators are licensed guides under s. 29.165, Stats., or s. 29.166, Stats., or both, and are licensed by the U.S. Coast Guard to operate the boats for this purpose. "Outlying waters" means Lake Superior, Lake Michigan, Green Bay, Sturgeon Bay, Sawyers Harbor, and the Fox River from its mouth up to the dam at De Pere. "Rivers and tributaries" are any river or stream tributary of Lake Michigan or Green Bay, except the Kewaunee River, from its mouth upstream to the first dam or lake; and the Kewaunee River from its mouth upstream to the CTH "C" bridge in the southeast quarter of Section 29, township 24 north, range 24 east.

Boats that are laid up for repairs are exempt; boats that are out of the water and receiving normal maintenance are taxable. Due to the winter weather, most if not all boats are out of the water on the assessment date. It is at this time that major repairs and normal maintenance are done to prepare the boat for the next season. Black's Law Dictionary, 4th Edition, defines repair as "To mend remedy, restore, renovate; to restore to sound or good state after decay, injury, dilapidation, or partial destruction." Maintain is defined as "acts to prevent a decline, lapse, or cessation from existing state or condition". Repairs involve acts necessary to return a boat to usable condition. Maintenance involves acts that keep the boat in a usable condition and prevent it from needing repairs. A boat with a tear in the hull or in need of a complete engine overhaul that prevents the boat from operating is laid up for repairs and exempt. A boat that is having the hull repainted or the engine tuned up is receiving normal maintenance and is not exempt. The determination of the extent of the damage and thus, the assessable status is the responsibility of the assessor. The taxpayer should be prepared to justify any claim that the boat is laid up for repairs and not for normal maintenance.

Boats employed regularly in interstate traffic are also exempt from the property tax. Instead of the property tax, the owner pays a sum of one cent per net ton of registered tonnage. The emphasis in this statute appears to be on the word "regularly". Regularly is defined in the American Heritage Dictionary as "customary; usual, or normal". From this definition, it would appear that only those watercraft that were "usually" or "normally" engaged in interstate traffic could pay the one cent per net ton fee and be exempt from other taxes. For example, a ferry service between ports in Wisconsin and other states, such as Michigan, would be regularly employed in interstate traffic and exempt from property taxes. However, a boat that traveled between Wisconsin ports and only occasionally made trips to ports in other states (not as part of a "regular" run) would appear to be taxable. The use of the word regularly would seem to contemplate something more than incidental or occasional trips to ports in another state.

Again, the decision of whether or not to exempt property is to be made by the local assessor. To help determine the true cash value of taxable boats, local boat dealers should be contacted for cost and sales data.

## **PUBLIC UTILITIES (Locally Assessed)**

This category of personal property includes the property and franchise of a public utility company whose property is all within one taxation district. Because this type of property is not commonly bought or sold, sales information is, for the most part, non-existent. It is suggested that assessors having utility property to assess do so in cooperation with the Supervisor of Equalization for that district.

Whenever the property of a public utility extends into more than one taxation district, it becomes assessable under Chapter 76, Wisconsin Statutes, by the Wisconsin Department of Revenue. The courts in Wisconsin have determined that these properties must be assessed as a whole and going concern. This is necessary to guarantee a uniform and equitable assessment of utility property.

The statutes require the Department of Revenue to annually assess all the property, both real and personal, owned or leased, used by railroads, electric and gas utilities, telegraph, conservation and regulation, airlines and pipeline companies in the State of Wisconsin. Therefore, the Manufacturing and Utility Assessment Section not only assesses property owned by the utilities (if located in more than one taxation district) but also assesses personal property leased to utilities. A list of utility companies assessed by the state is provided to assessors in the annual Supplement. If any leasing companies submit a statement of personal property leased to an electric, gas, pipeline, railroad, telegraph, airline, conservation and regulation company, the return should be forwarded to:

Manufacturing and Utility Assessment Section Mail Stop 6-97 PO Box 8971 Madison, Wisconsin 53708-8971

# STATE VS LOCAL ASSESSMENT WHEN USED IN PART FOR NON-UTILITY PURPOSES

Any public utilities assessed by the Department of Revenue under Chapter 76 are exempt from property taxes EXCEPT in cases where a general structure (this DOES NOT include land) is used in part for the operation of a public utility and in part for non-operating purposes of a utility. In such cases, the general structure is assessed by the local assessor at the percentage of its full market value that fairly measures and represents the extent of its use for non-operating purposes (sec. 70.112(4), Stats.).

Where the Department of Revenue has knowledge of utility properties that are used in part for non-utility purposes it will annually notify assessors of this fact and of the percentage of non-utility use as estimated by the utility company if available. The assessor will be asked to investigate the use of such properties to determine if the property is used for both utility and non-utility purposes, and to determine if the percentage allocation estimated by the utility company is accurate. The procedure to estimate the proportional use of a

structure follows.

#### DETERMINE PROPORTIONAL USE OF GENERAL STRUCTURE

Only the general structure (improvement) is considered. If the structure is homogeneous in construction and economic rental value, appraise the total structure as you do others of its kind in your taxation district (i.e., Wisconsin Property Assessment Manual). Then take that figure times the percentage of the structure that represents non-utility use based upon area (sq. ft. or cubic ft.).

If the structure is not homogeneous, identify the part used for non-utility and the part used for utility purposes and value each part separately by cost, income, gross rent multiplier, etc.

Utility Portion \$ XXX Non-Utility Portion \$ YYY Total Structure \$ ZZZ

Proportion of Utility Use =  $XXX \div ZZZ$ Proportion of Non-Utility =  $YYY \div ZZZ$ 

In cases where the utility company and the local assessor disagree on the percentage of the structure that is utility vs. non-utility, the discrepancy must be resolved by the Department of Revenue, municipality, and utility so an equitable assessment can be made.

While part of a general structure may be assessed locally and part by the Department of Revenue, this is not the case with land. In cases where a property is used in part for the operation of a public utility and in part for non-operating purposes, the land is either completely exempt from local taxation, or entirely subject to local taxation, depending upon the predominant use. This method of assessing the land according to its predominant use has been upheld in TDS Real Estate Investment Corp. and Central State Telephone Co. v. City of Madison, 151 Wis. 2d 530, (1989).

#### DETERMINE PREDOMINANT USE OF LAND

Analyze the land and divide it between (a), the land under the general structure necessary for the location and convenience of the structure and (b), any additional or excess land included in the parcel under consideration.

With respect to (a), the land under the structure, the percent utility and percent non-utility use would follow the same proportions determined for the general structure itself.

**EXAMPLE:** If there is no excess or additional land, then the predominant use of the land is determined by looking to the proportions found for the general structure. For example, if utility use is found to be 52% for the general structure and non-utility use is found to be 48%, then the predominant use of the land is *utility*, assessable by the Department of Revenue, and hence should *not be entered* in the local assessment roll. The assessed value of the non-utility portion of the general structure would then be entered in the local assessment roll as personal property (the same as a building on leased land).

#### CONCLUSION

Land: Predominant use is utility, hence no land is to be assessed locally.

General Structure: 48% non-utility; assessed locally as personal property

52% utility; assessed by State.

If there is additional land other than land under the structure then the excess land must be weighted in relation to the land under the structure in order to determine a "composite" proportion of land use.

**EXAMPLE:** Assume a situation where the general structure is 52% utility use and 48% non-utility use. The parcel under consideration includes a substantial amount of excess land so that the land under the general structure is 60% of the total land parcel and the excess land is 40% of the total land parcel. The excess land is 20% utility use and 80% non-utility use. The composite land use proportion is computed as follows:

	(1)	(2)	(3)	(4) NON-	(5)
	WEIGHT	UTILITY USE	(1) X (2)	UTILITY USE	(1) X (4)
Land Under Structure	60%	52%	31.2	48%	28.8
Excess Land	40%	20%	$\frac{8.0}{39.2}$	80%	32.0 60.8

## CONCLUSION

Land: Predominant use is non-utility (60.8%), hence all land is locally assessed.

General Structure: 48% non-utility; assessed locally 52% utility; assessed by State

Since land is assessed locally under the doctrine of predominant use, both the land and 48% of improvement value can be entered in the real estate section of the local assessment roll.

## **TELEPHONE COMPANIES & EQUIPMENT**

The Manufacturing and Utility Assessment Section is responsible for the assessment of telephone companies. Based on a law change effective for January 1, 1998 assessments, the taxation of telephone companies changed from a license fee to an ad valorem property tax. Taxes collected from telephone companies will continue to go to the state's general fund.

Property of telephone companies will be assessed in the same manner as manufacturing property under Wisconsin Statutes Section 70.995. Taxable telephone property includes local exchanges, inter-exchanges, cellular, personal communication systems, and reseller companies.

Municipal assessors are to assess one-way radio paging and any nonoperating telephone company property including retail stores selling phones.

Municipal assessors must also assess property under certain circumstances. Property owned by a telephone company and leased to a nonoperator is subject to local assessment and so is property on right-of-way easements

## **MACHINERY, TOOLS AND PATTERNS**

This category includes machinery, tools, patterns, dies, jigs, equipment, and implements not exempt from taxation. Among others, the list includes the machinery, tools, implements, etc. of:

Commercial warehouses (i.e., forklifts)
Contractors
Heating and air conditioning companies
Landscapers
Plumbers
Repair or fix-it shops
Welding shops

There are some items of machinery which are exempt from taxation. Section 70.111(9), Stats., exempts "The tools of a mechanic if those tools are kept and used in the mechanic's trade; and garden machines and implements and farm, orchard and garden tools if those machines, implements and tools are owned and used by any person in the business of farming or in the operation of any orchard or garden." Tractors and machines; including accessories, attachments, fuel and repair parts for them; whether owned or leased, that are used exclusively and directly in farming; including dairy farming, agriculture, horticulture, floriculture and custom farming services; but not including personal property that is attached to, fastened to, connected to or built into real property or that becomes an addition to, component of or capital improvement to real property and not including buildings or improvements to real property, regardless of any contribution that that personal property makes to the production process in them and regardless of the extent to which that personal property functions as a machine are exempted per sec. 70.111(10)(b), Wis. Stats. It also exempts farm machinery owned by a retailer when it is new or leased. Used farm machinery owned by a retailer and held for sale would be exempt as merchants' stock.

Section 70.11(27), Stats., exempts "Manufacturing machinery and specific processing equipment, exclusively and directly used by a manufacturer in manufacturing tangible personal property." This exemption only applies to businesses classified as manufacturing by the Department of Revenue. Any questions on manufacturing properties should be directed to the Manufacturing/Utility Office. The address for each manufacturing office is listed in the Appendix.

Local dealers and manufacturers should be contacted to obtain information on the value of machinery and implements. The assessor may also find it helpful to attend auctions where machinery and implements are being sold.

As an aid in the valuation of this property, the statement of personal property has a schedule where the original costs of machinery, by year of acquisition are to be reported. Historical costs of machinery acquired at various times and varying price levels without adjustment, will not in most cases reveal the actual market value of the machinery, except where it may be all new or recently purchased. The use of price indexes as discussed in Chapter 16 is the method recommended by the Department of Revenue for adjusting acquisition costs to current replacement cost levels.

Small tools may be valued by the assessor according to the book value if depreciation charges seem reasonable, as the time consumed in valuing hundreds of small items could be better spent on some other phase of the assessment process.

## **FURNITURE, FIXTURES & OFFICE EQUIPMENT**

This class contains a wide variety of personal property items such as furniture, fixtures, and office equipment of all kinds not classified as machinery, tools, and patterns. The list includes:

Adding, calculator machines

Amusement devices

Architects furniture and drafting materials

Beauty parlor equipment

Bowling alley equipment

Broadcasting equipment

Cash registers

Check writers

Cigarette machines

Data processing equipment

Dentist chairs and equipment

Desks & chairs

Doctors equipment, including instruments

Filing cases

Furniture in motels, hotels, and rooming houses; kitchen equipment such as dishes, utensils, etc., for use in hotels and motels; and bedding

Laundromat equipment and furniture

Office furniture and equipment

Opticians furniture and equipment

Photographers' equipment

Pool or billiard tables

Pop machines

Postage meters

Restaurant furniture and equipment such as dishes and silverware

Safes

Scales

Store furniture

Telephones and phone systems

Time clocks

**Typewriters** 

The valuation of this class of property follows the same general principles as applied to other classes of personal property. The statutory provision for assessing from actual view should be carried out whenever possible. In many cases it will be necessary for the assessor to rely on the owner's records since the time spent in viewing hundreds of items is impractical. There are times, however, when the only sound way to arrive at the value of the property is by a physical inventory. To value the furniture and fixtures found in taverns, bowling alleys, or restaurants, for example, a physical inventory may be necessary.

#### COMPUTERS

Section 70.11(39), Wis. Stats., exempts "mainframe computers, minicomputers, personal computers, networked personal computers, servers, terminals, monitors, disk drives, electronic peripheral equipment, tape drives, printers, basic operational programs, system software and prewritten software" if the owner fulfills the requirement under s. 70.35 to report the fair market value of all such equipment. The exemption in s. 70.11(39), Stats., does not apply to "custom software, fax machines, copiers, equipment with embedded computerized components or telephone systems, including equipment that is used to provide telecommunications services, as defined in s. 76.80(3)." Custom software should not be reported.

Computer exemption guidelines can be found in Chapter 22 and on the Department of Revenue website at: http://www.revenue.wi.gov/pubs/slf/compexgd.pdf

#### LEASED EQUIPMENT

The valuation of leased equipment owned by the manufacturer or commercial establishment, and in possession of the lessee, has presented considerable difficulty to the assessor. The leasing of equipment, rather than purchasing, has become widespread, with more items available for leasing. These items range from bowling alley equipment, signs and scales, business machine equipment and data processing equipment, to machinery in factories. While some of this type of equipment is both leased and sold, others may be leased only. The assessor should be alert to discover this class of property by inquiry and investigation.

The following information should be gathered on leased equipment so the best possible valuation methods can be employed.

Model
Description
Serial number
Name of lessee
Location of equipment
Date of installation
Year of manufacture
Current list price new
Annual and/or monthly rents

Having collected the necessary information, there are various methods which can be used for the valuation of leased equipment. The method used will be dependent on the data available.

#### **Current Selling Price**

The current selling price as used here is the catalog list price less any normal trade allowances and discounts. To calculate normal depreciation on the selling price, use unindexed tables. Unindexed depreciation tables are available at: http://www.revenue.wi.gov/slf/decbal.pdf

The value of leased equipment can be calculated by subtracting normal depreciation from the current selling

price provided the subject model is similar to the current model or when functional obsolescence is minimal.

**Advantages:** The current selling price of the equipment is easily obtained. Little functional obsolescence needs to be determined.

**Disadvantages:** On items with a large amount of functional obsolescence the current selling price has little relationship to the original item of equipment.

## **Original Selling Price**

The original selling price by year times an index factor incorporating the changes in price plus a depreciation factor can also be used. This method is discussed in detail in Chapter 16.

**Advantages:** It can be consistently applied, the data needed can be easily gathered, and the method can be readily understood.

**Disadvantages:** The determination of the correct useful life is very important to this method of valuation.

## **Gross Rent Multiplier**

The gross rent multiplier is calculated by dividing the selling price by the gross monthly rent. By analyzing similar types of equipment where this information is available, a representative multiplier for that type of equipment can be developed. By applying the gross rent multiplier to a gross monthly rent on similar equipment a value can be determined.

**Advantages:** When a gross rent multiplier has been determined all that is necessary to value similar equipment is the gross monthly rent. It is fast and easily understood.

**Disadvantages:** Care must be taken to use a gross rent multiplier only on similar equipment. This method does not take into consideration differences in age or obsolescence of equipment.

## **Capitalization of Income**

The annual Net Operating Income can be divided by the capitalization rate to arrive at a value for the item of equipment. Data necessary to use this method includes lease terms, economic life expectancy, rate of return of the investment, maintenance costs, service costs, insurance, advertising, taxes, and management.

**Advantages:** The value arrived at by this method is the present worth of the income stream. It is dictated by the market through rents and return on investments (profit).

**Disadvantages:** Use of this method requires a large amount of data relative to changing market conditions. It also requires many judgments by the assessor.

## **Manufacturing Cost**

Manufacturing cost plus a mark-up to arrive at estimated selling prices can also be used in the valuation of leased equipment. This estimated selling price must then be factored to arrive at a current estimated selling price. This amount is then reduced for depreciation and obsolescence to arrive at a value for the equipment.

Advantages: The manufacturer would have this information readily available.

**Disadvantages:** Items included in manufacturing costs differ from manufacturer to manufacturer.

**NOTE:** Experience indicates that the residual value should not be less than 25% of the selling price new.

## **ALL OTHER PERSONAL PROPERTY**

This class includes every item of taxable personal property having a market value and not included in any of the previously enumerated classes. It includes such items as:

Abstract records

Buildings on exempt land (if assessed as personal property)

Buildings on forest crop or managed forest land

Buildings on leased land (if assessed as personal property)

Bulk oil tanks on leased land

Cheese hoops

Gas drums

Law libraries

Leased equipment not previously classified

Leasehold improvements on Leased Lands (assessed as personal property)

Locally assessed utilities

Logs and other forest products

Milk cans

Mink pens

Mobile homes (if assessed as personal property)

Private railroads

Rats and mice (bred and raised for commercial purposes)

Satellite TV dishes

Sign boards

Supplies--including office and professional supplies and other supplies not kept for sale and not included in merchants' or manufacturers' stock

Toll bridges

Videotapes

Whey tanks (if not owned by a factory owner)

#### **VIDEOTAPES**

The rapid growth of video recorders created a strong demand for the rental of videotapes. Videotapes may be rented from special stores whose main business is videotape rental. In addition, supermarkets, drug stores, convenience stores, and other stores rent videotapes as a part of their business.

Videotapes held solely for sale are exempt as merchants' stock. Videotapes held for rental only or being rented until sold are assessable.

Videotapes experience rapid obsolescence. There is a strong demand for newly released tapes. This demand decreases after several months because most people have seen the videotape and other newer releases are available. Except for certain "classic" videotapes, there is little demand for tapes that are older than 3 years.

There are two ways to value videotapes. One method is the market approach, and the other method is the cost approach.

The market approach values the tapes at the prices at which the videotape stores can purchase the tapes from each other or from their suppliers. Prices vary depending on the age and type of tape. Typically, first release tapes command the highest prices. Videotape stores can purchase re-release tapes for much less. Subject matter, such as education, children, documentary, entertainment, etc., directly affect the value of the tapes.

When there are not enough sales to support the market approach, the assessor should use the cost approach. This approach multiplies the acquisition cost times the appropriate 3-year Composite Conversion Factors. These factors are found in Chapter 16.

## LEASED PROPERTY NOT PREVIOUSLY CLASSIFIED

Leased equipment is subject to the property tax. Most equipment that is leased to manufacturing or commercial establishments will be classified as either Machinery, Tools, and patterns or Furniture, Fixtures, and Equipment.

This category consists of personal property held for rental that is not classified in either of the above categories. This includes personal property of rental services that rent their property for short-term use either to businesses or individuals.

In most cases, ss. 70.11 and 70.111, Stats., require personal property to be owned by the exempt organization to qualify for exemption. Therefore, most personal property leased by a non-exempt business to an exempt organization is taxable. For example, a copy machine leased by a non-exempt business to an exempt church is taxable, since the machine is owned by the non-exempt business. An exception is personal property leased to a non-profit hospital which is exempt under s. 70.11(4m)(a) Stats.

Another exception would be when the lessor has legal title to the rented personal property but the lessee has enough of the ownership rights to be considered the beneficial, or true owner. Some of the questions to be considered in determining beneficial ownership are the following:

Who is responsible for providing insurance?
Who receives the proceeds from insurance?
Who controls the use?
Who suffers the risk of loss for damage or destruction?
Who is responsible for repairs and maintenance?
Can the lessor sell the property?

Exactly what combination of rights less than the full bundle constitutes ownership depends on the specific

facts of each situation. The assessor may wish to review the following court cases dealing with the issue of beneficial ownership:

- F.F. Mengel Co. v. Village of North Fond du Lac, 25 Wis. 2d 611
- City of Milwaukee v. Shoup Voting Machine Corp., 54 Wis. 2d 549
- Mitchell Aero, Inc. v. City of Milwaukee, 42 Wis. 2d 656
- General Motors Corp. v. Oak Creek, 49 Wis. 2d 299

Another example of beneficial ownership concerns conditional sales contracts in which the rental payments apply to the purchase of the property and the lessee gets title to the property for nominal or no additional consideration at the end of the lease. These are similar to land contracts for the sale of real estate where the vendee is considered the beneficial owner. For example, a copy machine leased by a non-exempt business to an exempt church under a conditional sales contract would be considered exempt since the church is the beneficial owner.

In Menomonee Falls. v. Falls Rental World, 135 Wis. 2d. 393, the court ruled that a firm engaged in the short-term rental of personal property is a service and not a merchant, as the word is commonly defined. Therefore, the personal property of the firm is not exempt as merchants' stock-in-trade and must be assessed. This case does not apply to rented personal property exempt under Section 70.111(22), Stats.

## **EXEMPT RENTED PERSONAL PROPERTY**

Section 70.111(22), Stats., exempts certain personal property held for rental. To qualify for exemption, all of the following conditions must be met.

- 1. The property must be personal property.
- 2. The property must be rented for periods of one month or less to multiple users for temporary use.
- 3. The rented property must not include an operator. For example, rented construction equipment that includes someone to operate the equipment is not exempt.
- 4. The owner must not be an affiliate or subsidiary of any other enterprise which is engaged in any business other than personal property rental.
- 5. The owner must be classified in group number 735, industry number 7359 of the Standard Industrial Classification (SIC) manual. This industry number is the SIC code for establishments primarily engaged in Equipment Rental and Leasing, Not Elsewhere Classified. The SIC codes are used by the federal government to classify businesses according to their various activities. These codes are also used by the businesses for income tax reporting.

Not all establishments engaged in equipment rental are classified under the 7359 SIC code. There are many SIC codes in which establishments are classified and only a few are classified in the 7359 code. The following is a list of rented personal property that is exempt either because it is specifically listed in s. 70.111(22), Stats., or because it is included in SIC code 7359.

Airplanes, appliances, coin-operated machines, construction equipment, electronic equipment, furniture, industrial trucks, oil field equipment, oil well drilling equipment, party supplies, pianos, live plants, dishes, silverware, tables, banquet accessories, portable toilets, tools, and vending machines.

Section 70.111(22), Stats., lists specific rented personal property that is not exempt. These items are automotive and computer-related equipment, television sets, video recorders and players, cameras, photographic equipment, audiovisual equipment, photocopy equipment, sound equipment, public address systems, and videotapes.

To qualify for exemption, the business must be classified under SIC Code 7359 and the equipment must be specifically listed under either SIC Code 7359 or s. 70.111(22), Stats. If either of these requirements is not met, the equipment is not exempt. This is in addition to the requirements that the equipment be rented for periods of one month or less to multiple users for temporary use and does not include an operator. The following examples illustrate the relationship between the business classification and the equipment.

**Example 1:** A hardware store is not classified under SIC Code 7359 and rents tools and construction equipment. Although the equipment meet the requirements, it is not exempt because the business is not classified under SIC Code 7359.

**Example 2:** A firm is classified under SIC Code 7359 and rents party supplies, tools, dishes, silverware, tables, television sets, costumes, formal wear, and medical equipment. Because the business is classified under SIC Code 7359 and the party supplies, tools, dishes, silverware, and tables are listed under either SIC Code 7359 or s. 70.111(22), Stats., they are exempt. The television sets, costumes, formal wear, and medical equipment are not exempt because they are not listed under either SIC Code 7359 or s. 70.111(22), Stats.

## **SUPPLIES**

The term supplies covers a great variety of commodities that, though ordinarily not physically incorporated into the final product, render services to production and distribution. Supplies include those items which are not subject to resale by the taxpayer, but which are necessary in the conduct of business. Auxiliary materials that may be consumed in the operation of a company, but are not embodied in, or delivered with the product itself are supplies.

## Supplies include:

- Professional Supplies
- Office Supplies
- Wrapping Materials
- Shipping Supplies
- Selling and Advertising Supplies
- Janitorial and Cleaning Supplies
- Automotive Supplies
- Other supplies necessary to the business which are not subject to resale

Supplies are not considered part of a merchant's or manufacturer's stock and are not exempt. The question of whether certain items of personal property are supplies or merchants' and manufacturers' stock has been an area of some confusion. Reference should be made to the personal property court cases and Attorney General opinions in Chapter 21, particularly 52 Opinion of Attorney General 387 (1963) which provides the Attorney General's interpretation of what constitutes merchants' or manufacturers' stock.

#### BUILDINGS ON FOREST CROP OR MANAGED FOREST LAND

Section 77.04(1), Stats., says "...any buildings located on forest crop land shall be assessed as personal property, subject to all laws and regulations for the assessment and taxation of general property." Buildings on forest crop lands are assessed and listed in the assessment roll as all other personal property.

Section 77.84(1), Stats., says "...except that any building on managed forest land is subject to taxation as personal property under Ch. 70." Assessors who increase the value of improvements on Managed Forest Land by must send the owner a Notice of Assessment at least 15 days prior to the Board of Review.

#### IMPROVEMENTS ON LEASED LAND

Section 70.17, Stats., states that "...improvements on leased lands may be assessed either as real property or personal property." Where buildings on leased lands are assessed as real estate they are to be included as part and parcel of the land and assessed with it as a unit. Where they are assessed as personal property, they are valued separately from the land and listed in the personal property section of the assessment roll as all other personal property. A building on leased land cannot be assessed alone as real estate (without a land assessment). The reason for this is because real estate taxes represent a lien on the land. If the building only is assessed as real estate and the taxes are not paid, there is no land against which the lien can be held. The building could be sold in a tax sale for non-payment of taxes; however, this could be a problem since a building can be removed or destroyed prior to the tax sale.

Note: 1993 Wisconsin Act 330 added that payments of taxes on improvements on leased lands that are assessed as personal property shall be made to the taxation district treasurer as described in Stats. 74.11. For purposes of reporting under this provision, improvements are defined as <u>buildings</u> on leased land.

## IMPROVEMENTS ON GOVERNMENT OWNED LAND

Section 70.174, Stats., provides that improvements made on land within this state owned by the United States may be assessed either as real or personal property to the person making the improvements if known, and otherwise to the occupant or the person receiving the benefits from the improvements. Any improvements on government owned land which are assessed as personal property should be listed in the assessment roll as all other personal property.

## LEASEHOLD IMPROVEMENTS ON LEASED LANDS

The following information applies to leasehold improvements found on leased lands only. It does not apply to other leasehold improvements.

Please refer to the classification guide earlier in this chapter for assistance in determining the classification of leasehold improvements. The definition of "Vanilla Shell" includes items to be assessed as real property for assessment purposes.

Mindful of the Wisconsin Statutes, Attorney General opinions, and court decisions, particularly *Mitchell Aero, Inc. v. City of Milwaukee* and *Skubitz v. Town of Menominee*, it would appear that the starting premise for valuation of leasehold improvements be, that whenever possible, they are to be included in the real property valuation rather than being valued separately as personal property. This does not apply to leasehold improvements on exempt land.

Although building improvements may be so attached as to become an integral part of the real estate, and ownership of these improvements passes to the lessor upon completion of the work, the assessor is not prevented from assessing the leasehold improvements to the lessee as personal property. This revolves around the question of beneficial ownership as evidenced by: 1) depreciation write-off, 2) remuneration to the extent of current book value in the event of eminent domain taking place, and 3) less rent in recognition of lessee's expenditure. Therefore, in multiple tenancy properties, the beneficial ownership criteria is the basis for separate valuation.

In the case of single tenant properties, there is no need for separate valuation; the lease may recite that the tenant is responsible for all taxes (based on the value of the leased fee as well as the leasehold improvements), or if the lease states that the tenant shall be responsible for added taxes incurred by improvements, the value for these improvements can be segregated. The assessor or appraiser must bear in mind that the capitalization of the annual rental indicates the value of the leased fee only.

When leasehold improvements are valued separately and placed on the personal property roll, they should be recorded in the name of the lessee and/or lessor. It is most advantageous to estimate the market rent for a particular space and its specific finish when physically viewing the property. Most generally the leasehold improvement cost is substantiated by the increased value, as estimated by capitalizing the net rent reflected by the market rent, for the space as physically viewed. The value of the leasehold improvements to be assessed to a tenant on the personal property roll can be estimated as shown in Figure 15-1.

Assume base rent (based on building standard) @ \$10.00 per sq. ft.

The range of expenses, excluding real estate taxes, is from 35% on the newer high rise type buildings to 45% on the older remodeled buildings.

When estimating office space rent, one must bear in mind the base rent for a particular building as well as the relationship between a full floor rental rate and the multiple-tenancy floor rate. For instance, the rental rate may be \$9.00 per square foot per year but if a tenant occupies an entire floor that rate may be only \$7.50 to \$8.00 per square foot as it is not necessary to allocate a portion of the corridor and public area to each tenant. The owner wishes to get *X* number of dollars per floor, regardless of how it is split up. The lessee rent may have very little relationship to market rent, depending upon the dollar amount of tenant improvements. The relevance of this rent to the market rent is a critical element in this approach to value.

An exception to the case where cost substantiates the added value may be expected when office space is improved to a substantially greater degree than the rest of the building. It may be impossible to amortize the cost of this so-called intrinsic value to the tenant in the rent, due to dictates of the market.

The assessment of leasehold improvements does not lend itself to a rigid set of rules, but regardless of whether they are valued as real estate or personal property, they must first be discovered. By including the leasehold improvements in the real estate assessment, the burden is then placed on the property owner to reveal the extent of the tenant's participation in the building cost. This may afford the assessor the opportunity to obtain lease information which may not otherwise be available.

The fact that a tenant has vacated leased quarters in which improvements have been made does not terminate their assessability. The property must be inspected to determine if the new tenant is using these improvements and if they are reflected in a higher rental rate which in turn, capitalizes to a higher real estate value. If the tenant has reached the end of the initial lease term and continues to occupy the improved quarters, the depreciated value of the leasehold improvements should remain on the personal property assessment roll.

In the case of the tenant occupying the premises beyond the term of the initial lease, it stands to reason that the lessor cannot increase rent beyond what the market dictates; but if a new tenant had taken over the space, the owner would have conceivably realized a rent above the building base because of improvements made by

the previous tenant. The improvements then, would indicate a higher rental but the tenant is the beneficiary, and therefore, should be obligated for the tax.

## Figure 15-1

	<b>Building Standard</b>		Subject Space
\$10.00	Base Rent	\$12.00	Estimated Market Rent
3.50	Operating Expense (35%)	4.20	Operating Expense (35%)
\$ 6.50	Net Rent (before taxes, recapture,	\$ 7.80	Net Rent (before taxes, recapture,
	and depreciation)		and depreciation)
12.5%	Capitalization Rate	12.5%	Capitalization Rate
\$52.00	Indicated Building Value/square foot	\$62.40	Indicated Building Value/square foot

Difference - \$10.40/square foot - Indicated Value of Leasehold Improvement

The value to be included on the statement of personal property is determined the first year, and that value is indexed by the composite number (reflecting increased cost as well as annual depreciation) in subsequent years. Justification for this indexing is related to rent escalator provisions contained in leases. Depreciation is extended over the term of the lease with a minimum of ten years, even though the lease may be for a shorter time. The remaining residual value after ten years is approximately 30%.

In certain instances some of the above may be included in real estate, if the owner owns the building and equipment. The valuation of this type of property would also follow the general principles previously discussed in the valuation of other personal property.

## LOGS AND OTHER FOREST PRODUCTS

This category includes logs, timber, lumber, shingles, poles, posts, cordwood, pulpwood, bolts, lath, and other forest products. This property is exempt as merchants' or manufacturers' stock when belonging to persons or corporations whose principal activity is either the buying and selling or the buying and use for manufacture of such property. These products when not belonging to either merchants or manufacturers are assessed as all other personal property.

#### **MANUFACTURED & MOBILE HOMES**

**NOTE**: 2007 Wisconsin Act 11 revised the terminology related to mobile homes, manufactured homes, modular homes, manufactured buildings, recreational vehicles, and mobile and manufactured home communities, and changes that apply to monthly fees collected by certain local governmental units. The Act may be viewed at http://www.legis.state.wi.us/2007/data/acts/07Act11.pdf

The assessment of manufactured and mobile homes is a challenge for assessors for a number of reasons. Under Wisconsin Statutes, mobile homes may be classified for assessment and taxation purposes as real or personal property, may be subject to a monthly municipal permit fee or may be exempt from permit fees and property tax.

The Wisconsin Supreme Court Case, *Ahrens, et al. vs. the Town of Fulton*, case number 99-2466 (2002), validated mobile home assessment practices while providing statutory interpretation, including clarification of the phrase "set upon a foundation" (70.043).

In Ahrens, et al. vs. the Town of Fulton, the Supreme Court held "... a mobile home is 'set upon a foundation' when the home is resting for more than a temporary time, in whole or in part, on some other means of support than its wheels."

"In this case, the stipulated facts reveal that 19 of the 20 representative owners have 'some form of stabilizer under the unit, whether it be concrete blocks, cinder blocks or screw jacks...' The use of these support mechanisms effectively took some of the weight of the home off its wheels. The remaining mobile home, ..., did not have any stabilizers under it. This mobile home did, however, have additional structures that were caulked to the unit. The additional structures included a 385 square foot screened-in room and a 104 square foot porch. Both structures rest on footings." The Town argued that, when this addition is considered, the mobile home would not be completely supported by its wheels. The Supreme Court agreed with this interpretation.

The Department of Revenue publishes the Property Tax Guide for Wisconsin Manufactured & Mobile Home Owners which can be found on the DOR website under Publications.

#### Is it a Manufactured Home?

Section 66.0435 (1) (cm) defines a manufactured home as:

"has the meaning given in s. 101.91 (2) and included any additions, attachments, annexes, foundations, and appurtenances."

#### Is it a Mobile Home?

Section 66.0435(1)(d), Stats., defines a mobile home as:

"has the meaning given in s. 101.91 (10) and includes any additions, attachments, annexes, foundations and appurtenances."

Units meeting the above definition are mobile homes for the purpose of property taxation. The assessor must distinguish between mobile homes and items such as camping trailers and recreational mobile homes that are treated differently for property tax purposes.

The Wisconsin Court of Appeals, District IV in *Ahrens et al v. the Board of Review, Town of Fulton*, case number 99-2466, (2000), clarified the definitions of additions and attachments for assessors. The Court of Appeals decision stated in part, "It seems clear from the forgoing that any rooms, porches, decks and the like, that are attached in any way to the basic unit are included within the definition of a mobile home."

Freestanding structures (appurtenances) should <u>not</u> be included in the mobile home area calculation. Garages, sheds, and other freestanding structures (if they are so affixed to the real estate so as to become a part of it) should be assessed as real estate if the mobile home owner owns the land or as personal property if the mobile home owner does not own the land.

## Is it Realty or Personalty?

Section 70.043(1), Stats., defines a mobile home meeting the requirements of s. 66.0435(1)(d), Stats., as an improvement to real property:

"if it is connected to utilities and is set upon a foundation upon land which is owned by the mobile home owner. In this section, a mobile home is "set upon a foundation" if it is off its wheels and is set upon some other support."

A unit connected to utilities, on a foundation and on land owned by the unit owner is an improvement to real property.

Section 70.043(2), Stats., defines a mobile home meeting the requirements of s. 101.91 (10), or a manufactured home, as defined in s. 101.91 (2), Stats., as personal property:

"if the land upon which it is located is not owned by the mobile home owner or if the mobile home is not set upon a foundation or connected to utilities."

A manufactured or mobile home is personalty if the land is owned by someone other than the mobile home owner; or, if the unit is still on its wheels; or, if the mobile home is not connected to utilities.

#### Is it a Manufactured or Mobile Home or Merchant's Stock?

A vacant manufactured or mobile home held for sale by a dealer is considered merchant's stock under Section 70.111(17) Stats. Although the unit will be used by the eventual purchaser for living quarters, the actual and intended use by the dealer is not "primarily for sleeping, eating, and living quarters." The dealer's primary purpose is to make a profit on the sale of the home. This use is consistent with the common understanding of the definition of merchant's stock-in-trade.

Since the unit is more closely defined as merchant's stock-in-trade, it is not a "manufactured or mobile home" as defined under Section 66.0435(1)(d), Wis. Stats., and is therefore not subject to fees imposed in Section 66.

The following questions and answers are from the Property Tax Guide for Wisconsin Manufactured & Mobile Home Owners Guide.

#### Are manufactured or mobile homes real or personal property?

A manufactured or mobile home can be classified as real *or* personal property. The conditions required for a manufactured or mobile home to be classified as an improvement to *real property* (70.043(1)) are:

- It is connected to utilities *and*,
- It is on a foundation *and*,
- It is located on land owned by the mobile or manufactured home owner

The conditions required for a mobile home to be classified as *personal property* (70.043(2)) are:

- someone other than the unit owner owns the land upon which the unit is located or,
- the mobile home is not connected to utilities *or*,
- the mobile home is not set upon a foundation (70.043(2))

## Are any manufactured or mobile homes exempt from property tax?

Some mobile homes are exempt from property tax. Wisconsin Statute (70.111(19)) exempts *camping* trailers and certain recreational mobile homes from personal property taxation.

## What are "camping trailers" and "recreational mobile homes?"

The Statutes (70.111(19)(a)) define camping trailers by reference to statutory vehicles (340.01(6m)) as "a vehicle with a *collapsible or folding structure* designed for human habitation and towed upon a highway by a motor vehicle."

"Recreational mobile homes", on the other hand, are defined (70.111(19)(b)) as units meeting the requirements of a mobile home (66.0435(1) (hm)) "that are no larger than 400 square feet, or that is certified by the manufacturer as complying with the code promulgated by the American National Standards as ANSI 119.5, and that is used primarily as temporary living quarters for recreational, camping, travel or seasonal purposes."

Effective January 1, 2007, the exemption for recreational mobile homes under Section 70.11(19)(b) includes "...steps and a platform not exceeding 50 square feet that lead to a doorway of a recreational mobile home, but does not apply to any other addition, attachment, deck, or patio." (Section 66.0435 (3)(cm), Wis. Stats.) Please see the Recreational Mobile Home Section in this Chapter for additional information.

## If a manufactured or mobile home is on the owner's land and is connected to a well and septic tank and supported by cement blocks, can the assessor classify the unit as real estate?

If a manufactured or mobile home is to be assessed as an improvement to real property, it must be "set upon a foundation." The Statute (70.043(1)) states that a mobile home is defined as "set upon a foundation if it is off its wheels and is set upon some other support." The assessor has the authority to determine if the cement blocks supporting the trailer meet this definition of "foundation."

In *Ahrens, et al. vs. the Town of Fulton*, the Supreme Court held "... a mobile home is 'set upon a foundation' when the home is resting for more than a temporary time, in whole or in part, on some other means of support than its wheels."

"In this case, the stipulated facts reveal that 19 of the 20 representative owners have 'some form of stabilizer under the unit, whether it be concrete blocks, cinder blocks or screw jacks...' The use of these support mechanisms effectively took some of the weight of the home off its wheels. The remaining mobile home, ..., did not have any stabilizers under it. This mobile home did, however, have additional structures that were caulked to the unit. The additional structures included a 385 square foot screened-in room and a 104 square foot porch. Both structures rest on footings."

The Town argued that, when this addition is considered, the mobile home would not be completely supported by its wheels. The Supreme Court agreed with this interpretation.

#### Does the fact that the wheels are attached to a mobile home make it exempt?

No. Attached wheels are not the sole criterion for exemption. First, to be entitled to an exemption, the mobile home must be classified as *personal property* (70.043(2)). Secondly, the unit must meet the definition of a "recreational" mobile home found in the Statutes.

## How should the assessor measure a manufactured or mobile home to determine if it qualifies for exemption?

Typically, the manufacturer will provide the length and width measurements on the exterior of the unit. If the measurements are not provided or if there are any modifications, additions, or attachments, the assessor will need to determine the length and width measurements. The total square footage (rounded to the nearest square foot) should be calculated using the outside length and width of the mobile home, including the area of any additions and attachments. It is important that only additions and attachments that are clearly attached

to the recreational mobile home be included in the calculation of total square footage. The Wisconsin Court of Appeals, affirmed by the Supreme Court, in Ahrens et al. vs. the Town of Fulton, defined how the assessor should determine what is an addition and attachment. The court stated, "It seems clear from the forgoing that any rooms, porches, decks and the like, that are attached in any way to the basic unit are included within the definition of a mobile home."

The length and width should not include the excess measurements caused by the protrusion of corner caps and end caps as this could influence the exemption determination. Freestanding structures (appurtenances) should <u>not</u> be included in the mobile home area calculation. Garages, sheds, and other freestanding structures (if they are so affixed to the real estate so as to become a part of it) should be assessed as real estate if the mobile home owner owns the land or as personal property if the mobile home owner does not own the land.

Square footage disagreements should first be discussed with the assessor. If the property owner asserts the mobile home is exempt the property owner may file a claim of unlawful tax with the municipality (74.35). If the municipality rejects the claim, a direct appeal may be made to the Circuit Court of the county in which the property is located.

## If the town charges a monthly "municipal permit fee" for a mobile and manufactured home, is there a property tax in addition to the fee?

No. State Statute (70.112(7)) exempts from property taxation "unit as defined in ss. 66.0435(1)(j), that is subject to a monthly municipal permit fee under s. 66.0435(3)." A municipality may enact an ordinance to collect a monthly municipal permit fee from all units located within the municipality *except* for mobile homes that are improvements to *real property* as defined in the Statute (70.043(1)) and *recreational mobile homes* and *camping trailers* (70.111(19)) and except for recreational mobile homes located in campgrounds licensed under Statute 254.47 and mobile homes located on land where the principal residence home owner is located (66.0435(9))

#### Are recreational motor homes taxed as mobile homes?

No. The Statute (70.112(5)) exempts motor vehicles from property taxation. This statute exempts items such as "Winnebago" motor homes, Ford campers, and other motorized vehicles known as "RV's." Licensed vehicles and trailers are not considered mobile homes.

#### How can someone appeal the property assessment placed on a manufactured or mobile home?

The unit owner may appeal the valuation placed on the mobile home by appearing before the local Board of Review and presenting sworn oral testimony as to it's true and correct market value. This applies to a Mobile Home whether it is assessed as Real Estate, Personal Property, or subject to the municipal permit fee.

#### Can the Board of Review exempt manufactured or mobile homes?

No. Disputes concerning exemption issues are not heard at the Board of Review. Property owners contesting exemption status may file a claim of unlawful tax with the municipality (74.35). If the municipality rejects the claim, a direct appeal may be made to the Circuit Court of the county in which the property is located.

#### Are a dealer's vacant manufactured or mobile homes displayed for sale on the sales lot taxable?

No. Vacant mobile homes held for sale by a dealer are considered merchant's stock-in-trade and are exempt (70.111(17)) if the merchant is also the owner of the vacant mobile home.

Effective January 1, 2008, 2007 Wisconsin Act 11 created sec. 66.0435 (3) (c) 9, Wis. Stats., regarding the taxation of mobile homes. The section states "No monthly municipal permit fee may be imposed on a financial institution, as defined in s. 69.30 (1) (b), that relates to a vacant unit that has been repossessed by the financial institution."

#### RECREATIONAL MOBILE HOMES

Effective January 1, 2008, Section 66.0435(1) (hm) states "Recreational mobile home means a prefabricated structure that is no larger than 400 square feet, or that is certified by the manufacturer as complying with the code promulgated by the American National Standards Institute as ANSI A119.5, and that is designed to be towed and used primarily as temporary living quarters for recreational, camping, travel, or seasonal purposes." Recreational mobile homes certified as complying with ANSI A119.5 are identified with a metal plate as shown on the next page.


Section 70.111(19)(a), Stats., defines camping trailers as found in chapter 340 of the Statutes. In section 340.01(6m), Stats., a camping trailer is defined as "a vehicle with a collapsible or folding structure designed for human habitation and towed upon a highway by a motor vehicle."

Effective January 1, 2008, 2007 Wisconsin Act 11 modified Section 70.111(19)(b), Stats., defining recreational mobile homes as, "Recreational mobile homes, as defined in s. 66.0435(1)(hm), and recreational vehicles, as defined in s. 340.91 (48r). The exemption under this paragraph also applies to steps and a platform, not exceeding 50 square feet, that lead to a doorway of a recreational mobile home or recreational vehicle, but does not apply to any other addition, attachment, or patio." (Section 66.0435(3)(cm), Wis. Stats.)

Under § 70.111(19)(b) recreational mobile homes and recreational vehicles, defined in § 66.0435(1)(hm), were granted an exemption of 50 square feet applying only to steps and a platform, not exceeding 50 square feet, leading to a doorway of the recreational mobile home or vehicle under § 66.0435(3)(cm). The additional exemption of 50 square feet does not apply to any other addition, attachment, deck or patio.

The assessor must first determine if the unit meets the requirements of § 66.0435. Additions or attachments are not included when determining the size of the recreational mobile home. If the unit meets the definition of a recreational mobile home or vehicle then the recreational mobile home or vehicle is exempt regardless of any additions or attachments.

The assessor will then locate the doorway and measure the steps and platform leading to the doorway. Steps and platform not exceeding 50 square feet leading to a doorway of the recreational mobile home are exempt. When the steps and platform exceed 50 square feet, the square footage exceeding the allowable 50 square feet is taxable as personal property. Attachments or additions such as enclosed porches or rooms are taxable a personal property as well. The recreational mobile home remains exempt.



Where do the steps and platform need to be located on a recreational mobile home or recreational vehicle to qualify for the additional 50 s quare foot exemption for steps and a platform under § 66.0435 (3)(cm)?

The § 66.0435 (3)(cm) exemption allows for up to an additional 50 square feet for steps and a platform leading to the doorway of a recreational mobile home or recreational vehicle. The steps and platform may be physically attached or directly adjacent to the doorway of a recreational mobile home or recreational vehicle. The steps and platform must allow direct access to the doorway.

If the steps and platform exceed the allowable 50 square feet, does the recreational mobile home or recreational vehicle become taxable?

No. The recreational mobile home does not become taxable when the steps and platform exceed 50 square feet.

#### What should the assessor do when the steps and platform are larger than 50 square feet?

When the measurement of steps and platform leading to the doorway of a recreational mobile home or recreational vehicle exceed 50 square feet, the assessor should subtract 50 square feet from the total measurement of the steps and platform. The area remaining after the subtraction is taxable as personal property.

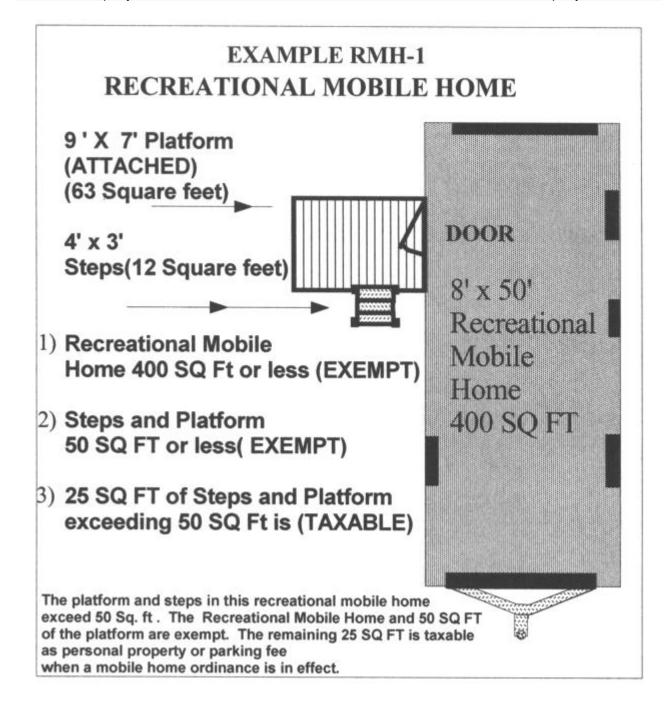
For example, the steps and platform leading to recreational mobile home ore recreational vehicle measures 75 square feet. The assessor should subtract 50 from 75. The remaining 25 square feet is taxable as personal property. Please see Example RMH-1.

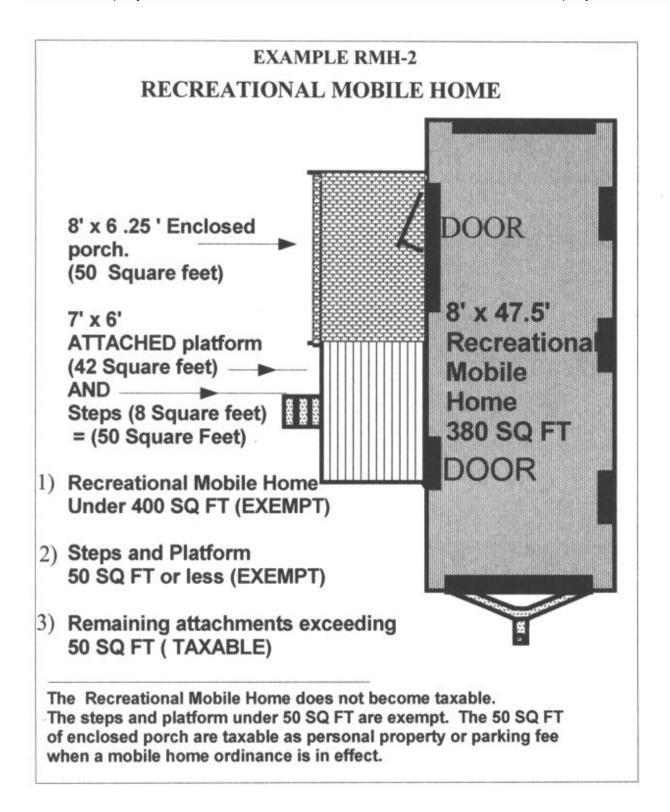
#### Do the steps and platform have to be open to qualify for the exemption?

Yes, the steps and platform leading to a recreational mobile home ore recreational vehicle must be open to qualify for the additional 50 square foot exemption under § 66.0435(3)(cm).

## Are attached enclosed porches leading to a recreational mobile ho me or re creational vehicle exempt?

No. The law does not provide an exemption for enclosed porches. The 50 square foot exemption under § 66.0435 (3)(cm) applies to steps and a platform and not any other addition, attachment or patio. Please see Example RMH-2.





#### **Exemption Status**

Section 70.111(19), Stats., exempts camping trailers, recreational mobile homes, and recreational vehicles from personal property taxation. Camping trailers must meet the definition in s. 340.01(6m), Stats., as described above, to be exempt. Recreational mobile homes and recreational vehicles are exempt if they meet the definition of personal property in s. 70.043(2), Stats., are no larger than 400 square feet (including attachments) and are used "as temporary living quarters". The exemption applies to recreational mobile homes or manufactured homes that are second or vacation residences, not to mobile homes used as the primary residence. The ordinary and common meaning of "temporary living quarters" should be the basis for determining the occupancy of the mobile home. If necessary, the assessor should ask the owner about the nature of the occupancy of the unit.

Section 70.112(5), Stats., exempts motor vehicles from property taxation. This statute exempts items such as Winnebago motor homes and Ford campers. These units are not considered mobile homes for property taxation purposes. Also excluded from property taxation are pop-up campers and camper bodies. Pop-up campers are hauled behind a motor vehicle and expand into a tent-like structure at the campsite. Brand names include Coleman, Starcraft, Jayco and Bethany. Camper bodies slide into or are mounted on pick-up trucks.

Section 70.112(7) exempts from property taxation "unit, as defined in s. 66.0435(1)(j), that is subject to a monthly municipal permit fee under s. 66.0435(3)". Municipalities which have established a manufactured and mobile home community under s. 66.0435 shall collect a permit fee for all units in the park except for manufactured and mobile homes that are improvements to real property as defined in section 70.043(1) and recreational mobile homes and camping trailers as defined in section 70.111(19). The permit fee is collected either directly by the municipality or, by ordinance, through the manufactured or mobile home community operator.

#### Section 66.0435 Monthly Municipal Permit Fee

The permit fee issued under s. 66.0435, Stats., has been ruled to be in the nature of a local excise tax and not a general property tax by the Wisconsin Supreme Court. The fair market value of the manufactured or mobile home (excluding the tax-exempt household furnishings) is equated to the overall level of assessment from the prior year's assessment roll. This equated value is multiplied by the general property net tax rate from the preceding year's assessment. The result is the total annual permit fee. The annual fee, less any applicable lottery credit, is divided by 12 to calculate the monthly municipal permit fee.

#### Occupancy

As stated above, s. 70.111(19) exempts recreational mobile homes and recreational vehicles "that are used primarily as temporary living quarters". Occupancy is also an issue with certain units located in manufactured and mobile home community. Section 66.0435(3)(c) states that a municipality can not impose the permit fee:

"a mobile home accompanied by an automobile for an accumulating period not to exceed 60 days in any 12 months if the occupants of the mobile home are tourists or vacationists."

Section 66.0435(3)(c) permits any municipality to assess monthly municipal permit fees on camping trailers and recreational mobile homes "regardless of whether or not the unit is occupied during all or part of the calendar year" except in the following situations: (1) the fee can not be imposed on a unit located in a campground licensed by the Department of Health and Social Services; and, (2) the fee can not be imposed on a unit located on land where the principle residence of the owner is located.

#### Valuation of Manufactured & Mobile Homes

The Department of Revenue has developed a manufactured & mobile home valuation worksheet on which the assessor collects data regarding the unit. A copy of the worksheet (form PA-117) is included in Chapter 17. The physical attributes to collect include: manufacturer, model name, serial number, size, age, condition, and number of rooms. The form includes entries for extras like porches, patios, skirting, air conditioning and basement. The assessor should consult with dealers for current data on the cost of new units. These dealers should also have information on the sale value of used mobile homes. Mobile home "blue books" contain cost data on the resale value of various models of mobile homes. Several sources of blue books are included in the Appendix.

Few manufactured and mobile home sales in the municipality may necessitate the use of sales from neighboring municipalities in order to perform sales analysis. The assessor should be careful not to include any personal property when analyzing mobile home sales. Household furnishings are often included in mobile homes sales, but the value of these items should not be included in the analysis of mobile home sales.

Manufactured and mobile home assessments should be reviewed and adjusted annually. Unit values generally change at a different rate than other real estate in the municipality. Assessments on units should be checked to ensure that they are at the same level of assessment as the other property. Manufactured and mobile home assessments are appealed to the Board of Review in the same manner as other assessments.

Figure 15-2 Overview of Manufactured & Mobile Home (Unit) Property Taxes

	Unit Per	Subject to General	Subject to Municipal	
Item	66.0435	Property Tax	Permit Fee	Comments
Unit of any size including additions, on a foundation, connected to utilities, land owned by unit's owner.	Yes	Yes, as real property	No	Meets definition in 66.0435 and real estate in 70.043(1).
Unit of any size including additions either still on wheels, and/or not connected to utilities, and/or on land not owned by unit's owner.	Yes	Yes, as personal property unless subject to permit fee	Yes, if located in municipality with 66.0435 permit fee	Meets definition in 66.0435 and personal property in 70.043(2). Subject to permit fee if in 66.0435 community; if subject to fee, exempt from personal property tax 70.112(7).
Recreational mobile home or vehicle no larger than 400 square feet used as temporary living quarters.	Yes	Exempt under 70.111(19)(b) to include steps and a platform, not exceeding 50 square ft leading to a doorway of a recreational mobile home, does not apply to any other addition, attachment, deck, or patio	No, by 66.0435(3)(c)	Meets definition in 66.0435(1)(hm); by size and use exempt from personal property tax under 70.111(19)(b); exempt from permit fee under 66.0435(3)(c).
Camping trailer designed to expand into a tent with built-in space for mattress and other fixtures	No	Exempt under 70.111(19)(b)	No, by 66.0435(3)(c)	"Pop-up" trailer meets definition of camping trailer in 340.01(6m) as trailer with collapsible or folding structure towed on the highway.
Camper body installed or mounted on pick-up truck.	Yes	Exempt under 70.111(19)(b)	No, by 66.0435(3)(c)	Meets definition of mobile home in 66.0435; if under 400 square feet exempt from personal property tax under 70.111(19)(b).
Twin-sections units transported on wheels of dolly and assembled on site.	No	Yes	No	Not a unit under 66.0435. Realty if located on land owned by unit's owner; otherwise, treated as personal property as a building on leased land.
Buses or vans	No	Exempt under 70.112(5)	No	Motor vehicle exempt from property tax under 70.112(5)
Vacant unit held for sale by a dealer	No	No	No	Considered merchant's stock under 70.111(17)

#### **OMITTED PERSONAL PROPERTY**

The problem of omitted personal property is not uncommon. The movable nature of personal property and the many items to be valued, make it more difficult to discover personal property, which may result in its omission from the assessment roll. The fact that it may not be possible to determine the exact amount of personal property owned by a taxpayer does not mean that the account should be omitted from assessment. The only reason for omitted property is if the assessor is truly unaware of the existence of the property on the assessment date, or if the property is assumed to be exempt and it is later learned that it had a taxable status on the assessment date. Intentionally omitting any property from assessment could result in revocation of certification proceedings on the basis of misconduct or negligence.

There may be cases where a personal property account is underassessed because the taxpayer does not report all personal property or where a portion of that property is assumed to be exempt, and it is later learned that the property was taxable on the assessment date. In such cases, the question has been raised whether that portion of the property which was not assessed can be assessed the following year as omitted property under s. 70.44, stats., or whether the entire account must have been omitted before the property can be added to the roll as omitted property. It is the position of the Department of Revenue that it is not necessary that the assessor have failed to assess all of the personal property of the particular taxpayer in order to assess property under s. 70.44, stats., as omitted property. If it can be established that certain personal property was omitted from assessment, the assessor may go back two years as provided in s. 70.44, stats., and assess any such property for each year of omission.

Omitted property is entered once for each year it was omitted from assessment, in a separate section of the assessment roll (called the omitted property assessment roll).

#### OCCUPATIONAL TAXES

As in the case of real estate, there are situations where the general rules regarding personal property do not apply and where special provisions have been made by the legislature. The occupational taxes are such a case. The various occupational taxes and the rate of each are listed in Figure 15-3.

In 1991, the U.S. 7<sup>th</sup> Circuit Court of Appeals invalidated the Wisconsin iron ore concentrates occupational tax by ruling that the tax was discriminatory under the federal Railroad Revitalization and Regulatory Reform Act of 1976 (the 4-R Act) because the tax burden applied to only one railroad—the Burlington Northern. As a result of this case, the tax is no longer imposed.

Taxpayers with property subject to occupational taxes are listed in a separate part of the assessment roll, which is called the Occupational Tax Assessment Roll. For coal docks, grain elevators or warehouses, and petroleum refineries the assessor enters in the assessment roll the name of the operator and the number of tons or bushels.

By law, persons subject to occupational taxes on grain, coal, and petroleum or petroleum products must, by February 1, furnish the assessor with a list or statement specifying the amounts of each handled during the preceding year. To aid in the reporting process, the Department of Revenue has designed occupational tax forms which are to be completed by persons subject to the occupational taxes on coal, petroleum, and grain. These forms are available from the county clerk.

The assessor is not required to accept the figures reported on the occupational tax forms. If the assessor or Board of Review has reason to believe that the form is incorrect, or when a person has failed or refused to furnish the form as required by law, the assessor or Board of Review may enter in the assessment roll such taxes as they feel are correct. If such a change is made by the assessor, the assessor must give a written notice of the amount of the assessment at least six days before the meeting of the Board of Review. If a change is made by the Board of Review, notice of the change must be given in time to allow the person to appear and be heard before the Board of Review in relation to the assessment.

Figure 15-3
Occupational Taxes

Type	Statute Tax Rate		Apportionment of Tax		
			Local	County	State
Grain Storage	70.41	½ mill/bu. wheat & flax 1/4 mill/bu. all other grain	100%	_	_
Coal Docks	70.42	5 cents/ton on bituminous prod. 7 cents/ton on anthracite prod.	70%	20%	10%
Crude Oil Refinery	70.421	5 cents/ton	100%	_	_

<sup>\*</sup> The remaining 20% of the tax monies collected are turned over to the Investment and Local Impact Fund created under section 70.395(2).

#### **CHAPTER 16**

#### **VALUATION OF FIXED ASSETS**

Fixed assets are assets with relatively long lives, used in the operation of a business, and not intended for resale. The characteristic that distinguishes a fixed asset from an item of merchandise or an investment is its use in the production or sale of other assets or services. Fixed assets include such tangible assets as land, buildings and equipment, and intangibles such as patents, trademarks, copyrights, and franchises.

Not all fixed assets are assessable as personal property. Fixed assets such as land and buildings are assessed as real estate and certain other fixed assets are not assessable. Chapter 70 of the Wisconsin Statutes details the fixed assets that are exempt from property tax. This would include motor vehicles, aircraft, and intangibles such as patents or franchises, among others.

#### **FIXED ASSETS - ACCOUNTING**

Accounting is the accumulation and reporting of financial information about an economic unit, such as a business enterprise. The environment in which accounting operates requires that the life of a business be divided into relatively short periods and that changes in revenues and expenses be measured over each period. For accounting purposes, it is assumed that a business will continue to operate as a going concern, earning a reasonable net income for a period longer than the life expectancy of any of its assets. To determine the net income for each accounting period, costs are matched with revenues for each period.

Because the useful life of a fixed asset is longer than one accounting period, it is necessary to allocate its cost to each period on some fair basis. This is done through depreciation. Depreciation is the process of systematically spreading the cost of a fixed asset over its useful life so that the cost is properly matched with revenue for each period. Primary emphasis in the depreciation process is placed on a systematic and fair apportionment of the cost of using the fixed assets.

There are two important aspects involved in accounting for fixed assets: (1) determination of the costs which should be assigned to each asset and deferred to future accounting periods and (2) determination of the amount to be allocated to each accounting period as depreciation expense.

#### COST

The cost of a fixed asset includes all costs incurred in acquiring and preparing it for productive use. These costs normally include the net invoice price, transportation, installation, and test runs. Any cost which must be incurred before the asset can be used for its intended purpose, such as the overhaul of equipment acquired in a used condition or demolition of an old building on land acquired for a building site, is considered to be part of the cost of the asset. In short, the cost of an asset includes all normal, necessary, and reasonable costs incurred in getting the asset ready to produce. Cash discounts or other allowances are deducted from the cost of an asset.

Suppose, for example, that a company buys a piece of road machinery with a list price of \$3,000. The dealer grants a 10% reduction in the list price and an additional 2% cash discount because payment is made within thirty days. The company pays a sales tax of \$132 to the state and an additional \$100 to an automotive supply company for a heater. The cost of the machinery is computed as follows:

List Price Less 10% reduction (\$3,000 x .10 = 300)	\$3,000 - 300 \$2,700
Less 2% discount ( $$2,700 \times .02 = 54$ )	- <u>54</u> \$2,646
Sales taxes Special heater Cost of the machinery	$+132 \\ +100 \\ \hline $2,878$

The \$2,878 cost is the basis for computing depreciation.

16-1 Revised 12/10

In addition to the normal costs of acquiring machinery and equipment, such costs as special foundations or supports, wiring, inspection, and testing are included as part of the cost of the asset. Machinery and equipment are frequently relocated and a second installation cost is incurred. Because no additional utility results from the reinstallation, these costs are not added to the cost of the machinery.

#### DEPRECIATION

As previously mentioned, depreciation is the systematic allocation of the cost of an asset over its useful life. The committee on terminology of the American Institute of Certified Public Accountants has defined depreciation accounting as a "system of accounting which aims to distribute the cost or other basic value of tangible capital assets, less salvage (if any), over the estimated useful life of the unit (which may be a group of assets) in a systematic and rational manner. It is a process of allocation, not of valuation. Depreciation for the year is the portion of the total charge under such a system that is allocated to the year.<sup>1</sup>

The first step in computing depreciation is to determine the estimated useful life of the asset. The useful life of a fixed asset is the period of time it will be used in producing or selling other assets or services. This may not be the same as the assets potential life. For example, typewriters may have a potential 10 year life; however, if a company finds from a production-cost view that it is wise to trade its old typewriters for new ones every 5 years, the typewriters would have a five year useful life.

The useful life of an asset is not to be confused with the recovery period permitted for income tax purposes. The recovery period is the number of years over which the capital costs of an asset or property may be depreciated for income tax purposes. The recovery period is generally unrelated to, and shorter than the useful life of an asset and under current federal income tax provisions it is designed to encourage investments for economic expansion.

The useful life of an asset and the proceeds that may be received when it is ultimately disposed of cannot be known definitely and must be estimated. Even in those cases where the physical life of an asset may be determined accurately, estimates of the useful life must still be made so that its depreciation may be allocated over the time span which it will be used. Predicting or estimating useful life is sometimes difficult because several factors are often involved. Wear and tear and action of the elements determine the useful life of some assets; however, two additional factors, inadequacy and obsolescence, often need to be considered. Because a business may grow more rapidly than anticipated an asset may become too small or too slow to meet the productive demands of the business long before it wears out. When this happens, inadequacy is said to have occurred. Obsolescence, like inadequacy, cannot be easily foreseen because it is not possible to exactly predict technological improvements, economic changes, etc., which may cause an asset to become obsolete, making it wise to sell, scrap, or trade in an item long before it wears out.

#### SALVAGE VALUE

When a fixed asset has a salvage value, the depreciation of the asset is its cost minus the salvage value. The salvage value of a fixed asset is the portion of its cost that is recovered upon the sale or other disposition of the asset at the end of its productive life. Some assets such as typewriters are traded in on similar new assets at the end of their service lives. The salvage values of such assets are their trade-in values. Other assets can be sold only as scrap metal, in such cases there would be little or no salvage value. When the disposal of a fixed asset involves certain costs, such as removal, the salvage value is the amount realized from the sale of the asset less the cost of removal. In cases where removal or disposal costs exceed the estimated salvage value of the asset, the salvage value is zero.

Obviously when a fixed asset is purchased, it is difficult to determine its exact salvage value; however, salvage value must be estimated so that depreciation can be estimated and allocated over the life of the asset.

16-2 Revised 12/10

.

Accounting Terminology Bulletin (New York: American Institute of Certified Public Accountants, 1953), p.25

#### **ALLOCATING DEPRECIATION**

Any reasonable method that is consistently applied may be used in computing depreciation. Acceptable methods include the (1) straight-line, (2) service hours, (3) units of output, (4) declining balance, and (5) sum-of-the-years methods.

#### Straight Line Depreciation

This method is the simplest for computing depreciation and is applicable to those assets that make an equal contribution to operations during each year of their useful lives. Under this method, the cost of the asset less its salvage value is generally deducted in equal annual amounts over the period of its estimated useful life.

The annual straight-line depreciation expense is computed by dividing the depreciable cost of the asset by the number of years in its productive life. Depreciable cost is the cost recorded in the asset account less the estimated net proceeds which are expected to be realized when the asset is disposed of, sold, or traded. The computation is expressed in the following formula:

If a company pays \$10,200 for an asset, which is expected to have a salvage value of \$200 after five years of use, the annual depreciation expense is \$2,000, computed as follows:

$$\frac{\$10,200 - \$200}{5} = \$2,000$$

#### **Service Hours Depreciation**

If the use of an asset is not uniform during its life and if its life can be estimated in terms of service hours, a logical allocation of costs results from use of the service hours method. When the method is used, an hourly depreciation rate is computed by dividing the depreciable cost of the asset by the estimated number of service hours in its life. The computation is expressed in the following formula:

If the asset described above, a machine with a depreciable cost of \$10,000, is expected to have 50,000 service hours of productive life, the depreciation per service hour would be 20 cents (\$10,000/50,000 hours). Suppose further that during the first year of the machines life it is used 12,000 hours. The depreciation expense for the year is \$2,400 ( $12,000 \times 20$  cents). If the machine is operated 8,000 hours during the second year, the depreciation expense is \$1,600 ( $8,000 \times 20$  cents). Figure 16-1 illustrates the computation of the annual depreciation expense for the entire life of the machine, using assumed amounts for the service hours operated each year.

Figure 16-1

		<b>Estimated Cost</b>	Depreciation
Year	<b>Hours Used</b>	Per Hour	<b>Expense</b>
1	12,000	\$0.20	\$ 2,400
2	8,000	\$0.20	\$ 1,600
3	11,000	\$0.20	\$ 2,200
4	13,000	\$0.20	\$ 2,600
5	6,000	\$0.20	\$ 1,200
<b>TOTAL</b>	,		\$10,000

Estimation of an asset's total service hours may be subject to considerable error, consequently, this method of computing depreciation should be used only in those instances in which the assets total service hours can be estimated with some reliable degree of accuracy.

16-3 Revised 12/10

#### **Units of Output Depreciation**

The units of output method of computing depreciation are similar to the service hours method. The total life of the asset is estimated in terms of the total number of units it will produce, a unit depreciation rate is computed by dividing the depreciable cost by the estimated total units of output.

Depreciation per Unit of Product = Cost - Salvage Value/Estimated Units of Production During Useful Life

Then, the amount the asset depreciates in any given year (or other accounting period) is determined by multiplying the units of product produced during that period by the depreciation per unit. If the machine described previously, with a net depreciable cost of \$10,000, is expected to produce 20,000 units during its productive life, the depreciation expense per unit is \$0.50. Figure 16-2 illustrates the computation of the annual depreciation expense for the entire life of the machine, using assumed amounts for the units produced each year.

Figure 16-2

Year	Units	<b>Unit Cost</b>	<b>Depreciation Expense</b>
1	3,000	\$0.50	\$ 1,500
2	5,000	0.50	\$ 2,500
3	6,000	0.50	\$ 3,000
4	4,000	0.50	\$ 2,000
5	2,000	\$0.50	\$ 1,000
<b>TOTAL</b>	,		\$10,000

#### **Declining Balance Depreciation**

The declining balance method of depreciation results in accelerated depreciation or higher depreciation charges during the early years of an assets life. Under the declining balance method, depreciation of up to twice the straight-line rate, without considering salvage value, may be applied each year to the declining book value of a new asset having an estimated life of three years or more. Because the same depreciation rate applies to a smaller or declining balance each year, a larger depreciation deduction is taken for the first year and a gradually smaller deduction in succeeding years. If the declining balance method is followed, and twice the straight-line rate is used, the annual depreciation expense on an asset is determined by: (1) calculating the straight-line depreciation rate for the asset without considering its salvage value; (2) doubling this rate; and then (3) at the end of each year in the assets life applying this doubled rate to the assets remaining book value. The book value of an asset is its cost less accumulated depreciation.

If this method is used to compute depreciation on the machine discussed previously with a \$10,200 cost and a five-year life, a constant rate of 40% is determined. Figure 16-3 illustrates the application of the constant rate to the undepreciated balance when this method is used.

Figure 16-3

Year	Annual Depreciation Calculation	Annual Depreciation Expense	Remaining Book Value
1	40% of \$10,200.00	\$4,080.00	\$6,120.00
2	40% of \$ 6,120.00	\$2,448.00	\$3,672.00
3	40% of \$ 3,672.00	\$1,468.80	\$2,203.20
4	40% of \$ 2,203.20	\$ 881.28	\$1,321.92
5	40% of \$ 1,321.92	<u>\$ 528.77</u>	\$ 793.15
		\$9,406.85	

While salvage value is not taken into account in determining the annual depreciation allowances under this method, in no event may an asset be depreciated below a reasonable salvage value. For example, if instead of a \$200 salvage value as specified previously, this asset had an estimated \$1000 salvage value, depreciation for its fifth year would be limited to \$321.92, the amount required to reduce the assets book value to its salvage value.

16-4 Revised 12/10

Note that in Figure 16-3, the remaining book value of the asset is \$793.15 after five years. The remaining book value of the asset can be made to equal the salvage value by switching from the declining balance method (in this case, double-declining balance) to the straight-line method before the end of the assets estimated useful life. The switch from the double-declining balance method to the straight-line method should be made during the year when:

In the example shown in Figure 16-3, the switch would be made during the fourth year, because the annual straight-line depreciation charges of \$1,001.60 as computed below, are greater than the \$881.28 double-declining depreciation charge.

$$\$2,203.20 - \$200/2$$
  $\Rightarrow$   $\$881.28$   $\$1,001.60$   $\Rightarrow$   $\$881.28$ 

Figure 16-4 summarizes the depreciation for this asset using the double-declining method for the first three years of the assets life and straight-line depreciation for years four and five.

Figure 16-4

Year	Annual Depreciation Calculation	Annual Depreciation Expense	Remaining Book Value
1	40% of \$10,200.00	\$4,080.00	\$6,120.00
2	40% of \$ 6,120.00	\$2,448.00	\$3,672.00
3	40% of \$ 3,672.00	\$1,468.80	\$2,203.20
4	\$2,203.20 - \$ 200/2	\$1,001.60	\$1,201.60
5	\$2,203.20 - \$ 200/2	\$1,001.60	\$ 200.00
		\$10,000.00	

#### Sum-Of-The-Years-Digits Depreciation

The sum-of-the-years-digits method is similar to the declining balance method and results in larger depreciation charges in the early years of the life of the asset.

Using the same machine as previously discussed with a \$10,200 cost, five-year useful life, and \$200 salvage value, the annual depreciation expense can be computed using the sum-of-the-years-digits method by multiplying the depreciable cost by a fraction. The numerator of the fraction is the number of years in the remaining life of the asset from the beginning of that year, and the denominator is the total of the digits representing the years of the assets useful life. The depreciable cost is the cost of the asset minus its salvage value. Figure 16-5 illustrates the computation of the annual depreciation expense by the sum-of-the-years-digits method.

Figure 16-5

Year	Fraction	<b>Depreciable Cost</b>	<b>Depreciation Expense</b>
1	5/15	\$10,000	\$ 3,333
2	4/15	\$10,000	\$ 2,667
3	3/15	\$10,000	\$ 2,000
4	2/15	\$10,000	\$ 1,333
5	1/15	\$10,000	\$ 667
15	15/15	,	\$10,000

Since the total of the fractions is 1, the total depreciation expense of all years is equal to the amount to which the fractions are applied.

16-5 Revised 12/10

The reducing charge methods, both the declining balance and the sum-of-the-years-digits methods are advocated by many accountants who argue that repairs and maintenance are greater during the latter years of the life of the asset, and that depreciation computed by the constant percentage method tends to equalize the combined depreciation expense and maintenance expense for each year of the asset's life. They also point out that in some instances, as an asset grows older, its ability to produce revenue is reduced.

#### **COMPARISON OF DEPRECIATION METHODS**

Figure	16-	6
riguic	10-	v

Year	Straight Line	Service Hours	Units of Production	Declining Balance	Sum-of-the Year's Digits
1	\$ 2,000.00	\$ 2,400.00	\$ 1,500.00	\$ 4,080.00	\$ 3,333.00
2	\$ 2,000.00	1,600.00	2,500.00	2,448.00	2,667.00
3	\$ 2,000.00	2,200.00	3,000.00	1,468.80	2,000.00
4	\$ 2,000.00	2,600.00	2,000.00	1,001.60	1,333.00
5	\$ 2,000.00	<u>1,200.00</u>	<u>1,000.00</u>	<u>1,001.60</u>	<u>667.00</u>
	\$10,000.00	\$10,000.00	\$10,000.00	\$10,000.00	\$10,000.00

From Figure 16-6 it can be seen that the depreciation expense in any one-year can vary substantially, depending on the method by which it is computed. However, the total depreciation expense for the five years is \$10,000 (the depreciable cost) regardless of the method used. The choice of a depreciation method affects the amount of depreciation expense in any one-year but not the total amount of depreciation over the entire life of the asset. Note, for example, the variance in depreciation expense of the first year as computed by the methods previously discussed.

#### **Group Depreciation**

The depreciation calculations thus far have assumed that each asset is depreciated independently of other assets and that the total depreciation expense for the period is the sum of all the individual depreciation calculations. If a company has a large number of assets, an excessive amount of clerical effort is required to accumulate the individual depreciation amounts.

To reduce this clerical effort some companies apply a depreciation method to all assets within a specific classification. If, for example, all the assets recorded in the Office Furniture and Fixtures account have estimated lives from six to fourteen years, a rate based on an average life of ten years may be applied to the total cost of all office furniture and fixtures. Such a method is called group depreciation.

An example of group depreciation is shown in Figure 16-7.

Figure 16-7

Asset	Cost	Salvage	Total Depreciation	Estimated Life	Annual Depreciation (Straight-Line)
A	\$ 26,000	\$ 5,000	\$21,000	14 years	\$1,500
В	18,600	3,000	15,600	8 years	1,950
C	7,700	2,500	5,200	8 years	650
D	<u>1,700</u>	<u>500</u>	<u>1,200</u>	6 years	<u>200</u>
	\$54,000	\$11,000	\$43,000		\$4,300

43,000/ 4,300 = 10, the average life

\$4,300/\$54,000 = 0.0796, the average depreciation rate of cost

\$4,300/\$43,000 = 0.10, the average depreciation rate of cost less salvage value

Using the straight-line method on a group basis, the amount of depreciation recorded annually for the group of assets shown in Figure 16-7 would be \$4,300 (1/10 of \$43,000). If there were no changes in the asset account, annual depreciation of \$4,300 would accumulate to \$43,000 over the average life of 10 years, and the assets would be depreciated to the total estimated salvage, or \$11,000.

When this method is used and an asset is retired, its full cost is removed from the asset account and from its related accumulated depreciation account. No attempt is made to determine the actual depreciation taken on the specific asset retired. The asset may have been used more or less than ten years, but regardless of its actual life it is assumed to be fully depreciated.

No gain or loss is recognized on the sale of an asset if the group method of depreciation is used. This method is based on the assumption that some assets will be over-depreciated and others will be under-depreciated, and gains and losses will be equalized over a period of time.

#### **VALUATION OF FIXED ASSETS**

Section 70.34, Stats., requires that "all articles of personal property shall, as far as practicable, be valued by the assessor upon actual view at their true cash value...." To aid the assessor in the discovery and valuation of the various classes of personal property the Department of Revenue has developed the Statement of Personal Property form. A sample copy of this form is included at the end of this chapter.

The Statement of Personal Property can be the source document for the data necessary to value fixed assets; however, the assessor is not required to accept the reported figures, or to wait until the form is returned before making an assessment. The assessor may use various sources in determining the cost of fixed assets. These include general ledger accounts or asset cards, bills of sale, statements of the business, interviews with owners or those who sell, lease, or manufacture certain items of personal property, and conditional sales contracts and chattel mortgages recorded at the Register of Deeds Office.

It is important that assessors know what is being reported to them on the Statement of Personal Property and that the information be verified to be sure that the assets have been properly identified. This is necessary so an appropriate useful life can be selected, and to ensure that exempt items have not been included or taxable items omitted. In addition, since the law permits certain fixed assets to be classified as real estate in some situations and as personal property in others, the assessor must know what is included on the statement so that items are not assessed twice. For example, if a property owner includes the cost of an asset, such as air conditioning on Schedule D-Furniture, Fixtures, and Equipment, and the assessor has included the value of the air conditioning in the value estimate of the property owner's real estate improvement, a double assessment could result. A check should also be made of all deletions indicated on the statement to ensure that they are valid, and not simply write-offs of fully depreciated assets. Fully depreciated assets that have been removed from the books but are still in use are assessable.

When verifying the assets reported on the Statement of Personal Property, the assessor should be aware that due to changes made in the federal income tax by the Economic Tax Recovery Act (ETRA) of 1981, businesses may be expensing some assets rather than carrying them on the books in asset accounts. ETRA allows a taxpayer (for income tax purposes) the option of expensing qualifying property rather than charging the property to a capital asset account. This allows the taxpayer to claim the cost as an income tax deduction for the taxable year in which the property is placed in service rather than recovering the cost of the property over its useful life. The dollar limitation on the amount that can be expensed is \$5,000 a year (\$2,500 in the case of a married individual filing a separate return) for 1984 and 1985, and \$10,000 (\$5,000 in the case of a married individual filing a separate return) for 1986 and later. If a taxpayer elects to expense qualifying personal property rather than including it in an asset account, the value of the property in the asset accounts will be understated. The assessor should verify that the personal property reported on the Statement of Personal Property includes those fixed assets which have been expensed as well as those carried on the books in the asset accounts.

The assessor must also verify that the costs reported for fixed assets on the Statement of Personal Property are in fact acquisition costs, and not book values. Acquisition costs are used because book values for identical assets can vary greatly, depending upon the method of depreciation used by the taxpayer. Figure 16-8 illustrates what could happen if book values are reported on the statement of personal property.

16-7 Revised 12/10

Following across the four year line in Figure 16-8 it can be seen that by using different methods of depreciation, all permissible for income tax purposes, very different net book values are created on assets that are identical in all respects. If used by the assessor without investigation, these values could produce assessments 55.6% apart, even though the property owners reported fully and honestly. A uniform and equitable base is not established by this procedure. For this reason, it is important that the assessor obtain asset costs by year of acquisition.

Figure 16-8

	Straight Line Method	Declining Balance Method	Years Digit Method
Cost of Asset	\$10,000	\$10,000	\$10,000
Bonus in year of purchase 20%	2,000	2,000	2,000
Depreciation Base	8,000	8,000	8,000
1st year's depreciation	1,000	2,000	1,778
Book value end of first year	7,000	6,000	6,222
2nd year's depreciation	1,000	1,500	<u>1,555</u>
Book value end of second year	6,000	4,500	4,667
3rd year's depreciation	1,000	4,500	1,334
Book value end of third year	5,000	1,125	3,333
4th year's depreciation	1,000	3,375	<u>1,111</u>
Book value end of fourth year	4,000	844	2,222
•		2,531	

Once acquisition costs for fixed assets have been determined, whether from the statement of personal property, the owner's books, or other sources as previously discussed, the assessor must adjust the costs for price changes and average depreciation over the years to reflect current values.

The method recommended by the Department of Revenue is through the use of price indexes. Through an index factor, the original cost by year of acquisition is brought up to a current replacement cost level with depreciation from all causes deducted. Price indexes and their development are discussed later in this chapter.

Briefly, the valuation process using price indexes is summarized as follows: property owners are requested to list by year of acquisition the cost of their fixed assets such as furniture, fixtures, machinery, and tools. The costs for each year are multiplied by a conversion factor, which adjusts the costs for price changes and depreciation, to obtain current market values. If the assessor is valuing property at an assessment level other than 100%, the market values obtained using the above method must be reduced to the same level by multiplying them by the percentage that the assessor is attempting to obtain.

This section has focused on the valuation of fixed assets using the original selling price adjusted by an index factor to adjust for price changes and depreciation. Emphasis has been placed on this method since the data necessary to use it is readily available to the assessor, and because it can be consistently applied to all such property. The assessor should be aware, however, that there are other methods available for the valuation of fixed assets. The current selling price less normal depreciation, gross rent multipliers, or income capitalization may all be used when the required data is available. Each of these methods has been discussed in Chapter 15-Valuation of Personal Property.

16-8 Revised 12/10

#### **EXPLANATION OF A PRICE INDEX**

A price index is a series of numbers that represent the change in cost of a commodity or group of commodities, over a definite period of time. A price index can be compared to a percentage figure in which 100% is the price in a selected year and prices in other years are measured as over 100% or under 100%. Figures greater than 100% represent a higher price than the base year. A price index written as 100 may be better understood if written as 1.00 or 100%.

Most price indexes in use are the results of combining several commodity indexes. The index constructed by the Department of Revenue is based on a series of price indexes for various types of assets which have been integrated into one series. The six indexes which have been utilized in formulating the price index are for assets which are included in the following classes: (1) Construction, (2) Metal Working, (3) General Purpose, (4) Electrical, (5) Miscellaneous, and (6) Commercial Furniture. These classes are as grouped by the U.S. Bureau of Labor Statistics and are assumed to measure accurately the relative price changes for machinery and equipment for the average firm in Wisconsin. The source of this data is the Bureau of Labor Statistics wholesale price index. In order to integrate these various indexes into one price index, an average of the six has been taken each year to produce one index figure instead of six for each year.

The yearly average produced is a weighted average. This means that each of the six classifications is weighted in relation to its share of the total value of all machinery and equipment for an average firm in the state. For example, if the average firm has twice as much general-purpose machinery as metal working machinery, then the general-purpose machinery would be given a weight of two and the metal working machinery a weight of one. The six components (classifications) are averaged in the following manner.

An example of one year's computation of the single yearly price index is illustrated in Figure 16-9.

The 1107.2 total is then divided by the 9.516 total of all weights, which gives the price index of 116.35 for the year.

To produce the final index as it appears on the "Schedule of Composite Conversion Factors for Valuation of Fixed Assets" as published yearly by the Department of Revenue, the current price index is divided by the price index for each of the previous 28 years to determine the relationship of each year to the present. The indexes for years prior to these have been averaged since they are generally considered together on the final schedule. An alternate, unindexed schedule of depreciation is also available from the Department of Revenue for those who wish to use it.

Figure 16-9
Computation of a Price Index

			Machinery	and Equipment		_	
	Construction	Metal. Working	General Purpose	Miscellaneous	Electrical	Commercial Furniture	Totals
Index	135.5	133.4	121.4	118.1	104.0	120.0	
Weight	.807	1.469	1.665	.697	4.462	.416	9.516
Row 1 (Inde	x) times Row 2 (Weigl	hts) will equal as	follows:				
	109.3	196.0	202.1	82.3	467.6	49.9	1107.2

16-9 Revised 12/10

#### **DEVELOPING COMPOSITE CONVERSION FACTORS**

The basic formula for determining the conversion factor is as follows: Conversion Factor = Price Index × Loss of Value Factor

Conversion factors are constructed to include both the price index and the loss in value so that the current market value can be obtained by multiplying the cost of acquisition directly by the conversion factors found on the schedules. The loss in value factors used to develop the conversion factors provided as a guide by the Department are based on 150% declining balance depreciation.

Using the above formula, it is possible to see how the conversion factors as shown on the conversion schedule were developed. For example, the conversion factor for assets acquired in 1992 with a ten year life is .268. This can be seen on the sample conversion schedule in Figure 16-10 by referring to the 10-year column on the right hand side of the schedule on the 1992-year line.

To show how this factor was derived, it is necessary to know the price index and the loss of value factor. The price index for 1992 is 106, and is shown on the conversion table in the column headed "Price Index." To determine the loss in value factor, it is necessary to know how much of the assets useful life has been used up. The schedule of months of depreciation in Figure 16-10 is set up so that all assets purchased in 1992 are treated as though they are 102 months old as of January 1, 2001. Since the full life in the 10 year column is 120 months, 102/120 of the asset life has been used up, or 85%. The loss in value factor can be read from the heavy curve in Figure 16-11 by finding 85% on the horizontal scale (percent of composite useful life) and then following this line up until it crosses the heavy curved line. At this point, read across to the left and a percent residual of approximately 25% (actually 25.28%) is found. This indicates that at 85% of the assets life it is estimated that 25% of the assets full value is still remaining.

The conversion factor is computed as follows:

Conversion Factor = 1.06 x 25.28% Conversion Factor = .268

In viewing Figure 16-10, it can be seen that the conversion factors generally follow a steady downward trend, but some of them start to climb again in the earlier years. This is due to variations in the price index over the years. Since all assets are adjusted to a common starting point, namely, the cost of replacement as of January 1, 20\_\_\_, these variations should not cause concern. If there had been no change in price level over the years, then all the conversion factors would follow the steady downward trend illustrated by the straight-line loss-of-value curve on Figure 16-11.

To obtain reasonable and accurate valuations for assessment purposes, the conversion factor schedule requires the selection of a composite useful life that is realistic and which conforms to actual experience and actual rates of replacement. As an aid to the assessor, the Department provides a list of the composite useful lives for equipment used by retailers, wholesalers, and service organizations on its website. To facilitate use of the list, it has been arranged in two parts. The first part of the list includes retailers, wholesalers and service organizations listed in alphabetical order. The second part of the list groups retailers, wholesalers, and service organizations according to their major Standard Industrial Classification (SIC) code.

The Standard Industrial Classification is used to classify establishments by the type of activity in which they are engaged and is intended to cover the entire field of economic activities. Each establishment is assigned an industry code on the basis of its primary activity, which is determined by its principal product or group of products produced or distributed, or services rendered. The purpose of Standard Industrial Classifications are to facilitate the collection, tabulation, presentation, and analysis of data relating to establishments. To obtain more information on the Standard Industrial Classification and the specific establishments that comprise each major group classification, reference should be made to the *Standard Industrial Classification Manual* which is published by the Executive Office of the President, Office of Management and Budget.

16-10 Revised 12/10

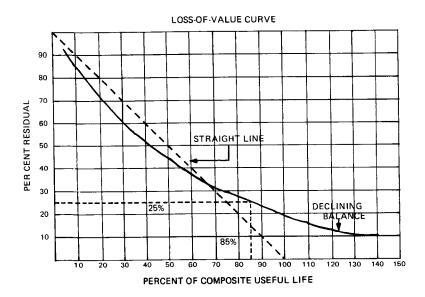
Composite useful lives for manufacturing machinery and equipment have also been developed by the Department and are published in the Manufacturing Personal Property Return.

Figure 16-10

Wisconsin Department of Revenue, Bureau of Assessment Practices
Schedule of Composite Conversion Factors for Valuation of Fixed Assets as of January 1, 20\_\_\_

DATE OF		MONTHS									
ACQUIS-	PRICE	OF									
ITION	INDEX	DEPREC.	YRS. 2	3	4	5	6	7	8	9	10
IIION	INDLA	DEI REC.	MOS. 24	36	48	60	72	84	96	108	120
			11100.21	30	10	00	, 2	01	70	100	120
2003	100	6	0.625	0.750	0.813	0.850	0.875	0.893	0.906	0.917	0.925
2002	99	18	0.154	0.371	0.503	0.589	0.649	0.695	0.729	0.756	0.778
2001	98	30	0.098	0.184	0.311	0.409	0.482	0.540	0.586	0.624	0.655
2000	98	42	0.098	0.098	0.194	0.286	0.362	0.424	0.476	0.519	0.557
1999	98	54	0.098	0.098	0.122	0.200	0.271	0.333	0.387	0.433	0.473
1998	98	66	0.098	0.098	0.098	0.140	0.204	0.262	0.315	0.361	0.402
1997	98	78	0.098	0.098	0.098	0.098	0.153	0.206	0.256	0.301	0.342
1996	99	90		0.099	0.099	0.099	0.116	0.163	0.210	0.253	0.294
1995	100	102		0.100	0.100	0.100	0.100	0.130	0.172	0.213	0.252
1994	101	114			0.101	0.101	0.101	0.101	0.141	0.180	0.216
1993	103	126			0.103	0.103	0.103	0.103	0.117	0.152	0.187
1992	104	138				0.104	0.104	0.104	0.104	0.128	0.161
1991	106	150				0.106	0.106	0.106	0.106	0.106	0.140
1990	108	162					0.108	0.108	0.108	0.108	0.121
1989	112	174					0.112	0.112	0.112	0.112	0.112
1988	115	186						0.115	0.115	0.115	0.115
1987	118	198						0.118	0.118	0.118	0.118
1986	119	210							0.119	0.119	0.119
1985	121	222							0.121	0.121	0.121
1984	124	234								0.124	0.124
1983	127	246								0.127	0.127
1982	132	258									0.132
1981	142	270									0.142
1980	157	282									
1979	174	294									
1978	188	306									
1977	196	318									
1976	208	330									
1975	218	342									
1974	250	354									
1973	284	366									

Figure 16-11



Revised 12/10

#### STATEMENT OF PERSONAL PROPERTY

Section 70.34, Wis. Stats., requires the assessor to value personal property at its "true cash value," which courts have ruled means the same as market value. It is very difficult, however, to apply appraisal principles to personal property.

In valuing real estate, there usually are sales the assessor can use to estimate market value. Personal property, however, seldom sells. Most sales of personal property involve trade-ins or sales of personal property that the seller no longer needs, which do not meet the criteria of arm's-length sales. In addition, applying a comparable sales approach to individual personal property items is extremely time consuming for both the taxpayer and the assessor.

This does not mean the assessor should ignore all sales. There are sales that usually involve large personal property items such as boats and mobile homes. When evaluating these sales, the assessor uses the same criteria used for evaluating real property. These criteria include time on the market, knowledgeable buyers and sellers, willing buyers and sellers with neither parties compelled to act, payment in cash or typical of normal financing, and the sales price must include all of the rights, privileges, and benefits of the property.

To provide a uniform estimate of the market value of personal property, according to s. 70.35, Stats., the Department recommends the use of <u>Composite Conversion Factors</u>. These factors combine a 150% declining balance depreciation schedule with an inflation factor based on the Producer Price Index and are incorporated into the <u>Statement of Personal Property (PA-003</u>). The assessor can obtain a supply of the Statement of Personal Property forms from the municipal clerk or county clerk and should obtain an adequate supply for all of the personal property accounts in the municipality. The form is also available on DOR's website under state prescribed forms.

Before mailing returns to the owner, the assessor should complete the top portion of page 1 with the municipal and county name, school district number, assessor's name, address and telephone number and the name and address of the owner. The assessor should send multiple returns if the owner has personal property in more than one school district or within a Tax Incremental District and outside a Tax Incremental District with the district clearly identified on each return. Completed returns should be checked to ensure that the correct property for each district is reported and the name and address of the owner are correct.

Having the improper name and address may make personal property tax uncollectable. Thus, the assessor must correct the records and the assessment roll to reflect any changes. If the owner has sold the property and returned the form with the new owner's name and address, the assessor should mail a form to the new owner prior to the assessment date to provide sufficient time to complete and return the forms by the March 1 due date. The assessor may enter the type of business and the property address, or leave these lines blank for the owner to complete.

#### **Individual Schedules**

This section explains how to complete the individual schedules. The procedures for the schedules are included with each schedule. Chapter 15 contains additional information on classifying and valuing personal property.

**Schedule A** is the Summary of Personal Property that the owner completes by transferring the amounts from the supporting schedules in the return. Classes of property are identified by 1, 2, 3, and 5. There is a blank area for the assessor to correct any errors. Below Schedule A is an area for the owner, or person in charge, to sign the form to declare the truth and correctness of the return. The form must also be signed by the preparer, if other than the owner, and a phone number with fax number should be provided in case questions arise during the review.

**Schedule B** provides an area for the owner to report taxable Boats and Watercraft. The owner provides a description of the boat or watercraft, the year acquired, the cost when acquired, conversion factor, and the estimated value as of the assessment date. The assessor can contact boat dealers or consult *Blue Book* publications to obtain information on the current market value of boats.

16-12 Revised 12/10

**Schedule C** provides an area for the owner to report Machinery, Tools, and Patterns and contains Composite Conversion Factors for a ten-year life (the most common year life). Chapter 16 contains a listing of useful lives recommended by the Department of Revenue. If the life of the item is different it should be noted and the appropriate factor used to value the item. When reviewing the schedule, the assessor should make sure that the property owner used the correct factors.

The owner lists the original installed cost of the assets as of January 1 of the prior assessment year in Column 2. All changes since the last assessment date are listed in Column 3. New property acquired this year should be listed as acquired in this year at the original installed cost. Older property acquired this year can be listed as acquired this year at the price paid this year, or listed in the year it was built or manufactured at its acquisition cost in that year. For example, a new drill purchased this year for \$500 should be listed as acquired this year for \$500. A used drill manufactured two years ago at cost of \$500 but acquired this year for \$350 can be listed as either an acquisition two years ago at \$500 or an acquisition this year at \$350. The Department recommends using the current original installed cost if the sale is at arm's-length, since a current arm's-length transaction is a better indication of value than an historical cost. Transfers and disposals should be listed at their original installed cost in the year of acquisition. The amounts in Column 3 are added to or subtracted from the amounts in Column 2 to yield the original installed cost as of the current assessment date in Column 4. The amounts in Column 4 are multiplied by the 10-year Composite Conversion Factors in Column 5 to yield the indexed net value in Column 6.

**Schedule D** provides and area for the owner to report all Furniture, Fixtures, and Equipment that has market value. This includes items that have been fully depreciated for income tax purposes. The only exceptions are items so worn out or obsolete that they have no market value.

In reviewing Schedule D, the assessor should compare the amounts in Column 2 of this year's return with the amounts in Column 4 of last year's return. These amounts must be the same. The assessor should check the property owner's mathematics for computational errors, including addition or subtraction errors in combining Columns 2 and 3 or errors in multiplying the amounts in Column 4 by the Factors in Column 5. Corrections are entered in Column 7.

**Schedule D-1** provides an area for the owner to report Exempt Computer Equipment and Software, Cash Registers and Single-Function Fax Machines. Though 1997 Wisconsin Act 237 created an exemption for computers, specific peripheral equipment and software, owners of such equipment must still fulfill the reporting requirements under 70.35 or be subject to a forfeiture of \$10 per \$100 of value not reported. The continued reporting of computer and software values is required so the State of Wisconsin may make equitable shared revenue payments to local municipalities.

Due to the unique nature of computer equipment, the Department recommends using extended four-year Composite Conversion Factors for computer equipment and taxable software as shown on Schedule D-1. For all other personal property items requiring four-year life Composite Conversion Factors, the Department recommends using the standard four-year life factors as shown at the end of this Chapter.

**Schedule D-2** provides an area for the owner to report multifunction faxes, copiers, postage meters, phone systems, and equipment with embedded computerized components. The Department recommends using six-year Composite Conversion Factors for this equipment.

**Schedule E** provides an area for the owner to report Buildings on Leased Land, which are assessed as personal property because the land is owned by some one other than the building owner. The assessor uses the same principles to value these types of buildings as other buildings by using arm's-length sales of the subject or of comparable properties to estimate the market value of the building. When using arm's-length sales of buildings not on leased land as comparables, the assessor must subtract the value of the land from the comparables during the adjustment process. In the absence of sales information, the assessor should consider any information that has an affect on value, including the cost approach, the income approach, asking prices, and other relevant information. Schedule E provides an area for the owner to estimate the market value of the property.

16-13 Revised 12/10

**Schedule F** provides an area to report Leased Equipment that the owner is in charge of but does not own. Leasing equipment rather than purchasing it has become a widespread practice and can represent a substantial amount of value. The assessor should note the name and address of the lessor and send a Statement of Personal Property to the lessor, because the lessor may lease additional equipment. The lessor of the equipment will have more information on its value than the lessee.

The assessor should attempt to assess property to the person responsible for paying the taxes. This is usually specified in the lease agreement and the information can be obtained by contacting the lessor or lessee. Although Section 70.18, Wis. Stats., permits the assessor to assess leased equipment to either the lessor or the lessee, there are several advantages to assessing property according to the lease agreement: 1) There is less possibility of a double assessment especially when both the lessor and lessee report the same equipment. 2) There is less possibility of confusion in collecting taxes, especially when the lessee expects to pay the tax as part of the lessee's tax and later receives a separate bill from the lessor for this equipment. 3) The lessor and lessee are more likely to cooperate in providing information about leased equipment if the assessor makes the assessment according to the lease agreement.

There may be situations, however, where the assessor may want to make the assessment contrary to the lease agreement, such as when a taxable lessor leases equipment to an exempt lessee. For example, if a taxable lessor leases a copy machine to an exempt church the copy machine is taxable. Although the lease specifies that the lessee is responsible for the tax, assessing the copy machine to the church may cause confusion and create difficulty in collecting the tax. By assessing the copy machine to the lessor, the assessor prevents the confusion of assessing an exempt organization.

**Schedule G** provides an area for the owner to report Supplies that are on hand on the assessment date. Supplies are items that are not subject to resale by the taxpayer, but are necessary to the business including office supplies, shipping supplies, medical, dental, selling and advertising supplies, and cleaning supplies. Supplies are not considered merchant's or manufacturer's stock and are not exempt. In general, the owner maintains a supply inventory equal to one-twelfth of the supplies purchased during the year.

**Schedule H** provides an area for the owner to list All Other Personal Property. The owner estimates the value of the leasehold improvements in Column 3. An appropriate conversion factor can be obtained from the DOR Website and entered in Column 4. The assessor should obtain a list of items included with the leasehold improvements, and compare these items with the real estate assessment to ensure that the property is not assessed as both real estate and personal property. The owner also uses Schedule H to report any other personal property for which there is not a schedule, such as leasehold improvements, other improvements on leased land (exempt), abstract records, professional libraries, videotapes, signs, billboards, mobile homes assessed as personal property and logs/forest products. The logs and products applies only to property owners whose principal activity is not related to the buying, selling, or manufacturing use of the property, since these uses are exempt as merchant's or manufacturer's stock. The declared value as of January 1 can be calculated by multiplying Column 3 and Column 4.

The assessor must review this area to prevent double assessments of property as both real estate and personal property; especially items that are typically considered real property. For example, assume that an owner reports cranes as personal property, and the assessor has included them in the real estate assessment. The assessor must either deduct the cranes from the real estate assessment or make sure that the owner does not include them in the personal property return.

Directly below Schedule H is an area for the owner to report lease provisions including the term, square feet of leased area, annual or percentage rental, and if the lease includes utilities, taxes or other items.

16-14 Revised 12/10

#### **Summary Procedures**

After reviewing the various supporting schedules, the assessor checks Schedule A to verify that it contains the correct figures. The total value from Schedule B is transferred to line 1, column 3 on Schedule A. The total value from Schedule C is transferred to line 2, column 3 on Schedule A. The total value from Schedule D is transferred to line 3, column 2 on Schedule A. The total value from Schedule D-1 is transferred to line 4, column 2 on Schedule A. The total value from Schedule D-2 is transferred to line 5, column 2 on Schedule A. The total value from Schedule F is transferred to line 7, column 2 on Schedule A. The total value from Schedule G is transferred to line 8, column 2 on Schedule A. The total value from Schedule A. The total value from Schedule A. The total value from Schedule A.

If the assessor has revised the amounts on Schedules A, B, C, D-2, E, F, G or H, the assessor should transfer the revised amounts and contact the owner to discuss any revisions. It is good public relations for the assessor to explain any revisions at this time. This also provides an opportunity for the property owner and the assessor to informally discuss the revisions prior to the Board of Review, which may reduce the number of appeals.

When changes are made to Schedule D-1, the assessor should send the owner of the property form PR-307, Notice of Change to Reported Exempt Computers. This form is found in Chapter 17. Section 73.06, Wis. Stats. requires disputes related to the taxability or value of property in Schedule D-1 to be resolved by using the appeal procedures under Section 70.995(8), Wis. Stats.

Wisconsin law requires the assessor to assess personal property at the same level as real property. After reviewing the Statement of Personal Property, the assessor must adjust the amounts on Schedule A to the same level of assessment as real property. If the assessor is assessing real property at 95 percent of market value, the assessor must multiply the amounts on Schedule A by 95 percent before putting the amounts on the assessment roll.

After completing the review, the assessor should consider sending a Notice of Personal Property Assessment (PR-299) to the personal property owner. Although Wisconsin law does not require the assessor to notify personal property owners of their assessment, the Department recommends mailing this Notice as an element of a good public relations program. The Department strongly urges the assessor to at least send the Notice when the assessor has revised the Statement of Personal Property.

#### LINKS

**Statement of Personal Property** (PA-003). State prescribed form. Property Owner must file this annually.

#### **Composite Conversion Factors**

Table containing the Composite Conversion Factors for Fixed Asset Valuation computed annually by the department and available under 'Reports' on the department website.

#### **Composite Useful Lives**

This table is ordered by SIC Code and is published annually by the department. It can be found under 'Reports' on the department website.

16-15 Revised 12/10

#### **DUE DATE** March 1, 2011

#### STATEMENT OF PERSONAL PROPERTY

Subject to Assessment January 1, 2011

Who Must File? Every person, firm, or corporation as defined in Section 70.35 Wis. Statutes receiving from the assessor a return of personal property, must submit the return to the assessor on or before March 1. This return is confidential and is not available for public inspection.

Property Owner: (or in charge as agent, consignee, or other representative capacity)	FOR ASSISTANCE IN COMPLETING THIS FORM, YOU MAY CONTACT THE ASSESSOR.
	☐ Town ☐ Village of ☐ City  County of
Account Number	School District TID #
Account Number Property Address	District TID # Assessor
Engaged in Business of Corporation LLC LLP	
New Name Owner Situs Address Mailing Address	Type of Change Discontinued Sold Incorporated Moved
City, State, Zip Phone No. ( )	Date of Change
Schee SUMMARY OF PERSONAL PRO	dule A
Schedule A is the summary of all taxable personal property from Schedule erty subject to tax within this municipality. <b>Do not write "SALY" for San</b> D-1, exempt computer equipment and software, cash registers and sing	es B through H. The total of column 3 is your declaration of personal prope As Last Year; forms must be filled out completely. Note that Schedul

Column 1 Property Description	Column 2 Subtotals	/alues <b>↓</b>	S Column 3 Totals	CODE	Column 4 LEAVE BLANK
Boats & Other Watercraft (from Schedule B)				1	
2. Machinery, Tools & Patterns (from Schedule C)				2	
3. Furniture, Fixtures & Office Equipment (from Schedule D)					
5. Multifuction Fax Machines, Postage Meters, Copiers & Phone Systems (from Sch. D-2)					
6. TOTAL OF LINES 3 and 5				3	
7. Leased Equipment (Property in charge of but not owned from Sch. F)					
8. Supplies (from Schedule G)					
9. All Other Personal Property (from Schedule H)					
10. TOTAL OF LINES 7, 8, AND 9				4A	
11. Building on Leased Land (from Schedule E)				4B	
TOTAL ASSESSABLE (TOTAL OF LINES 1, 2, 6, 10 AND 11)					
4. EXEMPT Computer Equipment & Software (from Schedule D-1)					
Please report the total from Schedule D-1 from the 2010 PA-003					

I hereby declare all information given is true and correct for all the personal property for which I am subject to assessment and which was owned by me or held in my possession on January 1, 2011.

Owner's Name (please print)	Signature & Date	Preparer's Name (please print)	Signature & Date
Owner's Full Address		Preparer's Full Address	
Owner's Phone Number (	Fax Number	Preparer's Phone Number (	Fax Number
E-mail		E-mail	

### Schedule B BOATS AND WATERCRAFT

Schedule B is for reporting boats and watercraft not exempt. Composite Conversion Factors and a table of Composite Useful Lives on various equipment can be found at www.revenue.wi.gov/report/p.html#personal.

Column 1	Column 2	Column 3	Column 4	Column 5	Column 6
Property Description	Year Acquired	Cost When Acquired	Conversion Factor	Declared Value January 1	LEAVE BLANK
Total Declared Value					

Use additional sheets if necessary.

Enter Col. 5 Total on Sch. A, Line 1, Col. 3

## Schedule C MACHINERY, TOOLS AND PATTERNS

Report all machinery and shop equipment. Take the costs shown from your accounting records. Any variation from information contained in your income tax return must be explained by letter or schedule. Summarize the original asset costs by acquisition year as of January 1 of last year. Enter these costs in column 2. Enter any additions or deletions by acquisition year in column 3.

Caluman 1	Caluman 2	Caluman 2	Caluman 4	Caluman F	0-1	Caluman 7
Column 1	Column 2	Column 3	Column 4	Column 5	Column 6	Column 7
Year Assets Acquired	Total Original Installed Cost as of January 1, 2010	Additions, Disposals, and Transfers at Cost Since Jan. 1, 2010	Net Total Original Installed Cost as of Jan. 1, 2011 (Column 2 +/- Column 3)	Conver- sion Fac- tor 10 yr.	Indexed Net Value (Full Value) on January 1, 2011 (Column 4 x Column 5)	LEAVE BLANK
2010				.925		
2009				.786		
2008				.688		
2007				.596		
2006				.522		
2005				.451		
2004				.394		
2003				.336		
2002				.285		
2001				.242		
Prior to '01				.135		
Totals					·	

Enter Col. 6 Total on Sch. A, Line 2, Col. 3

## Schedule D FURNITURE, FIXTURES AND OFFICE EQUIPMENT

Report such assets as office, store and professional furniture, fixtures and equipment, business and professional libraries, and other assets related to the sales and administration of your business. Original Cost per column 4, Schedule D should contain all costs of installation and freight, add-ons, and sales tax.

Column 1	Column 2 Total Original	Column 3 Additions,	Column 4 Net Total Original	Conver-	Column 6 Indexed Net Value	Column 7
Year Assets Acquired	Installed Cost as of January 1, 2010	Disposals, and Trans- fers at Cost Since Jan. 1, 2010	Installed Cost as of Jan. 1, 2011 (Column 2 +/- Column 3)	sion Fac- tor 10 yr.	(Full Value) on January 1, 2011 (Column 4 x Column 5)	LEAVE BLANK
2010				.925		
2009				.786		
2008				.688		
2007				.596		
2006				.522		
2005				.451		
2004				.394		
2003				.336		
2002				.285		
2001				.242		
Prior to '01				.135		
Totals						

Enter Col. 6 Total on Sch. A, Line 3, Col. 2

#### Schedule D-1

### EXEMPT COMPUTER EQUIPMENT AND SOFTWARE (OWNED), CASH REGISTERS & SINGLE FUNCTION FAX MACHINES

**Do Not Report Custom Software**. Report mainframe computers, minicomputers, personal computers, networked personal computers, servers, terminals, monitors, disk drives, electronic peripheral equipment, tape drives, printers, basic operational programs, systems software, prewritten software, ATMs, cash registers, and single function fax machines.

Column 1	Column 2	Column 3	Column 4	Column 5	Column 6	Column 7
Year Assets Acquired	Total Original Installed Cost as of January 1, 2010	Additions, Disposals, and Trans- fers at Cost Since Jan. 1, 2010	Net Total Original Installed Cost as of Jan. 1, 2011 (column 2 +/- column 3)	Conversion Factors 4 yr.	Indexed Net Value (Full Value) on January 1, 2011 (Column 4 x Column 5)	LEAVE BLANK
2010				.813		
2009				.508		
2008				.327		
2007				.208		
2006				.134		
2005				.084		
2004				.052		
Prior to '04				.033		
Totals						
Total leased e	quipment from Sched	dule F, Column 7				
				Combined		

**NOTE:** Per Section 70.36(1m) Any person, firm or corporation that fails to include information on property that is exempt under s. 70.11(39) and (39m) on the report under s. 70.35 shall forfeit \$10 for every \$100 or major fraction thereof that is not reported.

Enter Col. 6 Total on Sch. A, Line 4, Col. 2

Totals

#### Schedule D-2

#### MULTIFUNCTION FAXES, COPIERS, POSTAGE METERS, AND TELEPHONE SYSTEMS, AND COMPUTERIZED EQUIPMENT

Report all multifunction fax machines, copiers, postage meters, telephone systems (PBXs), and equipment with embedded computerized components.

anis.						
Column 1	Column 2	Column 3	Column 4	Column 5	Column 6	Column 7
Year Assets Acquired	Total Original Installed Cost as of January 1, 2010	Additions, Disposals, and Trans- fers at Cost Since Jan. 1, 2010	Net Total Original Installed Cost as of Jan. 1, 2011 (column 2 +/- column 3)	Conversion Factors 6 yr.	Indexed Net Value (Full Value) on January 1, 2011 (Column 4 x Column 5)	LEAVE BLANK
2010				.875		
2009				.656		
2008				.507		
2007				.387		
2006				.299		
2005				.229		
Prior to '05				.122		
Totals						

Enter Col. 6 Total on Sch. A, Line 5, Col. 2

## Schedule E BUILDINGS ON LEASED LAND

Report buildings, structures, and other improvements which you own, but which are located on land that you do not own. They will be valued in the same manner as improvements located on land that is owned by you. Enter your opinion of value in column 4.

Column 1	Column 2	Column 3	Column 4	Column 5
Property Description	Year Acquired	Cost When Acquired	Declared Value January 1	LEAVE BLANK
Total Declared Value				

Enter Col. 4 Total on Sch. A, Line 11, Col. 3

## Schedule F LEASED EQUIPMENT (Property in Charge of But Not Owned)

Report all leased equipment such as business furniture, fixtures, equipment, machines, postage meters, tools, or advertising devices and similar items loaned, leased, stored or otherwise held and not owned by you. These items may or may not be assessed to you. Frequently, leases state whether the owner or the lessee is responsible for the personal property taxes. *Composite Conversion Factors* and a table of *Composite Useful Lives* on various equipment can be found at www.revenue.wi.gov/report/p.html#personal. Factors for computer equipment can be found on Schedule D-1

	Column 1  Name and Address Leasing Company*	Column 2 Type of Equipment and Lease No.	Column 3 Gross Annual Rent	Year Installed	Column 5  Original Cost	Column 6 Indexed Value Taxable Equipment	Column 7 Indexed Value Computer	Column 8 LEAVE BLANK
	ompanies: To avoid duplication of				Totals			
	me information requested on this location of lessees.	s schedule including			Т	Enter Col. 6 total on Sch. A, Line 7, Col. 2		age 3,
			Schedule					
are consum	supplies inventory. Supplies in ed in the operations of providing ntal, janitorial and cleaning, in y	customer services.	Supplies are					
January 1,	2011 Supplies Inventory					\$		
			0 1 1 1			Enter amou	nt on Sch. A, L	.ine 8, Col. 2
	ER PERSONAL PROPERTY			TS, SIGNS				
PRODUC			`	,,		,		ESI LAND
Report all leadditions, or schedule als facturing use structures, b	asehold improvements and other improvements, adding value, so includes logs and other forese of such property. Merchant's colliboards, or special taxed landw.revenue.wi.gov/report/p.html	made by a tenant to st products belonging manufacturing stommer. Composite Converse.	o leased or r ig to persons ck are exemp	ented premi whose prind t. Report im	ises. Enter t cipal activity provements	he total improve is not related to on leased land (	ement cost in on the buying, se exempt) and p	any alteration column 3. The elling or mar rivately own
Report all leadditions, or schedule als facturing use structures, b	improvements, adding value, so includes logs and other forese of such property. Merchant's c fillboards, or special taxed land	made by a tenant to st products belonging manufacturing storm and a composite Convertible personal.	o leased or r ig to persons ck are exemp	ented premi whose prind t. Report im	ises. Enter topical activity provements of Composition Control	te Useful Lives of the Use	ement cost in on the buying, se exempt) and p	any alteration column 3. The elling or mar rivately own
Report all leadditions, or schedule als facturing use structures, befound at www	r improvements, adding value, so includes logs and other forese e of such property. Merchant's c illboards, or special taxed land w.revenue.wi.gov/report/p.html	made by a tenant to st products belonging manufacturing storm and a composite Convertible personal.	o leased or r ig to persons ck are exemp	ented premi whose prind t. Report im and a table Column 3 Cost When	ises. Enter topical activity provements of Composition Control	te Useful Lives of the Use	ement cost in of the buying, see exempt) and pon various equal column 5 lared Value	any alteration column 3. The elling or mar rivately own lipment can Column 6 LEAVE
Report all leadditions, or schedule als facturing use structures, befound at www	r improvements, adding value, so includes logs and other forese e of such property. Merchant's c illboards, or special taxed land w.revenue.wi.gov/report/p.html	made by a tenant to st products belonging manufacturing storm and a composite Convertible personal.	o leased or r ig to persons ck are exemp	ented premi whose prind t. Report im and a table Column 3 Cost When	ises. Enter topical activity provements of Composition Control	te Useful Lives of the Use	ement cost in of the buying, see exempt) and pon various equal column 5 lared Value	any alteration column 3. The elling or mar rivately own lipment can Column 6 LEAVE
Report all leadditions, of schedule als facturing use structures, by found at www.  Column 1  Year	r improvements, adding value, so includes logs and other forese e of such property. Merchant's c illboards, or special taxed land w.revenue.wi.gov/report/p.html	made by a tenant to st products belonging manufacturing storm and a composite Convertible personal.	o leased or r ig to persons ck are exemp	ented premi whose prind t. Report im and a table Column 3 Cost When	ises. Enter topical activity provements of Composition Control	te Useful Lives of the Use	ement cost in of the buying, see exempt) and pon various equal column 5 lared Value	any alteration column 3. The elling or mar rivately own lipment can Column 6 LEAVE
Report all leadditions, or schedule als facturing usestructures, because at Year Acquired	r improvements, adding value, so includes logs and other forese e of such property. Merchant's c illboards, or special taxed land w.revenue.wi.gov/report/p.html	made by a tenant to st products belonging manufacturing storm and a composite Convertible personal.	o leased or r ig to persons ck are exemp	ented premi whose prind t. Report im and a table Column 3 Cost When	ises. Enter topical activity provements of Composition Control	he total improve is not related to on leased land (te Useful Lives of the Useful Lives	ement cost in of the buying, see exempt) and pon various equal column 5 lared Value anuary 1	any alteration column 3. The column 3. The column 3. The column 4 column 6 column 6 LEAVE BLANK
Report all leadditions, or schedule als acturing use structures, because at www. Column 1 Year Acquired  Total Use addition	r improvements, adding value, so includes logs and other forese of such property. Merchant's cuillboards, or special taxed land w.revenue.wi.gov/report/p.html  Colum	made by a tenant to the products belonging the manufacturing storage of th	o leased or r ig to persons ck are exemp	ented premi whose prind t. Report im and a table Column 3 Cost When	ises. Enter topical activity provements of Composition Control	he total improve is not related to on leased land (te Useful Lives of the Useful Lives	ement cost in of the buying, so exempt) and pon various equipon to the column 5 lared Value anuary 1	any alteration column 3. The column 3. The column 3. The column 4 column 6 column 6 LEAVE BLANK
Report all leadditions, or schedule als acturing use structures, bound at www. Column 1 Year Acquired  Total Use addition	r improvements, adding value, so includes logs and other forese of such property. Merchant's colliboards, or special taxed land w.revenue.wi.gov/report/p.html  Colum  Property De	made by a tenant to the products belonging the manufacturing storage of th	o leased or r g to persons ck are exemp rsion Factors	ented premi whose prind t. Report im and a table Column 3 Cost When	ises. Enter topical activity provements of Composition Control	he total improve is not related to on leased land (te Useful Lives of the Useful Lives	ement cost in of the buying, see exempt) and pon various equal column 5 lared Value anuary 1	any alteration column 3. The column 3. The column 3. The column 4 column 6 column 6 LEAVE BLANK
Report all lead additions, or schedule als facturing use structures, be found at www. Column 1 Year Acquired  Total  Jse addition Please provided the schedule als facturing use schedule als facturing use structures, be found at www. Column 1 Year Acquired	r improvements, adding value, so includes logs and other forest of such property. Merchant's control in the property of such property. Merchant's control in the property of such property of the property of	made by a tenant to st products belonging manufacturing storm. Composite Convertigers and 2 pescription	o leased or r g to persons ck are exemp rsion Factors	ented premi whose prind t. Report im and a table Column 3 Cost When Acquired	ises. Enter topical activity provements of Composition Control	he total improve is not related to on leased land (te Useful Lives of the Useful Lives	ement cost in of the buying, see exempt) and pon various equal column 5 lared Value anuary 1	any alteration column 3. The column 3. The column 3. The column 4 column 6 column 6 LEAVE BLANK

Other (describe)

## WISCONSIN DEPARTMENT OF REVENUE - BUREAU OF ASSESSMENT PRACTICES COMPOSITE CONVERSION FACTORS FOR FIXED ASSET VALUATION As of January 1, 2011

Suppressed factor table:

DATE OF ACQUISITION	PRICE INDEX	MONTHS OF DEPREC.	YRS. 2	3	4	5	6	7	8	9	10	11	12	13
(S)			MOS. 24	36	48	60	72	84	96	108	120	132	144	156
2010	100	6	0.605	0.750	0.012	0.050	0.075	0.002	0.006	0.017	0.005	0.022	0.020	0.042
2010	100		0.625	0.750	0.813	0.850	0.875	0.893	0.906	0.917	0.925	0.932	0.938	0.942
2009	100		0.156	0.375	0.508	0.595	0.656	0.702	0.736	0.764	0.786	0.805	0.820	0.834
2008	103			0.194	0.327	0.430	0.507	0.568	0.616	0.656	0.688	0.716	0.740	0.759
2007	105				0.208	0.307	0.387	0.455	0.510	0.557	0.596	0.630	0.659	0.685
2006	108					0.220	0.299	0.367	0.427	0.477	0.522	0.559	0.594	0.623
2005	110						0.229	0.294	0.353	0.405	0.451	0.493	0.529	0.561
2004 2003	113							0.237	0.295 0.240	0.347 0.289	0.394	0.437	0.476	0.511 0.451
	113								0.240		0.336	0.377	0.416	
2002 2001	113 113									0.241	0.285 0.242	0.325 0.281	0.364	0.399 0.354
											0.242		0.319	
2000	113											0.243	0.279	0.313
1999 1998	113 114												0.244	0.277 0.246
1997	114													0.240
1996	114													
1995	116													
1994	118													
1993	119													
1992	121													
1991	123													
1990	126													
1989	130													
1988	134													
1987	137													
1986	139													
1985	141													
1984	144													
1983	148													
1982	153													
1981	165													
1980	182													
1979	202													
1978	218													
1977	227													
1976	241	414												
1975	253	426												
1974	290	438												
1973	330	450												
1972	339	462												
1971	346													
1970	357	486												
1969	373	498												
1968	383													
1967	392													
POST LIFE	*	*	0.108	0.110	0.116	0.119	0.122	0.125	0.128	0.131	0.135	0.139	0.144	0.149

THE "POST-LIFE-PERIOD" LINE IS THE FACTORS ARITHMETIC AVERAGE AFTER THE ASSET LIFE.

## WISCONSIN DEPARTMENT OF REVENUE - BUREAU OF ASSESSMENT PRACTICES COMPOSITE CONVERSION FACTORS FOR FIXED ASSET VALUATION

As of January 1, 2011

DATE OF ACQUISITION	PRICE INDEX	MONTHS OF DEPREC.	YRS. 14	15	16	17	18	19	20	21	22	23	24	25
(S)	INDEX	DEI NEO.	MOS.168	180	192	204	216	228	240	252	264	276	288	300
2010	100	6	0.946	0.950	0.953	0.956	0.958	0.961	0.963	0.964	0.966	0.967	0.969	0.970
2009	100	18	0.845	0.855	0.864	0.872	0.878	0.885	0.890	0.895	0.900	0.904	0.908	0.912
2008	103	30	0.777	0.793	0.806	0.819	0.829	0.839	0.849	0.856	0.864	0.870	0.877	0.883
2007	105	42	0.708	0.728	0.744	0.761	0.775	0.789	0.800	0.811	0.821	0.830	0.838	0.846
2006	108	54	0.649	0.673	0.694	0.714	0.731	0.746	0.761	0.774	0.786	0.798	0.808	0.818
2005	110	66	0.591	0.617	0.641	0.662	0.682	0.701	0.717	0.733	0.747	0.759	0.772	0.783
2004	113	78	0.541	0.571	0.597	0.620	0.643	0.662	0.681	0.698	0.714	0.729	0.744	0.756
2003	113	90	0.484	0.513	0.541	0.566	0.589	0.610	0.631	0.649	0.666	0.681	0.697	0.711
2002	113	102	0.432	0.462	0.490	0.516	0.540	0.562	0.583	0.602	0.620	0.637	0.653	0.668
2001	113	114	0.385	0.416	0.444	0.470	0.495	0.518	0.539	0.559	0.579	0.596	0.612	0.628
2000	113	126	0.345	0.374	0.402	0.429	0.453	0.477	0.498	0.520	0.539	0.557	0.574	0.590
1999	113	138	0.307	0.337	0.365	0.391	0.416	0.440	0.461	0.483	0.502	0.521	0.538	0.555
1998	114	150	0.277	0.306	0.334	0.359	0.384	0.408	0.431	0.451	0.472	0.491	0.510	0.527
1997	114	162	0.247	0.275	0.302	0.328	0.352	0.376	0.398	0.420	0.440	0.459	0.478	0.495
1996	114	174		0.247	0.274	0.299	0.323	0.347	0.368	0.390	0.409	0.429	0.447	0.465
1995	116	186			0.253	0.277	0.302	0.325	0.347	0.368	0.389	0.408	0.427	0.444
1994	118	198				0.257	0.281	0.304	0.326	0.348	0.368	0.388	0.407	0.425
1993	119	210					0.259	0.282	0.305	0.326	0.346	0.365	0.384	0.403
1992	121	222						0.265	0.287	0.307	0.328	0.347	0.367	0.385
1991	123	234							0.269	0.290	0.310	0.331	0.349	0.368
1990	126	246								0.276	0.296	0.316	0.335	0.354
1989	130	258									0.285	0.306	0.325	0.345
1988	134	270										0.293	0.314	0.334
1987	137	282											0.301	0.321
1986	139	294												0.306
1985	141	306												
1984	144	318												
1983	148	330												
1982	153	342												
1981	165	354												
1980	182	366												
1979	202	378												
1978	218	390												
1977	227	402												
1976	241	414												
1975	253	426												
1974	290	438												
1973	330	450												
1972	339	462												
1971	346	474												
1970	357	486												
1969	373	498												
1968	383	510												
1967	392	522												
POST LIFE	*	*	0.156	0.166	0.178	0.193	0.212	0.231	0.251	0.265	0.274	0.285	0.297	0.311

THE "POST-LIFE-PERIOD" LINE IS THE FACTORS ARITHMETIC AVERAGE AFTER THE ASSET LIFE.

## WISCONSIN DEPARTMENT OF REVENUE - BUREAU OF ASSESSMENT PRACTICES COMPOSITE CONVERSION FACTORS FOR FIXED ASSET VALUATION As of January 1, 2011

DATE		MONTHS										
OF	PRICE	OF										
ACQUISITION	INDEX	DEPREC.	YRS. 26	27	28	29	30	31	32	33	34	35
(S)			MOS.312	324	336	348	360	372	384	396	408	420
2010	100	6	0.971	0.972	0.973	0.974	0.975	0.976	0.977	0.977	0.978	0.979
2009	100	18	0.915	0.918	0.921	0.924	0.926	0.929	0.931	0.933	0.935	0.937
2008	103	30	0.888	0.893	0.898	0.902	0.906	0.911	0.914	0.917	0.921	0.923
2007	105	42	0.854	0.860	0.866	0.873	0.878	0.883	0.888	0.893	0.897	0.901
2006	108	54	0.827	0.836	0.843	0.851	0.858	0.864	0.870	0.876	0.881	0.887
2005	110	66	0.794	0.804	0.813	0.822	0.829	0.837	0.845	0.851	0.858	0.865
2004	113	78	0.768	0.780	0.790	0.800	0.810	0.819	0.827	0.835	0.843	0.850
2003	113	90	0.724	0.737	0.748	0.759	0.770	0.780	0.789	0.798	0.806	0.814
2002	113	102	0.683	0.695	0.707	0.720	0.731	0.741	0.751	0.762	0.771	0.779
2001	113	114	0.643	0.657	0.670	0.683	0.694	0.705	0.716	0.727	0.737	0.746
2000	113	126	0.606	0.620	0.634	0.647	0.660	0.671	0.683	0.694	0.704	0.713
1999	113	138	0.571	0.585	0.600	0.614	0.627	0.638	0.651	0.662	0.672	0.683
1998	114	150	0.543	0.559	0.573	0.587	0.601	0.613	0.626	0.637	0.649	0.660
1997	114	162	0.512	0.527	0.543	0.556	0.571	0.584	0.596	0.609	0.620	0.632
1996	114	174	0.482	0.498	0.513	0.528	0.542	0.555	0.569	0.581	0.593	0.604
1995	116	186	0.462	0.478	0.494	0.509	0.524	0.538	0.551	0.564	0.577	0.588
1994	118	198	0.443	0.460	0.476	0.491	0.506	0.520	0.535	0.548	0.561	0.573
1993	119	210	0.421	0.438	0.455	0.470	0.486	0.500	0.514	0.527	0.540	0.553
1992	121	222	0.403	0.420	0.437	0.453	0.468	0.484	0.499	0.512	0.525	0.538
1991	123	234	0.386	0.403	0.421	0.437	0.453	0.467	0.482	0.497	0.510	0.524
1990	126	246	0.373	0.391	0.408	0.425	0.441	0.456	0.471	0.485	0.500	0.514
1989	130	258	0.363	0.381	0.398	0.415	0.432	0.447	0.463	0.478	0.493	0.507
1988	134	270	0.352	0.370	0.389	0.406	0.422	0.440	0.456	0.470	0.485	0.500
1987	137	282	0.340	0.358	0.375	0.393	0.411	0.427	0.444	0.459	0.474	0.489
1986	139	294	0.324	0.343	0.361	0.378	0.396	0.413	0.430	0.445	0.460	0.475
1985	141	306	0.310	0.329	0.347	0.364	0.381	0.398	0.415	0.430	0.447	0.461
1984	144	318		0.317	0.336	0.353	0.370	0.387	0.403	0.420	0.436	0.451
1983	148	330			0.326	0.343	0.361	0.379	0.395	0.411	0.428	0.444
1982	153	342				0.337	0.355	0.372	0.390	0.407	0.422	0.439
1981	165	354					0.363	0.383	0.401	0.419	0.436	0.454
1980	182	366						0.400	0.420	0.440	0.460	0.479
1979	202	378							0.444	0.467	0.487	0.509
1978	218	390								0.482	0.504	0.523
1977	227	402									0.502	0.524
1976	241	414										0.533
1975	253	426										
1974	290	438										
1973	330	450										
1972	339	462										
1971	346	474 496										
1970	357	486										
1969	373 383	498 510										
1968 1967	392	510 522										
POST LIFE	* 392	522 *	0.327	0.347	0.370	0.399	0.430	0.463	0.495	0.528	0.563	0.599
FUST LIFE			0.327	0.347	0.370	0.399	0.430	0.403	0.495	0.526	0.303	0.599

THE "POST-LIFE-PERIOD" LINE IS THE FACTORS ARITHMETIC AVERAGE AFTER THE ASSET LIFE.

# Composite Useful Lives Recommended for Use on Equipment Used by Retailers, Wholesalers, and Service Organizations-Alphabetic Listing

SIC Code		nated Life In Years)	SIC Code	Estimated Life (In Years)
8931	Accounting		7216	Cleaners - Dry10
5161	Adhesives		5161	Cleaning Compounds10
5199, 7312	Advertising	10	5136, 5611	Clothing, Mens10
5083	Agricultural Equipment	10	5137, 5611	Clothing, Womens10
5075, 5722, 7623	Air Conditioning	10	8699	Clubs10
5088	Air Craft	10	5052, 5982	Coal10
5931, 7699	Antiques	10	5999	Coin & Stamp Dealers10
5064, 5722	Appliances		7321	Collection Agency10
6531, 7399	Appraisal Service		7333	Commercial Artist
8911	Architects		7372	Computer Software (prepackaged) 4
5999	Art Dealers		3571	Computers
7333	Artist-Commercial		5145, 5441	Confectioners
8111	Attorneys	10	5039	Construction Materials
7399	Auctioneer		7392 5093	Consulting Engineers
7531	Auto Body Shop		3093	Containers: Garbage15
7542	Auto Wash		5093	Tanks
5012, 5511	Automobile Dealer		5093	Cylinders
5013, 5531	Automobile Parts		5039, 5211	Contracting Material
5462, 5149	Bakers		5057, 5211	Contractors:
7241	Barber		1731	Electrical
5085	Bearings	10	1711	Heating10
5122, 5999 7231	Beauty Aids	10	1711	Plumbing10
5921	Beauty Shop		1711	Construction10
5149	Beer		8059	Convalescent Homes
5149	Beverage (Alaskal & Nam)		5044,5081, 7399	Copiers 6
5041, 7699	Beverages (Alcohol & Non)		5122, 5999	Cosmetics
7932	Bicycle Shop Billiard Parlor	10	6143, 7321	Credit Unions
7021	Boarding House		5023, 5714	Curtains
7999	Boats		5812	Custard, Frozen
7531	Body Shop		7911 7911	Dance Halls
5199, 5942	Book Stores		7374	Dance Schools 10 Data Processing (Electronic) 6
8931	Bookkeeping		7379	Data Processing (Electronic)
5941	Bowling Equipment	10	7399	Decorators 10
4832	Broadcasting, Radio		7399	Delivery
4833	Broadcasting, Television	10	8072	Dental Laboratories 10
5039, 5211	Building Materials	10	8021	Dentists
5999 <sup>°</sup>	Burial Monument	10	5311	Department Store10
5081, 7629	Business Machines	10	5399	Discount Store
5043, 5946, 7699	Cameras	10	7399	Draftsmen10
5012, 5511	Car Dealers	10	5023, 5714	Drapery10
5013, 5531	Car Parts		5621, 7299	Dressmakers
7542	Car Wash		5912	Drug Store
1751	Carpenters		7216	Dry Cleaners 10
7217	Carpet Cleaners	10	3469	Dumpsters
5023, 5713	Carpeting	10	8299	Education & Supplies
4712	Cartage		1731	Electrical Appliance
5812	Catering Service	10	7993	Electronic Amusement Games
5039, 5211	Cement		3571	Electronic Computers
5999	Cemetery Monuments		5065, 7399	Electronics 10
5161	Chemicals	IU	7361	Employment Agency10
7699 8041	Chimney Repair		7392	Engineering Consulting10
8041	Christian Saignes	10	5084	Engines
8049	Christian Science	10	5999	Engraving10
5096	Practitioner		7922	Entertaining10
5086 5993	Church Goods		7342	Exterminators
7217	CigarettesCleaners - Carpet	10 10	3661	Facsimile Equipment 6
, 41 /	Ciounois Carpet	10	5153	Feed & Grain 10

SIC Code	Estimated Lif (In Years		SIC Code	Estimated L (In Yea	
5211	Fence		5086, 5122, 5912	Medical Supplies & Aids	
5541	Filling Stations 1	0	5134, 5621	Millinery	.10
7392	Financial Management 1	0	5999	Monument Burial	.10
5147, 5423	Fish & Meat 1	0	7261	Mortuary	
5023, 5713	Floor Covering	0	7011 5063	Motel	
5199, 5992	Florists		4712	Motors Moving	
5141, 5411	Food		5733	Music Store, Teaching &	.10
8011 5084	Foot Doctors		3733	Instruments	.10
5148, 5431	Fruit & Vegetable Markets 1		5199, 5994	Newspapers	
5982	Fuel 1		0181, 5261	Nursery - Plants	.10
5075, 7699	Furnace 1		8351	Nursery - Day-(Children)	.10
7021	Furnished Apt 1	0	8051	Nursing Home	.10
	Furniture 1		5081, 7629	Office Equipment	.10
5137, 5681	Furs1		8042	Optometrist	.10
5541	Gas Stations		8031 7312	Osteopath Outdoor Advertising Structures	10
5199, 5947 5039, 5231, 5719	Gift Stores 1 Glass 1		3663	Pagers (one-way)	6
7999	Golf Driving Range 1		1721	Painter	
5153	Grain		5198, 5231	Paints & Varnish	
0181	Green House1		5111	Paper Products	.10
5141, 5411	Grocers 1		5931	Pawn Shops	.10
5941, 7997	Gymnasiums 1		5963	Peddlers	.10
7997	Halls 1		5999	Pet Shop, Hospital Vet &	10
5812	Hamburger Stand		5912	Supplies Pharmacies	
5251 7299	Hardware 1 Health Studios & Appliances 1		5064, 5732	Phonographs	
1711	Heating Contractor 1		5044,5081, 7399	Photocopy Machines	
	Hobby Shop	0	7221	Photographers	.10
5023, 5719	Hobby Shop	Ŏ	8011	Physician	.10
7011	Hotel1	0	5039	Plaster Products	.10
5064, 5722	Household Appliance 1	0	5161	Plastics	
5021, 5719	Household Goods	0	5074	Plumbing & Heating	.10
5962	Ice-Vending		5145, 5441 5081	Popcorn	10
5143, 5451, 5812 5084	Ice Cream		5145	Potato Chips	10
5039, 5211	Insulation 1	0	7372	Prepackaged Computer Software	. 4
6411	Insurance 1		8049	Psychologist	.10
7399	Interior Decorators 1		7312	Public Relations	.10
7349	Janitorial Service	0	5064, 5732	Radio, Records & TV	.10
	Jewelry 1		6531	Real Estate	
0752	Kennels1		5732 7997	RecordsRecreation Hall	.10
5023, 5719	Lamps			Refrigeration	
0782 7215	Laundromat-Coin Operated		5086	Religious Articles	
8231	Law Libraries 1		5931	Resale Shop	.10
8111	Lawyers		7391	Research Laboratories	
	Leather1		5812	Restaurant	
8111	Legal Reporting1	0	5081	Restaurant Supplies	
5063, 5719	Lighting1	0	7999 5211	Roller Skating	
5023, 5719	Linen Supplies 1		5211 7021	Roofing	.10
5023, 5713	Linoleum		5085	Rooming Houses	10
5182, 5921 6146	Liquor 1 Loan Companies 1	0	7217	Rug Cleaner	
7699	Locksmith 1		5963	Salesman	
5172	Lubricant & Equipment 1	0	7399	Salvage	
5031, 5211	Lumber		6122	Savings & Loan Associations	.10
5084	Machine Parts	0	7699	Saws - Sharpening	.10
5199, 5994	Magazines	0	5093	Scrap Metal	
7399	Mailing Service	0	7299 5021	Seamstress	
7349	Maintenance Service		5931 5541	Second Hand Store Service Station	.1U 10
7392 1741	Management 1		4952	Sewer Cleaner	10
7299	Masseurs 1		7699	Sharpening - Saws, Etc	.10
5147, 5423	Meat		5661	Shoes	
7531	Mechanic 1		1751, 5031	Siding	.10
8011	Medical Specialist 1		5099, 7312	Signs	.10
	=				

SIC Code	Estimated l (In Yea	
5122	Soap	
5149	Soda Water	. 1
5041, 5941	Sporting Goods	. 1
5999	Stamp Dealers	. 1
5052	Steel & Steel Products	. 1
7339	Stenographic	
6211	Stocks	
4225	Storage	
7922	Studios	
5411	Super Market	. 1
8911	Surveyor	. 1
7299	Tailors	
5813	Tavern	
5081	Tavern Supplies	
3661	Telephone Apparatus	
5064, 5732	Television	
7992	Theater Supplies	. 1
	Theater Supplies	
7992 5030	Theater	
5039	Tile	
5159, 5993	Tobacco	
5072, 5251	Tools (Hand)	
5042, 5945	Toys	. ]
4712	Transportation	. 1
4722	Travel Agency	. 1
5012, 5511	Truck Dealer	1
5013, 5541	Truck Parts	
5948	Trunk & Luggage	
7261	Undertaking Parlors	
5714	Undertaking Failors	. 1
	Upholstery Shop	. 1
5331	Variety Store	
5231	Varnish	
5431	Vegetable Market	. 1
7993	Vending - Mechanical	
	Amusement	. 1
0741	Veterinarian	. 1
7993	Videotapes	
4225	Warehouse	
5074, 7399	Water Softeners	
7692	Welding	
7692 7692	Welding Tanks	. 1
7692 5699	Wige	. J
	Wigs	. I
7341	Window Washers	
5182, 5921	Wine	
5031	Wood Products	
1751	Wood Workers	. 1
5112	Wrapping	- 1

# **DATA COLLECTION AND REPORTING**

The organization and accuracy of assessment records determine the effectiveness of the assessment function. If assessment records are incomplete, inaccurate, or nonexistent, even the best appraisal techniques and procedures will not produce equitable assessments. Assessment records should be kept and organized in a way that facilitates the following activities:

- 1. Gathering, analyzing, and verifying information
- 2. Measuring and listing real property
- 3. Updating real and personal property attributes
- 4. Completion of forms in the field and office
- 5. Valuation and assessment processes
- 6. Statistical analysis
- 7. Completion and delivery of forms to the Supervisor of Equalization office and the Department
- 8. Presenting evidence to a taxpayer or Board of Review

The one-person office (part-time assessor) and the large multi-staff office share common problems with forms management. Some of these problems are the following:

- 1. Data discovery
- 2. Taxpayer compliance
- 3. File updates
- 4. Procedures for filing
- 5. Type of storage
- 6. Data transfer from old forms to new
- 7. Delays in producing forms. (For example, computer downtime)

The two different types of assessment offices also have unique problems. Some of these are the following:

# **One-Person (Part-time)**

# **Large Multi-Staff Office**

<del></del>	
Variety of job responsibilities	Difficult to keep pace with large volume of available data
Limited time available to spend on the job	Additional indexing and filing problems due to large data volume
Assessor turnover	Large number of staff working with files require a uniform system of record keeping and additional internal control forms
nevt	Lack of continuity in record system from one assessor to the

пехі

The Department of Revenue prescribes forms and records for the assessment and collection of general property taxes (see s. 70.09(3), Stats.). The majority of these forms can be found on the Department of Revenue website. The address is: <a href="http://www.revenue.wi.gov/forms/govasr/spflist.html">http://www.revenue.wi.gov/forms/govasr/spflist.html</a>

The real property record cards, personal property forms, assessment roll, and other supplementary forms are used to record property information. The assessor can then use the information when making assessments or when presenting evidence before the Board of Review. Those forms prescribed by the Department of Revenue, under authority of s. 70.09(3), Stats., contain important and specific elements that must be utilized by all taxation districts. If a municipality or county has reason to use a form which differs from that prescribed by the Department, they must contact the Department for approval to use an alternate form (s. 70.09(3), Stats.). The

17-1 Revised 12/10

Department reviews alternate forms to ensure they contain the necessary and prescribed information; are in a similar format to the prescribed form; ; and that they meet statutory and departmental standards. An assessment office may not use any locally generated form until it has been approved by the Department of Revenue. Requests for form approval should be sent to:

Wisconsin Department of Revenue Bureau of Assessment Practices, M/S 6-97 P.O. Box 8971 Madison, Wisconsin 53708-8971

# ASSESSMENT FORMS AND RECORDS BACKGROUND

Prior to 1965, annual and triennial field books were prescribed by the Department of Revenue. From 1965 to 1971, the annual field books were replaced by a record system which consisted of loose-leaf real estate appraisal cards, aerial photographs, and base maps of each government section. The loose-leaf arrangement allowed each district to store these records in ring binders or in file cabinets. The record system consisted of the appraisal cards and basic maps regardless of whether they were actually kept in a binder or in file cabinets. Many districts preferred to use hard covered ring binders, but districts with a great number of individual parcels found it cumbersome and preferred to store the maps and cards in a cabinet.

This record system was permanent and had the advantage of universal application in both large and small districts and in those counties describing lands by 40 acres (government description) or by combined descriptions. Annual changes were required only where property descriptions were split by sale or where other changes occurred.

The present assessment records and forms are built upon and expand the previous forms. The current records have been designed to provide the maximum amount of information and uniformity.

The assessor should contact the county clerk to obtain any of the forms illustrated. Help in filling out the forms can be obtained by contacting the local Supervisor of Equalization office. The addresses and phone numbers for the district offices can be found in the appendix.

# RETENTION OF ASSESSMENT RECORDS

An elected assessor may be the legal custodian of the assessor's office and is responsible for safely keeping all property and records associated with the office. Upon either expiration of the assessor's term of office, or whenever the office becomes vacant, the assessor must turn over all property and records in the assessor's custody to the municipality. This would include all forms (both paper and electronic) including property record cards. The assessor must always remember that all property and records belong to the municipality, and the assessor is the custodian or caretaker of this property.

A contract assessor is *not* the legal custodian of municipal records. All records received by the assessor during the term of the contract, including forms, notes, sketches, maps, photos, and electronic data, must be turned over to the municipality at the end of the contract term. If a contract assessor converts paper records to electronic form, the original paper record should not be destroyed but should be returned to the municipality.

When an assessor leaves the district, a paper copy of the assessor's records must be provided to the municipality and the subsequent assessor. In addition, all electronically captured data must be made available to the municipality, and to the subsequent assessor, in electronic format along with the definitions for all fields on the file. Suitable electronic formats might be comma delimited text or XML.

For municipalities that have entered into an agreement with the State Public Records Board, the Board has published the *Wisconsin Municipal Records Manual* which establishes minimum record retention times. For all other municipalities, s. 19.21, Stats., provides that a public record must be kept for a minimum of 7 years. Exceptions to the 7 year minimum are:

- No assessment roll containing forest crop acreage may be destroyed without prior approval of the Secretary of Revenue.
- Real Estate Transfer Returns need only be retained for five years.
- A public record as defined in s. 19.32, Stats., "includes but is not limited to, handwritten, typed or printed pages, maps, charts, photographs, films, recordings, tapes (including computer tapes) and computer printouts." A public record does not include drafts, notes, preliminary computations, and like material.

As custodian of the public records of the assessor's office, the assessor and/or clerk is responsible for making these records available to the public under the "open records" law. For further information on the impact of the open records law on the assessor's office, refer to Section 21.1 of this Manual.

# REAL PROPERTY DATA COLLECTION

Building permits, plat books, public contact, information collection forms, cost manuals, real estate transfer returns, property inspections, soil surveys, and aerial photographs are some of the sources available to the assessor for acquiring the data needed to locate, identify, analyze, and value a property. Once collected, the data must be recorded and maintained in a consistent manner in order to serve as the official record of characteristics for that particular parcel.

# PROPERTY RECORD CARDS

Each assessor must maintain a separate property record card(PA-500) for each parcel of agricultural, residential, commercial, and manufacturing property. Property record cards (PRC) are four-page, folder type cards that can be kept in a ring binder or a file cabinet, and are designed to be used for every parcel of real estate throughout the state.

If there are two houses on a parcel, the second house is priced on a two-sided supplementary insert form (PA-501). Agricultural outbuildings can be priced on the "Other Building Improvements" section of the property record card or they can be priced on another supplementary insert form, the agricultural work card (PA-703). Detailed instructions for completing each field on the property record card can be found in Volume II of the Wisconsin Property Assessment Manual.

# **ELECTRONIC PARCEL DATA**

The department requires that municipalities collect and maintain parcel data electronically by 2013. The assessor must have the agreement of the governing body to maintain automated property record cards and must ensure that the data is stored in a format that meets department requirements for transferability.

The department requires that all electronic parcel data, including that maintained on the property record card (PA-500), be capable of being transmitted in a form that allows individual data fields to be identified and analyzed electronically using standard data processing software. Examples of electronic formats that meet department requirements include comma delimited text files, non-proprietary database files such as MS-Access, and other

17-3

common data protocols for generalized software. Unacceptable electronic formats are those that cannot be read except by customized or proprietary software. Note that PDF files and word processing documents do not meet department requirements because individual fields and their contents cannot be identified and analyzed electronically.

All automated data must be turned over to the governing body when the assessor's term ends. In addition, the assessor may be required to provide electronic parcel data to the municipality's new assessor, and at various times, to other municipal departments and the Department of Revenue.

Maintaining electronic property record cards does not relinquish the assessor from the responsibility of providing the governing body and the succeeding assessor with a paper copy of each property record card. In addition, if a contract assessor converts paper property record cards to electronic format, the original PRC must be returned to the municipality.

## PROPERTY CHARACTERISTICS & ATTRIBUTES

The property record card (PA-500) is the vehicle for collecting property characteristics related to land and improvements, regardless of the property classification. For example, the card allows the assessor to record rental income and expense data for commercial property, acreage enrolled in special forestry programs, the bedroom/bath count for residential properties, and the quality/grade of agricultural land. These data elements are a mere fraction of the number of property characteristics that can be recorded on the property record card. Accurate property record cards are the basis for valuation and, as such, must be as accurate and complete as possible.

While paper property record cards will likely exist for a long time to come, the future of assessment requires that parcel data be converted to digital format. Digital parcel data is ultimately the most efficient and cost effective means of providing reliable, consistent property assessments. The Department of Revenue has begun defining what parcel characteristics will be captured digitally and the format in which data will be stored in order to enhance uniformity within and across municipalities, and to maximize the utility of the information being collected.

The Department has defined fifteen data elements that provide basic property information needed to analyze sales. Beginning July 2010, assessors will be required to submit this information to the department electronically for all sales.

# **REAL ESTATE TRANSFER RETURN**

Section 77.22(1), Stats., requires that the grantee or an authorized agent shall file a real estate transfer return (PE-500) and record the document with the county Register of Deeds Office. Real Estate Transfer Returns are confidential under Section 77.265 Stats. The form for collecting this information is divided into ten parts.

Parts 1 and 2	names, addresses and social security numbers of the grantor and grantee indication of relationship (blood or marriage) between grantee and grantor.
Part 3	energy issues: whether the property is subject to rental weatherization standards

Part 3	energy issues; whether the property is subject to rental weatherization standards administered by
	the Wisconsin Commerce Department.

n.
)1

Part 6 Sales transfer information.

Part 7	Computation of the transfer fee or if no fee due, the computation of the transfer exemption number.
Part 8	Type of financing (if any) related to purchase.
Part 9	Signatures and telephone numbers of the grantor and grantee or their agent, and the date.
Part 10	Classification and assessment information completed by the appropriate county official

Understanding and analyzing the real estate transfer return is extremely important. It is the key information source in the sales comparison approach and it is used in establishing the assessor's level of assessment and the municipality's full value. The assessor should contact the supervisor of equalization to set up a schedule for receiving these forms.

The form was extensively revised and became a scannable document in 1998. In 2008, counties began submitting this information to DOR electronically where it is being collected to serve as a centralized Wisconsin sales database. Assessors review each sale and identify those suitable for use in comparable sales analysis and those suitable for use in sales/ratio analysis (refer to instructions for the automated Property Assessment Data (PAD) system at DOR's website. https://www2.revenue.wi.gov/RETRWebApp/application

# PROPERTY TAX EXEMPTION REQUEST

The Property Tax Exemption Request Form (PR-230) is a form used by individuals and organizations requesting an exemption from property taxes for real property under s. 70.11, Wisconsin Statutes. This completed form and additional supporting information is submitted to the local taxation district assessor by March 1 for determination of the property tax status.

# PROPERTY OWNER'S TAX EXEMPTION REPORT

Owners of property exempt under s. 70.11, Stats., are required to file a Tax Exemption Report form with the municipal clerk by March 31 of each even-numbered year. There are two versions of this form. The PC-220 is used for single exempt parcels. The PC-220A is to be used for multiple parcels.

The Taxation District Exemption Summary Report, PC-226 must be filed with the Department of Revenue by July 1 of each even-numbered year by the municipal clerk. This form is used to summarize the Taxation District Exemption Reports and the Multi-Parcel Tax Exemption Reports.

# **UNRELATED BUSINESS INCOME REPORT**

This form (PC-227) must be filed with the municipal clerk by March 15 by owners of property exempt under s. 70.11, Stats., that was used in the previous year in a trade or business for which the owner was subject to taxation under Sections 511 or 515 of the Internal Revenue Code.

# REQUEST FOR EXEMPTION OF RENEWABLE ENERGY SYSTEM

To receive an exemption for a renewable energy system, this form (PR-303) must be completed by the taxpayer and submitted to the assessor. To qualify for exemption for the current year, this form must be filed with the assessor by March 1.

# MANUFACTURED & MOBILE HOME VALUATION WORKSHEET

This form (PA-117) is designed for use in listing and valuing manufactured & mobile homes. The front of the form is used for data collection and includes an area for a sketch of the manufactured or mobile home as well as a valuation summary, listing the indicated value by the cost approach, the market approach, and the final value estimate. The back of the form is used for valuation computations using the cost and market approaches to value.

# MANUFACTURED & MOBILE HOME STATEMENT OF MONTHLY MUNICIPAL PERMIT FEE

This form (PA-118) is used for the computation of the monthly parking permit fee in municipalities with a mobile home ordinance under s. 66.0435, stats. Section A is completed by the community operator with the assistance of the manufactured or mobile home owner and contains a description of the manufactured or mobile home. The assessor records the market value of the manufactured or mobile home as computed on the manufactured & mobile home valuation worksheet (PA-117) in Section B. Section C shows how to compute the monthly municipal permit fee and is completed by the local clerk.

# **REAL PROPERTY REPORTING**

# **NOTICE OF ASSESSMENT**

This document (PR-301A, B, C, D) must be sent out by the assessor if the valuation of any taxable real property changed from the valuation placed on it from the previous year.

The form provides space for indicating the reason for the valuation change, the parcel number, the legal description, the Open Book and Board of Review dates and times, and a phone number that can be used to obtain additional information.

#### REAL ESTATE ASSESSMENT ROLL

A completed assessment roll is the final product of many hours of the assessor's work. When the assessor signs the affidavit and attaches it to the assessment roll, the roll becomes the only official assessment record required by statute. The assessment roll is designed so the seven classes of real estate can be listed separately with respect to ownership, legal description, school district, number of acres, and assessed value of the land and improvements. In addition, columns for such special categories as forest crop, woodland tax, managed forest land, and all exempt land are also provided in order that all lands can be accounted for, thus minimizing the possibility of omitted property.

The number of parcels in each property class is becoming increasingly important for statistical purposes such as estimating the cost of hiring expert help. The assessment roll maintains an area for recording the number of land and improvement parcels on each page of the roll. The page by page summary of the assessment roll on the special summary sheets permits an accurate totaling of the roll with respect to parcel count, number of acres, assessed value, and other columns.

# **MUNICIPAL ASSESSMENT REPORT**

The Municipal Assessment Report (MAR) (PA-100) is one of the official documents the local assessor is required to file with the district Supervisor of Equalization. The MAR contains detailed information relative to changes to general property in the municipality for the current year. The due date has been established per s. 73.03(5) as the second Monday in May every year. Municipal Assessment Report information is considered for the current year's equalized value if submitted prior to the second Monday in June. An estimated report is acceptable by the second Monday in June if assessments have not been finalized; however, the assessor is required to submit a final report when assessments are completed. The current version of the MAR form is to be used for final submission of the report as well as estimated reports. In early December the Department will send a notification letter to the municipality if final submission of the final report has not been made. Failure to file an MAR may result in review of the assessor's certification. If you have questions regarding the completion of these forms, please contact your Equalization District Office.

The report is divided into three primary sections:

- 1) General Information
- 2) Real Estate Information
- 3) Personal Property Information

The general information section is designed to inform the Department of Revenue (DOR) about overall changes to the district for the year. The front page of the MAR must be completed in its entirety. Areas of most importance to the DOR are the % the assessor is using to ratio their new construction and personal property and the acre breakdown for the classes and subclasses of land in the municipality. The assessor should keep totals of his or her acre base on an annual basis. These acre totals are used by the DOR to adjust the equalized value acre base. If the acre base is not listed the municipality may have section 70.05 compliance issues and the municipality may be allocated more equalized value than what it should be. The assessor should make sure to list in the area provided any improvement value from column 8 that is due to decreased utility (not property destroyed or removed). The levy limits law takes new construction as reported by the assessor and decreases this amount by buildings destroyed or removed. If the assessor does not explain reduced utility and other adjustments listed in column 8, the municipality will not receive the levy increase it is warranted. The assessor must make sure the MAR is signed and dated. It is in the assessor's best interest to review new construction totals with another municipal official prior to sending the report to the DOR. List the municipal official's name and title in the space provided. If the assessor sends an electronic version of the MAR to the equalization district office an electronic signature is acceptable. An electronically filed report in the Department's specified format and emailed as an attachment to the district equalization office's generic e-mail address is acceptable.

The real estate portion of the form is a summary of all real estate changes that have taken place in the year. It is basically a balance sheet. It starts with the total assessments for each class of property from last years final Statement of Assessments. Any current year's changes in assessed value are added to or subtracted from last year's assessment. The ending column is for the current year's assessment roll totals.

The personal property section of the final report is the summary of personal property accounts and assessed values in the municipality. This would include items numbered 9 through 13. The individual items of personal property should be totaled and posted to the Personal Property Summary area on the back of the MAR. The values listed on the back of the MAR are the municipal assessed values as listed in the assessment roll. Again, the assessor must indicate on the front of the report the ratio used when converting the true cash value of the personal property to the overall level of assessment of all other property in the district. NOTE: Computers, software and related equipment are exempt and should not be included in this value.

The "No. Accts." (Number of Accounts) section in the personal property summary is very similar to the parcel counts used for real estate. It is the total number of separate entries per line (accounts) an individual may have of each class of personal property. For example, if a company were assessed in a particular year for "Machinery, Tools, and Patterns and Furniture Fixtures and Equipment", the company would have two accounts or entries on its line in the personal property roll.

All the accounts for a particular class of personal property are totaled and posted to the final report. When each item total account is added, it should equal the total of all the individual accounts.

It is important the reports be filled out completely and that they are sent to the appropriate district office in a timely manner. This will ensure the municipality's equalized value is updated correctly.

17-7

The completed TID Assessment Reports are due on the second Monday in June per Section.66.1105(6)(a) Wis. Stats. A separate TID Assessment Report is required for each TID which, in addition, must be reported separately for each county, school district, and special district. The current TID Assessment Report or exact replica is required for estimating or final submission. If an estimate is filed, then a final submission is expected when assessments are finalized. When no TID Assessment Report is filed by the due date, DOR will develop the current TID value as follows:

- The TID real estate value from last year is utilized.
- No economics are applied.
- No personal property (locally assessed) is included.
- Manufacturing changes are applied for real and personal property

Value changes are reported on the PA100T for TID parcels only. TID value changes occurring in an overlapped portion are to be reported in the TID that overlaps the older TID because the overlapped portion is frozen.

# **SECTION 70.43 CORRECTION OF ERRORS BY ASSESSORS**

A section of the assessment roll is designated to record the correction of palpable assessment errors made on the previous year's roll and to correct the taxes collected based on those improper assessments. Palpable errors are listed in s. 74.33(1), Stats., and described in Correction of Palpable Errors section in Chapter 5. Valuation errors are not palpable errors and can not be corrected under this section. Property owners have the responsibility to check the assessment on their properties and appeal to that year's Board of Review any assessments with which they disagree. The assessor can not go back a year under the guise of s. 70.43 to "correct" valuation errors made on last year's assessment roll. Only the palpable errors listed in s. 74.33(1) are correctable under section 70.43.

# NOTICE OF CHANGE TO REPORTED EXEMPT COMPUTERS

The assessor sends form (PR-307) to property owners' when there are changes in Schedule D-1 of the Personal Property Statement from what was submitted. The appeal procedures are outlined on page 2.

# PERSONAL PROPERTY FORMS AND RECORD SYSTEMS

Locating, identifying, and valuing personal property can be difficult. Personal property valuation procedures have been discussed in Chapter 15. As described in that chapter, the assessor must be aware of who owns personal property, where it is kept, and what its current cash value is. The assessor can keep track of personal property cash values by attending auctions and checking private sales. There is also a set of forms which the assessor can use to help determine personal property value.

# **INCOME AND EXPENSES QUESTIONNAIRE**

The collection of income and expenses is collected on form PR-323. Property owners are required to provide the assessor with this information under Section 70.47(7)(af).

# STATEMENT OF PERSONAL PROPERTY

The personal property collection form is the statement of personal property (PA-003). This form combines the information previously contained on the merchants' professions' statement of property (obsolete) and the fixed asset schedule. **NOTE:** Beginning in 1999 computers, software and related equipment must be reported, but are exempt from personal property taxes.

17-8

# **FIXED ASSET SCHEDULE**

The fixed asset schedule (PE-106) has been developed to accommodate larger firms who have purchased many assets over the years. The schedule provides space for reporting the original costs of assets by year of acquisition for the past twenty years, additions or deletions during the past year, and net original costs. The conversion factors are not preprinted on this form. Instead, there are blank spaces where the assessor enters the appropriate factors. Space is also provided for the market value calculations by the assessor.

# **OCCUPATIONAL TAX FORMS**

There are four occupational tax forms which are filled out by the owner, agent, bailee, or consignee and returned to the assessor by February 1 every year. The forms are for grain, coal, and petroleum. Failure to file these forms or falsifying the information can result in fine not exceeding \$1,000.

#### NOTICE OF PERSONAL PROPERTY ASSESSMENT

This form (PR-299) is sent out by the assessor to notify taxpayers of their personal property assessments. The form provides space for indicating whether the assessment is on a new account or is a doomage assessment, the municipality, location of the personal property, total assessed value, board of review date, and the assessor's telephone number.

#### MISCELLANEOUS FORMS

The assessor must be familiar with the following forms.

#### **BOARD OF REVIEW MEMBER TRAINING AFFIDAVIT**

This affidavit (PA-107) must be electronically filed each year with the Department of Revenue prior to Board of Review under Section 70.46(4).

# **OBJECTION FORM FOR REAL AND PERSONAL PROPERTY ASSESSMENT**

Taxpayers who wish to appeal their assessments are required to complete a written objection form which is filed with the Board of Review clerk prior to appearing before the Board.

The Objection Form for Real Property Assessment (PA-115A) provides space for the assessment, legal description, opinion of value, pertinent property information, and owner's or agent's name, address, and signature.

The Objection Form for Personal Property Assessment (PA-115B) provides space for the assessment, opinion of value, and owner's or agent's name, address, and signature.

# SUMMARY OF BOARD OF REVIEW PROCEEDINGS

This summary (PA-800) is prepared by the Board of Review clerk after the Board has completed all of its determinations. The summary provides space for the taxpayer's name, property description or designation, amount of assessment that the taxpayer objected to, names of any witnesses, and the Board's determination. Once completed, this summary is filed with the Board of Review proceedings.

# NOTICE OF BOARD OF REVIEW DETERMINATION

This notice (PR-302) is sent from the Board of Review to the objector or the agent thereof. This form indicates the amount of the assessment as finalized by the Board of Review and an explanation of the taxpayer's further appeal rights and procedures.

# STATEMENT OF ASSESSMENTS

This form (PA-521) is filled out by the clerk and sent to the Supervisor of Equalization on or before the 2nd Monday in June. This form reflects the aggregate assessed value of all personal and real property in the municipality and reflects any changes made at the Board of Review.

# **USE VALUE CONVERSION CHARGE CALCULATION WORKSHEET**

The Bureau of Equalization developed a worksheet to assist in calculating the conversion charge prior to 2003. The worksheet is available on the department's website. County treasurers are responsible for collecting the charge.

# AGRICULTURAL LAND CONVERSION CHARGE

This form PR-298 should be sent with the Notice of Assessment when lands formerly classified as agricultural have been converted to another use. The intention of the form is to notify property owners of the potential land conversion charge.

# FORM INDEX

Form Number Subject Title		Purpose	Who Completes	Who to Send to		
PA-003 Personal Property	Statement of Personal Property	Lists & summarizes all personal property items by an individual property owner includes property schedules.	Property Owner/ Agent	Local Assessor		
PA-005 Occupational Tax	Operators of Grain Elevators & Warehouses	One of the four occupational tax forms which are filled out by the owner, agent, bailee, or consignee every year.	Property Owner/ Agent	Local Assessor		
PA-006 Occupational Tax	Operators of Coal Docks	One of the four occupational tax forms which are filled out by the owner, agent, bailee, or consignee every year.	Property Owner/ Agent	Local Assessor		
PA-014 Occupational	Petroleum Products	One of the four occupational tax forms which are filled out by the owner, agent, bailee, or consignee every year.	Property Owner/ Agent	Local Assessor		
PA-016 Cable TV  Personal Property		Report of personal property associated with Cable TV systems.	Property Owner/ Agent	Local Assessor		
PA-100 Assessed Value	Municipal Assessment Report	Notifies the Supervisor of Equalization of the assessor's assessed values by class.	Local Assessor	District Supervisor of Equalization		
PA-107 Appeal	Training Affidavit	Verifies that members of the local Board of Review have attended training. Must be filed electronically <a href="https://ww2.revenue.wi.gov/GenericFile/application">https://ww2.revenue.wi.gov/GenericFile/application</a>	Local Clerk	Electronically submitted to the Bureau of Assessment Practices		
PA-115A Appeal	Objection Form for Real Property Assessment	Written objection form to appeal their assessments to the Board of Review prior to appearing before the Board.	Property Owner/ Agent	Local Clerk		
PA-115B Appeal	Objection Form for Personal Property Assessment	Written objection form to appeal their assessments to the Board of Review prior to appearing before the Board.	Property Owner/ Agent	Local Clerk		
PA-117  Manufactured & Mobile Home	Manufactured & Mobile Home Valuation Worksheet	Lists and values manufactured & mobile homes by the cost approach and the market approach including the final value estimate, a sketch of the mobile home, and other data.	Local Assessor	Local Clerk		
PA-118  Manufactured & Mobile Home	Monthly Municipal Permit Fee	Computes the monthly parking permit fee in municipalities with a mobile home ordinance under s. 66.0435.	Park Op./ Owner/ Assessor	Local Clerk		

Revised 12/10

Form Number Subject	Title	Purpose	Who Completes	Who to Send to
PA-500 Assessed Value	Property Record Card	Provides an itemization of information including values for residential & agricultural properties.	Local Assessor	Local Clerk
PA-521 Assessed Value	Statement of Assessment	Records the aggregate assessed value of all personal and real property.	Local Assessor	Local Clerk
PA-533 Assessed Value	Assessor's Affidavit	Sworn statement to finalize valuation of entire tax district.	Local Assessor	Local Clerk
PA-539-2 Assessed Value	R E Assessment Roll	Official assessment record.	Local Assessor	Local Clerk
PA-5/661 Assessed Value	S. 70.43 Correction of Errors by	Records the correction of palpable assessment errors made on the previous year's roll.	Local Assessor	Local Clerk/ Treas.
PA-703 Assessed Value	Agricultural Work Card	Supplementary insert for PA-500 form.	Local Assessor	Local Clerk
PA-800 Appeal	Summary of Board of Review Proceedings	A summary report prepared after all of the Board of Review determinations are completed.	Local Clerk/ BOR Clerk	District Supervisor of Equalization
PC-220 Exemption	Tax Exemption Report	Used to report various attributes of an individual exempt property.	Property Owner/ Agent	Local Clerk
PC-220A Exemption	Multi-Parcel Tax Exemption Report	Used to report various attributes of multi-parcel exempt properties. Some exempt properties are not required to report.	Property Owner/ Agent	Local Clerk
PC-226 Exemption	Taxation District Exemption Summary	Records the total number of exempt properties by purpose and value from a compilation of forms PC-220 & PC-220A.	Local Clerk	DOR- LGS

Form Number Subject	Title	Purpose	Who Completes	Who to Send to
PC-227 Exemption	Unrelated Business Income Report	Report property exempt under s. 70.11 that was used in the previous year in a trade or business for which the owner was subject to tax under IRS Code 511 or 515.	Property Owner/ Agent	Local Clerk
PE-106 Personal Property	Fixed Asset Schedule	Reports original costs of assets by year of acquisition for the past 20 years, adding or deleting during past year, and net original costs.	Local Assessor	Local Clerk
PR-230 Exemption	Property Tax Exemption Request	Form used for requesting an exemption from property taxes for real and personal property.	Property Owner/ Agent	Local Assessor
PR-231 Exemption	Low Income Property Owner's Certification of Occupancy	Used to determine property tax exemption as low-income housing (Sec. 70.11(4a)(g)1, Wis. Stats.) March 1 deadline.	Property Owner/ Agent	Local Assessor
PR-297 Real Property	Notice of Amended Assessment at Open Book	Used when changes are made at the Open Book. Property owner agrees to waive the right to receive an Amended Notice of Assessment 15 days in advance of the Board of Review. Owner may appeal the assessment to the Board of Review.	Local Assessor	Property Owner
PR-298 Agricultural Real Property Conversion Penalty		Notifies property owners of classification change for converting agricultural land to another use resulting in a conversion penalty.	Local Assessor	Property Owner
PR-299 Notice of Assessed Value Penanty Penanty Penanty Penanty Penanty Assessment		Notifies property owners of their personal property assessments.	Local Assessor	Property Owner
PR-301A Assessed Value	Notice of Assessment	Document sent when valuation of any taxable real property changed from the valuation placed on it from the previous year.	Local Assessor	Property Owner
PR-302 Notice of BOR Determination		Form indicates the amount of the assessment as finalized by the Board of Review.	Local Clerk/ BOR Clerk	Property Owner/ Agent
PR-303 Exemption	Request for Exemption of Renewable Energy	Used to request an exemption for a renewable energy system under s. 70.111(18) Solar and Wind Energy Systems.	Property Owner	Local Assessor

Form Number Subject	Title	Purpose	Who Completes	Who to Send to			
PR-307 Assessed Value	Notice of Change in Exempt Computer Value	Form indicates that the amount of computers reported on PA-003.	Local Assessor	Property Owner/ Agent			
PR-323 Personal Property	Income & Expense Questionnaire	Form provides income information to the assessor are required by Section 70.47(7) (af).	Property Owner/ Agent	Local Assessor			
PR-323 Personal Property	Income & Expense Questionnaire	Form provides income information to the assessor are required by Section 70.47(7) (af).	Property Owner/ Agent	Local Assessor			
PR-324 Assessed Value	Agricultural Use-Value Information Request	Assists the local assessor in determining the proper classification of agricultural land for assessment purposes.		Local Assessor			

# **FORM SUBJECT INDEX**

Appeal	Assessed Value	Exemption	Mobile Home	Occupational Tax	Personal Property
PA-107 PA-115A PA-115B PA-800 PR-302	PA-100 PA-110 PA-500 PA-521 PA-533 PA-539-2 PA-5/661 PA-703 PR-298 PR-301A PR-307	PC-220 PC-220A PC-226 PC-227 PR-230 PR-303	PA-117 PA-118	PA-005 PA-006 PA-014	PA-003 PA-016 PE-106 PR-299 PR-323

SS		YEAR				YEAR					YEAR					
CLASS		NO AC	PER AC	LAND	IMPTS	TOTAL	NO AC	PER AC	LAND	IMPTS	TOTAL	NO AC	PER AC	LAND	IMPTS	TOTAL
1	RESIDENTIAL															
2	COMMERCIAL															
4	1 <sup>ST</sup> GR TILLABLE															
	2 <sup>ND</sup> GR TILLABLE															
ပ	3 <sup>RD</sup> GR TILLABLE															
AGRIC	PASTURE															
⋖	SPECIALTY LAND															
	AGRIC TOTAL															
5	SWAMP															
	WASTE															
ED	FALLOW TILLABLE 1															
O-	FALLOW TILLABLE 2															
UNDEVELOPED	FALLOW TILLABLE 3															
P P P	FALLOW PASTURE															
S	RIGHT OF WAY															
	UNDEVELOP TOTAL															
5m	AGRIC FOREST															
6	PROD FOREST															
7	OTHER															
	FCL BEFORE 1-1-72															
	FCL AFTER 1-1-72															
	FCL SPECIAL															
Ι.	CO FC															
SIAL	MFL OPEN BEFORE 12-31-04															
SPECIAL	MFL CLOSED															
S	BEFORE 12-31-04															
	MFL OPEN AFTER 1-1-05															
	MFL CLOSED															
	AFTER 1-1-05															
⊢	FEDERAL													_		
MP	STATE															
EXEMPT	COUNTY															
Ľ	OTHER EXEMPT															
	TOTAL TAXABLE															Revenue

						<b>–</b> [				DI III DINIO DEDI		50000				1												
										BUILDING PERM	ЛП Б	RECORD			0													
							DATE		NUMBER	AMOUNT		PUF	RPOSE		1											CARD	OF CAR	DS.
								-							U											OAIND	OI OAK	00
										<del>                                     </del>																		
																		MA	P NUMBE	R		ROUTING	NUM	BER	Х		_ Y	
										1								1		1		1			1			
																		0 _		_ 0		0			0 _			_ [ ]
	++-					-11												1 NEIC	HBORHO	OD 2	LAND	USE 3	LIV	/ UNITS	4	ZC	NING	
																		1										
										TRANS	SFEF	R OF OWNER	RSHIP				ı	0		l				T NAME				_
												I	1					5 NI	IMBER		1	,	SIREE	I NAME		1		
									CDANIT			CONV		/OL	PG		мо	YR		VIQUE ALES	TYPE		VI E C E	DICE	201	JRCE	VALID	D
									GRANT			CONV	V	,OL	PG		2	iĸ		JMBER	TTPE	5/	ALES P	RICE	300	JRCE	VALID	D
																	0		_			1		_	_   _			_
																	0		-					_	_   _			_
																			-					_	-   -			_
														-					-			-		_				_
							L	AND D	DATA & CO	MPUTATIONS										TYPE	CODES	<u>                                     </u>		VAL	IDITY CO	DES		
						Т																						
		300	N		ACTUAL		FECTIVE		ECTIVE			DEPT			UENCE		LAND			1 LANI			D SALE					
LOTS		301	<u> </u>		FRONTAGE	FR	ONTAGE	D	EPTH	ACTUAL UNIT P	RICE	FACTO	OR	FA0	CTOR		USE CODE	LAND	VALUE	2 LANI BUII	D & LDING			s additiona		marketir	ng time	
1 Regular lot			<b>↓</b> [	-		-						=		L	J	•								r compuls				
2 Rear lot 3 Apartment site		302		-   -		-		_				-		l	]						CE CODES	00	•	inged after		ne		
4 Waterfront		303	L	-   -	•_	-		_				-		[	]					1 BUY 2 SELI				Foreclosur				
		304	L	-   .	•_	-				I		-		[	1					3 FEE			_	and contra				,
SQUARE FEET		311	S	_			l	{	SQ FT	•_		Influence F	actors	[	1					4 AGE	NI	9 Inclu	ded exc	essive per	sonal prop	erty or o	other (see r	memo)
1 Primary site 2 Secondary site		312	s		1		ı		SQ FT			1 Unimp		r	1					402				ENITDA	NCE CO	nes		
3 Residual				-			—— ——			·		2 Exc Fr 3 Topo			1	•				402				LINITIA	NCL CO	JLJ		
4 Waterfront		313	S	-			l		SQ FT	•_		4 Shape or	Size	l	]					0 Entra	nce gained	l Unimprove	d narcel		4 Current 5 Est. for	ly unocc	upied	
ACREAGE 1 Homesite		321	Α	-   -		_ AC	RES PR	OD F	RTG			5 Econ Mis		[	]					2 Entra	ice and in	formation re	efused			ee memo	o)	
2 Tillable		322	Α	-   _	•	_ AC	RES _					6 Restric N		[	]					J Linua	ioc iciusc	u, iiio ui ui	,01		о оссирс	inc not a	Home	
3 Pasture 4 Woodland		323	Α	_   _	•	_ AC	RES -		_			7 Land Loc 8 Corner A		[	1					1		-	NSPECT	TION WITN	SSEN BY			
5 Wasteland		324	Α		•	AC	RES -			·		9 View (+)	,	ı	1					┧		'		EMORAND				
6 Primary site 7 Secondary site				-   -		_				!		-		·	,					4			IVII	OIAND				
8 Residual 9 Waterfront		325	A	-   -	•	_	RES					-		l	J	•				4								
0 Other		326	Α	-   -	•	_ AC	RES -					-		][	1					_								
GROSS 1 Irregular lot		330	G							<u>l</u> _		_		SI	UMMARY	OF \	VALUES											
2 Site value							-					TOTAL V	ALUE L	AND		T		-										
3 Residual 4 Waterfront												TOTAL V	ALUE B	BUILDING								ASS	SESSO	R'S FINA	L REPOF	RT		
0 Minus R.O.W.												TOTAL V	ALUE L	AND & BI	LDGS					EF	F DATE	REA	SON L	orl +	-	AM	IOUNT	
400						ÞI	ROPERT	Y FAC	TORS							40	)1 (	WNERSI	IIP	901					+	J.	1	
TOPOGRAPHY	T	l	JTILITIES		STRI		OR ROAD		1	WELLING SETBA	CK		FRONT	ING TRAI	FFIC	_	RIVATE		1	902		_   -		_  -		_ - _		
LEVEL 1		ALL PUBL		1	PAVED		1		MORE TI			LIGH			1	CI			2	903		_   _	_			_   _  _		
ABOVE STREET 2		PUBLIC W	/ATER	2	SEMI-IMP	ROVE	ED 2	:	NEIGHBO	ORHOOD AVG.	1	MEDI	UM		2	CC	YTNUC		3	904						i	i_	
BELOW STREET 3		PUBLIC S	EWER	3	UNPAVED		3		LESS TH			HEAV			3		ΓATE		4	910	DEACTI\	/ATE		-				
ROLLING 4		GAS		4	PROPOSE		4	_		ORHOOD AVG.	2	+ + +			4		DERAL		5				RE#	SON CO				
STEEP 5	_	WELL		5	LANDLOC		5	_	SAME AS		_		DE-SAC	;	5	_	ELIGIOUS		6			nnexation e, N/C, new	plats		Shift in cla		ion	
LOW 6		SEPTIC		6	SIDEWALK	(	6	-	NEIGHBO	ORHOOD AVG.	3	+					RATERNAL		7	03 New	machiner	y .		08	Machinery	removed	i	
SWAMPY 7											+	+ + -			++		TILITY  JBLIC SER\	ICE	9	_	erly exem	pt, now ass	essed		ormerly a		, now exen	npt
									ļ							۲۱	ADFIC SEK/	IUE	9	OU NEVA				101	vai ueci	Jugu		

500 V VACANT D DWELLING O OTHER							111	T	TTT		777		LIVING ARE	AS	
STORY HEIGHT												570	575	,	580
1.0 1.5 2.0 2.5 3.0			$\mathbf{H}$				HI	+	$\Box$		+	BSMT	ADD'L FLOOR	ATTIC UNFI	
STYLE USE			ш				ш					FIN BSMT LIV	ATTIC FIN		
005 01 RANCH 06 CONTEMPORARY 11 DUPLEX												FIRST FLOOR	1/2 STORY FIN		
02 BI-LEVEL 07 TOWN HOUSE 12 CONDOMINIUM												SECOND FL.			
			ш									OEOOND TE:			
03 SPLIT 08 RESIDENCE O/S 13 OTHER			+				***	-	***				DWELLING COMPL		
04 CAPE COD 09 EXEC./MANSION 14 MOBILE			н									FIRST FLOOR	EXT WALL CONST	AREA	VALUE
05 COLONIAL 10 COTTAGE 15 APARTMENT	_		-				-								
EXTERIOR WALL CONSTRUCTION	410		$\blacksquare$									SECOND FLOOR			
1 WOOD 7 BRICK 13 MASONRY VEN.			-				-					ADD'L STORY			
2 BLOCK 8 STONE 14 SIP			$\Box$				ш					1/2 STORY			
3 STUCCO 9 MASONRY/FRAME 15 LOG			-									ATTIC			
4 TO TROBROMETWO TO TRANSPILEMINES			щ				ш						BASE PRICE		
5 CEM. FIBER 11 SHINGLE/SHAKE 17 OVERSIZED LOG	غ ا												REA FACTOR		
6 METAL 12 EIFS 18 OTHER	┵		ш				ш					UNFINISHED ROOM _	X <u>1</u> • <u>0</u>	<u>0</u> =	
AGE			-	+++	+++		+++	+	+++	+++	++	1/2 STORY UNFINISHE	ED X <u>0</u> • 3	<u>7</u> <u>5</u> =	
AGE			ш				ш					ATTIC UNFINISHED	X <u>0</u> • <u></u>	<u> </u>	
ERECTED REMODELED					+++		+++	+	+++	+	++	PRICE PER SQ FT			
BASEMENT							ш					BASEMENT ADJUSTM	IENT	COST	
1 NONE 2 CRAWL 3 FULL		A	TTACI	HMENT	s				ATTAC	HMENT C	ODES	BASEMENT AREA		+	
HEATING		1st 2nd	3rd		AREA		AMOU					CRAWL AREA			
	1	150 2110	Siu		ANEA		AIVIOU					-		T	
1 NONE 2 BASIC 3 AIR CON 4 AIR CON (SEP DUCTS)	601	1				-			11 OF 12 EFF		1 OMP 2 EMP	1 <sup>ST</sup> FLOOR AREA	=		±
FUEL TYPE	602	2								GAR 2		NET BASEMENT ADJU	JSTMENT =		
1 GAS 2 ELECT 3 OIL 4 WOOD/COAL	603	3				_			30 CA	RPORT					+
SYSTEM TYPE	604	4							31 WC	OD DEC	<	FIN BSMT LIV AREA	SF	LA	
	605					- I				NC/M PA	TIO	ENERGY ADJUSTMEN			
		5				-				V/TL PAT					_
LIVING ACCOMMODATIONS	606	6				_				/TERRAC D'L ATTA		HEATING/AC	SF	LA	±
TOTAL BED FAMILY ROOMS ROOMS ROOM	TOTA	AL ATTACHMENT A	MOUN	IT	\$	S			99 AD	DEAIIA		PLUMBING	5 FIXTURES	IN BASE	
FULL HALF ADDN'L TOTAL	C	CON/DES/USFL	NO.	EX	VG	G	AV	FR	PR	VP UN	UNF	TOTAL FIXTURES	- <u>5</u> =x	/FX	I
BATHS BATHS FIXTURES FIXTURES	EXTE	ERIOR WALLS										ROUGH-INS	WHIRLPOOL	HOT TUB	
DOLIGIANO MUIDI DOGI LIGITALID	ROO	F & COVER										TOTAL ROUGH-INS			+
ROUGH-INS WHIRLPOOL HOT TUB													x + x +	X	
	WINI	OOWS & DOORS													+
KITCHEN RATING BATHROOM RATING	WIND	DOWS & DOORS									+	TOTAL OTHER FEATU	IRE AMOUNT	X= = =	+
KITCHEN RATING BATHROOM RATING	HEAT	TING										TOTAL OTHER FEATU	IRE AMOUNT		+
	HEAT	TING CTRICAL										TOTAL OTHER FEATU	RE AMOUNT AMOUNT		+
KITCHEN RATING   BATHROOM RATING	HEAT	TING CTRICAL MBING										TOTAL OTHER FEATU TOTAL ATTACHMENT	RE AMOUNT AMOUNT	=	+
KITCHEN RATING   BATHROOM RATING	HEAT	TING CTRICAL MBING REC ROOM										TOTAL OTHER FEATU TOTAL ATTACHMENT ADJUSTED BASE PRICE	RE AMOUNT AMOUNT	=	+
KITCHEN RATING   BATHROOM RATING	HEAT ELEC PLUN	TING CTRICAL MBING REC ROOM OTHER										TOTAL OTHER FEATU TOTAL ATTACHMENT	RE AMOUNT AMOUNT	=	+
KITCHEN RATING   BATHROOM RATING	HEAT ELEC PLUN	TING ETRICAL MBING REC ROOM OTHER KITCHEN										TOTAL OTHER FEATU TOTAL ATTACHMENT ADJUSTED BASE PRICE	RE AMOUNT AMOUNT	=	+ +
KITCHEN RATING   BATHROOM RATING	HEAT ELEC PLUN	TING  CTRICAL  MBING  REC ROOM  OTHER  KITCHEN  DINING ROOM										TOTAL OTHER FEATU TOTAL ATTACHMENT ADJUSTED BASE PRICE	RE AMOUNT AMOUNT CE	=	+ +
KITCHEN RATING   BATHROOM RATING	HEAT ELEC PLUN	TING ETRICAL MBING REC ROOM OTHER KITCHEN DINING ROOM LIVING ROOM										TOTAL OTHER FEATU TOTAL ATTACHMENT  ADJUSTED BASE PRICE X GRADE FACTOR	RE AMOUNT AMOUNT CE	= = =	+ +
KITCHEN RATING   BATHROOM RATING	HEAT ELEC PLUN	TING ETRICAL MBING REC ROOM OTHER KITCHEN DINING ROOM LIVING ROOM BATHROOM										TOTAL OTHER FEATU TOTAL ATTACHMENT  ADJUSTED BASE PRICE X GRADE FACTOR	RE AMOUNT AMOUNT CE	= = =	+ +
NITCHEN RATING   BATHROOM RATING	HEAT ELEC PLUM B	TING  CTRICAL  MBING  REC ROOM  OTHER  KITCHEN  DINING ROOM  LIVING ROOM  BATHROOM  POWDER RM										TOTAL OTHER FEATU TOTAL ATTACHMENT  ADJUSTED BASE PRICE X GRADE FACTOR	RE AMOUNT AMOUNT CE CTOR	= = =	+ +
KITCHEN RATING	HEAT ELEC PLUN	TING  CTRICAL  MBING  REC ROOM  OTHER  KITCHEN  DINING ROOM  LIVING ROOM  BATHROOM  POWDER RM  BEDROOM										TOTAL OTHER FEATU TOTAL ATTACHMENT  ADJUSTED BASE PRICE X GRADE FACTOR  X COST & DESIGN FACTOR	RE AMOUNT AMOUNT CE CTOR	= = = =	+ + +
KITCHEN RATING	HEAT ELEC PLUM B	TING  CTRICAL  MBING  REC ROOM  OTHER  KITCHEN  DINING ROOM  LIVING ROOM  BATHROOM  POWDER RM  BEDROOM  FAMILY ROOM										TOTAL OTHER FEATU TOTAL ATTACHMENT  ADJUSTED BASE PRICE X GRADE FACTOR  X COST & DESIGN FACTOR	RE AMOUNT AMOUNT CE CTOR	= = = =	+ + +
NITCHEN RATING   BATHROOM RATING	HEAT ELEC PLUM B	TING  CTRICAL  MBING  REC ROOM  OTHER  KITCHEN  DINING ROOM  LIVING ROOM  BATHROOM  POWDER RM  BEDROOM  OTHER										TOTAL OTHER FEATU TOTAL ATTACHMENT  ADJUSTED BASE PRICE X GRADE FACTOR  X COST & DESIGN FACTOR	RE AMOUNT AMOUNT  CE  CTOR  RCN	= = = =	+ + +
NITCHEN RATING   BATHROOM RATING	HEAT ELEC PLUM B	TING  CTRICAL  MBING  REC ROOM  OTHER  KITCHEN  DINING ROOM  LIVING ROOM  BATHROOM  POWDER RM  BEDROOM  FAMILY ROOM  OTHER  KITCHEN										TOTAL OTHER FEATU TOTAL ATTACHMENT  ADJUSTED BASE PRICE  X GRADE FACTOR  X COST & DESIGN FACTOR  X LOCAL MODIFIER	RE AMOUNT AMOUNT  CE  CTOR  RCN	= = = =	+ + +
NITCHEN RATING   BATHROOM RATING	HEAT ELEC PLUM B	TING  CTRICAL  MBING  REC ROOM  OTHER  KITCHEN  DINING ROOM  LIVING ROOM  BATHROOM  POWDER RM  BEDROOM  OTHER										TOTAL OTHER FEATU TOTAL ATTACHMENT  ADJUSTED BASE PRICE  X GRADE FACTOR  X COST & DESIGN FACTOR  X LOCAL MODIFIER	RE AMOUNT AMOUNT  CE  CTOR  RCN	= = = =	+ + +
KITCHEN RATING	HEAT ELEC PLUM B	TING CTRICAL MBING REC ROOM OTHER KITCHEN DINING ROOM LIVING ROOM BATHROOM POWDER RM BEDROOM FAMILY ROOM OTHER KITCHEN DINING ROOM LIVING ROOM DINING ROOM OTHER LIVING ROOM LIVING ROOM										TOTAL OTHER FEATU TOTAL ATTACHMENT ADJUSTED BASE PRICE X GRADE FACTOR X COST & DESIGN FACTOR X LOCAL MODIFIER X PERCENT GOOD	RE AMOUNT AMOUNT CE  CTOR RCN	= = = =	+ + +
KITCHEN RATING	HEAT ELEC PLUM B	TING  CTRICAL  MBING  REC ROOM  OTHER  KITCHEN  DINING ROOM  LIVING ROOM  BATHROOM  POWDER RM  BEDROOM  FAMILY ROOM  OTHER  KITCHEN  DINING ROOM										TOTAL OTHER FEATU TOTAL ATTACHMENT  ADJUSTED BASE PRICE  X GRADE FACTOR  X COST & DESIGN FACTOR  X LOCAL MODIFIER	RE AMOUNT AMOUNT CE  CTOR RCN	= = = =	+ + +
KITCHEN RATING	HEAT ELEC PLUM B  1st	TING CTRICAL MBING REC ROOM OTHER KITCHEN DINING ROOM LIVING ROOM BATHROOM POWDER RM BEDROOM FAMILY ROOM OTHER KITCHEN DINING ROOM LIVING ROOM DINING ROOM OTHER LIVING ROOM LIVING ROOM										TOTAL OTHER FEATU TOTAL ATTACHMENT ADJUSTED BASE PRICE X GRADE FACTOR X COST & DESIGN FACTOR X LOCAL MODIFIER X PERCENT GOOD	RE AMOUNT AMOUNT CE  CTOR RCN	= = = =	+ + +
KITCHEN RATING	HEAT ELEC PLUM B  1st	TING CTRICAL MBING REC ROOM OTHER KITCHEN DINING ROOM LIVING ROOM BATHROOM POWDER RM BEDROOM FAMILY ROOM OTHER KITCHEN DINING ROOM LIVING ROOM BEDROOM FAMILY ROOM OTHER KITCHEN DINING ROOM LIVING ROOM BATHROOM										TOTAL OTHER FEATU TOTAL ATTACHMENT ADJUSTED BASE PRICE X GRADE FACTOR X COST & DESIGN FACTOR X LOCAL MODIFIER X PERCENT GOOD + OTHER BUILDING IN	RE AMOUNT AMOUNT CE CTOR RCN RCNL MPROVEMENTS	= = = =	+ + +
KITCHEN RATING	HEAT ELEC PLUM B  1st  2nd OR ATT	TING CTRICAL MBING REC ROOM OTHER KITCHEN DINING ROOM LIVING ROOM BATHROOM POWDER RM BEDROOM FAMILY ROOM OTHER KITCHEN DINING ROOM LIVING ROOM BEDROOM FAMILY ROOM OTHER KITCHEN DINING ROOM LIVING ROOM BATHROOM BEDROOM										TOTAL OTHER FEATU TOTAL ATTACHMENT ADJUSTED BASE PRICE X GRADE FACTOR X COST & DESIGN FACTOR X LOCAL MODIFIER X PERCENT GOOD	RE AMOUNT AMOUNT CE CTOR RCN RCNL MPROVEMENTS	= = = =	+ + +

ADDITIO	NAL OT	HER FEA	TURES	AMOL	JNT								ОТН	ER BUILI	DING IMPROVE	MENTS						
1							TYPE	QUAN	CONST	YEAR	SIZE	<b>.</b>	G	HGT	RATE	MODIFI-	LM	RCN	COND	% GOOD	OB/MA	RCNLD
3							COD									CATION						
4						701			FMPSO													
5						701			FWF30						•		- •	-	-			
6						702			FMPSO						•				_			
7																			1 _			
8						703			FMPSO						•		_•	-				
		OTH. FEA				704			FMPSO		1_1				•		_•	-	_			
ADDITI	ONAL A	ATTACHM	IENTS	AMOL	JNT	705			FMPSO						•		_•	_				
1										1												
2						706			FMPSO		_				•		_•	-	_			
3																			1			
5						707			EMBCO													
6						707			FMPSO						•		-•	-	<u> </u>			
7						708			FMPSO						•		_•	-	_			
TOTAL 99 AD	DITION	AL ATTAC	CHMENTS			709			FMPSO						l		_•	_				
CARRY TOTA	L TO 60	06																				
						710			FMPSO						•		_•	-				
820			APARTME												BUILDING SUMN							
TYPE	GR	BEDS	BATHS	NO. UNITS	RENTAI	_ ID	U	SE (	CONST	SRADE	AGE EREC	AGE RE	EM	SIZE	RATE	LM	RCN CON	D. % G	OOD		MARKET VA	LUE
1			_•_																			
2			_•_																			
3			_•_		l																	
830			INCOME	DATA																		
ACTUAL	,		ECONOMIC																			
RENT/ VACANCY	_/	_	RENT EXPENSES	//_ 5%		800	TOTA	AL OTHER	RIMPROVEM	ENTS												
							٨٥١١٦٢	D DV	DAT	-	LICTED	N DV		DATE	C4	I CUIL ATED DV	D.	T-	DI	-\/!=\//=D !	2)/	DATE
EVTERIOR W		PARTMEN	1-FIN BSMT	2-FIRST	3-UPPER		ASURE	DB1	DA	E	LISTED	л В Ү		DATE	CA	LCULATED BY	D/	TE	RE	EVIEWED I	SY	DATE
EXTERIOR W.		:	1-1 IIV DOWI	2-111(01	3-0FFE																	
BASE PRICE	III OIZL	•																				
SQUARE FEE	Т																					
SUBTOTAL																						
ADJ BASE 1+2	2+3			APARTMENT	T TYPE																	
UNFINISHED			+	1. GARDEN																		
PLUMBING			+	2. TOWNHOU 3. OTHER	USE																	
AIR CONDITIO	ONING		+	APARTMENT	T CD A DE																	
ATTACHMEN'			+	FACTO	R																	
SUBTOTAL				AA 1.75 A 1.55	5																	
X GRADE FAC	CTOR =			B 1.28 C 1.00																		
BASE V	ALUE			D 0.85	5																	
X LOCAL MOI	DIFIER			E 0.55	J																	

KEY NO	ADDRESS	BOOK NO	PLAT NO	KEY NO

AGRICULTURAL WORK CARD
Wisconsin Department of Revenue

Building Name	Type Code	Const. FMPSO	Yr.	Gr.	Size	Cost Per	Bldg. Hgt.	Cost Adj. For Hgt.	Subtotal Base Cost	Mod. Codes	☑ , l.f./\$	Total Base Cost	L.M.	R.C.N.	Cond.	OB/MA	RCN-LD

REAL ESTATE ASSESSMENT ROLL FOR THE **COUNTY OF** BOOK STATE NO PAGE YEAR 1. A - RESIDENTIAL 5. E - UNDEVELOPED 1. PFC REG. ENTERED BEFORE 1/1/72 1. FEDERAL 5m - AGRICULTURAL FOREST 6. F - PRODUCTIVE FOREST LANDS 2. PFC REG. ENTERED AFTER 12/31/71 2. **B** - COMMERCIAL 2. STATE KEY TO CODES 3. PFC SPECIAL CLASSIFICATION 3. C - MANUFACTURING 3. COUNTY 4. COUNTY FOREST CROP 4. OTHER **TOTAL** 4. **D** - AGRICULTURAL 7. G - OTHER 5. MFL OPEN ENTERED AFTER 2004 6. MFL CLOSED ENTERED AFTER 2004 **ACRES ACREAGE & VALUE OF DESCRIPTION** COMPUTER NUMBER SCHOOL **TOTAL ACRES** EXEMPT FROM GEN. 7. MFL OPEN ENTERED BEFORE 2005 PROPERTY TAX SUBJECT TO GENERAL PROPERTY TAX THIS PARCEL NUMBER DIST. VOL/PAGE - REG. DEEDS OF DESC. 8. MFL CLOSED ENTERED BEFORE 2005 CODE LINE SEC. TN. RANGE TOTAL LAND **IMPROVEMENT ACRES ACRES** VALUE **ACRES** NAME & ADDRESS **DESCRIPTION OF PROPERTY** VALUE VALUE VALUE 1 3 6

**TOTALS** 

# **ASSESSOR'S AFFIDAVIT**

(Sec. 70.49, Wisconsin Statutes)

STATE OF WISCONSIN		
County of	} ss.	
Ι,		
the assessor for the	of	in said county, do solemnly swear that the annexed
assessment roll contains, acco	ording to my best information and be	elief, a complete list of all real and personal property liable for
assessment for the present ye	ear and that the valuations of real an	nd personal property liable for the present year in said district, have
been made with the best inform	mation available using professionall	y accepted appraisal practices. I swear that I have performed,
without prejudice, all the duties	s of the office of assessor with resp	ect to such assessment roll. Notices of changed assessment as
required by Section 70.365, W	is. Stats., were deposited in the U.S	S. mail on
I also do solemnly swea	r that I am certified by the Wisconsi	n Department of Revenue under Section 73.09 Wis. Stats. to
perform the duties of assessor	r.	
		Assessor's Signature
Subscribed and sworn before	me this	Certification Number
day of		
		Certification Expiration Date
	,Clerk Signature	 Date

# **DUE DATE** March 1, 2011

# STATEMENT OF PERSONAL PROPERTY

Subject to Assessment January 1, 2011

Who Must File? Every person, firm, or corporation as defined in Section 70.35 Wis. Statutes receiving from the assessor a return of personal property, must submit the return to the assessor on or before March 1. This return is confidential and is not available for public inspection.

Property Owner: (or in charge as agent, consignee, or other representative capacity)	FOR ASSISTANCE IN COMPLETING THIS FORM, YOU MAY CONTACT THE ASSESSOR.
	☐ Town ☐ Village of ☐ City  County of
Account Number	School District TID #
Account Number Property Address	District TID # Assessor
Engaged in Business of Corporation LLC LLP	
New Name Owner Situs Address Mailing Address	Type of Change Discontinued Sold Incorporated Moved
City, State, Zip Phone No. ( )	Date of Change
Schee SUMMARY OF PERSONAL PRO	dule A
Schedule A is the summary of all taxable personal property from Schedule erty subject to tax within this municipality. <b>Do not write "SALY" for San</b> D-1, exempt computer equipment and software, cash registers and sing	es B through H. The total of column 3 is your declaration of personal prope As Last Year; forms must be filled out completely. Note that Schedul

Column 1 Property Description	Column 2 Subtotals	/alues <b>↓</b>	S Column 3 Totals	CODE	Column 4 LEAVE BLANK
Boats & Other Watercraft (from Schedule B)				1	
2. Machinery, Tools & Patterns (from Schedule C)				2	
3. Furniture, Fixtures & Office Equipment (from Schedule D)					
5. Multifuction Fax Machines, Postage Meters, Copiers & Phone Systems (from Sch. D-2)					
6. TOTAL OF LINES 3 and 5				3	
7. Leased Equipment (Property in charge of but not owned from Sch. F)					
8. Supplies (from Schedule G)					
9. All Other Personal Property (from Schedule H)					
10. TOTAL OF LINES 7, 8, AND 9				4A	
11. Building on Leased Land (from Schedule E)				4B	
TOTAL ASSESSABLE (TOTAL OF LINES 1, 2, 6, 10 AND 11)					
4. EXEMPT Computer Equipment & Software (from Schedule D-1)					_
Please report the total from Schedule D-1 from the 2010 PA-003					

I hereby declare all information given is true and correct for all the personal property for which I am subject to assessment and which was owned by me or held in my possession on January 1, 2011.

Owner's Name (please print)	Signature & Date	Preparer's Name (please print)	Signature & Date
Owner's Full Address		Preparer's Full Address	
Owner's Phone Number (	Fax Number	Preparer's Phone Number (	Fax Number
E-mail		E-mail	

# Schedule B BOATS AND WATERCRAFT

Schedule B is for reporting boats and watercraft not exempt. Composite Conversion Factors and a table of Composite Useful Lives on various equipment can be found at www.revenue.wi.gov/report/p.html#personal.

Column 1	Column 2	Column 3	Column 4	Column 5	Column 6
Property Description	Year Acquired	Cost When Acquired	Conversion Factor	Declared Value January 1	LEAVE BLANK
Total Declared Value					

Use additional sheets if necessary.

Enter Col. 5 Total on Sch. A, Line 1, Col. 3

# Schedule C MACHINERY, TOOLS AND PATTERNS

Report all machinery and shop equipment. Take the costs shown from your accounting records. Any variation from information contained in your income tax return must be explained by letter or schedule. Summarize the original asset costs by acquisition year as of January 1 of last year. Enter these costs in column 2. Enter any additions or deletions by acquisition year in column 3.

Caluman 1	Caluman 2	Caluman 2	Caluman 4	Caluman F	0-1	Caluman 7
Column 1	Column 2	Column 3	Column 4	Column 5	Column 6	Column 7
Year Assets Acquired	Total Original Installed Cost as of January 1, 2010	Additions, Disposals, and Transfers at Cost Since Jan. 1, 2010	Net Total Original Installed Cost as of Jan. 1, 2011 (Column 2 +/- Column 3)	Conver- sion Fac- tor 10 yr.	Indexed Net Value (Full Value) on January 1, 2011 (Column 4 x Column 5)	LEAVE BLANK
2010				.925		
2009				.786		
2008				.688		
2007				.596		
2006				.522		
2005				.451		
2004				.394		
2003				.336		
2002				.285		
2001				.242		
Prior to '01				.135		
Totals					·	

Enter Col. 6 Total on Sch. A, Line 2, Col. 3

# Schedule D FURNITURE, FIXTURES AND OFFICE EQUIPMENT

Report such assets as office, store and professional furniture, fixtures and equipment, business and professional libraries, and other assets related to the sales and administration of your business. Original Cost per column 4, Schedule D should contain all costs of installation and freight, add-ons, and sales tax.

Column 1	Column 2 Total Original	Column 3 Additions,	Column 4 Net Total Original	Conver-	Column 6 Indexed Net Value	Column 7
Year Assets Acquired	Installed Cost as of January 1, 2010	Disposals, and Trans- fers at Cost Since Jan. 1, 2010	Installed Cost as of Jan. 1, 2011 (Column 2 +/- Column 3)	sion Fac- tor 10 yr.	(Full Value) on January 1, 2011 (Column 4 x Column 5)	LEAVE BLANK
2010				.925		
2009				.786		
2008				.688		
2007				.596		
2006				.522		
2005				.451		
2004				.394		
2003				.336		
2002				.285		
2001				.242		
Prior to '01				.135		
Totals						

Enter Col. 6 Total on Sch. A, Line 3, Col. 2

#### Schedule D-1

# EXEMPT COMPUTER EQUIPMENT AND SOFTWARE (OWNED), CASH REGISTERS & SINGLE FUNCTION FAX MACHINES

**Do Not Report Custom Software**. Report mainframe computers, minicomputers, personal computers, networked personal computers, servers, terminals, monitors, disk drives, electronic peripheral equipment, tape drives, printers, basic operational programs, systems software, prewritten software, ATMs, cash registers, and single function fax machines.

Column 1	Column 2	Column 3	Column 4	Column 5	Column 6	Column 7
Year Assets Acquired	Total Original Installed Cost as of January 1, 2010	Additions, Disposals, and Trans- fers at Cost Since Jan. 1, 2010	Net Total Original Installed Cost as of Jan. 1, 2011 (column 2 +/- column 3)	Conversion Factors 4 yr.	Indexed Net Value (Full Value) on January 1, 2011 (Column 4 x Column 5)	LEAVE BLANK
2010				.813		
2009				.508		
2008				.327		
2007				.208		
2006				.134		
2005				.084		
2004				.052		
Prior to '04				.033		
Totals						
Total leased e	quipment from Sched	dule F, Column 7				
				Combined		

**NOTE:** Per Section 70.36(1m) Any person, firm or corporation that fails to include information on property that is exempt under s. 70.11(39) and (39m) on the report under s. 70.35 shall forfeit \$10 for every \$100 or major fraction thereof that is not reported.

Enter Col. 6 Total on Sch. A, Line 4, Col. 2

Totals

# Schedule D-2

# MULTIFUNCTION FAXES, COPIERS, POSTAGE METERS, AND TELEPHONE SYSTEMS, AND COMPUTERIZED EQUIPMENT

Report all multifunction fax machines, copiers, postage meters, telephone systems (PBXs), and equipment with embedded computerized components.

anis.						
Column 1	Column 2	Column 3	Column 4	Column 5	Column 6	Column 7
Year Assets Acquired	Total Original Installed Cost as of January 1, 2010	Additions, Disposals, and Trans- fers at Cost Since Jan. 1, 2010	Net Total Original Installed Cost as of Jan. 1, 2011 (column 2 +/- column 3)	Conversion Factors 6 yr.	Indexed Net Value (Full Value) on January 1, 2011 (Column 4 x Column 5)	LEAVE BLANK
2010				.875		
2009				.656		
2008				.507		
2007				.387		
2006				.299		
2005				.229		
Prior to '05				.122		
Totals						

Enter Col. 6 Total on Sch. A, Line 5, Col. 2

# Schedule E BUILDINGS ON LEASED LAND

Report buildings, structures, and other improvements which you own, but which are located on land that you do not own. They will be valued in the same manner as improvements located on land that is owned by you. Enter your opinion of value in column 4.

Column 1	Column 2	Column 3	Column 4	Column 5
Property Description	Year Acquired	Cost When Acquired	Declared Value January 1	LEAVE BLANK
Total Declared Value				

Enter Col. 4 Total on Sch. A, Line 11, Col. 3

# Schedule F LEASED EQUIPMENT (Property in Charge of But Not Owned)

Report all leased equipment such as business furniture, fixtures, equipment, machines, postage meters, tools, or advertising devices and similar items loaned, leased, stored or otherwise held and not owned by you. These items may or may not be assessed to you. Frequently, leases state whether the owner or the lessee is responsible for the personal property taxes. *Composite Conversion Factors* and a table of *Composite Useful Lives* on various equipment can be found at www.revenue.wi.gov/report/p.html#personal. Factors for computer equipment can be found on Schedule D-1

	Column 1  Name and Address Leasing Company*	Column 2 Type of Equipment and Lease No.	Column 3 Gross Annual Rent	Year Installed	Column 5  Original Cost	Column 6 Indexed Value Taxable Equipment	Column 7 Indexed Value Computer	Column 8 LEAVE BLANK
	ompanies: To avoid duplication of				Totals			
	me information requested on this location of lessees.	s schedule including			Т	Enter Col. 6 total on Sch. A, Line 7, Col. 2		age 3,
			Schedule					
are consum	supplies inventory. Supplies in ed in the operations of providing ntal, janitorial and cleaning, in y	customer services.	Supplies are					
January 1,	2011 Supplies Inventory					\$		
			0 1 1 1			Enter amou	nt on Sch. A, L	.ine 8, Col. 2
	ER PERSONAL PROPERTY			TS, SIGNS				
PRODUC			`	,,		,		ESI LAND
Report all leadditions, or schedule als facturing use structures, b	asehold improvements and other improvements, adding value, so includes logs and other forese of such property. Merchant's colliboards, or special taxed landw.revenue.wi.gov/report/p.html	made by a tenant to st products belonging manufacturing stommer. Composite Converse.	o leased or r ig to persons ck are exemp	ented premi whose prind t. Report im	ises. Enter t cipal activity provements	he total improve is not related to on leased land (	ement cost in on the buying, se exempt) and p	any alteration column 3. The elling or mar rivately own
Report all leadditions, or schedule als facturing use structures, b	improvements, adding value, so includes logs and other forese of such property. Merchant's c fillboards, or special taxed land	made by a tenant to st products belonging manufacturing storm and a composite Converting to the converting to the converting and 2	o leased or r ig to persons ck are exemp	ented premi whose prind t. Report im	ises. Enter topical activity provements of Composition Control	te Useful Lives of the Use	ement cost in on the buying, se exempt) and p	any alteration column 3. The elling or mar rivately own
Report all leadditions, of schedule als facturing use structures, befound at www	r improvements, adding value, so includes logs and other forese e of such property. Merchant's c illboards, or special taxed land w.revenue.wi.gov/report/p.html	made by a tenant to st products belonging manufacturing storm and a composite Convertible personal.	o leased or r ig to persons ck are exemp	ented premi whose prind t. Report im and a table Column 3 Cost When	ises. Enter topical activity provements of Composition Control	te Useful Lives of the Use	ement cost in of the buying, see exempt) and pon various equal column 5 lared Value	any alteration column 3. The elling or mar rivately own lipment can Column 6 LEAVE
Report all leadditions, of schedule als facturing use structures, befound at www	r improvements, adding value, so includes logs and other forese e of such property. Merchant's c illboards, or special taxed land w.revenue.wi.gov/report/p.html	made by a tenant to st products belonging manufacturing storm and a composite Convertible personal.	o leased or r ig to persons ck are exemp	ented premi whose prind t. Report im and a table Column 3 Cost When	ises. Enter topical activity provements of Composition Control	te Useful Lives of the Use	ement cost in of the buying, see exempt) and pon various equal column 5 lared Value	any alteration column 3. The elling or mar rivately own lipment can Column 6 LEAVE
Report all leadditions, of schedule als facturing use structures, by found at www.  Column 1  Year	r improvements, adding value, so includes logs and other forese e of such property. Merchant's c illboards, or special taxed land w.revenue.wi.gov/report/p.html	made by a tenant to st products belonging manufacturing storm and a composite Convertible personal.	o leased or r ig to persons ck are exemp	ented premi whose prind t. Report im and a table Column 3 Cost When	ises. Enter topical activity provements of Composition Control	te Useful Lives of the Use	ement cost in of the buying, see exempt) and pon various equal column 5 lared Value	any alteration column 3. The elling or mar rivately own lipment can Column 6 LEAVE
Report all leadditions, or schedule als facturing usestructures, because at Year Acquired	r improvements, adding value, so includes logs and other forese e of such property. Merchant's c illboards, or special taxed land w.revenue.wi.gov/report/p.html	made by a tenant to st products belonging manufacturing storm and a composite Convertible personal.	o leased or r ig to persons ck are exemp	ented premi whose prind t. Report im and a table Column 3 Cost When	ises. Enter topical activity provements of Composition Control	he total improve is not related to on leased land (te Useful Lives of the Useful Lives	ement cost in of the buying, see exempt) and pon various equal column 5 lared Value anuary 1	any alteration column 3. The column 3. The column 3. The column 4 column 6 column 6 LEAVE BLANK
Report all leadditions, or schedule als acturing use structures, because at www. Column 1 Year Acquired  Total Use addition	r improvements, adding value, so includes logs and other forese of such property. Merchant's cuillboards, or special taxed land w.revenue.wi.gov/report/p.html  Colum	made by a tenant to the products belonging the manufacturing storage of th	o leased or r ig to persons ck are exemp	ented premi whose prind t. Report im and a table Column 3 Cost When	ises. Enter topical activity provements of Composition Control	he total improve is not related to on leased land (te Useful Lives of the Useful Lives	ement cost in of the buying, so exempt) and pon various equipon to the column 5 lared Value anuary 1	any alteration column 3. The column 3. The column 3. The column 4 column 6 column 6 LEAVE BLANK
Report all leadditions, or schedule als acturing use structures, bound at www. Column 1 Year Acquired  Total Use addition	r improvements, adding value, so includes logs and other forese of such property. Merchant's colliboards, or special taxed land w.revenue.wi.gov/report/p.html  Colum  Property De	made by a tenant to the products belonging the manufacturing storage of th	o leased or r g to persons ck are exemp rsion Factors	ented premi whose prind t. Report im and a table Column 3 Cost When	ises. Enter topical activity provements of Composition Control	he total improve is not related to on leased land (te Useful Lives of the Useful Lives	ement cost in of the buying, see exempt) and pon various equal column 5 lared Value anuary 1	any alteration column 3. The column 3. The column 3. The column 4 column 6 column 6 LEAVE BLANK
Report all lead additions, or schedule als facturing use structures, be found at www. Column 1 Year Acquired  Total  Jse addition Please provided the schedule als facturing use schedule als facturing use structures, be found at www. Column 1 Year Acquired	r improvements, adding value, so includes logs and other forest of such property. Merchant's control in the property of such property. Merchant's control in the property of such property of the property of	made by a tenant to st products belonging manufacturing storm. Composite Convertigers and 2 pescription	o leased or r g to persons ck are exemp rsion Factors	ented premi whose prind t. Report im and a table Column 3 Cost When Acquired	ises. Enter topical activity provements of Composition Control	he total improve is not related to on leased land (te Useful Lives of the Useful Lives	ement cost in of the buying, see exempt) and pon various equal column 5 lared Value anuary 1	any alteration column 3. The column 3. The column 3. The column 4 column 6 column 6 LEAVE BLANK

Other (describe)

# SCHEDULE SHOWING ORIGINAL COST AND DEPRECIATION BY YEARS OF ACQUISITION FOR: Owner's Name as Used on Tax Return Mailing Address Kind of Business Costs and depreciation as shown below are in our records as: (please check applicable account or enter name and check for other account) MACHINERY AND EQUIPMENT PLEASE RETURN TO: PLEASE RETURN TO:

(Including All Fully Depreciated Items Still On Hand and Projects in Progress - See Instructions)

□ OTHER

Column 1	Column 2	Column 3	Column 4	Column 5
Year Assets Acquired	Total Original Cost by Year Asset Acquired	Additions (+) and/or Deletion (–) Between Jan. 1, 2010 and Jan. 1, 2011	Net Total Original Cost as of Jan. 1, 2011 (Column 2 +/– Column 3)	Leave Blank
2010				
2009				
2008				
2007				
2006				
2005				
2004				
2003				
2002				
2001				
2000				
1999				
1998				
1997				
1996				
1995				
1994				
1993				
1992				
1991				
1990				
Prior to 1990				
TOTALS				

REMARKS:

NOTE: FIXED ASSETS EXPENSED FOR INCOME TAX PURPOSES – For the above schedule, you must include those fixed assets which may have been expensed for income tax purposes pursuant to Accelerated Cost Recovery Provisions (via the Economic Tax Recovery Act of 1981), as well as those carried on your books in the asset accounts.

Prepared By Title Date

A step-by-step procedures to complete these schedules is as follows:

- Summarize the original costs of the assets by year of acquisition and enter on the appropriate line of column 2.
- Column 3 provides for any additions or deletions in machinery or equipment, furniture and fixtures as per year acquired. Transferring of machinery or equipment, furniture and fixtures from another area to the location indicated by this form would represent an addition and should be listed as to the year acquired.
- 3. Column 4 summarizes the original costs of the assets by year of acquisition after reflecting any additions or deletions. The first line of column 4 is to contain the assets purchased during the report year and are to be shown in the same manner as the other costs recorded in column 4, prior to any adjustments to the original cost for trade-in allowance, rental credit, salvage value, special first year depreciation, etc.
- 4. Column 5 is for the Assessor's use. Leave blank.

PE-106 (R. 9-10)
Wisconsin Department of Revenue

# S. 70.43 CORRECTIONS OF ERRORS BY ASSESSORS FOR \_\_\_\_\_

	School Code & Name & Mailing Address of Owner	Real Estate Legal Description or Personal Property Location	Previous Year's Assessed Value	Corrected Value	Amount of Adjustment	Net Rate	Tax (1)
1							
2							
3							
4							
5							
6							
				Totals			
(1	) If Principal Residence, Adjust	to reflect Lottery & Gaming Credit			Enter on Line 19c of the Statement of Assessment.		Enter on Line K of the Statement of Taxes.

# **Return to Assessor Before February 1**

# Occupational Tax on Operators of Grain Elevators and Warehouses

		20 Assessme	nt	
Town Village of		County of	Q	chool District
City		County of	3	Shoot District
Belonging to			or in his	s charge as agent, bailee, consignee,
or other representativ	e capacity			
Post office address _				Engaged in the business
of		_ Address of Property _		
		ty is in more than one a		Э,
	THE	VISCONSIN TAX LAW	S PROVIDE:	
received in or handled due date; and such g (2) Statement for year, furnish to the as statement of all grain, during the year imme	by such elevator or warehous rain shall be exempt from all or Assessment of Grain Storagesesor of the town, city or vill specifying the respective as diately preceding January 1 e who fails or refuses to furn eeding \$1,000.	se during the year endin taxation, either state or ge. Every person on who lage within which the gradunts and different king of the year in which the ish the list or statemen	g on the December 3 or municipal. om a tax is imposed l ain elevator or ware nds received in or h e list or statement is t or who knowingly i	1/4 mill per bushel upon all other grain 31 which is 2 years prior to the payment by sub. (1) shall, on February 1 of each house is situated, a full and true list or andled by the elevator or warehouse to be made. Any such operator of an makes or furnishes a false statement,
	Report Only Grain Rec		·	ember 31. 
	Number of Bushels	Occupation Tax Rat		Tax
Wheat		.0005 per b	ushel	\$
Flax		.0005 per b	ushel	\$
Oats		.00025 per b	oushel	\$
Barley		.00025 per b	oushel	\$
Rye		.00025 per b	oushel	\$
Corn		.00025 per b	oushel	\$
Other		.00025 per b	oushel	\$
			TOTAL TAX	\$
for which I am subject		ich was owned or in m	y possession at any	statements of all the personal property
Date			Signed Owner or pe	erson in charge must sign here
			P.O. Address	
Signature of person who	assisted in preparing this retur	n		

PA-005 (R. 9-02) Wisconsin Department of Revenue

# **Return to Assessor Before February 1**

# **Occupational Tax on Operators of Coal Docks**

	20	_ Assessment	
Town Village	County	of	School District
City			or in his charge as agent, bailee, consignee,
or other representative capacity			
Post office address			Engaged in the business
of	Addres	ss of Property	
(When property is	in more than one Tow	n, City or Village, return a	statement for each locality)
connection with an industry and hand bay an annual occupation tax of a stand upon all petroleum, carbon, coken over such coal dock, during the yeast carbon, coke and briquettes shall be (2) Every person on whom a takity or village within which the coal do different kinds, received in or on, or	dling no coal except the um equal to 5 cents per e and briquettes, and arrending on the December exempt from all other ax is imposed by sub. (ock is situated, a full arrendled by or over the emade. Any operator of the unit of the emade. Any operator of the unit of the emade.	eat consumed by the industrer ton upon all bituminous at 7 cents per ton upon all an ber 31 which is 2 years prior retaxation, either state or magnetic from the first on the first or statement of a e coal dock during the year of a coal dock who fails or the tone is the coal dock who fails or the tone is the coal dock who fails or the tone is the coal dock who fails or the tone is the tone is the coal dock who fails or the tone is the	each year, furnish to the assessor of the town, Il coal, specifying the respective amounts and immediately preceding January 1 of the year refuses to furnish the list or statement or who
Report O	nly Coal Received and	d Handled from January 1s	t to December 31.
	Number of Tons	Occupational Tax Rate	Tax
Bituminous Coal		5¢ per ton	\$
Bituminous Coke		5¢ per ton	\$
Bituminous Briquettes		5¢ per ton	\$
Petroleum Carbon		5¢ per ton	\$
Petroleum Coke		5¢ per ton	\$
Petroleum Briquettes		5¢ per ton	\$
Anthracite Coal		7¢ per ton	\$
Anthracite Coke		7¢ per ton	\$
Anthracite Briquettes		7¢ per ton	\$
		TOTAL TAX	\$
I hereby declare that the foregor which I am subject to occupation oreceding January 1, and all other in	nal tax and which was	owned or in my possession	correct statements of all the personal property n at any time during the twelve month period orrect.
Date		Signed	ner or person in charge must sign here
		P.O. Address	

Signature of person who assisted in preparing this return

# **Return to Assessor Before February 1**

# Occupational Tax on Petroleum Products Refined In Wisconsin

_	20 Assessment		
Town Village of City	County of		School District
•			_ or in his charge as agent, bailee, consignee,
or other representative capacity _			
Post office address			Engaged in the business
of	Address of Property		
(When property	is in more than one Town, City or Village	return	a statement for each locality)
	THE WISCONSIN TAX LAWS	'ROVI	DE:
operating a crude oil refinery in the to 5 cents per ton upon all crude of All such crude oil so handled and all personal property taxation, eith (2) Every person on whom a city or village within which the refined specifying the respective at 1 of the year in which the list or sta	his state, shall on or before January 31 of each oil handled during the year ending on Decel all petroleum products refined therefrom, her state or municipal. a tax is imposed by sub. (1) shall on Februarery is situated, a full and true list or stater amounts and different kinds, refined by the land.	nch yea nber 31 n the p ary 1 o nent of efinery inery w	oducts refined in this state. (1) Every person ar pay an annual occupational tax of a sum equal 1 which is 2 years prior to the payment due date. cossession of the refinery, shall be exempt from of each year, furnish to the assessor of the town, all crude oil handled and all petroleum products of during the year immediately preceding January who fails or refuses to furnish the list or statement a fined not exceeding \$1,000.
Report below only crude oil rece schedules petroleum products ref	eived and handled from January to Decentined specifying the respective amounts are	ber 31 d diffe	. For the same period, report on supplemental rent kinds refined.
Number of Tons	Occupatio Tax Rat		Тах
	5¢ per to	ı	
for which I am subject to occupat	regoing and supplementary schedules are tional tax and which was owned or in my per information given with this statement is t	ossess	nd correct statements of all the personal property sion at any time during the twelve month period d correct.
Date	Sig	ned	Owner or person in charge must sign here
Signature of person who assisted in a	P.C	. Addre	ess

# STATE OF WISCONSIN



# PROPERTY TAX EXEMPTION REQUEST

Wisconsin Statutes require completion of this form – in its entirety – to be eligible for exemption from the Wisconsin property tax. **Failure to do so may result in denial of exemption.** The completed form and any attachments must be filed with the assessor of the taxation district in which the property is located by **March 1** to be eligible for exemption for the current assessment year. Refer to Stat., Sec. 70.11 and the *Wisconsin Property Assessment Manual* for additional information regarding property tax exemption.

SE	ECTION 1 – APPLICANT INFORMATION		
1.	Applicant Name		Date / /
2.	Applicant is Sole proprietorship WI Chapter  Other (please explain):	181 corporation   WI uninc	orporated nonprofit association
3.	Contact person:	4. Registered agent:	
	Address:	Address:	
	Telephone number(s):	Telephone number(s):	
	Relationship to applicant:		
5.	Mailing address and phone number of Applicant if different the	an Contact Person:	
6.	Identify each organizational officer, the officer's address, the organization. Use the space provided on page 4 or attach ad		n held within the requesting
7.	Please identify the use of the property:    Garage   Gara	Professional ISport/Entert	
8.	State the organization's purpose, mission, and primary goal:		
9.	Describe the services provided by the organization:		
10.	List the primary beneficiaries of the services:		
11.	Is there a fee charged, or revenue earned, for services provided If Yes, what is the amount of the fee charged or revenue earned.		S No
12.	Do you provide any free service? If Yes, explain:	☐ Yes	S No

PR-230 (R. 5-05) Wisconsin Department of Revenue

13.	What percent of recipients receive free service (on an annual basis)?		%
14.	Do you provide service to anyone at below market or reduced rates? If Yes, explain:	Yes	☐ No
15.	What percentage of annual recipients receive services at below or reduced rates?		%
16.	Are you under any obligation to provide services to those who cannot pay? If Yes, explain:	Yes	☐ No
17.	Does Applicant receive any subsidies, grants, or low or no interest loans to operate or otherwise provide its services? If Yes, identify sources and amounts and how monies are applied or used.	Yes	□ No
18.	How much of Applicant's annual gross income or revenue is derived from donations?	\$	
	What percentage is that of Applicant's total annual income or revenue?		%
SE	ECTION 2 – SUBJECT PROPERTY INFORMATION		
19.F	Property for which exemption is being applied ("Subject Property"): Address:		
	Tax parcel number: Number of acres:		
	Legal description:		
20.	Estimated fair market value of Subject Property: If based on an independent appraisal, identify the appraiser and the purpose of the appraisal below Appraiser:	\$/ s of/	/
21.	Purpose of Appraisal:  Owner of Subject Property:  If Owner is different from Applicant, explain and identify the relationship between Applicant and Own	ner.	
22.	Date Owner acquired Subject Property:	/	/
23.	Person or entity from whom Owner acquired Subject Property:		
24.	Date Owner first began using and occupying Subject Property:	/	/
25.	Date Applicant first began using and occupying the Subject Property:	/	/
	Explain precisely how Applicant actually uses the Subject Property:		
27.	Explain in detail why Applicant feels the Subject Property qualifies for property tax exemption. Ident reference and the statutory language supporting the exemption. Finally, describe precisely how approperty fit within that statutory language.		
SI	ECTION 3 – TENANT INFORMATION		
28.	Identify all persons and entities other than Owner who have the right to use and occupy any part of Include all tenants, licensees, and concessionaires of the Subject Property. Use the space provided additional pages as necessary. For each, include:	the Subject Product on page 4 or	operty. attach
	a. Name of tenant or occupant.		
	b. Their mailing address and phone number.		
	c. Their interest in the Subject Property.		
	d. A precise and detailed explanation of how they actually use the Subject Property.		
	e. The date from which they began occupancy of the Subject Property.		
	f. The monthly rate or fee they pay to use or occupy the Subject Property.		
	g. An explanation of how rent or other fees they pay to use and occupy the Subject Property are use	sed an annlied	
	h. The portion of the Subject Property they use or occupy.	ood an applied	•
	Indicate number of users other than owner, if there are no other users, enter "None". Number of other	er users:	
29.	Identify the percentage of the Subject Property that is used or occupied by persons other than owner	er	_%
30.	Was the subject Property used in an unrelated trade or business for which the Owner was subject to	Yes	☐ No

# SECTION 4 – ATTACHMENTS

# 31. ATTACH COPIES OF THE FOLLOWING DOCUMENTS:

#### A. Documents regarding applicant, owner, tenant(s), or occupant(s) of the Subject Property (where applicable):

- 1. Proof of non-profit status (e.g. Determination Letter under I.R.C. 501 (c) (3)).
- 2. Partnership Agreement, Association Documents, Articles of Incorporation, Charter and By-laws, including any amendments thereto.
- 3. Latest annual report filed with State Department of Financial Institutions.
- 4. Curriculum of educational courses offered.
- 5. Part II of Form 1023 (Application for Recognition of Exemption) filed with the Internal Revenue Service.
- 6. Form 990 (Return of Organization Exempt from Income Tax).
- 7. Form 990T (Exempt Organization Business Income Tax Return).
- 8. Ordination papers for the occupants if the Subject Property is to be considered eligible as housing for pastors and their ordained assistants, members of religious order and communities, or ordained teachers.
- Leases and subleases affecting the Subject Property or any part thereof, including all amendments thereto.
- 10. Concessionaire agreements, license agreements, and other documents regarding the use of occupancy of the Subject Property or any part thereof, including all amendments thereto.
- 11. Covenants, restrictions, rules and regulations (recorded or unrecorded), and all amendments thereto, affecting use or occupancy of the Subject Property or title thereto and all amendments thereto.
- 12. Mortgages (recorded or unrecorded) affecting the Subject Property.
- 13. Copy of the documents listed in 1 through 12 above as the same relate to any tenant or occupant of the property.
- 14. Any other information that would aid in determining exempt status.

#### B. Documents regarding the Subject Property:

- 1. Survey of the Subject Property. This includes certified survey maps and subdivision maps and plats.
- 2. An Appraisal of the Subject Property.
- 3. Deeds or instruments of conveyance by which organization acquired interest in the Subject Property.
- 4. Any other information that would aid in determining exempt status.

# **SECTION 5 – AFFIDAVIT**

Under penalties of perjury, I, on behalf of the above-named organization/Applicant, hereby certify that I am authorized to sign and submit this application, and that the information and documents submitted herewith are true and correct to the best of my knowledge and belief.

Signature	Name (printed)	Title	Date	Phone
STATE OF WISCONSIN COUNTY OF:				
Subscribed and sworn to be	efore me thisday of			_

Note: The following text is an excerpt form Stat., Sec. 70.11. Refer to current Wisconsin Statutes for the complete language or sections applicable to the exemption of property from taxation.

70.11 Property exempted from taxation. The property described in this section is exempted from general property taxes if the property is exempt under sub. (1), (2), (18), (21), (27) or (30); if it was exempt for the previous year and its use, occupancy or ownership did not change in a way that makes it taxable; if the property was taxable for the previous year, the use, occupancy or ownership of the property changed in a way that makes it exempt and its owner, on or before March 1, files with the assessor of the taxation district where the property is located a form that the department of revenue prescribes or if the property did not exist in the previous year and its owner, on or before March 1, files with the assessor of the taxation district where the property is located a form that the department of revenue prescribes. Leasing a part of the property described in this section does not render it taxable if the lessor uses all of the leasehold income for maintenance of the leased property, construction debt retirement of the leased property or both and if the lessee would be exempt form taxation under this chapter if it owned the property. Any lessor who claims that leased property is exempt from taxation under this chapter shall, upon request by the tax assessor provide records relating to the lessor's use of the income from the leased property.

Additional information:

# REQUEST FOR EXEMPTION OF RENEWABLE ENERGY SYSTEM

File with assessor on or before March 1.

Please Return to:	

# **INSTRUCTIONS**

COMPLETE THIS FORM AND SUBMIT IT TO THE ASSESSOR OF THE TAXATION DISTRICT IN WHICH YOUR SYSTEM IS LOCATED BEFORE MARCH 1, FOLLOWING THE JANUARY 1 ASSESSMENT DATE FOR WHICH THE EXEMPTION IS CLAIMED.

# The Wisconsin laws provide:

Section 70.111(18) SOLAR AND WIND ENERGY SYSTEMS. Solar energy systems and wind energy systems. In this subsection, "solar energy system" means equipment which directly converts and then transfers or stores solar energy into usable forms of thermal or electrical energy, but does not include equipment or components that would be present as part of a conventional energy system or a system that operates without mechanical means. In this subsection, "wind energy system" means equipment which converts and then transfers or stores energy from the wind into usable forms of energy, but does not include equipment or components that would be present as part of a conventional energy system.

not include equipment or	components that wou	ld be present as part	of a conventional energ	ıy system.	
Town Village	e City of		County		
Name of Owner			Telepho	one Number	
Owner's Address					
Address of Property as it App	pears on the Assessment F	Roll			
Legal Description of Property	on Which System is Loca	ited			
	•	SYSTEM DESCRI	PTION		
Type of System:	Active Solar	Wind	Date Installed:		
System Construction:	Manufactured (	(by whom)			
Homebuilt Combination (explain)					
System Usage:	Space Heating	Domestic I	Hot Water Heating	Electrical	
Other (explain)			_		
I hereby certify that the a	bove information is tru	e and correct to the	best of my knowledge.		
Signature			Date		

PR-303 (R. 10-99) Wisconsin Department of Revenue







# TAX EXEMPTION REPORT FOR

(Year)

# THIS FORM MUST BE FILED WITH THE LOCAL CLERK NO LATER THAN MARCH 31 in even numbered years (sec. 70.337, Wis. Stats.)

(See instructions on Reverse Side)

1. Name of Organizaton					
2. Address of Organization		3. Purpose	of Organization		
4. Location of Property					
☐ Town ☐ Village ☐ City	v of				County
5. Street Address of Property		6. Date Ac	quired (mm/dd/ccyy)	7. Number of Ac	cres
3. Parcel Number					
9. Legal Description					
Purpose of Property Check the box that best describe	os the property	11 Fetir	nated Fair Market Val	ue of Parcel Check box t	that heet annrovimate
See instructions if parcel has more than one building pu		the v		nts and land of property	
	Exemption Under	10.		_	
Church/Religious	Wis. Stat.		. \$1.00 - \$10,000	6. \$1,000	),001 - \$3,000,000
Place of Worship	* /		. \$10,001 - \$100,000	7. \$3,000	0,001 - \$6,000,000
Other(Explain)	_ s. 70.11( )		. \$100,001 - \$200,00	00	),001 - \$12,000,000
Educational (Incl. religious)			. \$200,001 - \$500,00	n	00,001 - \$25,000,000
Grades K-12.	s. 70.11(4)				
Private College	· /		. \$500,001 - \$1,000,	000 10. OVEF	R \$25,000,000
Other(Explain)	_ s. 70.11( )	12 Leas	ing of Property Was	any portion of this proper	rty leased during the
Medical Facility			ding two years?	any portion of this proper	ity leased during the
Non-Profit Hospital (Incl. religious)		1	lo Yes		
Medical Research Foundation  Other	` '			sed, percentage of proper	ty, lessee, and
(Explain)	,	now	ease payment was us	eu.	
Housing					
Nursing Home (Incl. religious)					
Retirement Home (Incl. religious)	ss. 70.11(3a),(4) ss. 70.11(3a),(18),(19),(	\			
(Explain)	55. 70.11(3a),(10),(19),(	'			
Public Benefit					
YMCA/YWCA, Scouts, Boys' Club, Youth Hockey,	ss. 70.11(10),(12),(32)				
Lions Camp, Bible Camp, Camp for Handicapped, Women's Club, Historical Society, Library Assoc.,	ss. 70.11(10m),(11),(22) ss. 70.11(4),(31m)				
Fraternal, Labor/Farmers' Temple, Agri Fair,	ss. 70.11(4),(5),(16),(17)				
Nonprofit Radio, Theatre, Art Gallery,	ss. 70.11(14),(29),(29m)				
Sports and Entertainment Facility/Stadium,	ss. 70.11(31)(36)				
Humane Society,	ss. 70.11(28)	12 Unro	ated Trade or Busine	000	
Historical Site, Public Trust	ss. 70.11(9),(20),(34),(35)			ess In unrelated trade or busir	ness for which the
Other(Explain)	_ ss. 70.11( )	owne	r was subject to taxati	on under section 511 to 5	
(Lapiairi)			nue Code?		
		Ye	es No	T	
14. Name and Title	15. Signature			16. Telephone	
				( ) –	
17. Address	1	State	Zip	18. Date (mm/dd/ccyy)	

## **INSTRUCTIONS**

- This form should be completed by the property owner or representative and filed with the municipal clerk by March 31, in <u>even</u> numbered years (sec. 70.337, Wis. Stats.)
- Only properties exempt under sec. 70.11, Wis. Stats. are required to file this form (review list of properties at bottom of this page that are not required to be reported).
- NAME OF ORGANIZATION Enter the organization that owns the exempt property.
- 2. ADDRESS OF ORGANIZATION Enter the address of the administrative office or headquarters.
- 3. PURPOSE OF ORGANIZATION State the primary purpose of this organization.
- 4. LOCATION OF PROPERTY Enter the taxation district and county in which the exempt property is located.
- 5. ADDRESS OF PROPERTY Enter the number and street name at which the exempt property is located.
- 6. Enter date property was acquired.
- 7. Enter number of acres of exempt property.
- 8. PARCEL NUMBER Enter the parcel number as shown in the assessment roll.
- 9. LEGALDESCRIPTION Enter the description of the property as shown on the deed or in the assessment roll.
- 10. PURPOSE/USE OF PROPERTY Check the appropriate box that describes the use of the property. REVIEW ALL CATEGORIES BEFORE SELECTING APPROPRIATE BOX. Check only 1 box. If the parcel has more than 1 building put to different uses, report each use in a separate form. If all buildings on parcel are put to same use, submit only 1 report. If a parcel has a single building that is put to more than one use, report the predominant use.

EXAMPLE: A parcel with 3 buildings – a church, parsonage and school – would submit 3 forms since the parcel has 3 different uses: Place of Worship, Housing (Other), Educational (K-12).

EXAMPLE: A parcel with 2 buildings – a church and a separate fellowship hall – would file 1 form since the fellowship hall serves the same purpose as the place of worship.

EXAMPLE: A parcel with a retirement home and a nursing home in the same <u>building</u> would indicate predominant use

EXAMPLE: A parcel with 2 buildings – a nursing home and a <u>separate</u> retirement home – would file 2 forms – one for the nursing home and one for the retirement home.

- 11. ESTIMATED FAIR MARKET VALUE OF PROPERTY Check the box that best approximates the value of the buildings and land described in Question 10.
- 12. LEASING OF PROPERTY Indicate if the property was leased during the preceding 2 years. Describe the portion leased, the name of lessee, and how the organization used the lease payments. Attach additional sheets if necessary.
- 13. UNRELATED TRADE OR BUSINESS Indicate if the property was used in a trade or business for which the owner was subject to taxation under Sections 511 to 515 of the IRC as defined in sec. 71.22(4m), Wis. Stats.

NOTE: If you check yes, you must also complete form PC-227.

14-18. NAME, TELEPHONE, ADDRESS – Enter the name, title, telephone number, and address of the person completing this form. Sign and date the form. File with local clerk by March 31 in <a href="even">even</a> numbered years.

#### THE FOLLOWING TAX EXEMPT PROPERTIES ARE NOT REQUIRED TO BE REPORTED:

- Property owned by the Federal Government, State Government, County Government, Municipal Government
- Cemeteries, exempt under sec. 70.11(13), Wis. Stats.
- Archeological sites, exempt under sec. 70.11(13m), Wis. Stats.
- Manure storage facilities, exempt under sec. 70.11(15), Wis. Stats.
- Secondary containment structures used to prevent leakage of liquid fertilizer or pesticides, exempt under sec. 70.11(15m), Wis. Stats.
- Treatment plant and pollution abatement equipment, exempt under sec. 70.11(21), Wis. Stats.
- All perennial plants that produce an annual crop, exempt under sec. 70.11(30), Wis. Stats.
- Property of housing authorities exempt under sec. 70.11(18), Wis. Stats. if a payment in lieu of taxes is made for that property.
- · Lake beds owned by the State
- Highways, as defined in sec. 340.01(22), Wis. Stats.
- Utility property assessed under Chapter 76
- State and county forests
- School districts
- Technical college districts



# Print

Clear	
-------	--

# MULTI-PARCEL TAX EXEMPTION REPORT FOR

(Enter Year)

THIS FORM MUST BE FILED WITH THE MUNICIPAL CLERK NO LATER THAN MARCH 31, in <u>even</u> numbered years (sec. 70.337, Wis. Stats.)

(See instructions on reverse side)

						(366	HISHUCHORS	S OII I GV	erse side)
1. Name of Organization			2. Purpose of Organization						
3. Address of Organization			4. Check appropriate box exempt property is loca  Town  Village of:  City	ited:					
5. Property Address	6. Parcel Number or Legal Description	7. Date Acquired (mm/dd/ccyr	8. Parcel Use (See instructions)	Fai	D. Estimat r Market \ Categor re instruc	Value v	10. Was Pr Leased in 2 Years (See instru	Last s?	11. Property Used in a Trade/Business Where Owner was Subject to Unrelated Business Income Under sec. 511-515 of IRC in Last 2 Years?
							Yes No		☐ Yes ☐ No
							Yes No		☐ Yes ☐ No
							Yes No		☐ Yes ☐ No
							Yes No		☐ Yes ☐ No
							Yes No		Yes No
							☐ Yes ☐ No		Yes No
							Yes No		☐ Yes ☐ No
12. Name and Title		13. Signature	·	'		'		14. Teler	) –
15. Street Address					State	Zip		16. Date	3

#### INSTRUCTIONS

- This form should be completed by the property owner or representative and filed with the municipal clerk by March 31, in <u>even</u> numbered years (sec. 70.337, Wis. Stats).
- Only properties exempt under sec. 70.11, Wis. Stats. are required to be reported on this form. See list of properties at bottom of this page that are not required to be reported.
- NAME OF ORGANIZATION Enter the organization that owns the exempt property.
- 2. PURPOSE OF ORGANIZATION State the primary purpose of this organization.
- 3. ADDRESS OF ORGANIZATION Enter the address of the administrative office or headquarters.
- 4. LOCATION OF PROPERTY Enter the taxation district and county in which the exempt property is located.
- ADDRESS OF PROPERTY

   Enter the number and street name at which the exempt property is located.
- PARCEL NUMBER OR LEGAL DESCRIPTION Enter the parcel number as shown in the assessment roll or the legal description of the property as shown on the deed or in the assessment roll.
- PURPOSE/USE OF PROPERTY Using the categories below, indicate the use of the property. REVIEW ALL CATEGORIES BEFORE SELECTING. If parcel has more than 1 building and all buildings are put to same use, report only 1 use. If the parcel has more than 1 building put to different uses, report each use. If a building has more than one use, report predominant use. [SEE EXAMPLES IN NEXT COLUMN]

CODE FOR **PURPOSE** ANSWERING #8 CHURCH/RELIGIOUS OTHER (do not report housing or schools under this category) . . . . CHURCH-OTH **EDUCATIONAL** ..... EDU-K-12 **GRADES K-12** OTHER . . . . . EDU-OTH MEDICAL FACILITY NON-PROFIT HOSPITAL (incl. religious) . . . . . . . . HOSPITAL MEDICAL RESEARCH FOUNDATION. MED RSCH OTHER .....MED-OTH NURSING HOME (incl. religious) . . . . . . . . . . NURSING OTHER (Incl. religious)......HOUSE-OTH **PUBLIC BENEFIT** YMCA/YWCA, SCOUTS, BOYS' CLUB, YOUTH HOCKEY. LIONS CAMP, BIBLE CAMP, CAMP FOR HANDICAPPED, WOMEN'S CLUB, HISTORICAL SOCIETY, LIBRARY ASSOC., FRATERNAL, LABOR/FARMERS' TEMPLE, AGRI FAIR, NONPROFIT RADIO, THEATRE, ART GALLERY, SPORTS AND ENTERTAINMENT FACILITY/STADIUM. HUMANE SOCIETY, HISTORICAL SITE, PUBLIC TRUST ..... BENEFIT OTHER .....OTHER

EXAMPLE: a parcel with 3 buildings – a church, parsonage and school –would indicate the 3 different uses for that parcel: WORSHIP, HOUSE-OTH, EDU-K-12.

EXAMPLE: a parcel with 2 buildings – a church and a separate fellowship hall – would indicate 1 use – WORSHIP – since the fellowship hall serves the same purpose as the place of worship.

EXAMPLE: a parcel with a retirement home and a nursing home in the same <u>building</u> would indicate predominant use only.

EXAMPLE: a parcel with 2 buildings – a nursing home and a <u>separate</u> retirement home – would indicate 2 uses – NURSING and RETIRE.

ESTIMATED FAIR MARKET VALUE OF PROPERTY – Indicate
by entering the number 1 through 10, the value category that best
approximates the value of the buildings and land described in
Question 8. Enter the number of the value category for property
under <u>each</u> use.

 1. under \$10,000
 6. \$1,000,001 - \$3,000,000

 2. \$10,001 - \$100,000
 7. \$3,000,001 - \$6,000,000

 3. \$100,001 - \$200,000
 8. \$6,000,001 - \$12,000,000

 4. \$200,001 - \$500,000
 9. \$12,000,001 - \$25 million

 5. \$500,001 - \$1,000,000
 10. Over \$25 million

- 10. LEASING OF PROPERTY Indicate if the property was leased during the preceding 2 years. If yes, describe the portion leased, the name of lessee, and how the organization used the lease payments on an addendum.
- 11. UNRELATED TRADE OR BUSINESS Indicate if the property was used in a trade or business for which the owner was subject to taxation under Sections 511 to 515 of the IRC as defined in sec.71.22(4m), Wis. Stats.

NOTE: If yes, you must also complete form PC-227.

12-16. NAME, TELEPHONE, ADDRESS – Enter the name and title, telephone number, and address of the person who filled out this form and who can be contacted. Sign and date the form. File with municipal clerk.

#### THE FOLLOWING TAX EXEMPT PROPERTIES ARE NOT REQUIRED TO BE REPORTED:

- Property owned by the Federal, State, County, or Municipal Governments.
- Cemeteries exempt under sec. 70.11(13), Wis. Stats.
- Archeological sites exempt under sec. 70.11(13m), Wis. Stats.
- Manure storage facilities exempt under sec. 70.11(15), Wis. Stats
- Secondary containment structures used to prevent leakage of liquid fertilizer or pesticide exempt under sec. 70.11(15m), Wis. Stats.
- Treatment plant and pollution abatement equipment exempt under sec. 70.11(21), Wis. Stats.
- All perennial plants that produce an annual crop exempt under sec. 70.11(30), Wis. Stats.
- Property of housing authorities exempt from taxation under sec. 70.11(18), Wis. Stats. if a payment in lieu of taxes is made
- · Lake beds owned by the State
- Highways, as defined in sec. 340.01(22), Wis. Stats.
- Utility property assessed under Chapter 76
- · State and county forests
- · School districts
- · Technical college districts

Save



(See instructions on bottom of form)



# TAXATION DISTRICT EXEMPTION SUMMARY REPORT FOR

\_\_\_\_\_ For \_\_\_ Town \_\_\_ Village \_\_\_ City of \_\_\_\_\_\_ , \_\_\_\_\_\_\_,

(sec. 70.337(2), Wis. Stats.)

Co I	Mun Tol _	IOWII	village	Oity Oi	(Name of Ta	xation District)	,	(Nam	ne of County)		
Indicate number of properties by of property within each value cat	purpose egory.				VALUE CAT	EGORIES					
	1	2	3	4	5	6	7	8	9	10	
PURPOSE OF PROPERTY	\$1-\$10,000	\$10,001 - \$100,000	\$100,001 - \$200,000	\$200,001 - \$500,000	\$500,001 - \$1,000,000	\$1,000,001 - \$3,000,000	\$3,000,001 - \$6,000,000	\$6,000,001 - \$12,000,000	\$12,000,001 - \$25,000,000	OVER \$25,000,000	Total No. of Properties
WORSHIP											0
CHURCH-OTH											0.00
EDU, K-12											0
COLLEGE											0
EDU-OTH											0
HOSPITAL											0
MED RSCH											0
MED-OTH											0
NURSING											0
RETIRE											0
HOUSE-OTH											0
BENEFIT											0
OTHER											0
TOTAL NO. OF PROPERTIES	0	0	0	0	0	0	0	0	0	0	0

Name of Clerk (please print or type)	Telephone Number			
	( ) –			
Signature	Date (mm/dd/ccyy)			

#### **INSTRUCTIONS**

Enter the number of exempt properties in your municipality in each value range by purpose or use of property. You can gather this information from the PC-220 forms which are filed by the property owner. A parcel with more than 1 building and more than 1 use should be recorded for each use. Example: For a parcel with a church valued at \$500,000 and a parsonage valued at \$150,000 enter 1 property in the 4th value category under WORSHIP and enter 1 property in the 3rd value category under HOUSE-OTH.

Enter the total number of properties by organization category in the right hand column.

Enter the total number of properties within each value range in the total line at the bottom.

Enter the name and telephone number of the person completing this form.

Note: You should send form PC-227 to organizations reporting to be subject to taxation under sections 511 to 515 of the IRC (see sec. 70.339, Wis. Stats.).

Complete and mail this form by July 1 in even numbered years to:

Wisconsin Department of Revenue Bureau of Property Tax 6-97 Local Government Services Section PO Box 8971 Madison, WI 53708-8971

# Use the tab key to navigate

# STATE OF WISCONSIN

Save	Print	

Clear	
-------	--

**Property Tax Year** 

20



Failure to file this form with the assessor by March 1 may result in a fine of up to \$500 and/or a loss of exempt status.

# LOW-INCOME HOUSING EXEMPTION PROPERTY OWNER'S CERTIFICATION OF OCCUPANCY

This form must be filed with the assessor by March 1 to qualify for a property tax exemption as low-income housing (Sec. 70.11(4a)(g)1, Wis. Stats.). When evaluating this form, the assessor may request a list identifying each unit that was occupied on January 1, the income category that applies to that particular unit, a copy of the housing contract, and any other information necessary to determine eligibility. (Sec. 70.11(4a)(g)4, Wis. Stats.)

SECTION 1 - APPLICANT INFORMATION							
Project Name							
Project Address (street address)							
City	State	Zip	County				
Contact Person	Phone		Email address				

### SECTION 2 - INCOME LIMITS

When completing this section, give totals for all sites included in the project\*. Use the HUD income limits for the current tax year when completing items 1-4 below. Income limits are available by county on the following HUD web site: www.huduser.org/datasets/il.html

		# of Units	% of Total Units	Interna	I Use O	nly
1.	Total number of units in this project (all sites)			75% Test	Door	Fail
2.	Occupied by persons above the HUD income limit for low income housing. To calculate percentage, divide units on line 2 by the total units on line 1		0.00%	20% Test	Pass Pass	Fail
3.	Occupied by, or vacant and only available to, persons at or below the HUD very-low income limit. To calculate percentage, divide units on line 3 by total units on line 1		0.00%	40% Test	Pass	Fail
4.	Occupied by, or vacant and only available to, persons whose income falls at or below 120% of the HUD very-low income limit. To calculate percentage, divide the units on line 4 by the total units on line 1		0.00%	10/30 Acres	Pass	Fail
	TTE The sum of lines 2, 3 and 4 may be greater than to mber of units because line 4 includes units identified in item			Taxa	able	
			To Page 2	Part	ially Exe	mpt
* A	project is defined as all the sites covered under a single co	Exempt				

SECTION 3 - F	PROJECT TYPE	
On January 1 this pre	operty was under contract with the following agency	to provide low-income housing:
WHEDA (proje	ect in existence prior to January 1, 2008)	
WHEDA (proje	ect <i>not</i> in existence prior to January 1, 2008)	
Department of	Housing and Urban Development (HUD)	
Department of	Agriculture, Rural Development	
Other:		
Contract #	Contract effective dates	
Contract #	Contract effective dates	
Submit a copy of the	contract if this is a new exemption request or if the	contract has been modified in the past year.
, ,		, ,
SECTION 4 - S	SITE INFORMATION (Complete this section if the	re are multiple sites under the same contract.)
This project has mult	iple sites within the municipality (list address and unit	t information for each site)
Site 1 Address		Parcel number(s)
	<ul> <li>Enter total units at this site occupied by persons above HUD low income limits</li> </ul>	
Site 2 Address		Parcel number(s)
	Enter total units at this site appunied by	
	Enter total units at this site occupied by persons above HUD low income limits	
Site 3 Address		Parcel number(s)
	Enter total units at this site occupied by	
Cita 4 Address	persons above HUD low income limits	Darcel number(e)
Site 4 Address		Parcel number(s)
	Enter total units at this site occupied by	
Site 5 Address	persons above HUD low income limits	Parcel number(s)
	← Enter total units at this site occupied by persons above HUD low income limits	
Section 70.11(4a), W	Vis. Stats., limits acreage for a project to no more th	nan 30 acres within a single municipality and no
` ,	at a given site. Projects exceeding these limits may	
SECTION 5 - 0	CERTIFICATION	
I certify that the infor	mation submitted on this form reflects that provided	to the appropriate federal or state agency.
Owner's or Representativ	<u> </u>	Title
Signature of Owner or Re	epresentative	Date

# UNRELATED BUSINESS INCOME REPORT (s. 70.339, Wis. Stats.)

See instructions on reverse side

Submit to taxation district of	lerk on or before	re March 15					
Name of Owner			Address of Ow	rner		Telephone Number	
Name of Agent or Represent	ative		Address of Agent or Representative				Telephone Number
Type of Organization				Purpose of O	rganization		
Check proper box and enter  Town	name of taxation	district and co	ounty in which e	xempt property	is located:		
☐ Village OF: ☐ City					County		
Legal Description (attach add	ditional sheets if	necessary)			County		Acres
		• •					
Parcel Number			Address of	Property			
Describe the property used in	trade or busines						
Structure Use	Age	Total	Sq. Ft. of Floor	Area	Stories	Туре	of Construction
Describe the activities engag		the trade or bu	usiness:	1		'	
(attach additional sheets if n	ecessary)						
What percentage of the organ	nization's income	is attributable	to the trade or I	business?			
What percentage of time is th	e property used	for the trade or	r business?				
Cianatura						Data	
Signature						Date	

#### INSTRUCTIONS

This form must be completed **annually** by all exempt organizations that own property used during the past year in a trade or business for which the owner of the property was subject to taxation under sections 511 to 515 of the Internal Revenue Code as defined in s. 71.22(4m), Stats. This form must be filed with the taxation district clerk by March 15.

Name of Owner - The owner of the exempt property.

Address of Owner - The address of the administrative office or headquarters.

Name, Address, and Telephone Number of the Agent or Representative - The name, address, and telephone number of a person who can be contacted concerning the use of the property in a trade or business.

**Type of Organization** - Refers to a natural person, firm, partnership, joint venture, joint stock company, association, public or private corporation, the state of Wisconsin, and all political subdivisions, cooperative, estate, trust, receiver, executor, administrator, fiduciary, and any representative appointed by order of any court or otherwise acting on behalf of others.

**Purpose of Organization** - Refers specifically to the purpose of the organization exempted by statute, example: church, bible camp, nursing home, women's club, etc.

**Location of Property** - The taxation district and county in which the exempt property is located.

Legal Description - The description of the property as shown on the deed or in the assessment roll.

Parcel number - The parcel number as shown on the assessment roll.

Address of Property - The number and street name at which the exempt property is located.

#### **DESCRIPTION OF PROPERTY USED IN TRADE OR BUSINESS:**

**Structure Use-** Indicate the use of each structure or part of structure used to conduct the trade or business.

**Age** - The date the structure was built. If unknown, give best estimate.

**Total Sq. Ft. of Floor Area** - The total square feet of floor area. Multiply the length times the width using exterior dimensions for each floor (include basement area).

Stories - The number of stories for each structure.

**Type of Construction** - Examples of construction: wood frame, steel frame, reinforced concrete.

**Description of activities engaged in to conduct the trade or business** - Refer specifically to the type of activity that generated unrelated business income. **Include the amount of income generated.** 

**Note:** If you do not file this form by the due date, you will be notified by certified mail that failure to file the form is subject to penalty. If you do not file this form within 30 days after notification, you are subject to a penalty of \$10 for each succeeding day on which the form is not received by the taxation district clerk. The maximum amount of the penalty is \$500.

Date:										
To:		From:								
Re:	Re: Notice of Change to Reported Exempt Computers Account #:									
compu	e hereby notified of the change in the exemption ters which impacts your assessment for the year charge of. The following equipment is not consider	on persona	al property you own or							
	Type of Equipment	Item Assessed As	Assessed Value on the Roll							

If you wish to contest this decision regarding exemption as computers under s.70.11(39), Wis. Stats., please see the reverse side.

PR-307 (R. 9-03) Wisconsin Department of Revenue

## **SELECTED COMPUTER EXEMPTION STATUTES**

**70.11(39) Computers.** If the owner of the property fulfills the requirements under s.70.35, mainframe computers, mini-computers, personal computers, networked personal computers, servers, terminals, monitors, disk drives, electronic peripheral equipment, tape drives, printers, basic operational programs, systems software, and prewritten software. The exemption under this subsection does not apply to custom software, multifunction fax machines, copiers, equipment with embedded computerized components or telephone systems, including equipment that is used to provide telecommunications services, as defined in s.76.80(3).

**70.35(2)** The return shall be made and all the information therein requested given by such person on a form prescribed by the assessor with the approval of the department of revenue which shall provide suitable schedules for such information bearing on value as the department deems necessary to enable the assessor to determine the true cash value of the taxable personal property, and of the personal property that is exempt under s.70.11(39) and (39m), that is owned or in the possession of such person on January 1 as provided in s.70.10.

**73.06(3)** All disputes between the department, municipalities and property owners about the taxability or value of property that is reported . . . shall be resolved by using the procedures under s.70.995(8).

# **APPEAL PROCEDURES UNDER 70.995(8)**

After discussion of this notice with your local assessor, should you wish to appeal your assessment, notify the **State Board of Assessors, Wisconsin Department of Revenue, MS 6-97, PO Box 8971, Madison, Wisconsin 53708-8971.** Your objection must be made on a form prescribed by the Wisconsin Department of Revenue and must be filed with the State Board of Assessors within 60 days of issuance of the assessment notice. Two copies of all information to be used in the appeal, must also be received within 60 days. The prescribed form for objections may be obtained from the State Board of Assessors (608-266-1147) or the Property Tax Assessment Office for your district.

```
      Western Dist. – Eau Claire
      (715) 836-4925
      Central Office – Madison
      (608) 266-1147

      Southern Dist. – Madison
      (608) 267-2163
      Northeastern Dist. – Green Bay
      (920) 448-5191

      Metro Dist. – Milwaukee
      (414) 227-4456
      Lake Winnebago Dist. – Fond du Lac
      (920) 929-2962
```

**NOTE:** A non-refundable filing fee (made payable to "Wis. Department of Revenue") must accompany your appeal. The fee is \$45 for each objection form submitted. The fee is required "unless a fee has been paid in respect to the same piece of property and that appeal has not been finally adjudicated."

NOTICE OF ASSESSMENT This is not a Tax Bill In accordance with Section 70.365 of the Wisconsin Statutes, you are hereby notified of your assessment for the current year 20 on the property described.  IF YOU WISH TO CONTEST THIS ASSESSMENT, SEE THE REVERSE SIDE.  1. Gain in territory by annexation 2. Higher land use, new plats, land improvements, and new construction 3. Property formerly assessed as personal property  For 4. Property formerly exempt now assessed  Change 5. Increase due to revaluation 6. Shift in classification 7. Loss in territory by annexation	Town, Village, or City of:  Parcel No.:  Legal Description or Property Address:					
8. Property destroyed, removed, or reduced utility 9. Property formerly assessed now exempt 10. Decrease due to revaluation	Year Land Improvements Total 20 20					
	Total Assessment Increase / Decrease  Open Book Date and Time:  Board of Review / Assessors Date and Time:  Meeting Location:  Clerk, Board of Review & Phone:  Assessor & Phone:					
PR-301A (R. 11-07)						

### SUGGESTED CONSTRUCTION SPECIFICATIONS

This format is designed to fit into a No. 10 window envelope with the window being 3-3/4" x 1-1/8" in size and placed 3/4" from the left end of the envelope and 1/2" from the bottom. Note: Larger window envelope opening will display portions of the form to the right and below the maximum address field causing Post Office sorting errors.

Ink: Black

Paper: 20 lb., white

- 1. 9-1/4" x 3-2/3", 2 part snapset with 3/4" stub, detaches to 8-1/2" x 3-2/3", carbon interleaf or carbonless
- 2. 8-1/2" x 3-2/3", 2 ply padded carbonless
- 3. 9-7/8" x 3-2/3", 2 part continuous with vertical perforations 11/16" from left and 11/16" from right to detach at 8-1/2" x 3-2/3"
- 4. 8-1/2" x 3-2/3" flat form

#### **Assessment Objection Procedure**

Wisconsin statutes require all taxable property except agricultural, agricultural forest and undeveloped to be assessed at full market value as of January 1 each year. The courts have determined that assessments at a percentage of full market value are acceptable when applied uniformly. Therefore, to determine if your assessment is fair, you must analyze it in relation to full market value. This is done by dividing your assessment by the general level of assessment for your municipality. You should contact the assessor to find out the general level of assessment.

If you feel your assessment is unfair, the first step is to discuss it with your municipal assessor. If you still wish to appeal your assessment, you will need to file a written or oral intent to object with the municipal clerk at least 48 hours before the opening of the Board of Review. In addition, you must complete an approved objection form and file it with the clerk of the Board of Review prior to or within the first two hours of the Board's first scheduled meeting.

In cities with a Board of Assessors, assessment objections are first made to this Board. If you are dissatisfied with the Board of Assessors' determination, an appeal can be made to the Board of Review. If you wish to appear at the Board of Review, notify the assessor in writing within 10 days of receiving the Board of Assessors' determination notice.

Boards of Review operate like a court. Their function is not one of valuation, but of deciding the validity of the facts presented orally before them. You or your representative may testify concerning your assessment objection. You must prove that your property is inequitably assessed when compared to the general level of assessment within your tax district.

NOTE: The Notice of Assessment is required when an assessment has changed from the prior year. Therefore, many municipalities do not send Notices of Assessment every year. Not receiving a notice does not prevent you from objecting to your assessment. However, if you desire to appeal your assessment in any year, your appearance at that year's Board of Review hearing is extremely important. Most subsequent avenues of appeal require that you first attend the Board of Review. Therefore, always verify your assessment annually **prior** to the Board of Review. The appeal process is explained in the "Property Assessment Appeal Guide for Wisconsin Real Property Owners." If you would like a copy, please contact the Department of Revenue, Assessment Practices, Box 8971, Madison WI 53708-8971. Property tax publications can be found at the following Web address: http://www.revenue.wi.gov under publications.

NOTICE OF PERSONAL PROPERTY ASSESSMENT		Town, Village, or City of:		
This is not a Tax Bill  You are hereby netified of your acceptant for the year 20				
You are hereby notified of your assessment for the year 20 on personal property you own or in your charge. IF YOU WISH TO CONTEST	г	Location of Personal Property (Address):		
THIS ASSESSMENT, SEE THE REVERSE SIDE.	•			
1. New Account				
2. Doomage		Total Assessed Value of Personal Property \$		
3. Other		The Wisconsist Law Devides		
NOTE: A "doomage" assessment is an estimated assessment, based on the	Э	The Wisconsin Law Provides: <b>S. 70.34</b> - All articles of personal property be valued by the assessor upon actu	ıal view and	
best information obtainable when a person fails to file or files an incomplete	Э	if the assessor has reason to believe that such person has other personal property.	he shall add	
Statement of Personal Property as required by law.		to such aggregate valuation of personal property an amount which, in his judgment, will rende such aggregate valuation a just and equitable valuation of all personal property liable to taxation belonging to such person		
		S. 70.35(4) - Any person, firm or corporation who fails, neglects or refuses to meturn of personal property required by this section shall be denied any right of aba board of review unless they shall make such return to such board of review	atement by the	
		Open Book Date and Time:		
		Board of Review/Assessors Date and Time:		
		Meeting Location:		
		Clerk of the Board of Review:		
		Clerk Phone:		
PR-299 (R. 10-07)		Assessor:		
		Assessor Phone:		

# SUGGESTED CONSTRUCTION SPECIFICATIONS

This format is designed to fit into a No. 10 window envelope with the window being 3-3/4" x 1-1/8" in size and placed 3/4" from the left end of the envelope and 1/2" from the bottom.

Ink: Black

Paper: 15 to 20 lb., white

- 1. 9-1/4" x 3-2/3", 2 part snapset with 3/4" stub, detaches to 8-1/2" x 3-2/3", carbon interleaf or carbonless
- 2. 8-1/2" x 3-2/3", 2 ply padded carbonless
- 3. 9-7/8" x 3-2/3", 2 part continuous with vertical perforations 11/16" from left and 11/16" from right to detach at 8-1/2" x 3-2/3"
- 4. 8-1/2" x 3-2/3" flat form

### ASSESSMENT OBJECTION PROCEDURE

By law, the standard for personal property valuation is "true cash value." To determine if your assessment is fair, you must analyze it in relation to its "true cash value." Your personal property assessment in relation to its "true cash value" should be at the same level of assessment as the municipality's real property. To check this, contact your assessor to find out the level of assessment.

If you feel your assessment is unfair, the first step is to discuss it with your municipal assessor. If you still wish to appeal your assessment, you will need to file a written or oral intent to object with the municipal clerk at least 48 hours before the opening of the Board of Review. In addition, you must complete an approved objection form and file it with the clerk of the Board of Review prior to or within the first two hours of the Board's first scheduled meeting.

In cities with a Board of Assessors, assessment objections are first made to this Board. If you are dissatisfied with the Board of Assessor's determination, an appeal can be made to the Board of Review. If you wish to appear at the Board of Review, notify the assessor in writing within 10 days of receiving the Board of Assessors' determination notice.

Boards of Review operate like a court. Their function is not one of valuation, but of deciding the validity of the facts presented orally before them. You or your representative may testify concerning your assessment objection. You must prove that your property is inequitably assessed when compared to the general level of assessment within your tax district.

The Department of Revenue has completed "A Guide for Property Owners" which explains the general property tax system. If you would like a copy, please contact the Department of Revenue, Assessment Practices, Box 8971, Madison, WI 53708-8971. Property tax publications can be found at the following web address: http://www.revenue.wi.gov under publications.

## **OBJECTION FORM FOR REAL PROPERTY ASSESSMENT**

Section 70.47(7)(a), Wisconsin Statutes states "No person shall be allowed in any action or proceedings to question the amount or valuation of property unless such written objection has been filed and such person in good faith presented evidence to such board in support of such objection and made full disclosure before said board . . ."

**Note:** The Board of Review can hear only sworn oral testimony regarding the value of the property. It cannot hear protests regarding the amount of property taxes or questions of exemption. The best evidence of the value of your property is a recent arm's-length sale of your property. The next best evidence is recent arm's length sales of comparable property. If there are no sales of your property or comparable property, you should present other evidence that indicates the value of your property. This would include cost, income, appraisals, and sales of like property.

Property Owner's Name				Agent Name (if applicable)					
Ov	vner's Mailing Address		Agent's Ma	illing Address					
Ov	Owner's Telephone Number  Agent's Telephone Number								
	ase provide the following information on the proper	-	ssment to wi	nich you are objecting. (Attach a	dditional sheets, if necessary.)				
	Property Address								
2.	Legal Description or parcel number from the curre	ent assessment r	oll						
3.	Total Property Assessments								
	Please explain why you think the above assessed								
5.	In your opinion, what was the taxable value of this								
	If this property contains acreage that is not in a ma	arket value class	s, provide a f	urther opinion of the taxable val	ue breakdown:				
	STATUTORY CLASS	ACRES		\$ PER ACRE	FULL TAXABLE VALUE				
	Residential Total Market Value								
	Commercial Total Market Value								
	Agricultural Classification: # of Tillable Acres		@	\$ acre use value					
	# of Pasture Acres		@	\$ acre use value					
	# of Specialty Acres		@	\$ acre use value					
	Undeveloped Classification # of Acres		@	\$ acre @ 50% of Market Value	е				
	Agricultural Forest Classification # of Acres		@	\$ acre @ 50% of Market Value	е				
	Forest Classification # of Acres		@	\$ acre @ Market Value					
	Class 7 "Other" Total Market Value			Market Value					
	Managed Forest Land Acres		@	\$ acre @ 50% of Market Value	е				
	Managed Forest Land Acres		@	Market Value					
	Check the method of acquisition of the property: Acquisition Price \$		Trade	☐ Gift ☐ Inheritance	•				
		Date		uiring it? Voc No					
۲.		iged this proper							
	(b) What were the cost of the changes?								
	(c) Does the above figure include the value of all	labor, including	your own? .	Yes No					
8.	Have you listed the property for sale within the las (a) If yes, when and for how long was the propert								
	(.) \ \ \ \ \ \ \ \ \ \ \ \ \ \ \ \ \ \ \								
9.	(a) Has anyone made an appraisal of this propert	ty within the last	five years?	Yes					
	(c) What was the appraised value?								
10.	Please list the name(s) of Board of Review members	ber(s) you are re	equesting to	be removed from your hearing.	NOTE: This section does not				
	apply in first or second class cities.	0 . ( ( )		H. C. L.					
11.	Please provide a reasonable estimate of the length	th of time that th	e hearing wi	II take					
Ov	vner's or Agent's Signature			Date					

PA-115A (R. 11-09) Wisconsin Department of Revenue

## **OBJECTION FORM FOR PERSONAL PROPERTY ASSESSMENT**

Section 70.47(7)(a), Wisconsin Statutes states "No person shall be allowed in any action or proceedings to question the amount or valuation of property unless such written objection has been filed and such person in good faith presented evidence to such board in support of such objection and made full disclosure before said board . . ."

**Note:** The Board of Review can hear only sworn oral testimony regarding the value of the property. It cannot hear protests regarding the amount of property taxes or questions of exemption.

	т.			
Pro	operty Owner		Agent (if applicable)	
Ov	vner's Mailing Add	ress	Agent's Mailing Address	
Ov	vner's Telephone N	Number	Agent's Telephone Number	
		ne following information on the personal property is the personal property in the personal property is the personal property.	erty assessment to which you are	objecting.
1.	The personal	property is located at		
2.	Assessment:	Boats and Other Watercraft Machinery, Tools, and Patterns Furniture, Fixtures, and Equipment All Other Personal Property	\$\$ \$\$ \$	
3.	Please explain	Total Assessment of All Personal Property  n why you think the above assessed value is inceeded.	\$correct.	
4.	Please state y	our opinion of the true cash value of the persor	nal property as of January 1:	
		Boats and Other Watercraft Machinery, Tools, and Patterns Furniture, Fixtures, and Equipment All Other Personal Property	\$\$ \$\$ \$\$	
		Total Assessment of All Personal Property	\$	
5.	Please list all	other personal property in the municipality you	own but are not appealing:	
		Description of Personal Pr	roperty	Assessment
				\$
				\$
				\$
				\$
				\$
6.	-	uesting the removal of a Board of Review member		
Ow	ner's or Agent's Si			Date

PA-115B (R. 11-02) Wisconsin Department of Revenue





# NOTICE OF AMENDED ASSESSMENT AT OPEN BOOK AND WAIVER OF AMENDED ASSESSMENT NOTIFICATION

Enter property tax year and Municipality:	
County:	
Assessment Year: _	
I(Name of Property Assessor)	hereby amend the assessment
regarding	
(Par	rcel Number)
also known as:(Street	Address, if applicable)
for the above assessment year as follows:	
Initial Assessment	Amended Assessment
Land	Land
Improvements	Improvements
Total0.00_	Total0.00
This property:  is is not (check applicate	ble box) Use mouse to choose box.
subject to a Conversion Charge under sec. 74.485,	Wis. Stats.
Assessor (Signed)	 Date
WAIN	VER
I,(Name of Property Owner)	, forfeit and waive the further right
to receive notification of this changed assessment 15	5 days before the Board of Review Tunderstand I
may still proceed with an appeal to the Board of Revi	
sec. 70.47, Wis. Stats. I understand that more detail	
	·
in the Property Assessment Appeal Guide or on the b	eack of the initial Notice Of Assessment (PR-301A).
Property Owner/Agent (Signed)	Date
Copies to: Property Owner/Agent Assessor	Municipality

PR-297 (N. 4-08)

# **SUMMARY OF BOARD OF REVIEW PROCEEDINGS**

Sections 70.47 (12) & (17), Wisconsin Statutes

200	roverse	sida	for	instructions	
766	reverse	SICIE	1()1	INSTITICHORS	

NAME OF MUNICIPALITY	COUNTY	YEAR

Page \_\_\_\_\_ of \_\_\_\_ Pages

	PROPERTY DESIGNATION	ASSESSMENT APPEALED		Ç		BOARD OF RI	EVIEW			
TAXPAYER'S NAME	PARCEL NUMBER AND	ASSESSMENT BY TAXF		L A S	Value Dete	ermination	Notice Delivered/Mailed	PERSONS APPEARING ON TAXPAYERS BEHALF		
	COMPUTER NUMBER			S	Amount	Date	Date & Initials			
		Land								
		Land								
		Land								
		Improvements								
		Total Real Estate								
		Personal Property								
		Land								
		Land								
		Land								
		Improvements					-			
		Total Real Estate								
		Personal Property								
		Land								
		Land								
		Land								
		Improvements					-			
		Total Real Estate								
		Personal Property								
		Land								
		Land								
		Land								
		Improvements								
		Total Real Estate								
		Personal Property								
		Land								
		Land					1			
		Land								
		Improvements								
		Total Real Estate					-			
		Personal Property					-			

#### Clerk's Affidavit

I, the undersigned declare that I have personally prepared this report and to the best of my knowledge and belief it is true and correct. As required by Section 70.47(12), prior to final adjournment the Notices of Decision of the Board of Review have been provided by personal delivery or mailed on the date indicated.

PA-800 (R. 8-89) Date

## **INSTRUCTIONS**

- 1. Fill in the municipality, county, and the year for which the assessments are being appealed.
- 2. Legibly complete date of hearing and name of taxpayer.
- 3. Property designation should be indicated by parcel number and computer number.
- 4. Insert appropriate assessed values (assessment appealed and determination of board of review).
- 5. Fill in name(s) of person(s) appearing on behalf of taxpayer.
- 6. Prior to final adjournment of the board provide the notice of the boards determination to the objector by personal delivery or by mail.
- 7. This form when completed should be filed with the board of review proceedings which are retained by the municipality pursuant to Sec. 70.47(17) of the Wis. Statutes.

#### NOTICE OF BOARD OF REVIEW DETERMINATION

In accordance with Section 70.47(12) of the Wisconsin Statutes you are hereby notified of your assessment for the current year 20\_\_\_\_\_ as finalized by the Board of Review for the property described. IF YOU WISH TO APPEAL THIS ASSESSMENT FURTHER, SEE THE REVERSE SIDE.

Town, Village or City of:	Date:
Parcel No.:	<u> </u>
Legal Description or Property Ad	lress:
ORIGINAL ASSESS	MENT FINAL ASSESSMENT
ORIGINAL ASSESS	As Determined by Board of Review
Land	Land
Improvements	Improvements
Pers.	Pers.
Prop.	Prop.
Pers.	Pers.
Prop.	Prop.
Pers.	Pers.
Prop.	Prop.
TOTAL	TOTAL
PERSONAL PROP.	PERSONAL PROP.
TOTAL	TOTAL
ALL PROPERTY	ALL PROPERTY

PR-302 (R. 11-07)

This format is designed to fit into a No. 10 window envelope with the window being 3 3/4" x 1 1/8" in size and placed 3/4" from the left end of the envelope and 1/2" from the bottom. Note: Larger window envelope openings will display portions of the form to the right and below the maximum address field causing Post Office sorting errors.

Ink: Black

Paper: 20 lb., white

#### SUGGESTED CONSTRUCTION SPECIFICATIONS

- 1. 9 1/4" x 3 2/3" 2 part snapset with 3/4" stub, detaches to 8 1/2" x 3 2/3", carbon interleaf or carbonless
- 2. 8 1/2" x 3 2/3" 2 ply padded carbonless
- 3. 9 7/8" x 3 2/3" 2 part continuous with vertical perforations 11/16" from left and 11/16" from right to detach at 8 1/2" x 3 2/3"

#### **FURTHER APPEAL PROCEDURES**

If you are not satisfied with the Board of Review's (BOR) decision, there are four appeal options available. Please Note: there are filing requirements for each appeal option. For more detailed information see the Property Assessment Appeal Guide at the following link: <a href="http://www.revenue.wi.gov/pubs/slf/pb055.pdf">http://www.revenue.wi.gov/pubs/slf/pb055.pdf</a>

Section 70.47(13) to Circuit Court - Action for Certiorari. Must be filed within 90 days after receiving the Determination Notice. The Court decides based on the written record from the Board of Review. No new evidence can be submitted.

Section 70.85 to Department of Revenue (DOR) - Within 20 days after receipt of the BOR's determination or within 30 days after the date specified on the affidavit under section 70.47(12) if there is no return receipt. A \$100 filing fee is required. The fair market value of the items or parcels cannot exceed \$1 million dollars. DOR may revalue the property any time before November 1 of the assessment year or within 60 days after receiving the appeal, whichever is later. If adjusted, the value is substituted for the original value and taxes paid accordingly. Appeal of the DOR's decision is to the Circuit Court.

Section 74.35 to Municipality - Recovery of Unlawful Tax. An unlawful tax is defined as: a clerical error in the description or computation of the tax, assessment of real property improvements not existing on the assessment date, property is tax exempt, property is not located in the municipality, a double assessment, or an arithmetic or similar error. The taxpayer does not need to appear at the BOR to appeal. Section 74.37 to Municipality - Excessive Assessment. Must first appeal to the BOR and have not appealed the Board's decision to Circuit Court or to the Department of Revenue.

No claim for an excessive assessment may be brought under sections 74.35 or 74.37 unless the tax is timely paid. Claims under sections 74.35 or 74.37 must be filed with the municipality by January 31 of the year the tax is payable. If the municipality denies the claim, the taxpayer may appeal to Circuit Court within 90 days after receiving notice by registered or certified mail that the claim is disallowed.

Sta	tement of Assessi	ment – Yea	ar		s and Assessed Value of Taxa Acres, and Values from Final F		he Board of	Review.
FOR	☐ Village OF ☐ City	Name of Municipal	lity	Name of County	COUNTY	Mun.		COMPLETING THIS DOCUMENT OT WRITE IN SHADED AREAS
Line	Real Estate (See lines 16, 17 and 18 for		l Count	No. of Acres Only Whole	Value of Land	Value of Improvem		Total Value of Land and Improvements
No.	other Real Estate)	Total Land Column A	Improvements Column B	Numbers Column C	Column D	Column	E	Column F
1	Residential - Class 1							
2	Commercial - Class 2							
3	Manufacturing - Class 3							
4	Agricultural - Class 4							
5	Undeveloped - Class 5							
5m	Agricultural Forest - Class 5m							
6	Forest Lands - Class 6							
7	Other - Class 7							
8	Total - All Columns							
9	Number of Personal Property	Accounts in Roll			Locally Assessed	Manufactu	ıring	Merged
10	Boats and Other Watercraft No	ot Exempt - Code	: 1					
11	Machinery, Tools and Patterns	- Code 2						
12	Furniture, Fixtures and Equipn	nent - Code 3						
13	All Other Personal Property No	ot Exempt - Code	es 4A, 4B, 4C					
14	Total of Personal Property Not	Exempt (Total of	Lines 10-13)					
15	Aggregate Assessed Value of Must Agree With Total Value				Total of Line 8F and 14D)			
15A	Board of Review Date of Final Adjournment	//						

Name of Assessor \_\_\_\_\_\_ Telephone #\_\_\_\_\_\_

REMARKS

The Bureau of Local Government Service's address will be preprinted in this space on the copy you receive from the Department of Revenue. An envelope will also be provided at that time in which to mail the Department's copy.

		FOREST CROP	AND OTHER EXEMPT L	_AND – Do not confuse FO	REST LANDS (Lin	e 6) with FOREST CROP – The	ey are not the same.					
EMS	16	Parcels PRIVATE FOREST CRO	OP – REG. CLASS – 10¢ PER ACRE es Assessed Value	Parcels PRIVATE FOREST CRO Acre	P – REG. CLASS – \$1.66 PER ACR S Assessed		ROP – SPECIAL CLASS – 20¢ PER ACRE cres Assessed Value					
SPECIAL ITEMS	17		RED BEFORE 2005 MANAGED FOREST - OP Acres		(d)	(g) (h)  ENTERED BEFORE 2005 MANAGED FOREST – CLO Acres (e)	SED @ \$1.95 PER ACRE Assessed Value					
	17a		RED AFTER 2004 MANAGED FOREST – OPEI Acres		Parcels (d)	ENTERED AFTER 2004 MANAGED FOREST – CLOS Acres	SED @ \$7.28 PER ACRE Assessed Value					
REPORT	18	COUNTY FOREST CROPLA  (a)	11.1	AL ACRES	STATE ACRES	COUNTY (Not Forest Crop) ACRES	OTHER ACRES					
8	19	Real Estate (a)	ASSESSED VALUE OF OMITTED PROPI	PERTY FROM PRIOR YEARS (SEC. 70.44)  Personal (b)		ASSESSED VALUE OF S. 70.43 CORF	EECTIONS OF ERRORS BY ASSESSORS					
		School District Codes Column A			strict Names		Value of Real Estate Plus Personal Property Column C					
	20											
ICTS	21											
ISTR	22											
OL D	23											
SCHOOL DISTRICTS	25											
	26											
REGULAR	27											
R	28		TAL ASSESSED VALUE OF REGULAR SCHOOL DISTRICTS (This total must agree with line 15)									
S		TOTAL ASSESSED V	ALUE OF REGULAR SC	CHOOL DISTRICTS (This to	otal must agree wit	h line 15)						
UNION HIGH CHOOLS	30											
UNION HIGH SCHOOLS	32											
	33											
TECHNICAL	34											
띮짅	35											

# **MANUFACTURED & MOBILE HOME VALUATION WORKSHEET**

NAME OF UNIT OWNER									DATE VIEWE	ED	ASSMT. YEAR
OWNER'S PERMANENT ADDRESS MUNICIPALITY						ALITY		COUNTY			
NAME OF COMMUNITY					Δ1	DDDEC	S OF UNIT				
NAME OF COMMONITY					A	DDKES	3 OF UNIT				
UNIT ASSESSED AS PERSONAL UNIT ASSESSED AS REAL PROF					MON EXE		MUNICIPAL PARK	ING PERMIT FE	EE (USE WITH FOR	RM PA-118)	
UNIT ASSESSED AS REAL PROP		ACT	IIDEI		_		HOME DES	CDIDTIC	NI.		
MANUFACTURER'S NAME	IVIAIVOI	ACT	UNLL		VIOL		L OR POPULAR N		/I <b>4</b>		
OFDIAL NUMBER	VD OF MANUEACTI	IDE.	VP. OF	PUROLIA	05	BUBO	LIA OF PRIOF	DUDOU IA OED	10.		
SERIAL NUMBER	YR. OF MANUFACTU	JKE	YR. OF	PURCHA	SE	PURC	HASE PRICE	PURCHASED A	NEW	USE	D
WHERE PURCHASED			WEIGH	łT	LBS.	WIDTI	fT.	LENGTH	AREA FT.	SQ. FT.	OLOR
GRADE OF CONSTRUCTION	CONDITION				LDS.			NO. OF ROOM		3Q. F1.	
FAIR AVERAGE GOOLOT SIZE LOT IMPROVE		AV	ERAGE	G	DOD		VERY GOOD	BDRMS	BATHS	TOTAL	ROOMS
		DEWALK	KS [	STREE	TS	F	PARKING	]			
UTILITIES  WATER SEWER U	WELL SEPTIC	□G	SAS	ELEC1	TRIC		SOLAR/WIND	OTHER		LOT F	RENTAL
GROUND FLOOR AREA SKETCH:									TTACHME	NTS	
							ATTACHME	NTS	RCN	% RESID.	RCNLD
							Foundation	\$			\$
						+	Room Addition	on			
							Porch				
							Patio				
						+	Skirting				
							Carport				
							Fireplace				
										TOTAL	\$
			VA	LUAT	ION	SUN	IMARY				
Indicated Value By The Cost A	pproach (From Sid	le B)							\$		
Indicated Value By The Market	Approach (From S	Side B)	)						\$		
		F	INAL	CONC	CLU	SION	OF VALUE	<b>=</b>			
NOTE: For assessment purpos	es final value estir	nate sl	hould b	e calcul	lated	at the	local level of	assessmen	t.	\$	
REMARKS:											
APPRAISER								APPRAISAL	DATE		

	VALU	ATION			
	COST AP	PROACH			
Replacement Cost of New	Unit		\$(RCN)		
X % Residual (Depreciation)	=	\$(RCNLD)			
3. + Set up Charge, Transpor	\$(NONED)				
4. + RCNLD of Attachments (			\$		
	OST APPROACH (LINES 2+3+	4)	\$ \$		
5. INDICATED VALUE BY CO	JST AFFROACIT (LINES 2+5+	4)	Ψ		
	MARKET A	PPROACH			
		OR MOBILE HOME TA ANALYSIS			
Subject	Comp No. 1	Comp No. 2	Comp No. 3		
Community Name	Community Name	Community Name	Community Name		
Address	Address	Address	Address		
Size	Size	Size	Size		
Rooms	Rooms	Rooms	Rooms		
Age	Age	Age	Age		
Condition	Condition	Condition	Condition		
Quality	Quality	Quality	Quality		
Lot Size	Lot Size	Lot Size	Lot Size		
Sale Date	Sale Date	Sale Date	Sale Date		
Terms	Terms	Terms	Terms		
Sale Price	Sale Price	Sale Price	Sale Price		
Included Extras	Included Extras	Included Extras	Included		
Per S.F. Value	Per S.F. Value	Per S.F. Value	Per S.F. Value		
Comments					
	MARKET AD	JUSTMENTS			
COMP NO.	1	COMP NO. 2	COMP NO. 3		
(+) (-)	) Location	(+) (-)	(+) (-) cation		
Size	0:				
Age	_	Ag			
Condition		ondition			
Quality		uality			
Time			me		
		_	erms		
Extras			tras		
Misc			sc		
Totals			tals		
Net Adjust	•		et Adjust		
Indict. Value	Indict. Value	Inc	dict. Value		
l II	NDICATED VALUE BY THE MA	ARKET APPROACH \$			

# MANUFACTURED & MOBILE HOME STATEMENT OF MONTHLY MUNICIPAL PERMIT FEE

### **INSTRUCTIONS**

**MANUFACTURED & MOBILE HOME COMMUNITY OPERATOR** (or owner of land if manufactured or mobile home subject to fee is located outside of community): Complete Section A with manufactured or mobile home owner. Submit in duplicate to your local Assessor within 5 days of the arrival of each unit.

**ASSESSOR:** Complete Section B. Determine the fair market value of the manufactured or mobile home. (Use PA-117, Manufactured & Mobile Home Valuation Worksheet). NOTE: Exempt furnishings must be subtracted from the fair market value if included in that figure. Submit form to local Clerk for computation of municipal permit fee.

**CLERK:** Complete Section C.

OLLINI. Comp.	cic occilon o.									
				SI	ECTION A					
	TAXATION DISTRICT	SCHOOL	DISTRICT	COUNTY	NAME OF	NAME OF MANUFACTURED OR MOBILE HOME OWNER				
то ве	NAME OF COMMUN	ITY			ADDRESS OFMANUFACTURED OR MOBILE HOME					
COMPLETED	COMMUNITY ADDR	ESS		ARRIVAL DATE	OWNER I	PERMANE	NT ADDRE	SS		
ВҮ										
COMMUNITY	MANUFACTUR	FD OR I	MOBIL F	HOME DESCRI	PTION					
OPERATOR	MANUFACTURER'S NAME MODEL OR POPULA							SERIAL NU	JMBER	
AND										
MANUFAC-	YR OF MANUFACTURE	PURCHAS	SE YEAR	PURCHASE PRICE		PURCHAS		WHERE P	URCHASED	
TURED OR	50.000.000						USED	201.00		NO 05 AV( 50
MOBILE	DO YOU HAVE  BILL OF SALE	TITLE	LICENSE	NO. (IF APPLICABLE)	WIDTH		WEIGHT	COLOR		NO. OF AXLES
	NO. OF ROOMS		DOES TH	E UNIT HAVE	FI	. F1.				
HOME	BATHS BDR	RMS	SKIR		FIREPLACE PORC			PORCH		SF
OWNER					W.	WASHER PATIO			SF	
	TOTAL ROOMS		DISH	IWASHER	DF	RYER		CARPO	RT	SF
	PLEASE SIGN HERE	SIGNATU	RE OF UNI	T OWNER				DATE		
			SECTION B – VALUATION							
						DATE VIEWED OR INSPECTED				
ASSESSOR				\$						
				. – \$	SIGNATURE OF ASSESSOR					
	3. NET FAIR MARKET VALUE \$(Subtract line 2 from line 1)					— <b> </b>				
		SEC	CTION C	C - COMPUTAT	TON OF	MUNIC	IPAL P	ERMIT F	EE	
	4. Net Fair Ma	rket Valu	e (from li	ne 3 above)		\$				monthly fee
	5. % Level of L	Local Ass	sessmen	t . 1 assessment)					covers ti	ne month of
	l .	-	_	nultiply line 4 by li	ino 5)	¢			(Ente	er month)
CLERK		•	•		iiie 3)	Ψ				due on or
0	7. Net Tax Rate (after state tax credit) (established for preceding January 1 assessment)				it)	X			before the	e 10th day of
	8. Annual Fee	(multiply	line 6 by	line 7)		\$			(Enter the f	ollowing month)
	9. Gross Montl	hly Fee (	divide lin	e 8 by 12 months)		\$			The mo	nthly fee is
	10. Lottery Cred	dit (if app	licable).			-\$				r before the
	11. Net Monthly Fee (subtract line 10 from line 9)					10th day of each				

### CABLE TELEVISION SYSTEMS ANNUAL PROPERTY REPORT

Subject to Assessment January 1, 2011

If Subsidiary, Name of Parent Con	npany	☐ VILLAGE of }	County Code
		COUNTY of	, , , , , , , , , , , , , , , , , , , ,
Headend Location: Street, City		SCHOOL DISTRICT	School District Code
Municipalities Served by Headend		ASSESSOR	
Agent or Company Repres	sentative to be contacted	TELEPHONE ( ) —	
. , .	Tay Matters		
for information on Property	/ Tax Matters:		hroadcasting equipment
. , .	/ Tax Matters:	In accordance with s. 70.111 (25), Wis. Stats., digital be owned and used by a cable television system, as de (d), Wis. Stats., is exempt	
for information on Property		In accordance with s. 70.111 (25), Wis. Stats., digital be owned and used by a cable television system, as de	
for information on Property  Name		In accordance with s. 70.111 (25), Wis. Stats., digital be owned and used by a cable television system, as de	efined in s. 66.0419 (2)

Please read the individual instructions carefully before proceeding to fill out the schedules that apply to your property. Use additional sheets if reporting needs exceed this form.

Who Must File? Every person, firm, or corporation as defined in s. 70.35, Wis. Stats., receiving from the assessor a return of personal property must submit the return to the assessor on or before March 1. This return is confidential and is not available for public inspection.

Failure to File: If you fail to file, the assessor must estimate the value of your property using the best information available. In addition, you shall be denied any right of abatement by the board of review, under section 70.35(4), Wis. Statutes.

Per 70.36(1m) Any person, firm or corporation that fails to include information on property that is exempt under s. 70.11(39) and (39m) on the report under s. 70.35 shall forfeit \$10 for every \$100 of major fraction thereof that is not reported.

This form is to be used for your listing of real and personal property assets subject to property taxation as of January 1, 2011. In the event that you have a computer printout or other comparable report, such a report could be acceptable if it is complete and marked for identification of all asset groups (Schedules I through X). If you choose to submit a computer printout or other similar report, you must still complete and submit pages 1 and 2 of this report form. The completed forms or equivalent information must be returned to the assessor's office no later than March 1, 2011.

#### PROPERTY REPORT INSTRUCTIONS

- 1. Please read the instructions at the heading of each schedule to determine the type of property to be identified and listed. If the space allotted under any schedule is inadequate for reporting full information, make duplicate copies of this form or add additional statements.
- 2. Indicate acquisition dates and original cost, including installations, freight, engineering, overhead, etc. Also include the cost of renovating, rebuilding, overhauling, and all other costs which have been capitalized in addition to the original cost of the item. DO NOT DEDUCT FOR DEPRECIATION. The original cost of capital assets which have been totally depreciated for IRS purposes must also be included in the report if such assets are listed as capitalized assets on your accounting records and these assets are still in use.
- 3. For this return to be completed an answer must be given in each schedule. If the word "NONE" is appropriate, please so state.
- 4. This report must be signed by a duly authorized officer or designated employee of the property owner.

# SCHEDULE A - SUMMARY OF ALL PERSONAL PROPERTY

Schedule A is provided for the summation of all personal property subject to taxation from Schedules B through X. After the individual completes the information that applies to the property type in Schedules B-X, the results are carried forward to the appropriate line on Schedule A. The totaling of column 1 (Declared Value) becomes your declaration of personal property subject to taxation within this municipality.

	PROPERTY DESCRIPTION			ARED VALUE	LEAVE BLANK FOR ASSESSOR
1. Towers (1	from Schedule B)	5	\$		
2. Service,	Test, Remote, & Mobile Equipment (from Sche	dule C)			
	lule C-1 – Fiber Optic Cables				
	lule C-2 – Metallic Cable & Poles				
	lule C-3 – Coaxial Cable				
	on, Processing, & Origin. Equipment (from Sch	nedule D)			
	er Converters (from Schedule E) CATV Equipment (Lines 1 through 4 above)			•	
	r, Fixtures, & Office Equipment (from Schedule	<i>E</i> )		\$	
8. Multifunc	tion Faxes, Postage Meters, Copiers & Telephoretrized Equip. (from Schedule H)				
	Taxable Personal Property (from Schedules IX	( & X)			
TOTAL DEC	LARED VALUE				
Exempt 7. Co	omputer Equipment & Software (from Schedule G	;)		\$	
	sion System was purchased as an operating fa	-	urchase Pric	ə:	
Seller:					
Total number o	of miles of trunk and distribution system located	d in this municipa	ality		
Total number o	of miles of trunk and distribution system located	d in your service	area		_
Total number o	of basic cable subscribers in this municipality				
Total number o	of basic cable subscribers in your service area				_
Number of Pay	y TV subscribers (list names of service, i.e., HE	BO)			
1					
2.					
3			_		
4.					
	rsigned, have personally examined this return and belief it is true, correct and complete.	(including accon	npanying scl	nedules, statements)	and to the best of my
	Property (Places Print)	rm or Title		Talentone	mhor
SIGN 🔪	Preparer (Please Print)	rm or Title		Telephone Nur	nper
HERE -	(Signature) (F	Please Print Name)		( )	_
11-11-1	(F	iouso i mit Name)		Date	
				1	
SIGN 🔪	Owner or Person in Charge (Please Print)	rm or Title		Telephone Nui	TIDEF
HERE -	(Signature) (F	Please Print Name)		Date	

#### SCHEDULES B THROUGH H - INSTRUCTIONS

Schedules B through H are provided for reporting towers and antennae; service, test, remote and mobile equipment; distribution, processing, and origination equipment; subscriber converters; furniture, fixtures, and office equipment; and all other taxable personal property. These schedules utilize the price index method of valuing assets. You are required to report the original fixed assets cost by year of acquisition. The costs for each year are multiplied by a conversion factor, which adjusts the costs for price changes and depreciation based on a 150% declining balance, to obtain current market values.

The equipment in Schedule G is exempt under Section 70.11(39) and (39m). If the owner of the property fulfills the requirements under s. 70.35, mainframe computers, minicomputers, personal computers, networked personal computers, servers, terminals, monitors, disk drives, electronic peripheral equipment, tape drives, printers, basic operational programs, systems software, prewritten software, cash registers and single function fax machines are exempt.

NOTE: FIXED ASSETS EXPENSED FOR INCOME TAX PURPOSES – For Schedules B through H you must include those assets which may have been expensed for income tax purposes pursuant to Accelerated Cost Recovery provisions (via the Economic Tax Recovery Act of 1981), as well as those carried on your books in the asset accounts.

**PROJECTS IN PROGRESS** – If you have entered in a special asset account figures that represent money spent for projects in progress you must include these costs on the appropriate schedule. Personal property projects in progress are subject to property taxation in the same manner as real estate construction not fully completed as of January 1 of the current assessment year.

The procedure to complete these schedules is as follows:

- Column 2: List the original installed costs on the line indicating year asset was acquired, for those assets in your possession as of January 1 last year.
- 2. Column 3: List, by year asset acquired, any additions, deletions, or transfers (from one account to another) of assets that have occurred between January 1 last year and January 1 of this year. For example, transferring of machinery or equipment during the last year from another municipality indicated by this return would represent an addition and should be listed on the line indicating the year the asset was originally acquired.
- 3. Column 4: Line by line, add/subtract any transfers, additions or deletions listed in column 3 to/from the original installed costs in column 2. Column 4 summarizes the original cost of assets as of January 1 this year, reflecting changes occurring in the past year (column 3). Note: Assets purchased during last year will always appear as additions on the first line of column 3 and again on the first line of column 4.
- 4. Column 5: Column 5 provides composite conversion index factors based on the composite useful life of each group of assets at the date of acquisition. The pre-printed index factors are actually indexed depreciation factors which incorporate depreciation on a 150% declining balance basis and a price level adjustment which varies with the age of the asset. Use the appropriate useful life "Yr." column that corresponds to your reported assets. Lives are not to be assigned to each and every asset, but rather a composite life for each group of assets.
- Column 6: Multiply the total original installed costs in column 4 by the pre-printed conversion factors in column 5 to obtain the index net values for January 1 of this year requested in column 6.

#### SCHEDULE B - TOWERS

Include items reported on Schedule II. Include all fully depreciated assets still on hand. (25 year life)

1 YEAR ASSETS ACQUIRED	2 TOTAL ORIGINAL INSTALLED COST AS OF JAN. 1, 2010	3 TRANSFERS, ADDITIONS (+) and/ or DELETIONS (-) BETWEEN JAN. 1, 2010 and JAN. 1, 2011	4 NET TOTAL ORIGINAL INSTALLED COST AS OF JAN. 1, 2011 (Column 2 +/- Column 3)	5 CONVER- SION FACTORS 25 YR.	6 INDEXED NET VALUE ON JANUARY 1, 2011	7 LEAVE BLANK FOR ASSESSOR
2010		·	,	.970		
2009				.912		
2008				.883		
2007				.846		
2006				.818		
2005				.783		
2004				.756		
2003				.711		
2002				.668		
2001				.628		
2000				.590		
1999				.555		
1998				.527		
1997				.495		
1996				.465		
1995				.444		
1994				.425		
1993				.403		
1992				.385		
1991				.368		
1990				.354		
1989				.345		
1988				.334		
1987				.321		
1986				.306		
PRIOR TO 1986				.311		
TOTALS						
TOTAL (E	NTER HERE AND O	N SCHEDULE A)				

# SCHEDULE C – SERVICE AND TEST EQUIPMENT, ANTENNAE, REMOTE LOCATION AND MOBILE EQUIPMENT

Include items reported on Schedules III and IV. Include all fully depreciated assets still on hand. (Eight year life)

1 YEAR ASSETS ACQUIRED	2 TOTAL ORIGINAL INSTALLED COST AS OF JAN. 1, 2010	3 TRANSFERS, ADDITIONS (+) and/ or DELETIONS (-) BETWEEN JAN. 1, 2010 and JAN. 1, 2011	4 NET TOTAL ORIGINAL INSTALLED COST AS OF JAN. 1, 2011 (Column 2 +/- Column 3)	5 CONVER- SION FACTORS 8 YR.	6 INDEXED NET VALUE ON JANUARY 1, 2011	7 LEAVE BLANK FOR ASSESSOR
2010				.906		
2009				.736		
2008				.616		
2007				.510		
2006				.427		
2005				.353		
2004				.295		
2003				.240		
PRIOR TO 2003				.128	_	
TOTALS						
TOTAL (ENT	ER HERE AND ON SC	HEDULE A)				

# SCHEDULE C-1 - FIBER OPTIC CABLE

Report original costs. Include all work in progress (WIP) and all fully depreciated assets still on hand. (Seventeen year life)

1 YEAR ASSETS ACQUIRED	2 TOTAL ORIGINAL INSTALLED COST AS OF JAN. 1, 2010	3 TRANSFERS, ADDITIONS (+) and/ or DELETIONS (-) BETWEEN JAN. 1, 2010 and JAN. 1, 2011	4 NET TOTAL ORIGINAL INSTALLED COST AS OF JAN. 1, 2011 (Column 2 +/- Column 3)	5 CONVER- SION FACTORS 17 YR.	6 INDEXED NET VALUE ON JANUARY 1, 2011	7 LEAVE BLANK FOR ASSESSOR
2010				.956		
2009				.872		
2008				.819		
2007				.761		
2006				.714		
2005				.662		
2004				.620		
2003				.566		
2002				.516		
2001				.470		
2000				.429		
1999				.391		
1998				.359		
1997				.328		
1996				.299		
1995				.277		
1994				.257		
PRIOR TO 1994				.193		
TOTALS						
TOTAL (ENT	ER HERE AND ON SO	CHEDULE A)				

# SCHEDULE C-2 - METALLIC CABLE AND POLES

Report original costs. Include all work in progress (WIP) and all fully depreciated assets still on hand. (Twelve year life)

1 YEAR ASSETS ACQUIRED	2 TOTAL ORIGINAL INSTALLED COST AS OF JAN. 1, 2010	3 TRANSFERS, ADDITIONS (+) and/ or DELETIONS (-) BETWEEN JAN. 1, 2010 and JAN. 1, 2011	4 NET TOTAL ORIGINAL INSTALLED COST AS OF JAN. 1, 2011 (Column 2 +/- Column 3)	5 CONVER- SION FACTORS 12 YR.	6 INDEXED NET VALUE ON JANUARY 1, 2011	7 EAVE BLANK R ASSESSOR
2010				.938		
2009				.820		
2008				.740		
2007				.659		
2006				.594		
2005				.529		
2004				.476		
2003				.416		
2002				.364		
2001				.319		
2000				.279		
1999				.244		
PRIOR TO 1999				.144		
TOTALS						
TOTAL (ENT	ER HERE AND ON SO	CHEDULE A)				

# **SCHEDULE C-3 – COAXIAL CABLE**

Report original costs. Include all work in progress (WIP) and all fully depreciated assets still on hand. (Ten year life)

1 YEAR ASSETS ACQUIRED	2 TOTAL ORIGINAL INSTALLED COST AS OF JAN. 1, 2010	3 TRANSFERS, ADDITIONS (+) and/ or DELETIONS (-) BETWEEN JAN. 1, 2010 and JAN. 1, 2011	4 NET TOTAL ORIGINAL INSTALLED COST AS OF JAN. 1, 2011 (Column 2 +/- Column 3)	5 CONVER- SION FACTORS 10 YR.	6 INDEXED NET VALUE ON JANUARY 1, 2011	7 LEAVE BLANK FOR ASSESSOR
2010				.925		
2009				.786		
2008				.688		
2007				.596		
2006				.522		
2005				.451		
2004				.394		
2003				.336		
2002				.285		
2001				.242		
PRIOR TO 2001				.135		
TOTALS	·					
TOTAL (ENT	ER HERE AND ON SO	CHEDULE A)				

# SCHEDULE D – HEADEND, SIGNAL PROCESSING, AND PROGRAM ORIGINATION EQUIPMENT

Include items reported on Schedules V, VI, and VII. Include all fully depreciated assets still on hand. (Ten year life)

1 YEAR ASSETS ACQUIRED	2 TOTAL ORIGINAL INSTALLED COST AS OF JAN. 1, 2010	3 TRANSFERS, ADDITIONS (+) and/ or DELETIONS (-) BETWEEN JAN. 1, 2010 and JAN. 1, 2011	4 NET TOTAL ORIGINAL INSTALLED COST AS OF JAN. 1, 2011 (Column 2 +/- Column 3)	5 CONVER- SION FACTORS 10 YR.	6 INDEXED NET VALUE ON JANUARY 1, 2011	7 LEAVE BLANK FOR ASSESSOR
2010				.925		
2009				.786		
2008				.688		
2007				.596		
2006				.522		
2005				.451		
2004				.394		
2003				.336		
2002				.285		
2001				.242		
PRIOR TO 2001				.135		
TOTALS						
TOTAL (ENT	ER HERE AND ON SO	CHEDULE A)				

# SCHEDULE E - SUBSCRIBER CONVERTERS

Report original costs. Include all fully depreciated assets still on hand. (Five year life)

1 YEAR ASSETS ACQUIRED	2 TOTAL ORIGINAL INSTALLED COST AS OF JAN. 1, 2010	3 TRANSFERS, ADDITIONS (+) and/ or DELETIONS (-) BETWEEN JAN. 1, 2010 and JAN. 1, 2011	4 NET TOTAL ORIGINAL INSTALLED COST AS OF JAN. 1, 2011 (Column 2 +/- Column 3)	5 CONVER- SION FACTORS 5 YR.	6 INDEXED NET VALUE ON JANUARY 1, 2011	7 LEAVE BLANK FOR ASSESSOR
2010				.850		
2009				.595		
2008				.430		
2007				.307		
2006				.220		
PRIOR TO 2006				.119		
TOTALS						
TOTAL (ENT	ER HERE AND ON SC	HEDULE A)				

## SCHEDULE F - FURNITURE, FIXTURES, AND OFFICE EQUIPMENT

Report original costs. Include all fully depreciated assets still on hand. (Ten year life)

1 YEAR ASSETS ACQUIRED	2 TOTAL ORIGINAL INSTALLED COST AS OF JAN. 1, 2010	3 TRANSFERS, ADDITIONS (+) and/ or DELETIONS (-) BETWEEN JAN. 1, 2010 and JAN. 1, 2011	4 NET TOTAL ORIGINAL INSTALLED COST AS OF JAN. 1, 2011 (Column 2 +/- Column 3)	5 CONVER- SION FACTORS 10 YR.	6 INDEXED NET VALUE ON JANUARY 1, 2011	7 LEAVE BLANK FOR ASSESSOR
2010				.925		
2009				.786		
2008				.688		
2007				.596		
2006				.522		
2005				.451		
2004				.394		
2003				.336		
2002				.285		
2001				.242		
PRIOR TO 2001				.135		
TOTALS						
TOTAL (ENT	ER HERE AND ON SO	HEDULE A)				

## SCHEDULE G - EXEMPT COMPUTER EQUIPMENT & SOFTWARE

Do Not Report Custom Software. Report original costs. Include all fully depreciated assets still on hand. (Four year life)

1 YEAR ASSETS ACQUIRED	2 TOTAL ORIGINAL INSTALLED COST AS OF JAN. 1, 2010	3 TRANSFERS, ADDITIONS (+) and/ or DELETIONS (-) BETWEEN JAN. 1, 2010 and JAN. 1, 2011	4 NET TOTAL ORIGINAL INSTALLED COST AS OF JAN. 1, 2011 (Column 2 +/- Column 3)	5 CONVER- SION FACTORS 4 YR.	6 INDEXED NET VALUE ON JANUARY 1, 2011	7 LEAVE BLANK FOR ASSESSOR
2010				.813		
2009				.508		
2008				.327		
2007				.208		
2006				.134		
2005				.084		
2004				.052		
PRIOR TO 2004				.033		
TOTALS						
TOTAL (ENTER HERE AND ON SCHEDULE A)						

# SCHEDULE H – MULTIFUNCTION FAXES, POSTAGE METERS, COPIERS, TELEPHONE SYSTEMS, & COMPUTERIZED EQUIPMENT

Report original costs. Include all fully depreciated assets still on hand. Report all multifunction fax machines, postage meters, copiers, telephone systems (PBXs) and equipment with embedded computerized components on Schedule H. (Six year life)

1 YEAR ASSETS ACQUIRED	2 TOTAL ORIGINAL INSTALLED COST AS OF JAN. 1, 2010	3 TRANSFERS, ADDITIONS (+) and/ or DELETIONS (-) BETWEEN JAN. 1, 2010 and JAN. 1, 2011	4 NET TOTAL ORIGINAL INSTALLED COST AS OF JAN. 1, 2011 (Column 2 +/- Column 3)	5 CONVER- SION FACTORS 6 YR.	6 INDEXED NET VALUE ON JANUARY 1, 2011	7 LEAVE BLANK FOR ASSESSOR
2010				.875		
2009				.656		
2008				.507		
2007				.387		
2006				.299		
2005				.229		
PRIOR TO 2005				.122		
TOTALS						
TOTAL (ENTER HERE AND ON SCHEDULE A)						

The following schedules are provided for a detailed listing of your taxable assets. If this is the first time you have filed this report you must list all taxable assets. If you previously filed these schedules, you need only show additions and/or deletions from your previously filed report.

### SCHEDULE I - INVESTMENT IN IMPROVEMENTS

Buildings, include fixed structures except those otherwise classified herein; together with standard built-in equipment, i.e., wiring, fixtures, plumbing, sprinkling systems, elevators, etc. Also include mobile offices on this schedule. Include the cost of renovating, remodeling and all other costs which have been capitalized in addition to the original cost of the building.

ASSET DESCRIPTION	YEAR PURCHASED	ORIGINAL COST
	TOTAL	\$

## SCHEDULE II - TOWERS AND ANTENNAE

This includes the cost of all towers, antennae, and earth stations. This also includes the attachments and equipment that are an integral part of the towers, etc. Include all fully depreciated equipment still on hand.

ASSET DESCRIPTION	YEAR PURCHASED	ORIGINAL COST
TOTAL (Enter here and on Schedule B)		\$

# SCHEDULE III - SERVICE AND TEST EQUIPMENT

This includes all service and test equipment used either in the field or at the headend. Include all fully depreciated assets still on hand.

ASSET DESCRIPTION	YEAR PURCHASED	ORIGINAL COST
TOTAL (Enter here and on S	Schedule C)	\$

# SCHEDULE IV - REMOTE LOCATION AND MOBILE EQUIPMENT

This includes all equipment used to broadcast programs which requires the equipment to be moved to non-permanent locations in order to broadcast. This would include ALL EQUIPMENT LOCATED IN MOBILE VANS OR TRUCKS. Include all fully depreciated items still on hand.

ASSET DESCRIPTION	YEAR PURCHASED	ORIGINAL COST
TOTAL (Enter here and on S	Schedule C)	\$

### SCHEDULE V - TRUNK AND DISTRIBUTION SYSTEM

This includes all equipment used to distribute the signal. This includes all cable, owned poles, amplifiers, and power supplies used to distribute the signal. Include all fully depreciated assets still on hand.

ASSET DESCRIPTION	YEAR PURCHASED	ORIGINAL COST
TOTAL (Enter here and on S	Schedule D)	\$

### SCHEDULE VI - SIGNAL PROCESSING EQUIPMENT

This includes all equipment used to receive the signal from an antenna or other source and process it so that it may be distributed through the cable system. Include all fully depreciated assets still on hand.

ASSET DESCRIPTION	YEAR PURCHASED	ORIGINAL COST
TOTAL (Enter here and on S	Schedule D)	\$

### **SCHEDULE VII - PROGRAM ORIGINATION EQUIPMENT**

This includes all equipment used to broadcast a program from a permanent site such as a studio. Include all fully depreciated assets still on hand.

ASSET DESCRIPTION	YEAR PURCHASED	ORIGINAL COST
TOTAL (Enter here and on S	Schedule D)	\$

### SCHEDULE VIII - CONSTRUCTION WORK IN PROGRESS

The cost of incompleted construction of buildings, improvements and equipment. Once construction of specific assets is completed to the point of use, the associated costs should be transferred to the appropriate fixed asset account.

ASSET DESCRIPTION	YEAR PURCHASED	ORIGINAL COST
TOTAL (Enter here and on appropriate Fixed Asset So	chedule)	\$

### SCHEDULE IX - OTHER FIXED ASSETS

The cost of all fixed assets utilized for the operation of the cable system and not included in any other fixed asset schedule. This would include such items as leasehold improvements.

ASSET DESCRIPTION	YEAR PURCHASED	ORIGINAL COST
TOTAL (Enter here and on Schedu	le A, Line 9)	\$

### SCHEDULE Y - ANALYSIS OF ASSET ACCOUNTS

Report original costs. Include all fully depreciated assets still on hand. Report all assets associated with this headend; use column 6 to subtract assets located in other municipalities.

1 TYPE OF PROPERTY	2 BALANCE JAN. 1, 2010	3 ADDITIONS FROM 1-1-10 to 1-1-11	4 DELETIONS FROM 1-1-10 to 1-1-11	5 BALANCE JAN. 1, 2011	6 ASSETS IN OTHER MUNIC.	7 ASSETS IN THIS MUNIC.
Land						
Improvements						
Towers & Antennae						
Service & Test Equip.						
Remote & Mobile Equip.						
Distribution System						
Signal Proces. Equip.						
Program Orig. Equip.						
Subscriber Converters						
Furn., Fixt., & Off. Equip.						
Construction in Progress						
On-the-road Vehicles						

### SCHEDULE X – PERSONAL PROPERTY NOT OWNED BY YOU

If account is also reported in another schedule, please indicate which one.

(1)	(2)	(3)	(4)	(5)	(6)	(7	7)	
ADDRESS OF OWNER	TYPE OF EQUIPMENT, BRAND NAME, MODEL NO. & SERIAL NO. OF EQUIPMENT	QUAN- TITY	INCEPTION DATE AND LENGTH OF LEASE	GROSS ANNUAL RENT	DECLARED VALUE JANUARY 1	ASSESS- ABLE TO LESSEE	ASSESS- ABLE TO LESSOR	LEAVE BLANK
	-							
	-							
	-							
	-							
	-							
	_							
	-							
	-							
	-							
	-							
	-							
	-							
	-							
	-							
	-							
	-							
	SABLE TO YOU (ENTER HERE &							





### **Agricultural Land Conversion Charge**

2001 Wisconsin Act 109 Section 74.485 & 2007 Wisconsin Act 210

Enter property tax year and Tab to continue			
Person Subject to the Conversion Charge			_
Name			
Address			
City	State	Zip	
Property Subject to the Conversion Charge			
			Parcel number
Town Village City of:			
Legal description or property address			
The enclosed Notice of Assessment refle	acte a cl	assification chang	e for land that has been converted
from agricultural use to another use. Lan		•	
to Residential, Commercial, Manufacturin	_		· · · · · · · · · · · · · · · · · · ·
will vary by the number of acres converte	ed by th	e same owner in ti	ne same municipality.
The County Treasurer will be issuing this			
completion of the Board of Review. If sor		_	
the assessor to ensure that the charge is	collect	ea from the prope	r individual.
The number of acres potentially subject t	o a con	version charge are	e
The charge per acre is listed below:			
The charge per acre is listed below.			
\$ per acre / more than 30 acres	convert	ed	
\$ per acre / 10 to 30 acres conve	erted		
\$ per acre / less than 10 acres c	onverte	d	
For additional information about the char	ge, see	the Department o	f Revenue Frequently Asked
Questions at www.revenue.wi.gov/faqs/s			-

If after reviewing this material, you believe the reclassification of the land is incorrect, please discuss it with your assessor.

Gross Annual Property E	xpenses for _	(year)		n
Tax Key #	tter)		Confident	
Property Address			— —	
Utilities Heat Water/Sewer Gas Electric Other  Administrative Expenses Office Wages/Salary Leasing Costs	\$ \$ \$ \$ \$	\$	Instructions —  • Please report the operation of expenses for the last year (12 month period the annual expenses items listed.  • Report all expenses incurred on your built the most appropriate.	t complete od). Enter s for the you lding to
Legal	\$ \$ \$	\$	listed on this form.  • Round to the neares amount.	
Operating Expenses Repairs	\$ \$		<ul> <li>Do not include depallowances or mor payments as an ex</li> <li>Adjust expenses the occur annually to a</li> </ul>	tgage pense. nat do not
Elevator	\$ \$ \$ \$		basis.  (For example: Leas and Fire and Liability insurance with one page covering multiple ye	ing Costs y payment
Misc		\$	_	
Management				
Reserves for Replacement (examples: roof, paving, mechanical		\$	_	
	Total Expenses		\$	
Year which expenses represent	(month)	(year)	to	(year)
Signature (and title	<del>!</del> )	Date	Telephone num	ber
Return Address:				

	(For tax key	y – see co	over letter	·)	Curr	ent Rent I	Pall of CC	<b> </b>	EDCI.	Al Tonan	ıte.				Sonfide	ntial
	Tenant	Unit #	Floor #	Square Feet Occupied	Leased From Mo/Yr to Mo/Yr	Cost of Leasehold Improvements provided by: Lessor   Lessee	Current MONTHLY Rent	Inc Y = N	ent udes : Yes = No	Number of	ANN Miscella Inco	aneous	ANNU Income Percent Rent	AL From age	ANNUAL Income From Common Area Maintenance	Additional Real Estate Taxes Paid by Tenant (annual amount
																-
Please	list all the re	entable				of APART				wner occuj	pied s	pace).		0	ther Incor	ne Items
Please	list all the re  Unit # or Address		areas	of your bu	Description	occupied an of Apartment Other	d vacant (i Indica Mo/Yr Te Origina	nclud te nant		Rent Inc LY Y = \ N =	cludes Yes No	Numb Months Vaca	er of s Unit ant	0	ther Incor	ne Items  Annual Income
Please	Unit #		areas	of your bu	Description	occupied an of Apartment	d vacant (i Indica Mo/Yr Te Origina	nclud te nant	ding ov	Rent Inc LY Y = \ N =	cludes Yes	Numb Months Vaca	er of s Unit ant			Annual
Please	Unit #		areas	of your bu	Description	occupied an of Apartment	d vacant (i Indica Mo/Yr Te Origina	nclud te nant	ding ov	Rent Inc LY Y = \ N =	cludes Yes No	Numb Months Vaca	er of s Unit ant		Items	Annual
Please	Unit #		areas	of your bu	Description	occupied an of Apartment	d vacant (i Indica Mo/Yr Te Origina	nclud te nant	ding ov	Rent Inc LY Y = \ N =	cludes Yes No	Numb Months Vaca	er of s Unit ant	Billk	Items  poard  age	Annual
Please	Unit #		areas	of your bu	Description	occupied an of Apartment	d vacant (i Indica Mo/Yr Te Origina	nclud te nant	ding ov	Rent Inc LY Y = \ N =	cludes Yes No	Numb Months Vaca	er of s Unit ant	Billb Gar Oth	Items  poard  age	Annual
Please	Unit #		areas	of your bu	Description	occupied an of Apartment	d vacant (i Indica Mo/Yr Te Origina	nclud te nant	ding ov	Rent Inc LY Y = \ N =	cludes Yes No	Numb Months Vaca	er of s Unit ant	Billt Gar Oth Lau	Items  poard  age  er	Annual

Return Address:

### **Supplemental Lease Questionnaire**

Property Address	
Tenant Name	Suite / Unit No
1. Lease is for:	uilding
2. Lease covers:	perty   sq. ft. of landsq. ft. of building
3. Lease period: From:	To:
(month-day-year) 4. Base rental \$ per ▶ [	
5. Does landlord get a percentage of sales?	No
a. What % of sales? %	% above \$ sales
b. The landlord's percentage is included in ba	
6. Is there an option to renew lease?  Yes	No
·	per year and/or \$
	per year and/or \$
7. Expenses Paid by –  Utilities: Electricity	Tenant Tenant
8. List tenant improvements NOT included in the lease:  Description	Year Installed Cost New \$
9. Other remarks relative to the above property or lease.	\$
Signature of Owner, Manager or Agent	Date Telephone ( )

## **Agricultural Use Value Information Request**

To assist the local assessor in determining the proper classification of your land for assessment purposes, please fill out this form and return to the local assessor **by March 1**<sup>st</sup>.

Returning this form with supporting documentation will help to determine what acreages may qualify for "Agricultural Use Value Assessment".

Property (	Owner:			Return to	o local assess	sor:				
Municipality County:	: :			Phone: Fax: Email:						
An excellent from your m	pamphlet exp unicipality or	laining the qua online at <u>www</u>	alifications is v.revenue.wi.	nform to Statute in the "Agricultural gov/pubs/slf/pb vi.gov/pubs/slf/u	Assessment C 061.pdf . Pro	Guide". It can	be obtained			
Tax Parcel # or Legal Description	# of Acres Actively Cropped Last Year	# of Acres Actively Pastured Last Year	# of Acres Enrolled in Agricultural Program	Name of Program (Ex: "CRP") * See Below	Enrollment Date	Contract Length	# of Acres			
				nd FSA field map etter or include ac	•					
Property Ow	ner:				Dat	e Signed:				
Phone Numb	Property Owner: Signature Phone Number: (Optional)				If you have qu	estions, please	e contact us.			
		7	Thank you for	· vour cooperatio	314					

Thank you for your cooperation

# CHAPTER 18 BOARD OF REVIEW AND ASSESSMENT APPEALS

Wisconsin Act 237 passed in 1998, significantly changed the Board of Review process. The revised process will be effective for the 2000 Board of Review sessions. The property owner's right to appeal an assessment is a constitutional right. Article I, Section 9 of the Wisconsin Constitution declares that "every person is entitled to a certain remedy in the laws. He ought to obtain justice freely without being obliged to purchase it, promptly and without delay, conformably to the laws." In compliance with this, Wisconsin Statutes provide for a local Board of Review to consider and decide upon all protests against assessments. As constituted under law, the Board of Review amounts to a quasi-judicial body charged with the duty of correcting errors in the assessments.

The Board of review is responsible for raising or lowering any assessments proven incorrect as well as correcting any errors in the roll. It is important to note that the Board's function is not one of valuation, but of deciding on the validity of the facts presented before it. The Board is bound to accept the assessor's assessment as correct unless there is competent testimony, uncontradicted by other evidence which proves the assessment to be incorrect. It cannot be stressed too strongly that the Board of Review is not an assessing body, but a quasi-judicial body whose duty it is to hear sworn, oral testimony regarding assessed values. Based only on that testimony, the Board must decide whether an individual has proven the assessor's assessment incorrect.

The Board of Review is the first step in the formal appeal process for an individual property owner who protests an assessment. The property owner cannot pursue subsequent avenues of appeal for an individual assessment unless a formal objection has first been made to the Board of Review.

The following is meant to provide a picture of the Board of Review creation, formation, functions, duties, and limitations, as well as the role of the assessor and property owner in relation to Board of Review proceedings. Because of the important part played by the Board members, clerk, assessor, and property owners in the appeal process, the duties of each is outlined separately in this chapter.

<u>Note</u>: In 2007, the Legislature passed Act 86 which became effective January 1, 2008. In part, this bill gave municipalities the option of passing a local ordinance giving property owners the option of requesting a 60 day extension for the Board of Review hearing. In communities adopting the ordinance, the Board is required to grant a 60 day extension to property owners who request it and who pay the \$100 fee at the time of filing an assessment objection. The property owners in communities adopting the extension ordinance lose the right to appeal the assessment in circuit court under s. 74.35. The rights and responsibilities of the parties for communities adopting a 60 day extension ordinance are detailed in a memo from the Department of Revenue dated April 9, 2008 and clarified April 10, 2008. That memo can be found at the end of this chapter. The end of the chapter also includes a list of items that the assessor and property owner should exchange in preparing for the hearing before the Board.

In early 2009 Milwaukee Circuit Court found the 60 day extension granted by Act 86 to be unconstitutional because property owners living in municipalities that adopted the ordinance were denied access to the circuit courts for appeal purposes under 74.35. The court ruled that this results in unequal treatment of property owners, thus violating the principles of uniformity in taxation which is one of the fundamental rights granted by the state constitution.

18-1 Revised 12/08

### **BOARD OF REVIEW MEMBERS**

### **MEMBERS, ORGANIZATION**

Except as provided in sub (1m) and s. 70.99, Stats., the supervisors and clerk of each town; the mayor, clerk and such other officers, other than assessors, as the common council of each city by ordinance determines, and the president, clerk and such other officers, other than the assessor, as the Board of Trustees of each village by ordinance determines, shall constitute a Board of Review or the town, city, or village.

70.46(1)

70.46(1)

1. In cities of the 1st class the Board of Review shall by ordinance in lieu of the foregoing consist of 5 to 9 residents of the city, none of whom may occupy any public office or be publicly employed. The members shall be appointed by the mayor of the city with the approval of the common council and shall hold office as members of the Board for staggered five year terms.

70.46(1)

2. Subject to sub. (1m), in all other towns, cities, and villages the Board of Review may by ordinance in lieu of the foregoing consist of any number of town, city, or village residents and may include public officers and public employees. The ordinance shall specify the manner of appointment.

70.46(1a)

3. Whenever the duties of assessor are performed by one of the officers named to the Board of Review by sub. (1) the governing body shall by ordinance designate another officer to serve on the Board instead of the officer who performs the duties of assessor.

70.46(1m)(a)

4. A person who is appointed to the office of town clerk, town treasurer or to the combined office of town clerk and town treasurer under s. 60.30 (1e) may not serve on the Board of Review under sub. (1)

70.46(1m)(b)

a. If a town Board of Review under sub. (1) has as a member a person who held the elective office of town clerk, town treasurer or the combined office of town clerk and town treasurer, and the town appoints a person to hold one or more of these offices under s. 60.30 (1e), the town Board shall fill the seat of the Board of Review formerly held by an elective office holder by an elector of the town.

70.46(2)

5. The town, city, or village clerk on such Board of Review, and in cities of the first class the commissioner of assessments on such Board of Review or any person on the commissioner's staff designated by the commissioner shall be the clerk thereof and keep an accurate record of all its proceedings.

70.46(3)

6. The members of the Board, except members who are full-time employees or officers of the town, village, or city, shall receive compensation as shall be fixed by resolution or ordinance of the town board, village board, or common council.

70.46(4)

7. In order to have a legal Board of Review there must be at least one voting member who, within 2 years of the Board's first meeting, has attended a training session under s. 73.03(55) and unless that member is the municipality's chief executive officer or that officer's designee. The municipal clerk shall provide an affidavit to the department of revenue stating whether the requirement under this subsection has been fulfilled. **NOTE**: This section requires one member of the Board to attend training. If the trained individual is recused or removed, the meeting may still be held.

8. Except in a first or second class city a member shall be removed under any of the circumstances described below:

70.47(6m)

- a. If a member has a conflict of interest under an ordinance of the municipality in regard to the objection.
- b. If a member has a bias and if the party requests the removal of a member for a bias. The party must submit with this request an affidavit stating that he or she believes the member has a personal bias or prejudice against the party and stating the nature of the bias or prejudice.
- c. A member who would violate s. 19.59 (code of ethics of local officials) by hearing an objection shall recuse (disqualify) himself or herself from that hearing. The municipal clerk shall file an affidavit to the department of revenue declaring whether the recusal requirement is fulfilled.
- d. A member removed or recused may be replaced by the Board, or not, as long as no fewer than three members hear the objection. The person objecting may request removal of one member of the board of review under s. 70.47 (6m)1

### **QUORUM REQUISITES**

- 1. The majority shall constitute a quorum except that two members may hold any hearings of the evidence required to be held by such Board under ss. 70.47(8) and (10), Stats., if the requirements of ss. 70.47(9)(a) and (9)(b), stats., as follows, are met.
- 70.47(1)
- 2. A majority of the members of the Board present at the meeting to make determination on an objection shall constitute a quorum for purposes of making the determination, and a majority vote of the quorum shall constitute the determination. In the event there is a tie vote, the assessor's valuation shall be sustained.

70.47(9)(a)

A Board member may not be counted in determining a quorum and may not vote concerning any determination unless, concerning such determination, the member:

70.47(9)(b)

- a. Attended the hearing of evidence; or
- b. Received a transcript of the hearing no less than 5 days prior to the meeting and read the transcript; or
- c. Received a mechanical recording of the evidence no less than 5 days prior to the meeting and listened to the recording; or
- d. Received a copy of a summary and all exceptions thereto no less than 5 days prior to the meeting and read the summary and exceptions. A "summary" means a written summary of the evidence prepared by one or more Board members attending the hearing of evidence, which summary shall be distributed to all Board members and all parties to the contested assessment and "exceptions" means written exceptions to the summary of evidence filed by parties to the contested assessment.

18-3 Revised 12/08

### **BOARD OF REVIEW SESSIONS**

1. The Board of Review shall meet annually at any time during the 30-day period beginning on the 2<sup>nd</sup> Monday of May. In towns and villages the Board shall meet at the town or village hall or some place designated by the Town or Village Board. If there is no such hall, it shall meet at the clerk's office, or in towns at the place where the last annual town meeting was held. In cities the Board shall meet at the council chamber or some place designated by the council and in cities of the 1<sup>st</sup> class in some place designated by the commissioner of assessments of such cities.

70.47(1)

2. All meetings of the Board of Review shall be publicly held and open to all citizens at all times. No formal action of any kind shall be introduced, deliberated upon, or adopted at any closed sessions or meetings of a Board of Review.

70.47(2m)

3. No Board of Review may be constituted unless it includes at least one voting member who, within 2 years of the Board's first meeting, has attended a training session under s. 73.03(54) and unless that member is the municipality's chief executive officer or that officer's designee. The municipal clerk shall provide an affidavit to the department of revenue stating whether the requirement under this subsection has been fulfilled.

70.47(4)

4. The chairman and preferably a vice-chairman need to be selected during the first meeting of the Board of Review. The chairman of the Board of Review conducts the meeting, not the assessor, expert help, or a member of the Department of Revenue.

The chairman should run a controlled meeting. Property owners presenting objections to the Board should be restricted to talking about matters directly related to the appeal of their assessment. Testimony which does not have any bearing on the complaint should not be allowed.

- 5. At its first meeting, the Board of Review:
  - a. Shall receive the assessment roll and sworn statements from the clerk.
  - b. Shall be in session at least 2 hours for taxpayers to appear and examine the assessment roll and other assessment data.
  - c. Shall schedule for hearing each written objection that it received during the first 2 hours of the meeting or that it received prior to the first meeting.
  - d. Shall grant a waiver of the 48-hour notice of intent to file a written or oral objection if a property owner who does not meet the notice requirement appears before the Board during the first 2 hours of the meeting, shows good cause for failure to meet the 48-hour notice requirement and files a written objection.
  - e. May hear any written objections if the Board gave notice of the hearing to the property owner and the assessor at least 48 hours before the beginning of the scheduled meeting or if both the property owner and the assessor waive the 48-hour notice requirement.

18-4 Revised 12/08

f. The assessor shall be present at the first meeting of the Board of Review.

70.47(3)(ag)

- g. For each properly filed written objection that the Board receives and schedules during its first meeting, but does not hear at the first meeting, the Board shall notify each objector and the assessor, at least 48 hours before an objection is to be heard, of the time of the hearing. If during any meeting, the Board determines that it cannot hear some of the written objections at the time scheduled it shall create a new schedule and shall notify each objector who has been rescheduled, at least 48 hours before the objection is to be heard, of the new time of the hearing.
- h. If an objector fails to provide written or oral notice of an intent to object 48 hours before the first scheduled meeting, fails to request a waiver of the notice requirement under 70.47(3) par. (a)4., appears before the Board at any time up to the end of the 5<sup>th</sup> day of the session or up to the end of the final day of the session if the session is less than 5 days, files a written objection and provides evidence of extraordinary circumstances; the Board of Review may waive all notice requirements and hear the objection. (Extraordinary circumstances are determined on an individual case basis by the Board.)
- i. If the assessment roll is not completed at the time of the first meeting, the Board shall adjourn for the time necessary to complete the roll, and shall post a written notice on the outer door of the place of meeting stating the time to which the meeting is adjourned.

### **DUTIES OF THE BOARD OF REVIEW**

70.47(6)

- 1. The Board shall correct in the assessment roll all errors in description and computation.
- 2. The roll shall be checked for omitted property and for double assessments. Omitted property shall be placed on the roll and the owner notified.

70.47(6) & 70.47(10)

3. The Board members are not to do over the work of the assessor and members cannot substitute their judgment or idea of value for the assessor's.

In *State v. Williams*, 160 Wis. 648 (1915) the court said, "The Board of Review is not an assessing body and it is not to do over the work of the assessor or substitute its judgment for his." However, the elements of value which are proper for the Board to consider (if they are properly introduced as evidence) are exactly the same as those which the assessor should consider. In this case, the court set aside an assessment made by the Board of Review after the Board had made a personal inspection of the property.

4. Persons who own land and improvements to that land may object to the aggregate valuation of that land and improvements to that land. Only owners of property under objection (or their agent) can be heard by the Board of Review.

70.47(7)(a) & 70.47(16)(a)

In Stebbins v. City of Milwaukee Board of Review, Wisconsin Circuit Court, Milwaukee County, Docket No. 93-cv-18108, January 24, 1996, the court ruled that if a taxpayer does not own the property under objection by the deadline for filing objections, the Board may determine that this fact alone is not "good cause" and decline to hear the objection.

18-5 Revised 12/10

5. Upon receipt of an objection, the Board shall establish a time for hearing the objection. At least 48 hours notice of the time of hearing must be given to the objector and to the assessor. Where all parties are present and waive such notice in the minutes, the hearing may be held immediately.

70.47(3)(a)5

In State ex rel. Baker Mfg. Co. v. City of Evansville (1952) 261 Wis. 599, the court held that where the meeting of the city Board of Review to consider a property owner's objection to an assessment was held on 10 hours notice instead of the statutory 48 hour notice, and was not attended by the property owner or the property owner's attorney, the meeting had no legal standing and testimony taken could not support an assessment of the property.

6. Property owners who wish to protest their assessments are required to file their objections in written form upon blanks prescribed by the Department of Revenue. This form can be waived by express action of the Board; however, it is recommended by the Department of Revenue that the form be used.

70.47(7)(a)

No person shall be allowed in any action or proceedings to question the amount or valuation of property unless such written objection has been filed and such person in good faith presented evidence to such Board in support of such objections and made full disclosure before said Board, under oath of all of that person's property liable to assessment in such district and the value thereof.

**NOTE**: After the first meeting of the Board and before the Board's final adjournment, an objector may not contact a Board member about the objection and may not provide information to a Board member about the objection, except at a session of the Board.

70.47(7)(ac)

7. No person may appear before the Board of Review, testify to the Board by telephone or contest the amount of any assessment unless, at least 48 hours before the first meeting of the Board or at least 48 hours before the objection is heard if the objection is allowed under sub. (3)(a), that person provides to the clerk of the Board of Review notice as to whether the person will ask for removal under sub. (6m)(a) and if so which member will be removed and the person's reasonable estimate of the length of time that hearing will take. (The removal provision in sub. (6m)(a) does not apply to first and second class cities.)

70.47(7)(ad)

8. When appearing before the Board, the person shall specify, in writing, the person's estimate of the value of the land and of the improvements that are the subject of the person's objection and specify the information that the person used to arrive at that estimate. (Sample personal property and real estate objection forms approved by the Department of Revenue are found at the end of this section.)

70.47(7)(ae)

9. The Board of Review may not hear an objection to the amount or valuation of property unless, at least 48 hours before the board's first scheduled meeting, the objector provides to the board's clerk written or oral notice of an intent to file an objection, except that, upon showing good cause and the submission of a written objection, the board shall waive that requirement during the first 2 hours of the board's first scheduled meeting, and the board may waive that requirement up to the end of the 5<sup>th</sup> day of the session or up to the end of the final day of the session if the session is less than 5 days with proof of extraordinary circumstances for failure to meet the 48-hour notice requirement and failure to appear before the board of review during the first 2 hours of the first scheduled meeting.

70.47(7)(a)

70.47(7)(aa)

	written request by certified mail of the assessor to view the property.					
11	. A person who fails, neglects, or refuses to make and file the return of personal property shall be denied any right of abatement by the Board of Review of the assessment of such personal property unless the person shall make the return to the Board of Review together with a statement of the reasons for failing to file the return in the manner and form required.	f 70.35(4)				
	BOARD OF REVIEW HEARING					
1.	The Board shall hear under oath, all persons who appear before it and, by telephone, al ill or disabled persons who present to the Board a letter from a physician, surgeon, of osteopath that confirms their illness or disability. The hearing shall proceed as follows:					
	a. The clerk shall swear all persons testifying before it in relation to the assessment.	70.47(8)(a)				
	b. The owner, or the owner's representatives and witnesses, shall be heard first.	70.47(8)(b)				
	c. The Board may examine under oath, such persons as it believes have knowledge of the value of the property being appealed.	f 70.47(8)(c)				
	d. The Board may, and upon request of either the assessor or the objector shall compethe attendance of witnesses, except objectors who may testify by telephone, and production of all books, inventories, appraisals, documents, and other data which may throw light upon the value of the property.	l				
	e. All proceedings shall be taken in full by a stenographer or recording device, the expense to be paid by the district. The Board may order that the notes be transcribed, and in cases of an appeal or other court proceedings, they shall be transcribed. Even though the proceedings are recorded, members of the Board should still take notes of testimony given to use for reference when reaching a decision on a property owner's objection.	e e l				
	f. All determinations of objections shall be by roll call vote.	70.47(8)(g)				
2.	The Board may adjourn from time to time until its business is completed. If an adjournment be had for more than one day, a written notice shall be posted on the outer door of the meeting place, stating to what time said meeting is adjourned.  70.47(4)					
3.	Prior to the final adjournment, the Board of Review shall provide to the party contesting an assessment, a written notice of the amount of the assessment finalized by the Board, and an explanation of appeal rights and procedures. (A sample of the notice form prescribed by the Department of Revenue is found at the end of this section.)					
4.	The Board shall allow sufficient time for taxpayer and assessor to present their 70.47(8)(j) information.					

10. No person shall be allowed to appear before the Board of Review, or to contest the amount of any assessment of real or personal property if they have refused a reasonable

18-7 Revised 12/08

### **DECISIONS BY THE BOARD OF REVIEW**

In determining whether an assessment is inequitable, the Board members should keep in mind that the assessor's valuations placed in the signed assessment roll are "presumptive evidence that all such properties have been justly and equitably assessed in proper relationship to each other." This has been reaffirmed in many court cases.

70.49(2)

In State v. Williams, 160 Wis. 648 (1915), the court said, "The assessor's valuation is prima facie correct and is binding on the Board of Review in the absence of evidence proving it to be incorrect." And, again in North Shore Development, 216 Wis. (1934), "The assessment fixed by the assessor is presumptively correct, and the Board of Review may adopt the same even though no evidence is introduced to substantiate it: even where property owner's evidence is to the effect that the assessment so fixed is too high, nor will the court on review reverse this if, on the record, there is reasonable ground to infer that the assessor's opinion of value was not improperly arrived at ... If there is credible evidence before the Board that may in any reasonable view support the assessor's valuation, that valuation must be upheld by the Board."

In *Krom v. Antigo*, 220 Wis. 542 (1936) the court said, "There can be no recovery of a tax paid unless it be shown that it is inequitable ... A difference of opinion, amounting to twelve and one-half percent of the value fixed by the assessor, does not within the rule of the cases cited warrant the court in saying that plaintiff is called upon to pay more than his share of the tax."

From these court decisions it would appear that every effort is being made by the Wisconsin courts to stop local Boards of Review from tampering with and changing valuations placed on the assessment roll by an assessor who acts in good faith. These cases show that no changes can be made without sworn oral testimony. In all cases testimony must be given orally before the Board, not by the Board. Board of Review members should not offer testimony as witnesses and then act on their own testimony.

The Board is a quasi-judicial body and each member is to listen to the witnesses' testimony, the same as in a court. After hearing the testimony of both the witnesses and the assessor, the Board decides the case based upon the evidence produced in the testimony, regardless of what their own personal convictions may be on the property in question.

1. From the evidence before it, the Board shall determine whether the assessor's valuation is correct. If too high or too low, it shall raise or lower the same accordingly and shall state on the record the correct assessment and that the assessment is reasonable in light of all of the relevant evidence that the board received. The Board cannot change any value as fixed by the assessor except upon sworn oral testimony produced for that purpose, or as provided in s. 70.47(10), Stats.

70.47(9)(a), (6) (8)

2. The Board shall presume that the assessor's valuation is correct. That presumption may be rebutted by a sufficient showing by the objector that the valuation is incorrect.

70.47(8)(i)

Only evidence given under oath is binding. In the case of *State v. Fuldner*, 109 Wis. 56 (1901) the court held that "Where no evidence under oath is given or offered before the Board upon application to reduce an assessment the Board has no power to reduce the valuation."

18-8 Revised 12/08

In the case of *State ex rel. International Business Machines Corporation v. Board of Review of City of Fond du Lac (1930) 231 Wis. 303*, the court held that if competent, unimpeached evidence showing that the assessor's valuation is incorrect is presented before the Board of Review, such evidence cannot be disregarded by the Board, and the disregard of such evidence is a jurisdictional error.

In *Brown v. Oneida County 103 Wis. 149 (1899)* the court said "The Board is a creature of the statute, and has only such powers as have been given to it by statute." The Board must consider only sworn oral testimony of witnesses appearing before it. The Board of Review is not an assessing body.

In *Althen v. Klein, 157 Wis. 308 (1914)* the court held that the Board of Review cannot change the assessor's valuation without evidence; but if the evidence furnished a substantial basis for the action of the Board, and nothing indicated arbitrary or dishonest action, its decision will not be disturbed by the courts.

# ASSESSMENT BY BOARD RAISING OR LOWERING ASSESSMENTS NOT APPEALED

Once the assessor signs the affidavit, the assessment roll becomes an official legal document. All assessments listed in the roll are then presumed by law to be complete, correct, and equitable. The Board of Review cannot hold an uncomplained of assessment to be incorrect or inequitable unless the Board arranges to have sworn oral testimony presented before the Board proving the assessment incorrect as listed in the assessment roll.

The Board of Review can only make decisions relative to the assessments based upon sworn oral testimony. If the Board of Review wishes to raise or lower an uncomplained of assessment, or add omitted property to the assessment roll, the Board shall:

- 1. Notify the owner, agent, or possessor of such property of its intention to review the assessment and of the time and place it on the assessment roll and of the time and place fixed for such hearing in time to be heard before the Board in relation thereto, provided the residence of such owner, agent, or possessor be known to any ember of the Board or the assessor.
- 2. Fix the day, hour and place at which such matter will be heard.
- 3. Subpoena such witnesses, except objectors who may testify by telephone, as it deems necessary to testify concerning the value of such property. The expense incurred shall be a charge against the district.
- 4. At the time appointed, proceed to review the matter as provided in subsection (8).

At the hearing, the Board of Review must arrange to have expert oral testimony presented which proves the assessment to be wrong. After the Board's expert witnesses have presented testimony, the assessor and the property owner may enter testimony to prove the correctness of the assessment as listed in the roll, and to show that the Board of Review's intent to change the assessment is wrong. In *Shove v. Manitowoc*, 57 Wis. 5 (1883) the Supreme Court said, "An arbitrary increase in assessment (by the Board) without examination of witnesses under oath is void." (words in parenthesis added)

70.47(10)

18-9 Revised 12/08

### **BOARD OF REVIEW - CLERK**

1.	When the assessment rolls have been completed they shall be delivered to the clerk. At least 15 days before the first day on which the assessment rolls are open for examination, a class 1 notice if applicable, or posted notice, under 985, in anticipation of the roll delivery as provided in 70.50 that on certain days the rolls will be open for examination by the taxable inhabitants.	70.45 70.50 70.45
2.	Upon receiving the assessment roll, the clerk shall carefully examine it, correcting all double assessments, imperfect descriptions, and other errors apparent upon the face of the roll. The clerk shall add to the roll any parcel of omitted real or personal property and immediately notify the assessor. The assessor shall then view and value such omitted property, and certify a valuation to the clerk, who shall enter it upon the roll.	70.52
3.	At least 15 days prior to the first Board of Review session, the clerk of the Board of Review shall publish a class 1 notice, place a notice in at least three public places and on the door of the Village Hall or City Hall, if the place of meeting has been otherwise designated of the time and place of the first meeting of the Board of Review under 70.47(3) and of the requirements under sub (7)(aa) and (ac) to (af).	70.47(2)
4.	If adjournment is taken for more than one day, the clerk should post a notice of the adjournment as the law provides.	70.47(4)
5.	If the assessment roll is not completed at the time of the first meeting, the board shall adjourn for the time necessary to complete the roll, and shall post a written notice on the outer door of the place of the meeting stating the time to which the meeting is adjourned.	70.47(3)(aL)
6.	The clerk shall provide an affidavit to the department of revenue stating that the training requirement under 73.03(55) has been met by at least one voting member.	70.46(4)
7.	The clerk submits the assessment roll and all sworn statements to the Board of Review at its first meeting.	70.47(3)(a)
8.	The clerk shall keep a record in the minute book of all proceedings of the Board.	70.47(5)
9.	The town, city, or village clerk acts as clerk of the Board of Review and is responsible for keeping an accurate record of all of the Board's proceedings. (In cities of the first class the commissioner of assessments, or any person designated by the commissioner, acts as the clerk of the Board of Review).	70.46(2)
10.	The clerk is a voting member of the Board of Review, except for cities of the first class and county assessor systems. In towns, villages, and cities that have provided for a citizen's Board of Review the clerk may act as clerk of the Board, but is not a member of the Board and consequently has no vote.	70.46(1)
11.	Appointed town clerks and town treasurers may not serve on the Board of Review.	70.46(1m)(a)

12. If the proceedings are taken by a recording device, the clerk shall keep a list of persons speaking, in the order in which they speak. (It is a good practice to have each person state their last name each time before speaking).

70.47(8)(e)

13. The clerk swears all persons testifying before the Board in relation to assessments (this includes the assessor). The procedure is for the clerk to stand, face the witness with right hand raised and ask the witness to do the same.

70.47(8)(a)

Then administer the oath in substantially the following form: "Do you solemnly swear, in the matter now in hearing, to tell the truth, so help you God." The witness shall reply in the affirmative. Should any witness refuse to be sworn in or present evidence under oath, a note of this should be made in the records of the proceedings (i.e., refused to swear). It is in the best interest of the witness to be sworn in since the Board has no power to adjust an assessed value if evidence is not given under oath.

14. The clerk shall make all corrections in the roll in accordance with the legally made decisions of the Board. All valuation changes shall be made in red ink.

70 48

15. Prior to the final adjournment, the Board of Review shall provide the objector notice by personal delivery or mail, return receipt required, of the amount of the assessment as finalized by the Board of Review and an explanation of appeal rights and procedures. Upon mailing the notice under this subsection, the clerk of the Board of Review shall prepare an affidavit specifying the date when the notice was mailed.

70.47(12)

16. After the Board has completed its determinations, the clerk shall prepare a summary of the proceedings and determinations on Form PA-800 prescribed by the Department of Revenue entitled "Summary of Board of Review Proceedings" (See sample form included at the end of this section). A supply of this form may be obtained through the county designee's office. This form is to be retained as part of the records of the Board of Review.

70.47(17)

17. Upon final adjournment of the Board of Review, the clerk shall complete the Statement of Assessments and mail one copy to the Supervisor of Equalization (by the second Monday in June).

70.53

18. The clerk is to act as custodian of the assessment roll, personal property statements, and Board of Review records after the Board has met and adjourned. Personal property statements may be placed in custody of the assessor if more practical.

70.47(8)(f)

19. The clerk's notes, written objections, and all material submitted to the Board of Review, along with all tape recordings and transcripts, shall be retained for at least seven years and shall be available for public inspection.

70.47(6r)

20. Any person may provide to the municipal clerk written comments about valuation, assessment practices and the performance of an assessor. The clerk shall provide all of those comments to the appropriate municipal officer.

18-11 Revised 12/08

### **DUTIES OF THE ASSESSOR**

1. The assessor is responsible for mailing notices of changed assessments at least 15 days before the Board of Review meeting.

70.365

After the assessment notices have been mailed, and before signing the assessment roll and turning it over to the clerk, the assessor should allow enough time for property owners to receive the notices and contact the assessor to discuss their assessments if they desire to do so. When meeting with property owners, the assessor should explain how the assessments were made, verify the information that has been collected on the property owner's property, and obtain additional information as needed from the property owner. It is important that the assessor's attitude be one of cooperation and willingness to resolve problems and improve the assessments rather than one of justification and defense, although the assessor should be able to justify each assessment. The assessor should recognize that no matter how carefully the assessments are made, there may still be some problems. By allowing time to meet with property owners before finalizing the assessment roll, it may be possible to resolve problems, to correct any errors that are discovered, and thus decrease the number of formal objections presented to the Board of Review.

2. The assessor shall attach to the assessment roll, a statement that the notices required by law have been mailed.

70.365

3. The assessor must deliver the completed assessment roll and all sworn statements and valuations of personal property to the clerk on or before the first Monday in May, except in cities of the first class.

70.50

4. After the assessment roll has been completed, the assessor's affidavit in the front of the assessment roll must be completed and signed before the assessment roll is delivered to the Board of Review.

70.49

In the case of *Bass v. Fond du Lac County, 60 Wis. 516 (1884)*, the court said: "The Board of Review and the clerk should see to it that the assessor's affidavit is signed and attached to the roll, for its absence is prima facie evidence of the inequality or injustice of the assessment and shifts the burden of proving it equitable and just to the municipality." But where the affidavit has been signed, then according to s. 70.49(2), Stats., this constitutes "presumptive evidence that all such properties have been justly and equitably assessed in proper relationship to each other."

Once the assessor has listed the property assessments on the roll and signed the assessor's affidavit, the assessments must be accepted as correct unless the testimonies of sworn witnesses prove that they are incorrect. Without sworn testimony contradicting the assessor, the Board of Review has no jurisdiction to set aside an assessment.

5. An assessor is not permitted to contradict or impeach the assessor's affidavit once it has been signed. **NOTE**: After the assessor's affidavit is signed, an error (as described in s. 74.33(1), Stats.,) may be discovered in the assessment roll. The assessor **does not** contradict or impeach the assessor's affidavit when acknowledging such an error.

70.49

6. The assessor shall be present for at least 2 hours while the assessment roll is open for inspection. Instructional material under s. 73.03(54) shall be available at this meeting.

70.45

7. The assessor is not a member of the Board of Review. The assessor is the municipality's expert witness for the correctness of the assessment roll.

70.46(1)

8. The assessor shall attend all hearings before the Board of Review without notice. The assessor need not attend sessions of deliberation for decisions on the testimony that has been presented. If the property owner or the property owner's agent is not present at such sessions, the Board of Review cannot request any further testimony from the assessor. All the Board can do is consider the testimony already presented.

70.48

9. Under oath, the assessor shall submit to examination and fully disclose to the Board information pertinent to the inquiry being made. The assessor should be prepared to take all books, papers etc., to the Board of Review to explain any work that has been done. At the Board meeting the assessor should be prepared to present the facts and valuation methods used in deriving the assessments. This necessitates that property record cards, comparable sales listings, and other materials used in making the assessments be available for reference at the Board of Review meeting. The assessor's defense of assessments should be given in a manner which will enable both property owners and the Board to understand how the assessments were derived. The information presented should be detailed enough to allow the Board to determine if the assessment is incorrect.

70.48

The assessor shall provide to the Board specific information about the validity of the valuation to which objection is made and shall provide to the Board the information that was used to determine the valuation.

70.47(8)(h)

10. All part-time assessors shall receive the same compensation for attendance at the Board of Review as is allowed to the members of the Board. If the assessor is full-time, there is no additional compensation for attendance at the Board of Review. If the assessor is paid on a per diem basis, the per diem payments for attendance at the Board of Review should be the same as that for Board members.

70.48

11. No person shall be allowed to appear before the Board of Review, to testify to the Board by telephone or to contest the amount of any assessment of real or personal property if the person has refused a reasonable written request by certified mail of the assessor to view such property.

70.47(7)(aa)

Before this restriction can be imposed, the assessor must send a "reasonable written request by certified mail" and the property owner must refuse the request.

Failure to respond may be considered refusal. For those assessors who develop their own letters, we suggest addressing the following seven issues. A sample letter including these issues is found after this chart.

18-13 Revised 12/08

ISSUES		POSSIBLE LETTER CONTENT	
1.	Identify who is writing.	Introduce and identify the appraisal firm or city, village, or town assessment office doing the property inspection.	
2.	Define the purpose of the letter.	Explain the nature of the inspection (interior, exterior, or both.) Explain whether other property owners are also being inspected. For example, the inspection is necessary for all property owners in the district (a complete revaluation), for only a few property owners (a general assessment maintenance purpose), or for only this individual property owner at the time (new construction, etc.).	
3.	Explain why an inspection is necessary.	Explain that an inspection is necessary for tax fairness. An accurate estimate of market value requires knowledge of all factors - both exterior and interior - that may contribute to value. Permission to inspect is a requirement to maintain appeal rights. You may want to quote Section 70.47(7)(aa). You may also want to quote part of Section 70.32, Stats., that discusses the necessity for assessors to view property.	
4.	Explain which structures will need inspection.	Specify which structures or buildings on the property needs inspection if known; otherwise, explain all structures need inspection.	
5.	Estimate how long the inspection will take.	Explain the approximate time needed for inspection or what is the average inspection time.	
6.	Identify the inspection time frame, offer alternatives, and schedule an appointment.	Allow at least two weeks (14 calendar days) for property owners to respond to schedule an appointment. Give at least two, preferably, three choices of times for an appointment that includes week days, week nights, and weekend times, if possible. Provide telephone numbers and office hours of when property owners can telephone to schedule appointments.	
7.	Explain the consequences of failing to respond to the certified letter.	Explain that failure to schedule an appointment by a specific date will mean an assessment will be made based on available information and appeal rights will be forfeited.	

18-14 Revised 12/08

### SAMPLE CERTIFIED LETTER

March 3, 2000

Mr. Kit Carson 2020 North Plankton Street Badger, WI 54321

CERTIFIED MAIL Dear Mr. Carson:

The Assessment Office of the Town of Badger is performing a complete revaluation of all property for 2000. We are conducting property inspections to update our records. This helps to ensure fair and equitable taxation of all property.

Wisconsin Statutes, Section 70.32 instructs assessors to value real property based on "actual view." When assessors are not allowed to view a property, the law directs assessors to value the property based on "the best information that the assessor can practicably obtain ..." This requires an estimation that may or may not be in your best interest.

On March 2, 2000, you refused an interior inspection of your home located at 2020 North Plankton Street, parcel number 9-99-99-99-99-99-99. This is an official request to view the interior of your building improvements for property assessment purposes. The inspection will take approximately 30 minutes.

Please call our office at (715) 999-9999 before March 20, 2000 to schedule an appointment. Our regular office hours are 8:30 a.m. to 4:30 p.m., Monday through Friday. We have appointment times available on Thursday, March 23 from 9:00 to 11:00 a.m., Friday, March 24 from 5:00 to 7:00 p.m., or Saturday, march 25 from 1:00 to 3:00 p.m.

Please be aware that by failing to respond to this request before the date indicated may be considered a refusal. This may result in forfeiture of your right to appeal your assessment to the Board of Review. Wisconsin Statutes, Section 70.47(7)(aa) states, "No person will be allowed to appear before the Board of Review, to testify to the Board by telephone or to contest the amount of any assessment of real or personal property if the person has refused a reasonable written request by certified mail of the assessor to view such property."

Sincerely,

Chief Assessor Town of Badger

### **BOARD OF REVIEW - PROPERTY OWNER**

The time to check an assessment and meet with the assessor is before the Board of Review meeting. The Board of Review meets any time during the 30-day period beginning on the 2<sup>nd</sup> Monday in May. The assessor is required to send a notice of changed assessment when the total value of the property changed form the previous year. This notice contains information related to your assessment and the appeal process. It will give the dates, location and times for the open assessment roll period (open book) and the Board of Review. The Board of Review is the formal appeal process for assessments.

The issue of taxation is not handled through this process. If you are concerned about your taxes, you should contact those responsible for spending decisions; your municipal officials, county board members, and school board members. These are the individuals who determine and approve the spending that results in your property taxes, not the assessor. The assessor is only responsible for the equitable distribution of the tax.

If you don't understand your assessment discuss it with the assessor. The assessor can explain the assessment process, the factors considered and how the valuation was determined. A meeting with the assessor can clarify your assessment, answer your questions and correct errors. Review the information on your property to make sure the size, age, condition, number of bathrooms, and other physical characteristics are correct.

If, after meeting with the assessor, you feel that your property is not assessed at the same assessment level as other property in the municipality, the next step is to appeal the assessment to the Board of Review. The Board of Review is the initial court before which a property owner must appear to contest the assessed value of real and personal property that later becomes the base for determining tax liability.

Anyone planning to protest an assessment should have considerable information which is pertinent to ordinary market value. The best evidence would be the recent sale price of the property under protest if according to professionally acceptable appraisal practices the sale price conforms to recent arm's-length sales of reasonably comparable property, plus an account of any changes the property has undergone between the date of sale and the assessment date of January 1. The next best evidence of market value are the sale prices of other properties that are comparable to the property under protest. Lacking either of the above, oral testimony by a qualified witness who has made a market value appraisal of the property under protest is also good evidence. Supplementary information would include size and location of land, size and age of buildings, original cost, present cost of reproduction, depreciation and obsolescence, income, productivity, zoning restrictions, amount of fire insurance, and any other facts or conditions which would affect the market value of the property. If the property owner requests the Board to hear testimony from certain witnesses, the Board shall compel those witnesses to attend the hearing.

The property owner should not make the common mistake of comparing the assessment with only a few other pieces of similar property in the neighborhood which may be assessed at lower figures. The Board of Review could logically claim that the other properties are underassessed and proceed to call in witnesses and hear testimony which might result in a raise in the assessments of the other properties.

18-16 Revised 12/08

Recognizing that it is sometimes possible for a complaining property owner to pick a few low comparison assessments, the court said in the case of *Walther v. Jung, 175 Wis. 58* (1921) that not less than 2% of assessed value can be compared. However, if the property owner can show that "arbitrary" methods or improper considerations influenced the valuation process, as in the Wisconsin Supreme Court case of *Levine v. Village of Fox Point, 191 Wis. 2d 363* (1995), then the property owner is not held to a 2% minimum.

### **FILING AN OBJECTION**

If you wish to object to the assessment of your property, contact the clerk to state your intention to file an objection. You should notify the clerk 48 hours prior to the first meeting of the Board of Review. Before property tax liability is finally determined, property owners have a right to a hearing if they believe that their individual assessments are in error or are inequitable. To be eligible to present an objection to the Board of Review, the property owner must have complied with the following statutes:

1. No person shall be allowed to appear before the Board or to contest the amount of any assessment of real or personal property if a reasonable written request by certified mail of the assessor to view such property has been refused.

70.47.(7)(aa)

2. Any person, firm, or corporation who refuses to testify, or who fails, neglects, or refuses to make and file the statement of personal property shall be denied any right of abatement by the Board of Review on the assessment of the personal property unless they make a statement of reasons for the failure to file the return in the manner and form required.

70.35(4)

3. The property owner must specify in writing an estimate of the value of the and improvements and specify the information that was used to arrive at the estimate. If the assessor or owner used the income method, the owner must supply to the assessor all information about income and expenses. The municipality must provide by ordinance for confidentiality of this information, with exception for persons using the information in the discharge of duties imposed by law or the duties of their office or by order of a court. This information is not subject to inspection as a pubic record unless a court determines that it is inaccurate.

70.47(7)(af)

4. A person objecting to a valuation, at the time that the person provides written or oral notice of an intent to file an objection and at least 48 hours before the first scheduled session of the Board of Review or at least 48 hours before the objection is heard if the objection is allowed under 70.47(3)(a), requests the removal of a member of the Board of Review. No more than one member may be removed under this subdivision.

70.47(6m)

Except in a first or second class city a member shall be removed under any of the circumstances described below:

- a. If a member has a conflict of interest under an ordinance of the municipality in regard to the objection.
- b. If a member has a bias and if the party requests the removal of a member for a bias. The party must submit with this request an affidavit stating that he or she believes the member has a personal bias or prejudice against the party and stating the nature of the bias or prejudice.

18-17 Revised 12/08

- c. A member who would violate s. 19.59 (code of ethics of local officials) by hearing an objection shall recuse himself or herself from that hearing. The municipal clerk shall file an affidavit to the department of revenue declaring whether the recusal requirement is fulfilled.
- d. A member removed or recused may be replaced by the Board, or not, as long as no fewer than three members hear the objection.
- 5. Any person may provide to the municipal clerk written comments about valuations, assessment practices and the performance of an assessor. The clerk shall provide all those comments to the appropriate municipal officer.

70.47(6r)

6. No person may appear before the Board of Review, testify to the Board by telephone or contest the amount of any assessment unless, at least 48 hours before the first meeting of the Board or at least 48 hours before the objection is allowed under sub. (3)(a), that person provides to the clerk of the Board of Review notice as to whether the person will ask for removal under sub. (6m)(a) and if so which member will be removed and the person's reasonable estimate of the length of time that hearing will take.

70.47(7)(ad)

Traditionally, assessment appeals were limited to the value placed upon the property. Under the use value assessment system for agricultural land, an erroneous classification of land can affect the total assessed value of a property. Agricultural property owners may appeal the classification of their property in addition to its assessed value. An appeal of classification usually relates to property in agricultural production during the prior year that has been mistakenly classified in a non-agricultural (market value) class.

If you are appealing the *classification* of your land that was in agricultural use during the prior year, but not classified as agricultural land for assessment purposes, you should be prepared to present evidence to the assessor or Board of Review verifying its use in agriculture. Evidence of agricultural use may include leases or financial records demonstrating an attempt to produce crops or livestock.

The Department of Revenue annually calculates guideline use values for every municipality in the state. These guideline use values are available from your local assessor or the Department of Revenue. Your parcel's agricultural use value will be largely determined by (1) the assessed value of your land in 1996 (frozen), (2) the guideline use values for the current year, and (3) the local level of assessment for your municipality.

18-18 Revised 12/08

### **BOARD OF REVIEW HEARING**

1. Property owners who wish to protest their assessments are required to complete a written objection form which is filed with the Board of Review. Property owners must object to the total valuation of the property. They may not object to only the land value or only the improvement value. It is important that the objecting property owners completely fill out the objection form. In the case of *State ex rel. Reiss v. Board of Review 29 Wis. 2<sup>nd</sup> 246 (1965)* the objecting property owner, when completing the objection form, answered the question "What is the present fair market value of this property?" with "I don't know." The Supreme Court stated that "Surely the single most important fact relevant to an assessment is the fair market value of the property, and a taxpayer who desires to proceed with an objection in good faith must be prepared to take a position as to what the fair market value is." In this case the court held that the property owner had not properly completed the objection form and therefore, had no right to a hearing at the Board of Review.

70.47(7)(a)

2. Upon receipt of an objection, the Board shall establish a time for hearing the objection. At least 48 hours notice of the time of hearing must be given to the objector or the objector's attorney, and to the municipal attorney and assessor. Where all parties are present and waive such notice in the minutes, the hearing may be held immediately.

70.47(3)(a)(5)

3. The Board shall hear under oath all persons who appear before it and, by telephone, all ill or disabled persons who present to the Board a letter from a physician, surgeon, or osteopath that confirms their illness or disability.

70.47(8)

4. The property owner or the property owner's representative and witnesses shall be heard first. The property owner's case must first be presented to the Board of Review before the assessor can be adversely examined.

70.47(8)(b)

5. The property owner may request the Board to compel attendance of witnesses.

70.47(8)(d)

6. Decisions are made only on sworn oral testimony.

70.47(8)

If an individual wishes to introduce written testimony to the Board of Review without reading an entire appraisal report (or whatever the written evidence is), this can be accomplished by attaching the written testimony, appraisal report, or evidence to the Board of Review Objection form. (This information is requested by the form.) By doing this, the written evidence becomes a part of the Board of Review proceedings. Because it is attached to the Board of Review Objection form; the written evidence is also saved for seven years (as are other Board of Review records).

A property owner must be able to present competent evidence to the Board of Review which establishes the current market value of the property. Market value is defined as the price a property will bring in an arm's-length sale of the property between a willing and informed buyer and a willing and informed seller under normal market conditions. The law provides that all assessments must be based upon the current market value of the property.

18-19 Revised 12/08

When current market value of a property has been proved, the assessment, as a percentage of the market value may be compared to the average percentage level of assessment of all property in the municipality. If the percent of assessment of the taxpayer's property compared to its market value can be shown to greatly exceed the average percentage level of all property in the municipality, this evidence furnishes conclusive proof to the Board of Review that the assessor's assessment of the property is in error and should be reduced. The assessment level of the taxation district may be obtained by contacting the assessor. An indicated assessment level may also be computed through a tabulation of recent sales showing the ratio of total assessment to total selling prices of properties sold. The greater number of sales used for this tabulation, the more accurate the indicated assessment level will be.

Although the law requires the assessor to make all assessments "at the full value which could ordinarily be obtained therefore at private sale," fractional assessments are permissible. In *State ex rel. Baker Mfg. Co. v. City of Evansville, 261 Wis. 599 (1951)* the court stated, "The statute and the assessor's oath contemplate the assessor's valuation will be 100% of such theoretical sale price but no taxpayer can be considered aggrieved by discrimination if the assessment is some fraction of such value applied uniformly to all property." Once the assessment level is known, the property owner can then proceed to deal with the question as to whether the assessment is at or near the common level

7. No person shall be allowed in any action or proceedings to question the amount or valuation of the property unless the person in good faith has presented evidence to the Board of Review in support of the objection. The objector must make full disclosure, under oath, of all property in the district liable to assessment, and the value of that property.

70.47(7)(a)

In State ex rel. N.C. Foster Lumber Co. v. Williams, 123 Wis. 61 (1904), the court commented on the complainant's liability in these words, "owner of property must make full disclosure before the Board of Review of all facts pertaining to value or be denied any relief before the body."

8. After the first meeting of the Board and before the Board's final adjournment, an objector may not contact a Board member about the objection and may not provide information to a Board member about the objection, except at a session of the Board.

70.47(7)(ac)

9. The Board shall allow a sufficient amount of time for a hearing to permit the taxpayer and assessor to present their evidence.

70.47(8)(j)

### APPEALS FROM THE BOARD OF REVIEW DECISION

If, after presenting a formal objection to the Board of Review, a property owner is still dissatisfied with an assessment, appeals can be made to higher assessment review authorities. The law provides various ways to appeal an individual assessment. One way is to the circuit court under s. 70.47(13), Stats. Another is to the Department of Revenue under s. 70.85, Stats. The property owner may also appeal to the municipality under s. 74.35, Stats., for recovery of unlawful taxes, or under s. 74.37, Stats., for a claim of excessive assessment. The law also provides a way for property owners to appeal an entire assessment roll in cases where there are widespread inequities or where the legality of the assessments is questionable. This is done under s. 7075, Stats. Each of these appeals is conditional, and can only be pursued if al of the statutory requirements are met.

# CIRCUIT COURT BY AN ACTION FOR CERTIORARI

Sections 70.47(13) and 70.47(16), Stats., provide for an appeal of the Board of Review determination by an action for certiorari (requesting the court to review the written record of the hearing) to the circuit court. An action must be filed with the circuit court within 90 days after the property owner receives the notice required under s. 70.47(12). No new evidence may be submitted, and the court decides the case solely on the basis of the written record made at the Board of Review.

If the court finds any errors in the proceedings of the Board of Review which render the assessment void, it shall remand the assessment to the Board for further proceedings and retain jurisdiction of the matter until the Board has determined an assessment in accordance with the court's order. The court may also remand the assessment to the Board if it is determined that the Board lacked good cause to deny the request for deposition. The court may order the municipality to reconvene the Board of Review if it has finally adjourned prior to the court's decision on the appeal. Section 75.54, Stats., outlines the proceedings for reassessments of a property by order of the court.

Per sec 70.47(13) Wis. Stats., "In the event that an objection to the previous year's assessment has not been resolved, the parties may agree that the assessment for the previous year shall also apply for the current year and shall be included in the court's review of the prior year's assessment without an additional hearing by the board".

### TO WISCONSIN DEPARTMENT OF REVENUE

Section 70.85, Stats., permits property owners to file a written complaint for a \$100 filing fee with the Department of Revenue within 20 days after the property owner's receipt of the Board of Review determination or within 30 days of the date specified on the affidavit under Section 70.47(12), Stats., if the property owner does not receive the notice. The basis of the complaint must be that the assessment of one or more items or parcels of property in the taxation district, the value of which as determined by the Board of review, does not exceed \$1,000,000, is radically out of proportion to the general level of the assessments of all other property in the district. Both real and personal property can be appealed under this section.

The Department of Revenue may revalue the property and adjust the assessment of the property to the assessment ratio of other property within the taxation district, of the Department determine that:

1. The assessment of the property is not within 10% of the general level of assessment of all other property in the taxation district.

18-21 Revised 12/08

- 2. The revaluation of the property can be satisfactorily completed without a reassessment of all property within the taxation district.
- 3. The revaluation can be accomplished before November 1 of the year in which the assessment is made or within 60 days of the receipt of the written complaint, whichever is later.

After receiving the complaint, the Department will send questionnaires to the property owner and municipal clerk. Next, an informal conference is held where the property owner and assessor may present evidence as to their opinion of value. The Department will the make a decision based on the evidence, to either sustain or adjust the assessment, or it will order one of its appraisers to further investigate the appeal.

At the conference the assessor should bring the property's record card for verification of data, sales analysis information, and any other pertinent data to substantiate the value.

The property owner should bring information to help support this or her opinion of value. This may include the following: a recent sale of the property, recent comparable sales, a recent appraisal, pictures, and evidence of any discrepancies in the assessment records.

The Department uses information from its sales and fielded sales analysis systems to determine the level of assessment for the same class of property in the municipality. It compares the Full Value assessment to the assessed value of the property. If the property is found to be 10% or more over assessed the Department will lower the assessment.

Example: If a property has a \$95,000 assessed value, and the municipal level of assessment is 85.20%, the estimated full value assessment will be \$111,500 (\$95,000/.8520). If the market value is determined to be \$100,000, the property is over-assessed by 11.5% ((\$111,500-100,000)/100,000). Therefore, the Department would reduce the assessment.

If the assessment is adjusted by the Department, it shall be substituted for the assessed value of the property shown on the tax roll, and the taxes computed and paid accordingly. If the Department has not completed the revaluation by the time of the tax levy, the taxes on the property shall be based on the contested value. The property owner shall pay in full the tax based upon the contested valuation. If the Department reduces the value of the property, the property owner may file a claim under s. 74.37, Stats., for a refund of the taxes paid on the "over-assessment."

When the Department reduces the value of a property, its expenses for the revaluation are charged back to the municipality. The charge back, based on staff time, is limited to a maximum \$300. When the department sustains the assessment, no charges are incurred.

All individuals appealing under this section must have first contested their assessment by presenting a formal objection to the Board of Review for that year under s. 70.47, Stats. Appeals from the determination of the Department of Revenue shall be by an action for certiorari in the circuit court of the county in which the property is located.

18-22 Revised 12/08

### TO MUNICIPALITY AND COURT

The following statutes explain the procedures for appealing an assessment to the municipality.

**Note:** Check current statutes for accuracy.

### 74.33 Sharing and charging back of taxes due to palpable errors.

- (1) GROUNDS. After the tax roll has been delivered to the treasurer of the taxation district under s. 74.03, the governing body of the taxation district may refund or rescind in whole or in part any general property tax shown in the tax roll, including agreed-upon interest, if:
  - (a) A clerical error has been made in the description of the property or in the computation of the tax.
  - (b) The assessment included real property improvements which did not exist on the date under s. 70.10 for making the assessment.
  - (c) The property is exempt by law from taxation, except as provided under sub. (2).
  - (d) The property is not located in the taxation district for which the tax roll was prepared.
  - (e) A double assessment has been made.
  - (f) An arithmetic, transpositional or similar error has occurred.
- (2) EXCEPTIONS. The governing body of a taxation district may not refund or rescind any tax under this section if the alleged error may be appealed under s. 70.995(8)(c) or if the alleged error is solely that the assessor placed a valuation on the property that is excessive.
- (3) CHARGING BACK AND SHARING TAXES. If an error under sub. (1) has been discovered, the governing body of the taxation district shall proceed under s. 74.41.

### 74.35 Recovery of unlawful taxes.

(1) DEFINITIONS. In this section "unlawful tax" means a general property tax with respect to which one or more errors specified in s. 74.33(1)(a) to (f) were made. "Unlawful tax" does not include a tax in respect to which the alleged defect is solely that the assessor placed a valuation on the property that is excessive.

#### (2) CLAIM AGAINST MUNICIPALITY.

- (a) A person aggrieved by the levy and collection of an unlawful tax assessed against his or her property may file a claim to recover the unlawful tax against the taxation district which collected the tax.
- (b) A claim filed under this section shall meet all of the following conditions:
  - 1. Be in writing.
  - 2. State the alleged circumstances giving rise to the claim, including the basis for the claim as specified in s. 74.33 (1)(a) to (e).
  - 3. State as accurately as possible the amount of the claim.
  - 4. Be signed by the claimant or his or her agent.
  - 5. Be served on the clerk of the taxation district in the manner prescribed in s. 801.11(4).
- (2m) EXCLUSIVE PROCEDURE. A claim that property is exempt, other than a claim that property is exempt under s. 70.11(21)(a) or (27), may be made only in an action under this section. Such a claim may not be made by means of an action under 74.33 or an action for a declaratory judgment under s. 806.04.

18-23 Revised 12/08

### (3) ACTION ON CLAIM.

- (a) In this subsection, to "disallow" a claim means either to deny the claim in whole or in part or to fail to take final action on the claim within 90 days after the claim is filed.
- (b) The taxation district shall notify the claimant by certified or registered mail whether the claim is allowed or disallowed within 90 days after the claim is filed.
- (c) If the governing body of the taxation district determines that an unlawful tax has been paid and that the claim for recovery of the unlawful tax has complied with all legal requirements, the governing body shall allow the claim. The taxation district treasurer shall pay the claim not later than 90 days after the claim is allowed.
- (d) If the taxation district disallows the claim, the claimant may commence an action in circuit court to recover the amount of the claim not allowed. The action shall be commenced within 90 days after the claimant receives notice by certified or registered mail that the claim is disallowed.
- (4) INTEREST. The amount of a claim filed under sub. (2) or an action commenced under sub (3) may include interest computed from the date of filing the claim against the taxation district, at the rate of 0.8% per month.

### (5) LIMITATIONS ON BRINGING CLAIMS

- (a) Except as provided under par. (b), a claim under this section shall be filed by January 31 of the year in which the tax is payable.
- (b) A claim under this section for recovery of taxes paid to the wrong taxation district shall be filed within 2 years after the last date specified for timely payment of the tax under s. 74.11, 74.12, 74.85 or 74.87.
- (c) No claim may be filed or maintained under this section unless the tax for which the claim is filed, or any authorized installment payment of the tax, is timely paid under s. 74.11, 74.12, 74.85 or 74.87.
- (d) No claim may be made under this section based on the contention that the tax was unlawful because the property is exempt from taxation under s. 70.11(21)(a) or (27).
- (6) COMPENSATION FOR TAXATION DISTRICT. If taxes are refunded under sub. (3), the governing body of the taxation district may proceed under s. 74.41.

#### 74.37 Claim on excessive assessment.

(1) DEFINITION. In this section, a "claim for an excessive assessment" or an "action for an excessive assessment" means a claim or action, respectively, by an aggrieved person to recover that amount of general property tax imposed because the assessment of property was excessive.

### (2) CLAIM.

- (a) A claim for an excessive assessment may be filed against the taxation district, or the county that has a county assessor system, which collected the tax.
- (b) A claim filed under this section shall meet all of the following conditions:
  - 1. Be in writing.
  - 2. State the alleged circumstances giving rise to the claim..
  - 3. State as accurately as possible the amount of the claim.
  - 4. Be signed by the claimant or his or her agent.
  - 5. Be served on the clerk of the taxation district, or the clerk of the county that has a county assessor system, in the manner prescribed in s. 801.11(4) by January 31 of the year in which the tax based upon the contested assessment is payable.

18-24 Revised 12/08

### (3) ACTION ON CLAIM.

- (a) In this subsection, to "disallow" a claim means either to deny the claim in whole or in part or to fail to take final action on the claim within 90 days after the claim is filed.
- (b) The taxation district or the county that has a county assessor system shall notify the claimant by certified or registered mail whether the claim is allowed or disallowed within 90 days after the claim is filed.
- (c) If the governing body of the taxation district determines that a tax has been paid which was based on an excessive assessment, and that the claim for an excessive assessment has complied with all legal requirements, the governing body shall allow the claim. The taxation district treasurer shall pay the claim not later than 90 days after the claim is allowed.
- (d) If the taxation district disallows the claim, the claimant may commence an action in circuit court to recover the amount of the claim not allowed. The action shall be commenced within 90 days after the claimant receives notice by registered or certified mail that the claim is disallowed.

### (4) CONDITIONS.

- (a) No claim or action for an excessive assessment may be brought under this section unless the procedures for objecting to assessments under s. 70.47, except under s. 70.47(13), have been complied with. This paragraph does not apply if notice under s. 70.365 was not given.
- (b) No claim or action for an excessive assessment may be brought or maintained under this section unless the tax for which the claim is filed, or any authorized installment of the tax, is timely paid under s. 74.11, or 74.12.
- (c) No claim or action for an excessive assessment may be brought or maintained under this section if the assessment of the property for the same year is contested under s. 70.47 (13) or 70.85. No assessment may be contested under s. 70.47 (13) or 70.85 if a claim is brought and maintained under this section based on the same assessment.
- (5) INTEREST. The amount of a claim filed under sub. (2) or an action commenced under sub. (3) may include interest at the average annual discount rate determined by the last auction of 6-month U.S. treasury bills before the objection per day for the period of time between the time when the tax was due and the date that the claim was paid.
- (6) EXCEPTION. This section does not apply in counties with a population of 500,000 or more.
- (7) COMPENSATION. If taxes are refunded under sub. (3), the governing body of the taxation district or county that has a county assessor system may proceed under s. 74.41.

### **REASSESSMENTS UNDER SECTION 70.75**

The Board of Review and appeals described to this point are all designed to provide legal remedy and relief from excessive assessment for individual parcels of property. However, the legislature has also provided remedy in those situations where the legality or equity of the entire assessment roll is in question.

Section 70.75 Stats., permits the owners of not less than five percent of the assessed value of all the taxable property in any taxation district to file a written complaint with the Department of Revenue (except in cities of the 1<sup>st</sup> class). The basis of the complaint must be that the assessment of property in the taxation district is not in substantial compliance with the law and that the interest of the public will be promoted by a reassessment.

18-25 Revised 12/08

The term "reassessment" as it relates to s. 70.75, Stats., means the actual doing over of the assessment roll. Such action would be taken, if after a full investigation, the Department of Revenue was satisfied that a complaint appeared to have merit. Certified expert help or employees of the Department of Revenue would be appointed by the Department to prepare a new roll, and the Department would supervise the work that is performed throughout the course of the reassessment. The assessment roll completed by the appointed person(s) then becomes a legal substitute for the original assessment roll. Reviewing and correcting of the roll is done by a special three-person Board of Correction which is also appointed by the Department. The Board of Correction replaces the local Board of Review. If the reassessment cannot be completed in time to take the place of the original assessment, correction of the inequalities may be made in the subsequent year. All fees and expenses for the reassessment are paid by the Department of Revenue and then charged back to the taxation district.

Since a reassessment incurs considerable extra expense to a taxation district, and since the public interest is a primary consideration, the Department of Revenue has the responsibility of deciding when the inequities in the original assessment are great enough to warrant the additional expense of a reassessment. The legislature has recognized that the inequities may be of various degrees, and has therefore provided as an alternative to a reassessment, special supervision of succeeding assessments under s. 70.75(3) Stats. Under this alternative the Department of Revenue may appoint one or more employees of the Department or other qualified persons to assist the assessor in making the assessment of the following year. In this case, the previous year's assessment roll is not affected. As in a reassessment, the Department supervises the work that is performed. Expenses throughout a supervised assessment are paid by the Department and then charged back to the taxation district upon completion of the project. Unlike a reassessment, the local Board of Review is not relieved of any responsibility when a supervised assessment is performed. It has the same powers, duties, and limitations as in any ordinary assessment year.

#### ADMINISTRATIVE PROCEDURE

### Time for Application

The Department of Revenue will not take jurisdiction in any reassessment application until the assessment being appealed has in fact, been completed by the assessor, and the Board of Review has discharged its duties relative to the assessment and has finally adjourned. At such time, if property owners believe that there are extensive inequities in the assessments or that the assessments are not in substantial compliance with the law, they may petition the Department of Revenue for a reassessment of the entire municipality. Petition forms can be obtained from the Department of Revenue.

### Verification of Statutory Requirements

Upon receipt of the application or petition for reassessment the Department sends a copy of the petition to the clerk of the taxation district for verification of the requirement that the signers of the petition own property whose aggregate assessed value for the year complained of is not less than 5 percent of the local assessed value of all taxable property in such taxation district.

### **Duty to Review is Mandatory**

When a petition for reassessment is filed, the Department of Revenue is required to review the assessment being appealed and make a full investigation. The review and investigation cannot be impaired or set aside by any action of any one or more property owners represented on the petition once it has been filed with the Department.

18-26 Revised 12/08

Wisconsin Property Assessment Manual Chapter 18 Board of Review and Assessment Appeals The Department of Revenue may not review a petition filed by a property owner who owns more than 5 percent of the assessed valuation in the taxation district if within the 3 years preceding the date of the petition that person petitioned for a reassessment and the Department did not order a reassessment or a supervised assessment. However, if the property owner is joined by another owner or owners of an additional 5 percent of the assessed valuation the taxation district, the Department shall then proceed to review the assessment.

### **Hearing Conducted by the Department**

As part of its investigation into the merits of the application for reassessment the Department is required to hold a hearing within or near the taxation district in which the reassessment is sought. This is an administrative hearing which is basically fact finding. Notice of the hearing, specifying the time and place is to be mailed to the clerk of the taxation district and the first signer of the application for reassessment, not less than 8 days before the time fixed for the hearing. At the hearing, testimony may be offered as to the inequity or equity of the assessment, whether or not the public interest will be promoted by a reassessment and such other matters as may be desired by the Department of Revenue.

### Investigation by the Department of Revenue

The hearing is only part of the considerations taken into account by the Department of Revenue. Subsequent to the hearing, a full investigation is made by the staff of the Department, which includes a review of testimony presented, existing assessment records, valuation procedures, and the assessment uniformity or disparity. Depending on the circumstances in each appeal, the field investigation involves the following considerations:

- 1. Dispersion studies A random sample of parcels from the assessment roll for the year in question is selected for further investigation.
- 2. When sufficient sales are available, a detailed statistical analysis of assessment/sales ratios is performed and evaluated by the Department.
- 3. Existing record cards and maps An evaluation is made of the database contained on the record cards relative to land and improvements. The real estate record cards are of vital importance; if a taxation district has adequate records available, it is often possible for the local assessor to correct inequities in the subsequent assessment rolls.
- 4. Valuation procedures The valuation procedures as they pertain to real and personal property are analyzed. For example, the method used in valuing land with respect to classification, soil types, frontages, etc., are examined; personal property valuation compliance and audit procedures are considered.
- 5. The ratio of assessment for the various classes are examined to determine if equity exists between the classes of property.

18-27 Revised 12/08

#### FINAL DETERMINATION AND ORDER

The interests of the public and all information in the files and records of the Department of Revenue, as well as the testimony given at the hearing and the results of the field investigation are considered before a determination is made regarding any application for reassessment. In issuing its determination and order the Department has four distinct alternatives:

- 1. It may order a reassessment of all or of any part of the taxable property in the taxation district pursuant to s. 70.75(1), Stats.
- 2. It may order a special supervision of succeeding assessments pursuant to s. 70.75(3) Stats.
- 3. It may deny or dismiss the application for reassessment for the reason that such application is without merit and not in the public interest.
- 4. It may dismiss any petition for reassessment if, prior to the entry of a reassessment order the taxation district involved determines under s. 70.055 that employing expert help to aid in assessing property would be in the public interest and if, after receiving departmental approval, the taxation district does employ expert help for either of the 2 years following the assessment year complained of.

18-28 Revised 12/08

#### MANUFACTURING PROPERTY APPEALS

Manufacturing property is assessed by the Department of Revenue and therefore, is not subject to the same appeal process as is other property. Please refer to page 10-2 of this Manual for further information on the appeal of manufacturing property assessments.

#### APPEALS ON SCHEDULE D-1 EXEMPT COMPUTER EQUIPMENT FORM PA-003

When the assessor makes changes to the value of computer equipment in Schedule D-1 of the personal property statement, a Notice of Change to Reported Exempt Computers should be sent to the owner. Owners may file an objection under Wisconsin Statute section 70.995(8).

Appellants must file their objection and include a \$45 filing fee with the State Board of Assessors along with form PA-137. That form, along with instructions, is available through the following link:

http://www.revenue.wi.gov/forms/manuf/pa-137.pdf

#### **RELATED FORMS**

The following link provides access to property tax related forms including:

PA-115A	Objection for Real Property Assessment
PA-115B	Objection for Personal Property Assessment
PR-302	Notice of Board of Review Determination
PR-800	Summary of Board of Review Proceedings

http://www.revenue.wi.gov/forms/govasr/spflist.html

18-29 Revised 12/08

#### CHAPTER 19

# REVALUATION

A revaluation is the process of revaluing all taxable real and personal property in a municipality for the purpose of creating equitable assessments at market value. It includes the preparation of a property record card for each parcel including vacant land; classification and grading of land; on-site inspections of each property; measuring each building and recording the interior and exterior physical characteristics; and estimating the market value of each property based upon sales of comparable properties, construction costs, and when applicable, the income producing capability of the property. The basic objective of a revaluation is to achieve equity in the assessments so each property bears only its fair share of the property tax burden.

There are several reasons why a revaluation may be needed: (1) inequities may exist in the assessments of properties within classes; (2) inequities may exist between the various classes of property; (3) the governing body may want to update the assessment records to show the physical characteristics of all taxable property; (4) the governing body may desire a complete inventory of all taxable property; and (5) the current assessments may not have been made in compliance with the law.

There are a number of different ways that a revaluation may be undertaken. The municipality may hire expert help under s. 70.055, Stats.; one or more assistant assessors may be hired under s. 70.05(2), Stats., to assist the local assessor in performing a revaluation; or taxpayers may petition the Department of Revenue for action under s. 70.75, Stats. Each of these alternatives involves the hiring of expert help; however, a revaluation may also be performed by the assessor as part of the annual assessment.

# SECTION 70.05(5)(b) - TRESPASS

The trespass bill, which was signed November 12, 2009, states in part "Before a city, village, or town assessor conducts a revaluation of property under this paragraph [Section 70.05(5)(b) Wis. Stats.], the city, village or town shall publish a notice on its municipal Web site that a revaluation will occur and the approximate dates of the property revaluation. The notice shall also describe the authority of an assessor, under Section 943.13, Wis. Stats. and Section 943.15, Wis. Stats., to enter land. If a municipality does not have a Web site, it shall post the required information in at least 3 public places within the city, village or town." (Emphasis added.)

The trespass law entitles the assessor to enter a property once during an assessment cycle unless the property owner authorizes additional visits. If the property owner denies the assessor access to the property, the assessor must maintain a list of denied entries. Sections 943.13 and 943.15 pertain to the entry onto the property. Assessors and their staff should understand the conditions included in these statutes. The major conditions for entry are listed below:

- The reason for the entry must be to make an assessment on behalf of the state or a political subdivision.
- The entry must be on a weekday during daylight hours, or at another time as agreed upon with the property owner.
- The assessor's visit must not be more than one hour.
- The assessor must not open doors, enter through open doors, or look into windows of structures.
- If the property owner or occupant is not present, the assessor must leave a notice on the principal building providing the owner information on how to contact them.
- The assessor may not enter the premises if they have received a notice from the property owner or occupant denying them entry.
- The assessor must leave if the property owner or occupant asks them to leave.

19-1 Revised 12/10

#### **SECTION 70.055 - EXPERT HELP**

A revaluation would be conducted under this section when the governing body determines it is in the public interest to employ expert help so the assessments are made in compliance with law. To initiate action under s. 70.055, Stats., the governing body passes an Expert Assessment Resolution (see sample copy included at the end of this chapter), which establishes a record of the body's intent. The resolution is sent to the Department of Revenue, Supervisor of Equalization for that district, who is available for assistance, and provides the governing body with information on a revaluation, a copy of the state standard contract and specifications, and guidelines for completing the contract. The Department of Revenue prescribes a standard contract and specifications for revaluations performed under this section. Sample copies of each are included at the end of this chapter.

The Department also provides the municipality with a list of certified expert help interested in performing revaluations in the state. This list can be used by the governing body to obtain proposals for a revaluation.

Prior to soliciting bids on a revaluation, there are specific areas of the standard contract that must be completed by the municipality, including the name of the district to be revalued, the year of the revaluation, the parcel count, the completion date for the revaluation, number of days for open book conferences, the individual to whom the bids are to be submitted, and the date that the bids will be opened and an appraiser selected. Once this has been done, various certified expert appraisers are asked to submit bids on the standard contract forms which are sent out by the governing body. These proposals are returned to the governing body who selects the expert help of its choice

#### **SELECTING THE EXPERT HELP**

When selecting expert help to perform a revaluation, the municipality should consider the amount of the bid and the qualifications, experience, and reputation of the person or firm. The lowest bid may not always be the most economical in the long run. Each bid received should be analyzed in terms of the base compensation, amount charged for the assessment of additional parcels, charges for Board of Review meetings, etc. Past experience in terms of the size of revaluations performed may be important and should be investigated. The expert help should also be asked to provide a list of municipalities where they have performed revaluations, and each should be contacted to learn about the quality of the work performed. The municipality must also consider the ability of the expert help to meet their needs in terms of the number of personnel required to perform the job within the project timeline; material resources, such as data processing capabilities; and financial resources, such as the ability to obtain a performance bond, and other required insurance premiums. After considering all of these factors, the municipality selects an individual or firm that it feels is capable of completing the revaluation in a timely and equitable manner. The person or independent contractor hired must be currently certified at the appropriate level by the Department of Revenue.

Prior to beginning work, the expert help must file an oath of office with the municipal clerk, as provided by s. 19.01, Stats. A list of all personnel to be performing work and the type of work performed by each (excluding clerical staff) must also be filed by the expert help. With the exception of clerical support, all personnel assisting the expert help must also be certified.

#### RESPONSIBILITIES OF THE LOCAL ASSESSOR

With the execution of the contract, an assessment board is created which includes the expert help and the local assessor. For the term of the contract, the expert help has the same powers and duties as the regular assessor; however, the local assessor has not been relieved of any responsibilities. Section 70.055, Stats., states in part "when so appointed, such expert help, together with the assessor, shall act as an assessment board in exercising the powers and duties of the assessor during such employment, and the concurrence of a majority of such board shall be necessary to determine any matter upon which they are required to act. . . ." For this reason, the local assessor is encouraged to participate in every stage of the revaluation. This participation can be an invaluable learning experience for the local assessor, who will maintain the assessments in subsequent years.

While it may not be possible to work with the expert help on a daily basis, the assessor should meet with the expert help regularly to monitor the quantity and quality of the work performed throughout the revaluation. Specific areas to be reviewed include:

**Data Collection** The property record cards should be reviewed to verify the data collected. Complete, accurate, and consistent data must be collected on each property to properly perform the assessments. If a municipality considers it likely that future assessments may be done using automated data processing systems, care should be taken to see that data collected is in the proper format.

**Land Classification** The classification and grading of land should be reviewed and spot-checked in the field to be sure it is correct.

Sales Analysis Accurate and well-organized sales data is essential to effectively perform the assessments. All sales must be analyzed to separate the usable sales from those which are not "arm's-length," determine the amount of each sale attributable to land and improvements, develop unit values for land, measure depreciation for improvements, etc. The sales analysis must be in writing so there is documentation to show how the sales were used in estimating market value.

**Values** The unit values developed for land should be reviewed for accuracy. Because of the wide range of desirability, productivity, and use of land, there should be a range of values for each land unit. Statistical data on land values can be obtained from the Department of Revenue district offices, and should be used to check the unit values developed by the expert help. Once the assessments for both vacant and improved properties have been completed, they should be compared against the assessments of similar properties for equity, and against recent comparable sales to determine if they reflect the market. In areas where there are sufficient sales, dispersion studies should be performed to measure assessment performance. For more information on how to perform dispersion studies, refer to Chapter 14.

**Manual Usage** The completed record cards should be reviewed to assure that all properties have been valued in accordance with the Wisconsin Property Assessment Manual, with proper base costs and local modifiers. A review should also be made of market adjustments to be sure that any adjustments made are warranted, and that they are properly documented on the property record cards.

**Computations** The pricing of the record cards should be checked for errors in computation and pricing procedures.

**Documentation** There should be adequate documentation to show how the assessments were derived. This will greatly aid the assessor in maintaining the assessments in subsequent years. Documentation should be provided for all data used in the income approach, such as rental data, operating statements, and derivation of capitalization rates; unit values for land; depth factor tables, justification for the local modifiers, and all sales analyses performed for vacant and improved properties.

Any problems or errors that are found to exist in any of these areas should be discussed with the expert help so they can be resolved before completion of the project.

The situation may occur where the assessor and expert help have differing opinions regarding work methods, valuation procedures, and the final value estimates. This can be a problem since the law requires that the concurrence of a majority of the assessment board is necessary to determine any matter upon which they are required to act. If it becomes apparent that this will be a problem throughout the revaluation, the governing body may request that an employee of the Department of Revenue be designated to serve as a member of the assessment board along with the assessor and expert help. All three parties then become responsible for the assessments and as such, would sign the assessment roll. If no members of the assessment board are willing to sign the roll, signature by a majority of the board would still constitute a legal assessment roll.

In summary, the assessor's responsibilities during a revaluation have not been lessened; therefore, the municipality must still have an assessor, even though expert help will actually be performing the assessment work. The municipality may not hire expert help under s. 70.055, Stats., to serve in the dual capacity of expert help and assessor. The Department of Revenue Legal Section has determined that this would constitute a conflict of interest that could jeopardize the validity of the entire assessment. This could result in the legality of the assessments being challenged by taxpayers of the municipality.

#### **PAYMENT OF THE EXPERT HELP**

Under the standard contract the municipality pays the expert help for services performed on a monthly basis. The expert help submits statements to the municipal clerk each month, reflecting the amount of work completed for that month, and the amount due less a retainment of ten percent. The retainment is held by the municipality until the revaluation project is completed, and is paid to the expert help upon the final adjournment of the Board of Review, along with any additional compensation that may be due for Board of Review appearances, correction of legal descriptions, assessment of additional parcels, etc., as provided in Article II of the standard contract.

All statements should be reviewed by the clerk for errors in computation, and verified by the assessor to ensure that they accurately reflect work completed. Upon approval of each statement, it should be promptly processed for payment.

## **SECTION 70.05(2) - ASSISTANT ASSESSOR**

Many municipalities hire expert help under s. 70.05(2), Stats., to perform a revaluation while acting in the official capacity of assistant assessor. In such cases, most of the assessment work is actually performed by the expert help as under s. 70.055, Stats.; however, the statutory assessor still has the final responsibility for the assessment.

When a revaluation is conducted under this section, the municipality is not statutorily required to use the standard contract and specifications prescribed by the state for revaluations under s. 70.055, Stats.; however, the municipality should be sure that the contract used meets their needs. The contract should clearly spell out the scope of the work to be performed, including services to be provided by the expert help, local assessor, and municipality; the number and type of properties to be valued; the availability of existing records; the correction of legal descriptions; whether mapping services are to be provided; what type of public relations the expert help must provide; what standards of performance are required; whether the expert help must hold open book conferences; insurance and bonding requirements for the expert help; when work is to begin and end; how compensation will be handled; turn over of records upon completion of the project; and any other areas that the municipality feels are important and will help to ensure a good revaluation. The state prescribed contract meets these criteria and its use is therefore recommended even though it is not statutorily required.

When the specifications for a revaluation are clearly outlined in the contract, all bids received will be based on the same criteria, allowing for competitive bidding. In addition, when all parties understand exactly what work is to be performed and by whom, prior to beginning the project, numerous problems can be avoided.

Once a contract has been drawn up by the municipality, bids should be solicited from certified expert help. Based upon the bids received, the municipality selects the assistant assessor to work with the local assessor in performing the revaluation. The same factors considered when hiring expert help under s. 70.055, Stats., should be considered when hiring expert help under this section.

While the expert help may actually be performing the bulk of the assessment work, the assessor is the person with statutory liability for the assessments. As such, the assessor must keep informed of the work performed, procedures used, and whenever possible, be actively involved in the creation of the assessments so that when the revaluation is completed the assessor will have enough confidence in the values to be able to sign the assessment roll in good conscience. If unable to work directly with the expert help in performing the revaluation, at a minimum the assessor should review data collection, land classification, sales analyses, values, manual usage, computations, and documentation, as discussed previously.

It is possible that the assessor and expert help may have different opinions regarding methods used in deriving the assessments and the assessments themselves, resulting in the assessor's refusal to sign the assessment roll. Should this occur, defense of the assessments then becomes the responsibility of the municipality, as determined by the courts in the case of Bass v. Fond du Lac County, 60 Wis. 516. In this case the court found that absence of the assessor's signature on the assessment roll is evidence of the inequality or injustice of the assessment, and shifts the burden of proving it equitable and just to the municipality.

#### SECTION 70.75 – REASSESSMENT AND SUPERVISED ASSESSMENT

Under s. 70.75, Stats., property owners may petition the Department of Revenue for reassessment of the taxation district. The basis for the petition must be that the assessments are not in compliance with the law and that it is in the public interest for all property to be reassessed. If, after conducting a public hearing and investigating the assessment situation, the Department finds that the inequities in the assessments are extensive and of a nature to warrant intervention by the Department, it may order either a reassessment under s. 70.75(1), Stats., or a supervised assessment under s. 70.75(3), Stats. Procedures for filing a complaint and the Department's investigation are discussed in Chapter 18, which deals with assessment appeals.

At this point it is necessary to differentiate between a revaluation, reassessment, and supervised assessment. Theoretically, a revaluation, reassessment, or supervised assessment will each have the same end result; that is, each should produce equitable and uniform assessments. The term "reassessment" as it relates to s. 70.75, Stats., means the actual doing over of the assessment roll. Such action would be taken if, after a full investigation, the Department of Revenue was satisfied that a complaint appeared to have merit. One or more persons would be appointed by the Department to reassess the municipality, preparing a new assessment roll. The roll prepared by the appointed person(s) is then a legal substitute for the original assessment roll.

The term "revaluation" usually refers to the hiring of an assistant assessor(s) or expert help to aid in making a new assessment, although the assessor may perform a revaluation without outside assistance. In any case, the previous year's assessment roll is not affected as it is with a reassessment.

Closely related to the revaluation is a supervised assessment. This is the alternative to a reassessment and is provided for under s. 70.75(3), Stats. Under this alternative one or more persons are appointed by the Department of Revenue to assist the assessor in making the assessment for a year following the assessment being appealed. The effect of a supervised assessment is essentially the same as a revaluation under s. 70.055, Stats.

When a supervised assessment or a reassessment is ordered by the Department, the work is performed by expert help selected by the Department, or by members of the Department of Revenue. Expert help is hired by the Department, using the state prescribed contract and specifications for work performed under ss. 70.75(1) and (3), Stats. When selecting expert help to perform the assessment work, the Department considers the same factors that were discussed previously in regard to selecting expert help. Should extenuating circumstances exist, such as the unavailability or unwillingness of expert help to perform the work, members of the Department of Revenue can be appointed to perform the assessments; however, this rarely happens.

#### INVOLVEMENT OF DEPARTMENT OF REVENUE

The major difference between work performed under s. 70.75, Stats., and revaluations conducted under ss. 70.055 and 70.05(2), Stats., is the degree of involvement by the Department of Revenue. When a reassessment is performed under s. 70.75(1), Stats., the entire assessment and review functions are removed from the hands of the municipality. It is the Department of Revenue that solicits contract proposals and hires expert help. The Supervisor of Equalization obtains a blank assessment roll, and all other necessary forms to be used by the expert help in performing the reassessment. All work performed by the expert help is reviewed and supervised by the Department. In addition, a special three person Board of Corrections is appointed by the Department of Revenue to replace the local Board of Review. This board is responsible for examining the assessment roll prepared by the expert help, and reviewing and correcting the assessments in the same manner as a Board of Review. Throughout the entire course of the reassessment, the expert help is paid by the Department of Revenue. All costs incurred by the Department, including supervision and payment of the expert help, are billed to the municipality when the project is completed.

When a supervised assessment is conducted under s. 70.75(3), Stats., the Department of Revenue is again responsible for selecting the expert help, supervising the work performed and paying the expert help; however, the municipality is still involved in the assessment and review process. The local assessor is a member of the assessment board, along with the expert help, and a designee of the Department of Revenue. While the Department supervises the assessments, the local assessor, as a member of the assessment board, should be aware of the status of the revaluation and the procedures used in performing the assessments. The assessor is also responsible for

performing all work required of the assessor in regard to valuing mobile homes subject to the monthly mobile home parking permit fee and valuing personal property. When a supervised assessment is performed, the local Board of Review has the same powers, duties, and limitations as in any ordinary assessment year. In essence a supervised assessment is basically the same as a revaluation under s. 70.055, Stats., with the exception of the Department's selection, payment, and supervision of the expert help.

# **SECTION 70.05 (5) - MARKET VALUE ASSESSMENT**

Under Section 70.05(5)(d), the assessed value of each major class of property must be within ten percent (10%) of the full value of the same major class of property, **in the same year**, at least once in the five-year period consisting of the current year and the four previous years. Full value is defined as the total value of each major class of property (excluding manufacturing) as determined by the Department of Revenue August 15 of each year. Major class of property means any class of property that includes more than five percent (5%) of the full value of the taxation district. For purposes of this law, undeveloped land, agricultural forest, forest, and other (Classes 5, 5M, 6 & 7) are treated together as one class.

If the Department of Revenue determines that the assessed to full value of each major class of property (excluding manufacturing) has not been established within 10% of each other, **in the same year**, at least once in the four-year period consisting of the current year and the three previous years, the Department will notify the clerk of the district. The Department's official notification will be in writing and mailed to the clerk on/or before November 1 of the year of determination.

The notice will list the percentages of assessed to full value of each major class of property for each of the four years in question (the current and the three previous years). It will state that the taxation district has one more year to meet the requirements of the law. If the taxation district in the subsequent (fifth) year is still not in compliance with the law, the district's assessment staff will be required to participate in an educational program provided by the Department of Revenue the following (sixth) year.

If, in both the year in which the assessment staff receives training (sixth) and the next year (seventh), the assessed value of each major class of property is not within 10% of the full value of the same major class of property, the Department will order special supervision of the subsequent year's (eighth) assessment under Section 70.75(3).

When the Department orders a special supervision under s. 70.05, it is not required to hold a public hearing to gather information as it is with a taxpayer-initiated petition for reassessment under s. 70.75.

The Department's involvement in this process is the same as already outlined previously under SECTION 70.75 REASSESSMENT AND SUPERVISED ASSESSMENTS. All costs of the Department of Revenue in connection with special supervision under this section will be billed to the taxation district.

#### LOCAL ASSESSOR

It is not necessary that the municipality hire expert help under s. 70.055, Stats., or assistant assessors under s. 70.05(2), Stats., to perform a revaluation. In some cases the municipality may be aware of the need for a revaluation and may prefer that the assessor perform the work. In municipalities with a full-time assessor, this may necessitate the hiring of additional support staff. Where the assessor is a part-time position, it may require that the position be made full-time for the length of time necessary to perform the revaluation, and may require the hiring of additional staff.

Staffing needs will be dependent on the amount of work to be performed, and the time-frame to complete the revaluation. Chapter 3 provides information on staffing, productivity rates, and budgeting, which can be used to estimate the number of additional staff and budget requirements for an in-house revaluation. Once staffing and budget needs have been determined and provided, the assessor is ready to proceed with the revaluation project as follows:

#### **OBTAIN ASSESSMENT FORMS**

Prior to beginning the assessments, the assessor must obtain all of the necessary assessment forms and records, including property record cards, assessment notices, personal property returns, occupational tax forms, maps, soil surveys, aerial photos, real estate transfer returns, building permits, cost manuals and any other records that may be useful during the revaluation. It is particularly important that the assessor have a complete set of current maps for verifying legal descriptions and to be sure that no property is omitted from assessment.

#### DISTRIBUTE REPORTING FORMS

The assessor distributes the various report forms, such as the statement of personal property and occupational tax forms to the appropriate taxpayers. The forms should be distributed well in advance of the due date so taxpayers have enough time to properly complete the forms.

#### **REVIEW LEGAL DESCRIPTIONS**

Legal descriptions as listed in the assessment roll should be reviewed for errors, incorrect acreages, omissions, overlap, and failure to close. This is done using current maps, and helps to guarantee that all property in the municipality is accounted for. The real estate transfer returns should also be reviewed for land splits or combined parcels which necessitate the preparation of a new legal description. Any incorrect legal descriptions should be researched using deeds (found in the Register of Deeds Office). The county Real Property Lister can also be contacted for assistance in preparing new legal descriptions.

#### PREPARATION OF RECORD CARDS

The assessor must prepare appropriate property record cards for each parcel in the municipality, using current forms. The record cards should be labeled with the property owner's name and address as provided in s. 70.17, Stats., a legal description of the property, parcel number, and size of the land parcel when available. This information is generally available on adhesive backed labels from the county clerk or real property lister. Using upto-date maps, lot sketches should be drawn, and dimensions recorded on the residential and commercial property record cards. Sketches are particularly desirable for parcels that are not delineated on the maps (in such cases it will be necessary to refer to the legal descriptions to determine the size and shape of the parcel) or if maps are not conveniently available.

#### **DATA ORGANIZATION**

When labeling the property record cards, they should be arranged in some logical sequence to facilitate office and field operations. For example, all of the property cards for one subdivision should be grouped together and arranged by blocks, in numerical sequence; or in a rural area, the record cards for one section should all be grouped together, and then arranged in order beginning with those in the NE NE, then the NW NE, then the SW NE, and so on.

#### **ZONING**

Using current zoning maps, the zoning of each parcel should be recorded on the property record cards. Private deed restrictions are also noted on the cards.

#### **REVIEW OF BUILDING PERMITS**

Building permits should be reviewed, and the data contained on them posted on the appropriate property record cards. This provides a convenient history of any construction that has taken place on a building.

#### COLLECT AND ANALYZE COST DATA

Cost data should be collected from builders, developers, and property owners. This information can be used to verify the cost schedules in Volume 2 of the assessment manual, and to determine whether adjustments are needed in the local modifiers provided by the Department of Revenue.

### **COLLECT AND ANALYZE INCOME DATA**

Investors, lending institutions, realtors, and property managers should be contacted to obtain data to be analyzed for use in the income approach. Specific income data can also be obtained from property owners during the listing phase of the assessment process. Data to be collected and analyzed includes economic rents, typical vacancy rates, typical operating expense ratios, discount rates, and recapture rates. The income and expense data collected must be sufficient to derive capitalization rates, and accurate estimates of net income needed to effectively apply the income approach. When valuing income producing properties, all data must be properly documented and adequate records prepared showing the determination of value by the income approach.

#### **COLLECT AND ANALYZE SALES DATA**

The assessor must collect and analyze all available sales data for the municipality in order to effectively apply all three approaches to value. Real estate transfer returns are the primary source of sales information, and are provided to local assessors by the Department of Revenue. The assessor must verify the data contained on each transfer return to find out if the sale is arm's-length, learn the terms of the sale, and determine whether the sale price included personal property. Once the sales that are not arm's-length have been eliminated, the assessor can utilize the remaining data to perform sales analyses.

When analyzing the sales they should be divided into property groups that can be meaningfully compared against one another for valuation purposes. This is known as stratification. The sales should first be stratified by property classification. If there are a large number of sales, it may be possible to further stratify the sales by neighborhood, age, size, etc. Once the sales have been stratified, they are analyzed to separate the amount of sale attributable to land and improvements; to develop unit values for land; to measure accrued depreciation as evidenced by the difference between the cost of replacement new and sale price attributable to improvements; and to develop a systematic record of the findings of each sale investigated. The procedure for performing a sales analysis is discussed in more detail in Chapters 11 and 14. All sales analyzed should be properly documented so they can be used at Board of Review proceedings and referenced in the future as necessary.

The assessor may also supplement the data contained on the real estate transfer returns by contacting realtors, lending institutions, and property owners. All sales data should be posted on the property record cards.

#### **COLLECTION OF NEIGHBORHOOD DATA**

When performing field work, neighborhood data should be collected so it is possible to delineate neighborhoods. A neighborhood is an area exhibiting homogeneity in residential amenities, land use, economic and social trends, and housing characteristics. Each neighborhood should be assigned an arbitrary neighborhood code, which should be noted on the property record card. Neighborhood data should be complete in order to determine the variations in selling prices due to location. The data should include school district; various neighborhood characteristics such as the type (urban, suburban), the predominant use class, whether it is declining, improving, or relatively stable, accessibility to the central business district, shopping centers, housing characteristics, range of selling prices, etc; and a rating of the relative desirability of the neighborhood.

#### **COLLECTION OF PROPERTY DATA**

The data collected on each property should be complete, accurate, and consistent. All information should be collected and recorded on the property record cards. When making a field inspection, the lister should:

- 1. Provide identification and explain the purpose of the inspection to the property owner
- 2. Verify any sales information on the property
- 3. Check the property address
- 4. Verify the property classification and zoning
- 5. Interview the property owner and record all pertinent facts
- 6. Inspect the interior of the building, recording physical data
- 7. Measure and inspect the exterior of the building recording the story height and dimensions
- 8. Sketch (top view) the improvement showing all additions and porches
- 9. Select the proper quality and grade of the improvements consistent with the cost manual being used
- 10. Record site characteristics
- 11. Review the property record card for completeness and accuracy
- 12. Record the date of inspection on the property record card

When the listing is performed by the assessor the observed condition and "percent good" determination for the improvements can also be determined when collecting property data.

After the field inspection is completed, the property record cards are returned to the office for calculation of area and cost computations.

In those cases where the assessor or lister is unable to find the property owner at home, a "call back" form should be left at the property. The form should not be left in the mailbox since this is a violation of postal regulations. A call back is simply a form stating the purpose of the inspection, with a phone number and person to contact to arrange an appointment for the assessor to inspect the property.

If the assessor's request to inspect a property is refused, the assessor should make a request by certified mail (s. 70.47(7) (aa), Stats.), to inspect the building, stating the purpose of the inspection, the desired time of inspection, and advising the owner that refusal of the request will result in loss of the right to appeal the assessment. In those cases where the assessor is unable to gain entry, the improvement will have to be listed and valued according to the best information available.

#### LAND VALUATION

In 1998, agricultural lands began being assessed at "use-value," i.e., assessment based on the ability of the land to generate income. The Department of Revenue provides assessors with the values for agricultural lands on an annual basis. Chapter 11 provides details on how to assess agricultural lands.

Aerial photographs and soil surveys should be used in conjunction with (not in lieu of) field inspections to evaluate and classify, undeveloped and timber lands. Overlays should be prepared to show ownership lines and acreages, land classification and unit values used for each parcel valued. Land classification and grading must be recorded on the property record cards.

Basic unit values for residential and commercial lands are derived from an analysis of sales, rents, leases, and other available market data. In the analysis of market data, adequate records should be prepared showing the data collected and unit value determinations. Once unit values have been determined, they are applied to each parcel with adjustments made as necessary to account for the particular characteristics of the site. Land computations should be shown for each parcel on the property record cards.

#### VALUATION OF PERSONAL PROPERTY

The assessor should begin by preparing a list of all personal property accounts in the municipality. This can be compiled from the preceding year's assessment roll, and updated with additions or deletions that the assessor has discovered since the last assessment. The assessor should be sure that each property owner required to submit a personal property return has done so, and if not, they should be contacted to obtain the information. Any personal property returns submitted should be checked for arithmetic and procedural errors, and verified for accuracy in content. Since personal property returns are not required from farmers or other firms or corporations whose personal property is not used for the production of income, each such establishment must be visited to determine the amount and value of the personal property. The procedures discussed in Chapter 15 should be followed for the valuation of personal property.

#### **MOBILE HOMES**

In municipalities without a mobile home ordinance pursuant to s. 66.0435, Stats., the assessor must assess mobile homes as either real estate, or personal property. In municipalities where a mobile home ordinance is in effect, the assessor must determine the market value of each mobile home against which the prior year's net tax rate is applied to arrive at the monthly parking fee. The value of each mobile home under such an ordinance, however, is not entered in the assessment roll since mobile homes subject to an ordinance are exempt from the general property tax.

When valuing mobile homes, the assessor should use a mobile home listing form on which the physical features of each mobile home are recorded. Specific information to be collected on each mobile home includes: manufacturer, model, serial number, size, age, appearance, condition, number of rooms, foundation, siding, type of heat, utilities, any additions such as patios, porches, skirting, etc., and any extras such as air conditioning, fireplaces, basement, etc. A blue book price manual should be checked for information on the resale value of mobile homes, and mobile home dealers in the area should be contacted to obtain cost data. Where there have been mobile home sales, a sales analysis should be prepared in order to study the local market and to compare with the cost approach.

#### **APPROACHES TO VALUE**

The assessor must analyze the data collected on each property, giving consideration to the factors influencing the value of each property compared to others, and then process the data into a value indication by employing the cost, income, and market approaches (as applicable) to value.

The assessor must determine the value according to s. 70.32(1) by first considering "any recent arm's-length sales of the [subject] property to be assessed if according to acceptable appraisal practices those sales conform to recent arm's-length sales of reasonably comparable property." If no recent sales of the subject property exist, then the assessor must consider "recent arm's-length sale of reasonably comparable property." If no recent sales of the subject property and no recent sales of comparable property exist, then the assessor must consider "all factors that, according to professionally acceptable appraisal practices, affect the value of the property to be assessed." However, in the use of any approach other than the market approach for non-agricultural property, the final assessed values must be correlated to the statutory standard--ordinary market value.

#### FINAL REVIEW

After initial value estimates have been derived, each property must again be viewed, along with the property record card and value estimate. This is done to verify the accuracy of the data, to be sure that the replacement costs have been properly derived, and to make a judgment of the overall condition, desirability, and usefulness of each improvement to arrive at a depreciation estimate. When appropriate, net income should be capitalized into an indication of value to determine the loss of value attributable to functional and economic obsolescence. The depreciated improvement value is then added to the land value, and the total property value is reviewed against sales data for comparable properties to be certain that it is reasonable, and against the assessments of other properties to assure equity between properties. Where a determination of value has been made using the income approach, the value estimate must also be reviewed to make the proper correlation between the cost, market, and income approaches. A final review is a very important aspect of any revaluation project. It helps to eliminate errors in computations, ensure uniformity in record card and form completion by various personnel, and to be sure that all land and improvements have been properly accounted for.

#### MEASURE ASSESSMENT PERFORMANCE

Once the assessments have been established for each property, the values must be tested to find if they represent market value and if they are equitable. The best way to do this is through assessment/sales studies, provided there are a sufficient number of sales available. The procedures to be used for these studies are discussed in detail in Chapter 14.

#### COMPLETION OF ASSESSMENT ROLL

After the assessments have been reviewed in the field, and any necessary changes have been made, the assessor completes the assessment roll. For real estate, the class code, acreage, and assessment for each parcel is entered in the appropriate section of the roll. Personal property assessments are entered in the personal property section of the roll in alphabetical order. Following the open book conference, any additional changes that have been made in the assessments are recorded in the assessment roll and each page of the assessment roll is totaled and the real estate assessment roll and personal property assessment roll summaries are completed. When the assessment roll is turned over to the clerk the assessor completes the assessor's affidavit and signs the roll.

Revised 12/10

#### REPORTS TO THE DEPARTMENT OF REVENUE

When expert help has performed a revaluation, the expert help is responsible for completing the Municipal Assessment Report, and a listing of buildings on leased land for that year. If the revaluation is performed by the local assessor, the assessor continues to be responsible for completing and submitting the reports to the Department of Revenue in May. If the revaluation has not been completed by that time, a tentative Municipal Assessment Report should be submitted. That report should include increases in valuation due to annexations, new construction, property formerly exempt and now assessed, losses in value due to annexation, demolitions, and property becoming exempt. For personal property it should provide information on the value of personalty by class. The Supervisor of Equalization should be contacted for assistance in preparing these reports.

#### **ASSESSMENT NOTICES**

Upon completion and review of the assessments, assessment notices are mailed to all property owners in the municipality. Under ss. 70.055 and 70.75, Stats., by contract these notices must be mailed at least 15 days prior to the open book conferences. This is done for the convenience of taxpayers so they have time to review their assessments and make arrangements as necessary to attend the open book conferences. The notice form used is prescribed by the Department of Revenue as provided under s. 70.365, Stats., and must also include the dates and time for the Board of Review. The standard contract provides that the dates and times for the open book conferences also be included on the assessment notice.

#### **OPEN BOOK CONFERENCE**

An open book conference is an informal meeting which is held to allow taxpayers to discuss the new assessments with the assessor or expert help, learn how they were derived, and compare their assessments with others. The state standard contract specifies that an open book conference must be held by expert help when a revaluation is conducted under ss. 70.055 or 70.75, Stats. By allowing time to meet with taxpayers prior to turning the assessment roll over to the Board of Review, it may be possible to resolve problems and correct any errors that are discovered, thus decreasing the number of formal objections presented to the Board of Review.

After the open book conference has been held, the assessment roll is completed, signed by the appropriate person(s), and turned over to the clerk.

#### **COMPLETION DATE FOR A REVALUATION**

The completion date for a revaluation or a reassessment will vary, depending on the size of the municipality, types of properties, number of individuals working on the project, quality of maps available, accuracy of legal descriptions, and other factors. It is not uncommon for the completion date to extend beyond the statutory meeting date for the Board of Review; however, the completion date should in no case, extend beyond the normal time for extending the tax rolls and collecting taxes.

#### **BOARD OF REVIEW**

When a revaluation extends beyond the statutory meeting date for the Board of Review, the Board must still meet during the 30-day period beginning on the second Monday of May; however, at that time it would adjourn to the date that it is anticipated the assessment roll will be completed. The clerk must post written notice on the outer door of the place of meeting, stating the date and time to which the meeting has been adjourned. If the assessment roll still is not completed on the adjourned meeting date, the Board must again meet and adjourn to another date when it is anticipated the roll will be completed. The clerk must again post a written notice on the outer door of the meeting place stating the new date and time to which the meeting has again been adjourned. This procedure must be followed each time the assessment roll is not completed on the adjourned meeting date until the date that the assessment roll is completed. When the assessment roll is finally completed and the Board of Review meets, it must be in session the hours required by statute for the first meeting of the Board of Review.

The Board of Review's powers, duties, and limitations still hold as in any ordinary year, and its responsibilities have not been lessened by virtue of a revaluation. However, where the Department of Revenue has ordered a reassessment pursuant to s. 70.75(1), Stats., a special Board of Corrections, appointed by the Department of Revenue, would then be responsible for the review and correction of the assessments and the regular Board of Review members would be relieved of any responsibility in regard to those assessments. Reference should be made to Chapter 18 of this manual for additional information on Board of Review duties, responsibilities, and limitations.

### **MUNICIPALITY'S ROLE IN A REVALUATION**

When expert help is hired to perform a revaluation, the standard contract makes the municipality responsible for furnishing adequate office space, at no cost to the expert help for the duration of the revaluation. The space should be in or near the municipal hall, and should include desks, tables, chairs, file cabinets, heating, lighting, plumbing, telephone, and janitorial services. The municipality must take an active role in the promotion of public information regarding the revaluation.

During the revaluation, the expert help and/or assessor may have reason to refer to various municipal records. The municipality should make available previous assessment rolls and records, sewer and water layouts, building permits, tax records, records of special assessments, plats, and any other maps currently in their possession, at no cost. The municipality should also be certain that there are adequate maps for use during the revaluation. This is essential for the proper assessment of all property in the municipality.

The municipality must also provide approved forms, binders, record cards, adhesive backed labels, assessment notice forms, and any other materials as necessary for the completion of the revaluation. In addition, the name and address of the owner, legal description, and parcel number of each parcel to be appraised must be provided by the municipality. All of these materials can be obtained from the County Clerk or the Real Property Lister.

2009 Wisconsin Act 68 addresses notification which must be published or posted prior to commencement of a revaluation by an assessor. The trespass bill states in part "Before a city, village, or town assessor conducts a revaluation of property under this paragraph [Section 70.05(5)(b) Wis. Stats.], the city, village or town **shall** publish a notice on its municipal website that a revaluation will occur and the approximate dates of the property revaluation. The notice **shall** also describe the authority of an assessor, under Section 943.13, Wis. Stats. and Section 943.15, Wis. Stats., to enter land. If a municipality does not have a website, it **shall** post the required information in at least 3 public places within the city, village or town." (Emphasis added)

It is recommended that you provide a link to the above noted statutory references so that persons visiting your website could click on those links and review the statutes. Model language regarding this notice is provided below.

#### SAMPLE REVALUATION NOTICE

A revaluation of property assessments in the (<u>municipality</u>) shall occur for the <u>(year)</u> assessment year. The approximate dates of the revaluation notices being sent to property owners is expected to be in <u>(month/year)</u>. Please also notice that the Assessor has certain statutory authority to enter land as described in Sections 943.13 and 943.15, Wisconsin Statutes.

The ability to enter land is subject to several qualifications and limitations, as described within the foregoing statutes. Copies of the applicable statutes can be obtained at public depositories throughout the State of Wisconsin, and from the State of Wisconsin Legislative Reference Bureau website (<a href="www.legis.state.wi.us/rsb/stats.html">www.legis.state.wi.us/rsb/stats.html</a>) or a copy may be obtained from the municipal clerk upon payment of applicable copying charges.

#### **PUBLIC RELATIONS**

Prior to, and throughout the revaluation, it is important that taxpayers be aware of what is happening. The municipality should publish articles in the local newspaper prior to the revaluation so citizens are aware that a revaluation will be conducted, the purpose of the revaluation, who will perform it, when it will begin, and what to expect.

The municipality should also prepare some type of letter of introduction for all field staff, which should be presented along with a picture identification card, when inspecting each property. This will help to relieve apprehension on the part of property owners who may be reluctant to allow someone they do not know to enter their home. The Department of Revenue prepares letters of introduction for expert help hired under ss. 70.75(1) and (3), Stats.

To keep abreast of the status of the revaluation, it is necessary for the governing body to regularly meet with the assessor or expert help (as the case may be) to receive progress reports and discuss problems. By being continually aware of the status of the revaluation, the governing body is in a better position to keep the public informed, and to plan ahead for open book conference and Board of Review dates.

During the revaluation the public should be kept informed of the progress of the revaluation. This is best handled through the local newspaper. There should be coordination between the assessor or expert help and the governing body regarding news releases to the public. Many times the expert help has had experience in this area and will have suggestions for how to handle informational releases.

Personal contacts are an important aspect of a public relations program. When dealing with taxpayers, the assessor and expert help should project a courteous, cooperative, and helpful attitude. It should be recognized that whenever there is a revaluation there are bound to be some problems. By taking time to meet with taxpayers and discuss the assessments, it may be possible to resolve many of the problems, and correct any errors that are found to exist.

#### **COMPENSATION OF THE ASSESSOR**

The amount of compensation for the assessor during a revaluation is up to the judgment of the governing body, and should be commensurate with the degree of participation expected of the assessor. When expert help is hired to perform a revaluation, the responsibilities of the assessor have not been lessened. Under s. 70.055, Stats., the assessor and expert help are equally responsible for the assessments; under s. 70.05(2), Stats., the assessor has sole responsibility for the assessments; and under s. 70.75(3), Stats., the assessor, expert help, and Department of Revenue designee are all equally responsible for the assessments. As such, the assessor should take an active part in the entire revaluation. This involvement will help to ensure proper maintenance of the assessments in future years, and should be reflected in the assessor's salary.

#### **COST OF A REVALUATION**

Cost can be a major factor in determining whether or not to conduct a revaluation. The cost for a revaluation is determined by the number of parcels to be appraised, the number of personal property accounts, the availability of maps, the quality of existing records, the different classes of property involved, accessibility to the entire area with regard to roads, etc. Any estimate of cost must consider all of these factors; therefore, the cost of a revaluation must be determined on an individual basis.

#### MAINTENANCE OF THE ASSESSMENTS AND ASSESSMENT RECORDS

Following a revaluation or a reassessment, it is important that the assessments and the assessment records be properly maintained on an annual basis to reflect current conditions. Section 70.32, Stats., states in part "Real property shall be valued at the full value which could ordinarily be obtained therefor at private sale." Assessments should conform to market value to assure uniformity of assessments so that the property tax burden will be equitably distributed across property classes and among individual property owners. By analyzing recent sales and

performing assessment/sales ratio studies, the assessor can readily determine whether the assessments represent market value and are equitable between property owners. An assessment/sales ratio study is a comparison of property assessments against the actual sales prices of the same properties. Overall, assessment ratios for each class of property should be approximately equal to the assessment ratio for all classes of property combined. If the assessment ratios for different classes of property are unequal, assessment inequities exist and it will be necessary for the assessor to review the assessments and make adjustments as needed to maintain equity in the assessments. For more information on how to use sales to analyze the equity of the assessments, refer to Chapter 14.

Assessments should not be carried over from year to year with no adjustments. Property values are continually changing, and the values do not change at the same rate for all properties. With no changes in the assessments, inequities will soon develop. Therefore, they should still be reviewed annually and sales analyses performed to determine if specific classes or types of property need to be adjusted to maintain equity in the assessments.

In addition to maintaining the assessed values, the property records must also be maintained. Assessments can only be as accurate as the property data on which they are based. It is not possible to arrive at equitable assessments using inaccurate and incomplete data. Because property characteristics are continually changing, the property record cards must be updated on an annual basis to account for new construction, remodeling, land splits, and demolitions. If the record cards are not properly maintained, they will no longer aid the assessor in making defensible assessments, and the benefits realized as a result of the revaluation will soon be lost.

To help maintain property records, the assessor is furnished with copies of all real estate transfer returns. Market data from the transfer returns should be analyzed and posted on the property record cards. The assessor should also be notified of all building permits, which alert the assessor to changes in property characteristics. In addition, it will be necessary for the assessor to periodically inspect all properties and update the property record cards to reflect current conditions.

#### Sources

International Association of Assessing Officers. *Improving Real Property Assessment, A Reference Manual.* Chicago, Illinois, 1978.

Smith, Paul E. "Administration of a Reappraisal Program," *Assessment Digest*, International Association of Assessing Officers. May/June, 1979, p. 6-9.

#### 70.055 EXPERT ASSESSMENT RESOLUTION

WHEREAS, the governing body of this (City) (Village) (Town) has determined that it is in the public interest to employ expert help to assist in performing the assessments, BE IT RESOLVED that this governing body employ expert help to aid in making the 20 \_\_\_\_ assessment under the provisions of Section 70.055 in order that an equitable assessment may be made in compliance with law. This resolution has been made a part of the minutes of this meeting. Dated this \_\_\_\_\_\_, 20 \_\_\_\_\_, STATE OF WISCONSIN SS. COUNTY OF \_\_\_\_\_ , Clerk of the (City) (Village) (Town) of , does hereby certify that the above and foregoing resolution was adopted by the governing body of such (City) (Village) (Town) on the day of \_\_\_\_\_\_.

CLERK

# **CONTRACT FOR**

THE 20	REVALUATION	
OF REAL AND I	PERSONAL PROPER	TY
	in the	
(town, village, or city)	of(municipality)	,
	County, Wiscon	sin
		Return Signed Proposal To:

# **REVALUATION CONTRACT**

THIS AGREEMENT by and between
hereinafter called the "Appraiser," and the of
County, Wisconsin, hereinafter called the "Municipality."
WITNESSETH: The Appraiser and Municipality for the consideration stated herein agree as follows:
ADTIOL E L
ARTICLE I
Section I
SCOPE OF WORK: The appraiser, having become familiar with the local conditions affecting the cost of the
work, and the Standard Specifications and Addenda for Revaluation of General Property in the State of
Wisconsin pursuant to Chapter 70, Wisconsin Statutes, hereby agrees to perform everything required to be
performed and to complete in a professional manner all of the work required to revalue the real and personal
property of the Municipality as of January 1, 20 in accordance with applicable Wisconsin Statutes and this
contract, and other documents constituting a part hereof.
Section II
VALUATION: For the valuation of residential and agricultural properties, the appraiser shall use a Computer
Assisted Appraisal System (NAME).
For the valuation of commercial properties, the appraiser shall use a Computer Assisted Appraisal System
(NAME).
(· · · ···—).

For the valuation of personal property, the appraiser shall follow procedures outlined in Volume 1 of the

Wisconsin Property Assessment Manual.

# ARTICLE II

COMPENSATION:	The Municipality shall pay to the Appraiser for the performance of this contract the following
compensation:	

Section I	
For the revaluation of real estate and personal property as per Standard Speciations the bas	e compensation
of	Dollars
(\$), such amount based on the following counts obtained fro	m the last
Assessment Roll(s).	
	Table From
	Totals From Assessment Roll(s)
Residential Improvements	
Commercial Improvements	
Other Improvements	
Total Improvements	
REAL ESTATE PARCEL COUNT (includes Private Forest Crop and Managed Forest Land Parcels)	
Personal Property Count	
Section II	
For the providing of additional services required by the Supplemental Specifications describe	
total compensation shall be	Dollars
(\$), such amount based on the following breakdown:	

ADDENDA NO.

# SUPPLEMENTAL SPECIFICATIONS (Brief Description)

COMPENSATION

\$

T-4	intel Dana Communication augmentation of allows	
IOT	otal Base Compensation summarized as follows:	
	Article II, Section I	· ———
	Article II, Section II	
	Total	\$
SE	SECTION III	
For	or the providing of services described below the following compensations	sation:
1.	. For furnishing testimony in defense of the value established by to f Revenue or the courts as required in the Standard Specificati four-hour minimum per day.)	·
	\$_	Per hour
2.	. For the correction of legal descriptions as provided in the Standa	lard Specifications, Par. 17.
	\$_	Per parcel
3.	For additional real estate parcels in excess of those stated in Ar annexations, omitted property, new plats, and land splits and for omitted property, and new construction.	

Compensation shall be \$ p		per additi	per additional parcel plus the following for additional	
im	provements.			
	Residential	\$	Per Improvement	
	Commercial	\$	Per Improvement	
	Other	\$	Per Improvement	
lm	provement shall mean for annexation a	and omitted property:		
(a)	Residential – any and all houses class	sified residential on a par	rcel.	
(b)	Commercial – any and all major buildi	ings classified commerci	al on a parcel.	
(c)	Other – any and all buildings including	farm houses classified Otl	her on a parcel of agricultural land.	
lm	provement shall mean for new construc	otion:		
	For each of the aforementioned c	lasses any and all buildin	ngs constructed between	
	January 1, 20 and January	1, 20, first valued	by the revaluation, and being the only	
	building(s) on a parcel.			
4.	For additional personal property accou	ints in excess of those sta	ated in Section 1.	
		\$	Per Personal Property Account.	
		A D TIOL E III		
		ARTICLE III		
GE	ENERAL AGREEMENTS:			
1.	The proposal may not be withdrawn for	or a period of thirty (30) d	lays after, 20	
	, , ,		may withdraw a proposal at anytime prior to the	
	date and time set for the opening ther	eof.		
2.		•	must be furnished in an amount equal to the	
	sum of Section I and II, Article II of the contract from a Surety licensed to do business in the State of			
	Wisconsin. Such bond shall be filed within thirty (30) days after the award of the contract and no work shall			
	be performed prior to the filing of said	bond. In lieu of a perform	mance bond, a bank letter of credit is	
	acceptable. Such performance bond of any approved extentions.	or letter of credit must co	ver the entire length of the contract, including	

3.	Work will start within calendar days after the performance bond has been filed with the		with the
	municipality and shall be completed	d on or before	, 20
4. The municipality reserves the right to reject any or all proposals.			
		ARTICLE IV	

# COMPONENT PARTS OF THIS CONTRACT:

This contract consists of the following component parts, all of which are as fully a part of this contract as if herein set out verbatim, or if not attached as if hereto attached:

- 1. Contract Form
- 2. Addenda
- 3. Standard Specifications for Revaluation of General Property in the State of Wisconsin pursuant to Chapter 70, Wisconsin Statutes.

SUBMITTED this	day of		, 20	
		Firm Name		
		Ву		
		Title		
Mailing Address				
Acceptance				
Acceptance				
The above agreement ar	nd terms are hereby ac	cepted this	dav of	
20	,			
		Ву:		
Attest:				

# CONTRACT ADDENDA

ADDENDA to the Standard Specifications for Revaluation of General Property in the State of Wisconsin pursuant to Chapter 70, Wisconsin Statutes.

ADDENDA NO.	SUPPLEMENTAL SPECIFICATIONS
1.	The minimum number of days for open book conferences referred to in the Standard Specifications, Par 27 shall be days, and shall include a Saturday and evening hours, considered as the standard specification for which the appraiser shall receive no additional compensation.

In the event any of the provisions of this Addenda conflict with any of the provisions of the Standard Specifications, the provisions of this Addenda shall govern or control.

# Standard Specifications for Revaluation of General Property Pursuant to Chapter 70, Wisconsin Statutes

These standard specifications shall be used for assessment work performed under ss. 70.055, s. 70.75(1) and 70.75(3)

#### **DEFINITIONS**

- 1. "Appraiser" shall mean either an individual, a partnership or a corporate firm responsible for the overall reappraisal function.
- "Manual" shall mean the "Wisconsin Property Assessment Manual,"
   Volumes I and II, prepared and issued by the Wisconsin Department of
   Revenue for the State of Wisconsin together with all material designated
   by the Department as being part of or supplemental to the Property
   Assessment Manual.
- "Parcel" means an individual legal description for a tract of land and shall include not only the land itself but all buildings and improvements thereon.
- "Real Estate Parcel Count" shall mean the total number of individual real estate descriptions assessed locally on the municipality's real estate assessment roll for the assessment year specified in Article II, Section I of the contract.
- "Personal Property Count" shall mean the total number of completed personal property lines or accounts listed in the municipality's personal property assessment roll for the assessment year specified in Article II, Section I of the contract.
- "Major Building" shall mean any and all houses on residential parcels, the buildings representing the major use of commercial parcels, and any and all houses on agricultural land.
- 7. "Property Record Cards" shall mean the current versions of the residential, agricultural and other, and commercial property record cards or equivalents, approved by the Department of Revenue and used for the purpose of making a record to support and substantiate the value conclusion for each parcel. A state-approved property record card should be maintained on every parcel of property in the district.
- "Local Modifier" shall mean that mathematical factor necessary to convert the basic cost estimate derived from the Wisconsin Property Assessment Manual or other cost manual to current cost in the municipality.
- 9. "Municipality" shall mean a taxation district, either the town, village or city, in which general property taxes are levied and collected.
- "Department" shall mean Department of Revenue, Bureau of Equalization, 2135 Rimrock Rd., PO Box 8971, Madison, Wisconsin 53708-8971.
- 11. "Assessment Board" shall refer to the appointed expert help and the local assessor, acting together in exercising the powers and duties of the assessor, and shall be composed as set forth in s. 70.055(4). When the Department is supervising the Assessment, the Department shall name an employe to serve on the Board.
- 12. "Computer-Assisted" using a computer program or programs to analyze, calculate and display data used in the development of the assessments.

# **AGREEMENTS - APPRAISER**

#### Scope of Service Appraiser to Provide

- 13. **CONFORMANCE TO STATUTES**. All work shall be accomplished in accordance with the provisions of the laws of the State of Wisconsin and in full compliance with all the rules and regulations officially adopted and promulgated by the Wisconsin Department of Revenue.
- 14. OATH OF OFFICE. The appraiser shall be required to take and subscribe to an oath or affirmation supporting the Constitution of the United States and of the State of Wisconsin and to faithfully perform the duties of assessor. If the appraiser is a corporation or partnership, the person(s) designated as responsible for the assessment shall comply with the above. The oath shall conform to Section 19.01 and be filed with the municipal clerk prior to undertaking any of said duties.
- PERSONNEL (a) All personnel providing services shall be currently certified in compliance with s. 70.055 and 73.09 and the administrative rules prescribed by the Department.
  - (b) The appraiser shall review any complaint relative to the conduct of his employee(s). If the municipality deems the performance of any of the appraiser's employees to be unsatisfactory, the appraiser shall, for good cause, remove such employee(s) from work upon written request from the municipality, such request stating reasons for removal.
  - (c) Prior to commencing the revaluation, the appraiser shall file with the municipal clerk names of all employees to be performing work and the type of work to be performed by each, excepting non-appraisal office clerical help. A corporation or partnership shall indicate the person(s) designated as responsible for the assessment. All persons on file are to carry an up-to-date identification card and a letter of introduction from the municipality or the Department when the Department is supervising the assessment.
- ASSESSMENT MANUAL. The appraiser shall make all assessments in accordance with the property assessment manual as specified in sections 70.32 and 70.34.
- 17. ACCURATE PARCEL IDENTIFICATION. The appraiser shall review all legal descriptions as listed in the assessment roll for imperfections to include, but not restricted to errors, incorrect acreages, omissions, overlap, or failure to close. In the event that such discrepancies exist, the appraiser shall correct or cause the same to be corrected. Additional compensation, if any, shall be as specified in Article II, Section III of the standard contract.
- 18. PREPARATION OF RECORD CARDS. (a) The appraiser shall prepare individual record cards or computer-generated data sheets for each parcel to be revalued on forms currently approved by the Department. If the appraiser and/or municipality shall have reason to use forms not currently approved, such use shall be contingent upon Department approval.
  - (b) Record cards shall be completed for each parcel, labels with the property owners name and address as provided in Section 70.17, and the following information as listed in the assessment roll: legal description of the property, parcel number and size of land parcel when available.

PR-210 (R. 1-11) Wisconsin Department of Revenue

- (c) Appropriate record cards shall be used in the evaluation and collection of data for residential improvements, commercial improvements, and other improvements. All information relating to improvements shall be obtained and shown as provided on the respective forms.
- APPROACHES TO VALUE. (a) The appraiser shall consider the cost, market, and income approaches in the valuation of all vacant and improved parcels of property by computer-assisted means.
  - (b) The appraiser shall collect and analyze all available sales data for the municipality in order to become familiar with prevailing market conditions, market activity, and specific transactions which may be utilized in determining the market value of properties throughout the municipality. Data gathered shall either be noted on the property record cards, or contained within supplements to the records (e.g. copies of real estate transfer returns, leases, computer-generated data sheets, etc.). All data so gathered shall become and remain the property of the municipality.
  - (c) Sales analysis shall include sales identified on an appropriate map (section, subdivision, etc.), analysis and verification for time adjustments, neighborhood boundaries and descriptions and other (agricultural) improvements. It may be necessary, as part of the analysis, to field a sale and measure and list the improvements of the properties that have sold using computer-assisted means.
  - (d) In valuing income producing properties, where appropriate, the appraiser shall collect information from owners, tenants, realtors, financial institutions, and any other necessary sources, for use in the valuation process. Data to be analyzed shall include economic rents for each type of property, typical vacancy rates, and typical operation expense ratios. All data shall be properly documented and adequate records shall be prepared for each parcel showing the determination of value by the income approach. For improved parcels this shall include a reconstruction of income and expenses, an estimate of remaining economic life, and the capitalization rate applied. Capitalization rates shall be accurately documented by information obtained from the market.
- 20. IMPROVEMENTS DATA COLLECTION. (a) The appraiser shall accurately measure to the nearest foot all improvements and prepare a complete outline sketch to scale (top view) of the major buildings showing all additions, porches, and appendages with dimensions and necessary identifications on the property record cards.
  - (b) The appraiser shall photograph all residences, and all major commercial improvements and all major buildings on agricultural land classified as other
  - (c) The appraiser shall inspect the interior of a *minimum* of 90% of the major buildings of each class of improvements, noting both the interior and exterior features on the proper record card to provide an accurate and complete listing for each improvement. The actual number of improvements to be inspected for each class shall be determined by applying the above percentage to the final improvement count for each respective class.
  - (d) In those instances where a minimum inspection of 90% is unattainable due to the nature of the properties to be valued and the time of the year, an alternate minimum shall be so specified in the addenda of the standard contract, such minimum to be established by the municipality/ Department.
  - (e) In those instances where a minimum inspection of 90% of the major buildings of each class of improvements is not considered adequate, an alternate minimum shall be specified in the addenda of the standard contract.

- (f) The date of inspection or listing of all major buildings shall be indicated on the record cards.
- (g) Upon failure to gain entrance to a major building after reasonable attempt, the appraiser shall attempt to contact the property owner or occupant by ordinary mail to arrange an appointment for the purpose of viewing and listing the interior.
- (h) If the appraiser's request to list a major building is refused by the owner or occupant, the appraiser shall make a request by registered mail to inspect the building; such written request shall state the purpose of the inspection, the desired time of inspection and shall advise the owner or occupant that their refusal shall constitute a loss of appeal of the assessment to the local board of review and further appeal avenues; should the requests to inspect major buildings be denied, the appraiser shall list and value the improvements according to the best information practicably obtainable.
- 21. **IMPROVEMENT VALUATION COST APPROACH**. (a) The appraiser shall value improvements in accordance with Wisconsin Property Assessment Manual, using generally acceptable appraisal practices and cost manuals and computer-generated costs.
  - (b) In using the cost approach for residential improvements, the prescribed form or computer generated data sheet, or its equivalent as approved by the Department, shall be used in determining replacement costs. The property record card shall be completed as recommended for use with Volume 2 or other cost manual, with proper base costs selected as appropriate for each improvement and adjusted base building costs.
  - (c) In using the cost approach for other (agricultural) outbuildings, the current replacement costs should be determined for all buildings. Buildings in poor condition having little or no value shall be physically described and listed as having "no value" or given an appropriate sound physical value.
  - (d) In using the cost approach for commercial improvements, or a computer-generated calculator, proper base costs shall be selected as appropriate and adjusted to adequately reflect variations from base building costs.
  - (e) Current local modifiers and costs appearing in the approved cost calculator shall be adjusted where necessary and documented by an analysis of local construction costs and market sales data.
  - (f) All accrued depreciation, including physical deterioration, functional obsolescence, and economic obsolescence, must be accurately documented by the market and deducted from current replacement costs.
  - (g) All improvements shall be valued at market value as of January 1.
  - (h) The statutory assessor shall be responsible for collecting all other required information in regard to personal property, determining values on assessable personal property not used for production of income, and completing all necessary forms in relation thereto. In the case where the assessor fails to perform, the appraiser shall collect all the required information.
- 22. DATA COLLECTION LAND. (a) The appraiser shall gather and note on the property record card or computer-generated data sheet for each parcel information including, but not limited to size, area, frontage, width, depth, shape, topography, productivity, site improvements, utilities, access, zoning and location. This information shall include a land sketch.
  - (b) The appraiser shall collect data concerning sales of land and sales of improved parcels which may indicate the residual value of land. From these and other sources the appraiser shall become familiar with land values throughout the municipality.

- 23. VALUATION LAND. (a) Unit value ranges per acre for each grade of fallow agricultural land, agricultural forest land, undeveloped land and productive forest land shall be determined from an analysis of sales and other available market data. Agricultural forest land and undeveloped land values shall be adjusted to 50% of full market value, per s. 70.32(4), WI Stats. Soil surveys, where available, shall be used in the classification of land. Agricultural land shall be valued according to use, per s. 70.32, Wis. Stats. In the analysis of sales, work forms shall be prepared for recording data on each sale analyzed and for correlating price data from the sales for the various classes of land and noting if land qualifies for use value or is fallow. Such forms shall be left with the municipality.
  - (b) Aerial photographs shall also be used in the evaluation and classification of agricultural, swamp and forest lands. GIS layers, where available, should be provided, showing ownership lines and acreage. The minimum acceptable product under this specification shall be the most recent aerial photographs available from the county, along with soil classification and grading lists and a listing of the unit values used (use-value units for class 4 lands, market value units for fallow tillable and idle pasture, class 5, class 6 and class 7 lands). Aerial photographs shall be supplied, where necessary, by the appraiser and shall be left with the municipality, along with classification and unit values documentation.
  - (c) Basic unit values shall be determined for residential and commercial lands from an analysis of sales, rents, leases, and other available market data. In the analysis of market data, adequate records shall be prepared showing data collected and unit value determinations. Such records shall be left with the municipality.
  - (d) Having determined basic unit values the appraiser shall apply such to each parcel, making adjustments to account for the particular characteristics of the parcel. Land computations shall be properly shown for each parcel on the property record cards, or computer-generated data sheets.
  - (e) For residential and commercial lands, maps and schedules shall be prepared indicating unit values used: e.g. by neighborhoods, and locations thereof to be left with the municipality.
  - (f) A copy of all charts, schedules and tables, not previously referred to, including depth factor tables used in the valuation of land shall be left with the municipality.

#### 24. VALUATION, ASSESSMENT OF TAXABLE PERSONAL PROPERTY.

- (a) Taxable personal property shall be valued and assessed by the statutory assessor in compliance with Chapter 70, Wisconsin Statutes and with recommended procedures in Volume 1 of the Wisconsin Property Assessment Manual.
- (b) The assessor shall compile an updated list of all personal property accounts in the municipality. Such list shall be reviewed by the assessment board to ensure that all accounts have been discovered.
- (c) To aid in determining the amount and value of personal property used in the production of income, the assessor shall require such property owners to furnish information on personal property forms as to the value of personal property owned by them or in their possession as provided in Section 70.35. Such forms shall be mailed or delivered to property owners by the assessor. Completed forms received by the assessor shall be verified for accuracy in content and checked for arithmetic and procedural errors. In the absence of a completed form, the assessor shall field check the account, along with any other questionable accounts.
- (d) The assessor shall be responsible for collecting all other required information in regard to personal property, determining values on assessable personal property not used for production of income, including the value of exempt computers and completing all necessary forms in relation thereto. In the case where the assessor fails to perform, the appraiser shall collect the required information.

- (e) All forms used in the valuation of personal property shall be approved by the Department and shall be left with the municipality.
- 25. FINAL FIELD REVIEW. Prior to the open book conference, the appraiser shall make a final field review. Each parcel shall be reviewed at the property location. In the final review process, the indicated value of the structure and the indicated value of the land shall be compared against sales information concerning the same parcel or comparable parcels. For income producing properties where a determination of value has been made via the income approach, this value shall also be reviewed to make the proper correlation of values between the cost, market and income approaches. The review shall cover each parcel so as to eliminate errors in computations that may have occurred, to insure uniformity in record card and form completion by various personnel, to verify building classification and depreciation estimates regarding physical, functional and economic obsolescence, and to be sure that all lands and improvements are properly accounted for.
- 26. ASSESSMENT BOARD TO REVIEW ASSESSMENTS. At least 2 weeks prior to sending notices of the assessments and the open book conferences, the assessment board shall review all assessed values on real estate and personal property; such review will include property record cards, personal property forms and all other material prepared for the revaluation.
- 27. OPEN BOOK CONFERENCE. (a) Upon completion of the assessment board's review of assessments and prior to the completion of the assessment rolls, the appraiser shall hold open book conferences for the purpose of enabling property owners or their agents to review and compare the assessed values.
  - (b) The municipality shall designate the place for open book conferences with both the municipality and appraiser mutually agreeing upon the date(s) and hours. Hearing time shall include a Saturday and evening hours.
  - (c) The appraiser shall send a notice by first class mail to each property owner at the last known mailing address. The notice form used shall be the same form prescribed by the Department of Revenue for notice required under s. 70.365. The appraiser shall also indicate on the notice, or attach to the notice, the time, date, and place the open book conference will be held. Mailing shall be fifteen (15) days prior to the first day of the conferences for the convenience of the property owners. Expenses related to the notices, excluding form supply, but including preparation of the forms and postage, shall be paid by the appraiser.
  - (d) The minimum number of days for open book conferences shall be set by the municipality, the number of days being specified in the addenda.
  - (e) Open book conferences shall be held within the completion date specified in the contract. In the event the municipality requests that the open book conferences be held at a date beyond the contracted completion date, and provided the appraiser agrees to such, the contract shall be extended commensurate with the lapse of days between the originally contracted completion date, and the revised date for open book conferences. Such extension shall be in writing and signed by both the municipality and the appraiser.
- 28. COMPLETION OF ASSESSMENT ROLL. The Assessment Board shall be responsible for the proper completion of assessment rolls according to current statutes. The appraiser shall where necessary enter into said rolls all newly established assessments, both real and personal, and the names of those to whom personal property is assessable; each roll shall also be totaled to exact balance by the appraiser. For computer prepared assessment rolls, it shall be sufficient for the appraiser to provide a list of all assessments at market value in the format required for data entry.

- 29. BOARD OF REVIEW: SUBSEQUENT APPEARANCES. (a) The appraiser and/or responsible member(s) of the appraiser's staff shall attend all meetings of the Board of Review to explain and defend the assessed values and be prepared to testify under oath in regard to such values. Compensation shall be as specified in the contract.
  - (b) In the event of appeal to the Department or to the courts, it is agreed that the appraiser and/or qualified representative(s) shall be available upon written request from the municipality to furnish testimony in defense of the values established by the revaluation in all cases which might arise within one (1) year of the completion date specified for the revaluation. Compensation shall be as specified in the contract.
  - (c) No appeal may be made to the Department under s. 70.85 when the Department is supervising the assessment, or reassessment.

#### **GENERAL AGREEMENTS**

30. INSURANCE – LIABILITY, WORKER'S COMPENSATION. (a) The appraiser shall maintain insurance coverage to protect against claims, demands, actions and causes of action, arising from any act or omission of the appraiser, his agents and employees in the execution of work. Certificates of insurance by a company authorized to transact business in the State of Wisconsin shall be supplied to the municipality. Limits of liability shall not be less than:

Worker's Compensation	Statutory
Bodily Injury – Per Person – Per Occurrence	
Property Damage – Each Occurrence	\$ 50,000
Comprehensive Auto Liability Including Non-Ownership Coverage Each Person	
Property Damage Each Occurrence	\$ 50,000

- 31. INSURANCE VALUABLE PAPER. (a) Appraiser agrees to carry proper and sufficient insurance to cover loss of municipality's records withdrawn from municipality for appraiser's use as well as appraiser's records in process under this agreement which are in possession of the appraiser.
  - (b) The appraiser shall not be responsible for loss of records destroyed by fire, theft, or Act of God while kept in office space supplied by municipality.
- 32. PUBLIC RELATIONS. (a) During the course of the revaluation the appraiser shall carry on a suitable program of public information in a manner dictated by experience to be the most effective and productive and of such a nature in which to allow the municipality to actively participate.
  - (b) The appraiser agrees to meet monthly or upon request, with the governing body of the municipality to discuss areas of work such as, but not limited to progress, procedures, valuations, and problems.
  - (c) If a DOR-ordered assessment or reassessment, the appraiser agrees to meet with the Department upon request.
- ASSESSOR TO BE INFORMED. Appraiser shall make a reasonable explanation to the assessor throughout the revaluation in the use of procedures, standards, and records used for making property appraisals.

- 34. INFORMATION TO THE DEPARTMENT. The appraiser shall complete and submit to the Supervisor of Equalization: (a) the Municipal Assessment Report and all applicable worksheets when the revaluation is completed or upon completion of the assessment roll(s). If work is in progress on the second Monday in May, a tentative report shall be submitted on the status of the real estate and personal property existing as of January 1. The tentative report shall be submitted by the second Monday in May. The report shall provide the following information relating to real estate: increases in valuation due to annexations, new construction, property formerly exempt and now assessed, losses in value due to annexation, demolitions, and property becoming exempt and shifts in class. For personal property the report shall provide information on estimated values of all personal property by class. A completed final Municipal Assessment Report shall be filed at the end of the revaluation in addition to this tentative report.
  - (b) A list showing the value of any buildings on leased land and whether they are assessed as real estate or personal property, as well as the use and occupancy of each. Such list shall be submitted upon completion of the assessment roll(s).
- MISCELLANEOUS GENERAL AGREEMENTS. (a) The appraiser shall ensure that employees maintain strict confidence regarding all privileged information received by reason of this agreement.
  - (b) The appraiser shall supply all necessary office machines such as, but not limited to, typewriters, adding machines and calculators and computers, and computer hardware and software.

#### **OBLIGATIONS OF THE MUNICIPALITY**

- 36. OFFICE SPACE. The municipality shall furnish adequate office space at no cost to appraiser in or near the municipal hall. Office space shall include desks, tables, chairs, file cabinets, heating, lighting, and janitorial services but shall not include office machinery and equipment.
- 37. ACCESS TO RECORDS. The municipality shall allow access and make available to the appraiser municipal records such as, but not limited to, previous assessment rolls and records, sewer and water layouts, building permits, tax records, records of special assessments, plats, and any other maps currently in the possession of the municipality, at no cost.
- 38. PROPERTY IDENTIFICATIONS. To furnish the name and address of the owner and the block and lot number, size or other identifying description of each parcel to be appraised; such information to be placed on property record cards or on adhesive backed labels by the municipality.
- 39. **PROVISION OF FORMS**. Municipality shall provide approved forms, binders, record cards, adhesive backed labels, assessment notice forms prescribed by the Department as required under s. 70.365, and other materials as necessary for the completion of the revaluation.
- 40. MAPS. The municipality shall furnish two (2) sets of all plat maps, section maps, and any other maps currently in the possession of the municipality, to the appraiser, at no cost.
- NOTICES FOR NEW ASSESSMENTS. To furnish the name and correct address if known, to the appraiser for notices to be sent on the assessed values.
- ASSESSOR'S DUTIES. The municipal assessor shall: (a) Value mobile homes subject to the monthly mobile home parking permit fee and other duties specified in s. 66.0435 where necessary.

- (b) Collect all other required information in regard to personal property, determining values on assessable personal property not used for the production of income, including the value of exempt computers and completing all necessary forms in relation thereto, and providing personal property totals by class to the appraiser for inclusion in the Municipal Assessment Report.
- MISCELLANEOUS GENERAL AGREEMENTS. (a) That the necessary funds are available and will be provided by the municipality as agreed herein and in the standard contract.
  - (b) The municipal governing body shall refrain from interfering with, or influencing any value estimate by the assessment board.
  - (c) The municipality shall aid the appraiser in a reasonable promotion of public information concerning the work under this agreement.

#### **GENERAL TERMS**

- 44. COMPLETION OF WORK. (a) The appraiser shall have completed all work under this agreement, except for appearing at the Board of Review and any necessary subsequent appearances as per this agreement, on or before the completion date referred to in the contract. This date of completion may be extended, if necessary, and by mutual consent.
  - (b) That in the event the revaluation cannot for any reason be completed within the time originally specified, the appraiser shall provide written notification to the municipality, stating the reasons for not completing the revaluation by the contracted completion date, so that the situation may be timely remedied and the revaluation completed in substantial compliance with law.
- 45. ASSIGNMENT OF CONTRACT. That the appraiser is not permitted to assign, subcontract or transfer this agreement or any part of this agreement without written approval from the municipality.
- 46. COMPENSATION UPON EFFORT. That the compensation is based upon effort required to complete the work under this agreement in an acceptable manner, and not upon the whole value or any part of the value of the municipality.
- 47. FAMILIARIZATION WITH LOCAL CONDITIONS. The appraiser is generally familiar with access throughout the municipality, maps and other pertinent records available and the degree of difficulty of the work under this agreement within the municipality.

- 48. AWARD OF CONTRACT. (a) The awarding of this agreement is contingent upon the proper filing of a 100% performance bond by the appraiser. Such bond shall be filed with the municipal clerk within thirty (30) days after the award of the contract and no work shall be performed under this agreement prior to the filing of said bond. In lieu of a performance bond, a bank letter of credit is acceptable.
  - (b) That if for any reason the appraiser named herein is unable or unwilling to file a 100% performance bond or bank letter of credit as provided in paragraph (a) above, this contract is to be held by both parties as null and void and without any legal or moral obligations required of either party with respect to the other party.
- 49. METHOD AND TERMS OF PAYMENT. (a) Payment for services rendered under Article II, Sections I and II of the Contract shall be on a monthly basis. The monthly statements shall reflect the percentage of work completed less ten percent (10%) retainage by the municipality/ Department. Said retainage and additional compensation provided under Section III (except item No. 2) shall be paid upon final adjournment of the Board of Review on detailed statements. Item No. 2 shall be payable by statement and in full upon completion of services.
  - (b) All statements shall be submitted to the municipal clerk/Department on the first day of each month for services performed the preceding month. After review and procuring any needed corrections therein, the municipality/Department shall endorse their approval and promptly pay such statements.
  - (c) All compensation paid to the appraiser shall be by check mailed to the address indicated in the Contract.
- 50. TURN OVER OF RECORDS. Within 14 days of the final adjournment of the board of review, the appraiser shall turn over to the municipality; (a) all records prepared for the revaluation including, but not limited to property record cards, personal property forms, maps and any other schedules or forms, (b) all records and materials obtained from the municipality and not previously returned to include maps and assessor's records, and (c) materials specifically obtained and/or used for the performance of assessment work for the municipality under contract to include aerial photos, maps, depth factor tables, copies of leases and copies of real estate transfer returns, and (d) if your assessment record system is computerized, at a minimum, provide that the software be able to create an exportable text file of the data. This text file shall then be left with the municipality, along with a field definition file to describe the various data fields in the text file.

# CHAPTER 20 COMPUTER-ASSISTED ASSESSMENT

#### USING COMPUTER-ASSISTED ASSESSMENT SYSTEMS

Computers have been used to assess properties for several decades. The early systems were difficult to use and required special skill, knowledge, and ability. Today's systems are much easier to use because of sophisticated hardware and improved programming.

Although there have been important new connections between narrative and graphical data, the objectives of computer- assisted assessments remain the same.

Computer-assisted assessments/appraisals allow the following to occur:

- Full inventory of property characteristics
- Current listings of sales, cost, and income
- Error-free calculations throughout the assessment process
- On-time filing of reports
- Annual full market value assessments of all jurisdictional properties

#### COMPUTER VALUATION SYSTEM FEATURES

Although computer-assisted assessment systems vary, most systems provide a mix of the following features:

#### Cost Approach

Income Approach
Building Residual
Land Residual
Property Residual
Mortgage-Equity/Ellwood
Discounted Cash Flow

#### Sales Approach

Multiple Linear Regression Non-linear Regression Constrained Regression Adaptive Estimation Procedure (Feedback) Automated Selection of Comparable Sales

#### Miscellaneous

Property Record Cards Municipal Assessment Report Sales Ratio Study Amortization Storage/Retrieval Documentation

20-1 REVISED 12/10

#### AUTOMATED ASSESSMENT SYSTEMS

#### **COMPUTERS**

#### **COMPUTER HARDWARE**

The capability of computers to perform large numbers of calculations in a small period makes them useful assessment tools. Computers quickly perform sales comparison reports, ratio studies, and various statistical computations. Using computers can help assessors in market analysis and help improve the level of equity in municipal assessments. The three main classes of computers are mainframe computers, minicomputers, and microcomputers.

Mainframe computers are room-sized machines requiring a controlled (air conditioned, dust-free) environment, an operational staff, and a programming staff. While some assessors have access to a municipal mainframe computer, other assessors use these machines through a service bureau. A terminal in the assessor's office provides access to the mainframe. Service bureaus charge for the computer time used with off-hour use (overnight and weekend) being less expensive than peak-time use. This rate difference may impose a restriction on use of the mainframe computer during normal office hours.

Minicomputers started as special purpose machines. They were often used to perform specific tasks-such as data maintenance-for a mainframe computer. Minicomputers do not require a controlled environment and have been adapted for many uses. Minicomputers continue to become more powerful and less expensive. Minicomputers are often purchased or leased directly by a municipality with all municipal officials having access to the machine. Microcomputers-like minicomputers-are desk top machines that have become very powerful and less expensive in the last few years. Microcomputers (called personal computers) provide assessors the opportunity to use computers in their assessment work. Many personal computers are designed to be ready to operate immediately right out-of-the-box. Even the novice can, within a reasonable amount of time, take advantage of the capabilities offered by personal computers.

Personal computers consist of a Central Processing Unit (CPU), memory, input devices, and output devices. The CPU contains electronic circuitry that is the "nuts-and-bolts" of the computer. The CPU executes the arithmetic and logical operations designated in computer programs. Main memory contains programmed instructions awaiting execution by the CPU. Secondary memory includes storage devices such as disks or magnetic tape. Personal computer programs are usually distributed on floppy disks. Disks (fixed or floppy) and magnetic tapes are used to backup data from personal computers. The keyboard, mouse, and optical scanners are input devices. The user enters data and interacts with the microcomputer via input devices. Monitors, printers, and plotters are output devices. The monitor is the computer's video display device while printers and plotters produce paper output.

#### **COMPUTER SOFTWARE**

Software is a computer program that controls the computer, manipulates data, and produce output. Operational software controls the functional aspects of the computer. Application software is designed to do specific tasks. Application software designed for assessing would perform tasks such as the following operations: data maintenance, parcel valuation, sales analysis, statistical calculations, and report writing.

Dedicated application software (referred to as hard-coded or canned software) has a predetermined data format. This software performs particular procedures and produces predefined output and reports. Several canned assessment software packages are available on the market and many are fast and efficient. However, users should compare their specific needs to the software design to determine if the software meets their needs. Because the revision of canned software is an expensive undertaking, the previous software users should also be contacted regarding program execution and vendor support.

General-purpose software allows the user to define and customize the data format, prescribe mathematical routines, and layout individual report formats. Generic software is written in a general form allowing the user to adapt it to a variety of data. It is unlike dedicated programs that are designed to perform specialized functions such as listing and valuing residential, agricultural, or commercial properties. Generic software is designed for maximum adaptability and user control.

Horizontal general-purpose packages include word processors, spreadsheets, and statistical packages because their functions are applicable to many vocations. Vertical general-purpose packages include assessment packages because their functions are applicable to a specific line of work. The following material discusses several broad categories of generic software that may be useful in the assessor's office.

#### **SPREADSHEETS**

This software processes information in terms of rows and columns, similar to an accountant's columnar pad. A completed application using a spreadsheet is called a template. Data is entered in rows and columns and each intersection is called a "cell." Data is usually "memory resident," which means that the entire file is contained in the active computer memory during use. Processing of the data is completed as a single entity and it is very fast. Memory resident programs may be a problem if the computer is turned off, if the computer "crashes" or is "locked up" (unable to function because of a systems error) or if the computer loses its active memory. In addition, very large data sets or files require additional memory, which increases the cost of the computer equipment. The standard for random access memory on most personal computers is a minimum of 256 million bytes (256 MB) with 512 million bytes (512 MB) being preferred. The more memory the computer has the more efficiently the new generation of operating systems will function.

The data entered into a cell location may be either numeric or literal (alpha or numeric combinations). However, the real power of the computerized spreadsheet lies in the built-in functions provided for data manipulation.

A "function" is a preprogrammed process that can be performed to a specified range of numbers. Typically, a spreadsheet program will provide mathematical, statistical, data base, logical, financial, and string (alpha) manipulation functions. For example, mathematical functions let the assessor add, subtract, multiply or divide data from a cell. Information can be manipulated and placed in other locations of the template for later use. An example of this would be an assessment/sales ratio where the assessment value in one cell is divided by the sales price in a second cell and the result stored in a third cell.

A template can be used to create an assessment/sales ratio report. The assessor would enter the parcel identification number, sales price, and assessed value, along with any other desirable characteristics. The template could then be constructed to divide the assessed value by the sales price to determine the sales ratio. The statistics necessary to determine the aggregate and mean ratio and the coefficients of determination and variance could also be calculated. An assessment/sale template example is included later in this chapter.

Spreadsheets provide routines to store, retrieve, and print the data in a variety of formats. The more complicated templates provide additional features such as the ability to perform multiple sorts of the data, advanced mathematical and statistical functions, and operational routines called macros. The adaptability and usefulness of the spreadsheets also come from the ability to make quick changes to the data and analyze the results; for example, sorting the previously entered sales information by neighborhood and then recalculating a sales ratio for each neighborhood. Once data is entered, the speed of the computer and the adaptability of the software allows multiple analyses in the time required to generate only one manual report.

#### **DATABASE**

The database, another general class of software, is a collection of related information organized and presented to serve a specific purpose. A typical database organizes information into fields, records, and files. Each record contains different fields. For example, a property record card will contain areas on it for the parcel identification number, the property owner's name, and so forth; those areas can be called "fields." Each file contains different records; for example, a property record file would contain different property record cards for a particular neighborhood.

Databases contain traditional "flat" files or the more dynamic "relational" files. The database normally uses files from a disk or storage medium and processes them sequentially, that is, one record at a time. In contrast, the spreadsheet loads all records into the primary memory and processes them as a single entity.

An advantage of a database approach is that file processing is not limited to the available computer memory. Files are limited only by the capacity of the disk drive. This can be a major consideration when working with very large data files such as property records. Another traditional strength of the database is its ability to combine selected information from a file and generate a standardized letter for selected individuals or parcels on the file using the mail merge function.

Databases provide the following functions:

- Entering, displaying, verifying or editing data
- Formatting and printing reports
- Querying and finding information based on user specified criteria

The ability to search and extract fields for individual records or groups of records has been the primary use of this software. Today's advanced database software will perform most mathematical functions contained in spreadsheet software.

The assessment roll is an example of a typical "flat" database file. The assessment roll contains selected information fields, such as neighborhood number, style, story height, and exterior wall on individual parcels (records) that is accessed and displayed by an identification number or an address sequence (key fields). The assessment roll is not physically related or linked to other files.

A relational database is more than a database that links multiple files for processing. It is a relational model that emphasizes a disciplined approach to data management based on a sophisticated set of mathematical rules and on an enforcement of accuracy and integrity of the information stored in a database. The principles were first developed by mathematician, Edgar F. Codd, and identified as data-integrity rules. The relational database efficiency is gained by its structured use of multiple files and the elimination of redundant data. Once data is defined for one file it does not have to be repeated in other files. Updating and changing data is more efficient. Queries can also be made on data in multiple files that cannot be done in the normal flat file thereby increasing the adaptability of the system for the user.

The five types of integrity are entity, referential, column, domain, and user-defined. For example, a "declarative integrity" rule can be declared to the database and it is automatically enforced globally (for the entire file). These mechanisms provide security, accuracy, and synchronization of data between the multiple files used by the system. Cascading (referential actions) is also a primary feature that allows the user to add or delete a record from one data set. The relational database automatically updates all associated tables or files in one operation.

#### WORD PROCESSING

Word processing software deals with the manipulation of written and graphic information. It provides the ability to enter, store, and retrieve written materials. Also, word processing allows the editing of memorandums, letters, reports, and other written materials. The significant difference between typing and word processing is the ability to edit material once entered in the system by retrieving the material, and by combining text and graphic information from other files into the material.

Word processing includes the following capabilities:

- Inserting words and phrases in the document
- Reformatting using global commands
- Moving, copying, or replacing words or blocks of text

Advanced functions that deal with the printed output (document) are also incorporated in the software: underlining, bold printing, subscripting, superscripting, compress printing, and so forth. Most word processing software also includes a spelling checker process that matches the document's words with a file dictionary. Mismatched words are identified and spelling changes can be quickly made.

More sophisticated programs can interact directly with database files and spreadsheet files. Moving a graph or table from a spreadsheet into a work-processing program can be as easy as naming the graph or table in the spreadsheet and "retrieving" it by file and range name in the word processor. More adept and sophisticated word processing software called "desk top publishing" packages provide almost unlimited formatting and graphic printing options.

#### **GRAPHIC PACKAGES**

This software provides visual charts, graphs and typical table reporting of data. The input can either be by the graphic package or transferred from other compatible programs. The visual display of data is an extremely useful tool in the analysis of large files or complex data because trends and variation in the data can be more easily recognized than interpreting pages of statistics and detail. Most graphics' software will create, display, refine and print simple graphic illustrations. These illustrations normally include line, bar, and pie charts, as well as XY and scatter diagrams. When working with taxpayers or local officials, presenting valuation issues and other changes can be more effective with charts and visual displays.

## **COMPUTER-AIDED DESIGN (CAD)**

CAD software requires large amounts of computer memory and faster central processing units because of the complexity of the graphics' functions. These programs are designed to allow the assessor to enter coordinate information (grid) for the lot or improvements and it will generate scale drawings and sketches. The capability of this software is measured by the quality of its "primitive entities." Primitive entities are basic geometric figures such as straight lines, regular polygons, parallel lines, smooth curves, multiple point curves, and wide lines. Most programs also provide routines for freeform sketching.

The usefulness of the software is the ability to add or modify the existing parcels without completely redrawing the sketch manually. Once the file is created, it may be manipulated and modified at will. These packages are complex and more difficult to learn. File building may also require an extensive amount of time if the current property records are not complete or accurate. CAD programs generally require a drawing device, such as a mouse or a graphic tablet.

# **GEOGRPAHIC INFORMATION SYSTEMS (GIS)**

According to the publication, *Implementation of Land Information Systems In Local Government*, the definition of a geographic information system is a "system of hardware, software, data, people, organizations and institutional arrangements for collecting, storing, and disseminating information about areas of the earth." Besides including CAD software as explained above for drawing and mapping, the GIS focus is on "spatial analysis." This software provides methods for creating, editing, linking, analyzing, and displaying data from maps and spatial oriented files and other text or property records.

GIS can be seen as a series of multi-layered databases and files linked to a common spatial framework. The independent layers can include soils, land cover, wetlands, flood plains, zoning areas, parcels, or governmental districts such as schools, townships, villages, cities, and so forth. Each system layer may be "owned" and maintained by a different institution, agency, or department; for example, parcel layer by the assessor, water & sewer mains by municipal utilities, or highways by the Department of Transportation (DOT). Once linked, all users could find and incorporate information from all other layers. This idea minimizes data duplication and emphasizes distributed responsibility (separate agencies/ custodians) for the distinct layers. Access to the data will be less expensive for all users and more accurate.

Every County in the State has established or designated a Land Information Office at the county level as suggested by the Wisconsin Land Information Board. Many counties are developing GIS systems, but accurate base coordinates need to be established first because all attribute files (like the property record database) will be linked to this system. The property record database is a major part of the graphic information system. The incorporation and definition of each GIS layer is very important. The assessor should be actively involved in this process to insure the assessment records and functions will have access to, and be supported by, the other GIS layers in this system.

#### COMMUNICATIONS

This software class deals with the exchange of information between computers. Information exchange is especially important to the assessor in instances where data is kept on several different systems or at different locations where disks cannot be easily shared.

The most common programs in this area relate to the use of telephone modems. A modem is an electronic device that converts computer files and processes to a form that can be sent to another computer. The "modulator/demodulator" converts the digital language of the computer to a series of high and low pitched tones for transmission over standard (analog) telephone lines or cable. A communication package with appropriate modem equipment will allow the transfer of standard text files and data between computers, including computers not usually compatible. However, though "data and files" may be exchanged, the specific programs that are designed for one computer may not run on other computers.

The exchange or sharing of data within a municipality can ensure that all departments have access to the most current data and provide other users, such as the planning or engineering departments, access to valuable information. The electronic data exchange can also be important if a community is considering a change in valuation systems. Using some current files may be possible when building a new system's database.

#### NETWORKS AND WORKGROUP SOFTWARE

The new network communication technology is also allowing people to share information with greater ease within and among organizations. The increased use of local area networks (LAN) and wide area networks (WAN) is causing a re-engineering of the traditional office. A local area network is a collection of personal computers (PC's) or servers and minicomputers that allow each user access to any resource on the network usually within a building or agency. A WAN is typically more expansive and includes the connection of mainframe, minicomputers and PC's including long distance use of telephone lines to reach remote or distant sites.

Workgroup or Groupware software is an evolving software class designed to function over a network and optimized to allow several people to work together on documents and files. Groupware is more than just electronic mail (E-mail) and distributing files among employees. It is a variety of programs that are specifically designed to allow individuals to work together on separate documents and files.

Workgroup software is also a specialized type of spreadsheet software that allows multiple users to update particular ranges over a network and it automatically tracks who, when, and why the changes were made.

Besides networking the assessment/appraisal staff, an assessment office may be networked with the treasurer, clerk, engineering and planning department. All could get to, and work with, the data from the others' files if given clearance to do so.

Increasingly, communication technology is moving towards wireless information distribution networks by linking with cellular telephones, notebook computers, and other hand-held devices. Staff members may call up and use the central assessment files while in the field doing inspections and listings. They could update new construction records, modify sketches, value parcels, select comparables, review values, and print property record cards from outside their office and have the output waiting for them when they return to their office.

#### **ELEMENTS OF AN AUTOMATED ASSESSMENT SYSTEM**

From a process stand point, computer assessment systems typically contain specific functions or processes: data management, sales analysis, valuation, and administration. Users must match their specific needs with available software and hardware to decide if it will meet their needs at a reasonable cost.

#### **DATA MANAGEMENT**

Data collection and maintenance are the most important elements for a successful automated assessment system. The first step in data collection is to not mass-load parcel information into the computer. The old computer axiom of "garbage in, garbage out" is very applicable in an automated assessment system. Whatever "bells and whistles" are included in the assessment software become ineffective if the database is incomplete or inaccurate.

Data collection should begin with an analysis of a cross section of properties. The assessor should consider the following questions:

- What data is needed to predict parcel value?
- What data is necessary to satisfy statutory requirements?
- What information is useful to apprise property owners of the completeness or accuracy of the data file?

All components of the assessment software are tested with this representative sample of properties. Actual data collection and computer entry can then occur with a high degree of confidence that the information was properly formatted.

Data management, whether in an automated or manual environment, involves certain elements:

- All parcels need to be accounted for in the mapping system and data file.
- All maps need to be current and maintained.
- All property record cards (PRC) need to be current and maintained.
- All PRC accessibility needs to be controlled.

Many automated computer assessment systems verify data upon entry. The data's validity is checked before being added to the file. Data failing hard edit checks (edit checks written into the program itself) are rejected. Checking parcel identification numbers for valid characters is a typical "hard edit" (that is, edits that include all alpha characters, alpha and numeric characters with or without a required format). Data failing "soft edit" checks are not rejected, but the field is marked and possibly a warning is displayed regarding possible data error. Other edits may be "range checks" (above or below a lower or upper limit). For example, an entry of a year that a structure was built before an established period flags that record for review. Edits can also involve "cross checks" between fields; for example, if coded colonial, the structure must have a second story.

Canned software allows little user involvement in establishing edit limits. In pre-written programs data checks are usually defined along with the file format. Some assessment programs allow the user to establish limits in tables referenced by the data entry routine. User input, when setting edit limits, is an important consideration in evaluating a dedicated application or canned program. Sufficient edits should be available to insure the accuracy and integrity of the data.

Stratification is an important aspect of data maintenance. An automated assessment system simplifies working with subsets of records in data maintenance and analytical routines. An automated system allows the user to designate or manipulate the desired records.

Examples of data subsets the assessor might work with are the following:

- A list of colonial style properties within a designated neighborhood.
- Land values on all corner lots that need to be adjusted.
- The last two year's vacant land sales that need to be analyzed.

Many systems allow the importing and exporting of data to other software like spreadsheets or statistical packages where additional analysis can be performed. This feature is important since it allows the user to migrate to other programs as other generic programs become more powerful and easier to use. It is also very important to be able to retrieve or move data from an existing system to a new system depending on the user's choice to update or change the specific software being used.

#### SALES ANALYSIS

Assessment software uses the computer's number crunching capabilities to help the assessor in statistical analysis, ratio studies, and comparable sales reports. The goal for using statistical techniques is to value property. We can use statistics to summarize, confirm, discover, inform, test, and explain value. Most statistics can be broken into two categories: descriptive statistics and inferential statistics.

Descriptive statistics describe, measure and display numeric information about a sample or population. Its purpose is to reduce the collection of data to a simpler form without distorting or losing much of the available information. Descriptive statistics includes graphics such as histograms, scatter plots, numeric raw data lists, tables, and summarized averages and percentages. Descriptive statistics focus on measures of central tendency (mean, median and mode) and measures of dispersion (range, variance, standard deviation, coefficient of variance, and coefficient of dispersion).

Inferential statistics are mathematical processes used to estimate or predict information about a population based on a sample taken from that population. Typical estimates can be "point" estimates or "interval" estimates. A multiple regression analysis is an example of inferential statistics. It uses samples of parcels that have sold to predict the value of parcels that have not sold based on the characteristics of the parcels.

Ratio analysis compares the assessed value to the market value of parcels that have sold. According the *Uniform Standards of Professional Appraisal Practice*, the definition of market value is the most probable price which a property should bring in a competitive and open market under all conditions requisite to a fair sale, the buyer and seller each acting prudently and knowledgeably, and assuming the price is not affected by undue stimulus. Implicit in this definition is the consummation of a sale as of a specified date and the passing of title from seller to buyer under conditions whereby:

- 1. Buyer and seller are typically motivated;
- 2. Both parties are well informed or well advised, and acting in what they consider their own best interests:
- 3. A reasonable time is allowed for exposure in the open market;
- 4. Payment is made in terms of cash in U.S. dollars or in terms of financial arrangements comparable thereto; and
- 5. The price represents the normal consideration for the property sold unaffected by special or creative financing or sales concessions granted by anyone associated with the sale.

For mass appraisal purposes, the sale price is the market value. The sale price may be adjusted for time of sale, financing, personal property or other considerations.

Ratio studies measure assessment performance in terms of level (central tendency) and uniformity (dispersion). Computer based analysis can compare the uniformity within similar groups (within a neighborhood, but based on value). Also, computer based analysis can compare the uniformity between property groups (neighborhoods, size, age, and so forth). These measures of horizontal inequities and vertical inequities can be seen in statistics such as the price-related differential (PRD). The price-related differential shows vertical inequities.

The following table shows an assessment/sales ratio report generated on a personal computer using a generic spreadsheet program. It is created as a "template" which can be used repeatedly simply by inputting various sales groups. Stratification is the sorting of parcels into homogeneous groups based on location or other characteristics. This process can be effectively used in the annual market equalization process discussed in chapter 14 of the Wisconsin Property Assessment Manual. The sales ratio study can also be used to establish reappraisal priorities, to help in planning and budgeting, and to adjust cost tables to market value.

# Assessment/Sales Ratio Worksheet Sample Community (2002) Sales

PRICE REL'D DIFRENTL	= 0.9945	14.20 STANDRD DEVTN - biased
AGGREGATE RATIO =	0.6772	14.03 COEF. DISPERSION
MEAN RATIO =	0.6735	21.08 COEF. VARIATION biased
MEDIAN =	0.7050	22.11 COEF. VARIATION: n-1 unbiased method
COEF. CONCENTRATIO	N = 72.73%	

No	Parcel ID	Assessed Value	Sales Price	A/S Ratio	Ab Val A/S Medn	Sq of A/S Mean
		\$395,987	\$584,700	7.4089	1.0881	0.2217
1	600208	13,173	33,000	0.3992	0.3059	0.0753
2	639013	19,473	46,500	0.4188	0.2863	0.0649
3	600207	67,993	106,000	0.6414	0.0636	0.0010
4	605186	62,153	95,000	0.6542	0.0508	0.0004
5	615546	18,537	26,700	0.6943	0.0108	0.0004
6	608299	31,727	45,000	0.7050	0.0000	0.0010
7	613057	27,002	38,000	0.7106	0.0055	0.0014
8	613058	29,069	40,000	0.7267	0.0217	0.0028
9	630050	29,225	38,000	0.7691	0.0640	0.0091
10	605187	51,136	65,000	0.7867	0.0817	0.0128
11	613059	46,499	51,500	0.9029	0.1978	0.0526

Comparable Sales Reports are used to estimate and support parcel valuation in the mass appraisal environment. The computer allows the easy selection and adjustment of sale parcels. The Courts have said that the sale of a parcel is the best evidence of its market value. However, if a particular parcel (subject parcel) has not sold, then the sale of a comparable property is also considered good evidence of value for that subject parcel. Comparable properties are selected based on the similarity to the subject property and then adjusted for differences.

# **VALUATION (MODEL BUILDING)**

A valuation model is a mathematical representation or simulation of economic forces in the real estate market. Models can be very basic or complex and are used in the problem-solving process.

In research there are typically seven steps in the problem- solving process:

- 1) Defining the problem
- 2) Collecting data
- 3) Analyzing the data
- 4) Building a model by setting specifications
- 5) Testing and validating
- 6) Calibrating and refining the model
- 7) Applying the model

In the assessment environment, the difficulty is to assess all parcels at full market value in a fair and equitable manner from the best information available using professionally accepted appraisal practices.

The traditional models we use are the cost, sales, and income approaches to value. A good model structure for the assessor is developed from the following:

#### Understand how the market works

(Psychology of buyers and sellers, social trends and attitudes)

#### Know fundamental economics

(Competition, supply and demand, surplus/marginal utility)

#### Know valuation principles

(Consistent use, substitution, contribution, progressive, regressive, and so forth)

A good model's result is accurate, rational, decomposable, and explainable. A rational model is one that is sensible, is useful over time, and is used for a variety of properties. A decomposable model is one built on analytical methods; each component can be broken down and verified through analysis and observations; it can be updated and has repeatable characteristics.

Computers now allow users to test, refine and calibrate our traditional models as well as develop custom models from available sales data. Computers provide a great opportunity to localize general models. However, this opportunity is offset by the requirement that users fully understand the relationships within the model before making changes.

#### **COST APPROACH**

In mass appraisal a cost approach can provide stable and consistent values. The cost approach works best on newer buildings and can be applied to all property types. A cost manual, such as Wisconsin Property Assessment Manual Volume II, represents a cost model in a look-up table format. Most cost manuals are based on actual construction costs and are easy to update and use. Most manuals contain a standardized depreciation table and mechanisms to adjust for physical, functional, and economic obsolescence. All cost manuals must be adjusted to the local market. This can be done by comparing the cost tables to local new construction or by adjusting for local labor and material costs in the base model itself. Most manuals provide a time and location modifier.

Cost trend factors may work for several years, but cost manuals should be periodically updated item by item. New construction techniques and new materials need to be included. In addition, adjustments need to be made for labor and material costs that change at different rates. A good computer assessment system should provide a mechanism for updating the basic cost model and calibrating it to the local market.

#### SALES COMPARISON APPROACH

The sales comparison model determines market value by comparing the subject parcel to recent sold parcels based on similar characteristics of the parcels. The sold parcels are then adjusted for the differences between the subject parcel and the sale parcel. The adjusted sales price is then used to estimate the market value of the subject parcel. The sales comparison method is influenced by the type of data available, the comparable selection method used, and the individual adjustment mechanisms used.

In a manual system this process can be as simple as printing and reviewing a list of sold properties with significant characteristics for a specified neighbor-hood. In a computer environment the process uses sophisticated mathematical functions. The two most popular similarity functions are the "Euclidean distance" metric and the "Minkowski" metric. These functions measure the difference between the subject parcel and sale parcel for selected characteristics and applies a user-specified weight to determine a numeric similarity measure.

Three to five parcels that are the most similar to the subject parcel are then adjusted and used to set the subject parcel's market value.

Property characteristics typically used for similarity selection are age, square feet, grade, condition, neighborhood, and so forth. Selecting the units for comparison and the attributes to be adjusted is called model specification. Selecting the weights for adjustment is model calibration. Changing the adjustment weights changes the relative importance assigned to that characteristic. The selection routine is an iterative process where each sale is compared to the subject parcel until the parcels with the highest similarity are selected.

The power of an automated comparable selection process is the speed with which the computer can select, adjust and display the selected comparables. In addition, the computer allows the assessor to quickly modify the selection criteria, the adjustment characteristics, and the characteristic weights to fit a particular parcel. To effectively perform comparable selections a computer-assisted mass appraisal (CAMA) system must provide a method to store and use sales information. At the very least, the sale and its characteristics must be saved at the time of sale. Mechanisms to time adjust these sales should also be provided in order to use multiple year sales when analyzing.

#### INCOME APPROACH

The income approach provides for the analysis of income and expense data and the calculation of rates of return and income multipliers. This approach is based on the idea that the value of a property is directly related to the income it produces. It uses the ideas of the present value of future income to establish an estimate of value. The model uses the capitalization process where Value equals Income divided by Rate of return (V=I/R).

The determination of net operating income to be used in the capitalization process requires several steps; some of them could be the following:

- Estimating potential gross rents
- Estimating collection loss and vacancies
- Adding miscellaneous income

From this effective gross income deduct operating expenses to arrive at the net operating income. The capitalization rate is composed of three different rates:

- 1) Discount rate (return on investment)
- 2) Recapture rate (return of investment)
- 3) Effective tax rate (expressed as a percentage of market value)

Using a computer is only natural given the number of variables in the income approach procedure. A generic spreadsheet program can be used to set a model and each variable can be manipulated to determine the potential property value. Hand calculations would be very time consuming compared to the quick and accurate computer calculations.

#### ADMINISTRATION REPORT GENERATION

Computerized reports can be used to summarize and inform taxpayers, Boards of Review, and public officials of the status and equity of assessments in a jurisdiction. Simple listing of properties within neighborhoods with selected characteristics can be persuasive in educating the public about value changes within their area. This flexible sorting and selection of properties, which is not available in a manual records system, is a major advantage of a computerized database. Access to formatting and printing alternatives also improves the quality and usefulness of typical assessment reports.

The computer also allows access to names, addresses, and parcel information that can be combined with standard documents for taxpayer notification, verification of property characteristics, and so forth. The mail capability combined with the database selection and sorting make administrative functions much easier.

Property assessment change notices and tax bills can be prepared on most computers with access to current name, address and property record files using standard mail merge techniques. However, typically the tax roll and payment collection is handled in the clerk's office or at the county level on forms prescribed by the Department of Revenue.

#### SELECTION OF A CAMA SYSTEM

A municipality has two options when it decides to set up a computer-assisted mass appraisal system (CAMA): Buy a system or develop its own. Both processes are time consuming and difficult. Both processes may or may not also involve the purchase of computers, peripheral equipment, furniture, and the completion of a field review of all properties. The field review and valuation change may also involve statutory compliance dates and deadlines; therefore, careful planning is mandatory.

We recommend that any municipality considering the acquisition of an assessment computer system should review the published standards in the field. The International Association of Assessing Officers (IAAO) has many standards that provide useful information and guidance. *The Standard on Facilities, Computers, Equipment and Supplies*, January 1989, and the *Standard on Mass Appraisal of Real Property*, March 1984, will be particularly useful. (Note the current address in the bibliography). Whether the municipality develops a CAMA system or purchases a CAMA system, both processes should start with a detailed needs analysis. During this planning stage focus should be on the conceptual framework of the system and the detailed requirement analysis. If the assessor's office does not have the time or the specific skills needed to complete this detailed planning, then hiring a consultant with expertise in the field should be considered.

#### **NEEDS ANALYSIS**

The problem definition and needs analysis is very important. This stage defines the system limits including the goals and ideas that will be used to judge whether any system satisfies the communities' needs. All projected and wished for information needs should be included in the analysis. In addition, provisions must be made for expansion and enhancement. As Yogi Berra is reported to have said, "If you don't know where you're going, you will wind up somewhere else."

The needs analysis includes four major steps:

- 1) Reviewing the existing documentation
- 2) Observing the existing operation environment
- 3) Creating a need questionnaire
- 4) Interviewing the organization's key people

The needs assessment should start with a detailed review of the current process. It should identify the sequence of tasks currently performed and any existing data processing capabilities. The strength and weaknesses of any current process should be noted as well as any changes that staff may wish to make. Turning the attention to the current system may result in redesigning the process to meet important needs.

Data flow charts and structural analysis are useful tools in a requirement analysis. The analyst should be aware of the system's logical design where similar functions should be grouped. Identifying detailed data must also be accomplished. Data should also be organized to minimize redundancy. The volume of data and

reports generated will have an impact on the speed with which a system functions. A "data dictionary" should be compiled. The dictionary should contain all forms, reports, tables, and definitions of all fields and data used in the current system.

A questionnaire or an individual interview process may be necessary to understand the assessment data uses of people other than assessment staff. Data needed by the assessment office that originates in another department should be noted; for example, building permits, planning and zoning changes, utility data, and engineering data. Access and coordination of data is becoming much more important especially if a local area network is being considered. This process also allows you to evaluate the potential training and support needs of the current staff. Support and training offered by a vendor may be a major consideration when purchasing a system.

A preliminary review of available software and hardware should be made once the analyst has defined the current needs and future desires from a system's standpoint. This will eliminate impractical alternatives. It will also provide insight into whether a system should be purchased or developed in-house. This study phase may also include a cost/benefit analysis of alternatives. The current system costs should be reviewed and estimates should be made of the potential system enhancements. This information can be used as the benchmark for comparing alternatives. The cost estimates should include all current costs, proposed costs, and identified benefits of the new system.

# **ALTERNATIVES (PURCHASE OR DEVELOP)**

The planning stage should also consider alternatives to the setting up of the system. Should the full system be changed at once or is a phased implementation possible or desirable? Consideration of any statutory deadlines (Wisconsin Statutes Section 70.05) related to maintaining values is also an important factor. Attention could be focused to doing the residential, commercial, and personal property areas in different sequences depending on the needs of the municipality.

Purchasing an available commercial system typically allows for quick implementation because the system is already developed, tested, and reliable. It also allows the municipality to investigate current installations and ask about performance and reliability. Although the initial cost may be significant, it will be identified when the proposal is received and annual maintenance, updates, and system enhancements can be determined. When developing a computer system, the exact cost may be unknown because of the difficulty estimating the duration of the programming and development phases.

If the system being purchased is a new untested program, a pilot project should be considered. Using test data helps insure the software operates properly. Alternatives and options within the system should be explored. Deficiencies should be noted and comparisons to the current process and other systems can be made. Running parallel systems is time consuming and may more than double the work of staff employees.

A community may wish to develop its own system if it has unique needs that cannot be satisfied by using existing software. The development of a complete system using programming languages requires extensive data processing that drains staff resources. Developing a complete system should not be undertaken without a long-term commitment and an understanding that the assessment data files are moderately large and complicated. Some essential things to know are assessment data requirements, valuation methods, and report requirements. Many municipal data processing departments, because of their heavy workload, do not have the time or expertise to complete a major CAMA system.

An alternative to "writing" a new system is to adapt generic software to fit office needs. Modern database programs, sophisticated spreadsheets, and statistical software can perform many of the functions needed in an assessment office. These software packages are becoming easier to use and easier for developing customized applications. The generic applications development phase requires a knowledgeable staff with sufficient time to spend on the project. Just as the data processing staff workers must possess an extensive programming language background to run a complete CAMA system, so must the assessment office personnel possess an extensive background in the chosen software (with accompanying data) to run a generic software package. Understanding the complexity of designing a system for multiple users on a computer network is also important.

Developing a generic system offers the municipality the potential to program exactly what features are necessary and the flexibility to easily modify the features in the future. Many generic software packages are reasonably priced and regularly updated. Typically, the more sophisticated and capable the software, the longer the learning curve necessary to become proficient at operating the software. Computer program documentation is generally written well and usually contain examples for training purposes that can be modified. Although detailed support rests with the development staff, "user groups" may also be available to provide general support and assistance. Documentation of the local process also rests with the development staff.

# **REQUESTS FOR PROPOSALS (RFP)**

Requests for proposals need to be developed after the systems and hardware needs analyses are completed. Each RFP must be customized to the individual needs of the community. The purpose of the RFP is to solicit proposals for system components that meet the design and needs requirement of the assessment office. The RFP should provide the vendors with all of the information necessary to evaluate user's needs and what is required. The IAAO, *Standard on Contracting for Assessment Services*, September 1986, may be useful for vendors. (Note the current address in the bibliography).

The RFP should provide the vendor with suitable information to respond to the request. The reasons for considering a new system should be identified. Present methods and systems should be fully explained. These systems should provide sufficient detailed reports and the extensive data volume necessary to allow the vendor to make adequate estimates of the resources required. (The needs analysis and data dictionary may be useful as supplemental material). Any constraints or mandatory requirements should be identified and clearly marked in the RFP. Specific contact staff should be identified and these individuals should have adequate detailed knowledge of the system to answer questions.

The RFP vendor response format should request sufficient detailed information about the vendor along with their solution to the problem. This format will allow the different vendors to be compared. The vendor's organizational structure and staff experience should be fully described in the RFP. Any hardware equipment features needed to implement their solution should be described. Performance standards for any computer and needed peripheral equipment should be clearly identified. Any computer language requirements or utility programs required to run the solution software should be identified and be available to the municipality. Costs of any equipment or software needed should be included for the municipalities' review.

A RFP section should be provided for the discussion of the vendors' specific software solution. Any special functions for data base management, parcel sketching, parcel or land valuation methods, management information and report features, or programming aids should be detailed. Systems security and backup procedures should be noted and evaluated. The delivery dates of product or software modules should be specified.

If possible, a test data file should be used to evaluate all vendors' proposals. These tests should be compared with the current system as a benchmark. Valuation capabilities and ease of use should be evaluated. Any requirements for the new system to interact with existing programs or equipment should be fully explored.

The RFP should identify any vendor support requirements. Response times for the correction of system errors and warranties on the system and equipment should be clearly stated. Staff training on the system and its software should be provided. Provisions should be made for additional training and support if necessary. Any annual training and its costs should be evaluated.

The vendors' proposals should first be evaluated on their technical merits. Cost should be a lessor issue. If a system doesn't meet the municipalities' needs, then the fact the system is affordable is not relevant. The municipality may wish to hire a local consultant to evaluate the vendors' proposals if internal staff skills are limited. All vendor references should be checked to verify the vendors' reputation and service support history.

#### SUMMARY

As computer hardware and software becomes more capable, affordable, and easier to use, the typical assessment office will benefit from the technology. As a rule of thumb, computer capacities will double every eighteen months. With this emerging capability, assessment offices need to be adaptable. When considering any computer system, the resourceful assessment office will plan for change and growth.

The computer system must also have analytical and statistical power. It should have the ability to perform regression analysis, non-linear regression, constrained regression, adaptive estimation, and other advanced forms of analysis. These methods should be available with the computer system whether they are used for all parcels or not. The advanced analytical and valuation methods should be available for unique properties or problem analyses. The computer system should be easy to use regardless of the training, research, or production process currently being used by the municipality. The computer system should have the ability and capacity to allow growth into the more advanced valuation methods. The system should remain independent of specific hardware requirements and be able to be used on new and updated equipment.

Whether purchasing or developing a computer-assisted assessment system, the assessment office has to learn to incorporate this new technology. Care must be taken with the selection and implementation of any system; therefore, by adapting and planning for the certain changes in computer technology, the successful assessment office will know where they're going and will wind up where they want to be: not somewhere else.

#### **BIBLIOGRAPHY**

- 1. Joseph K. Eckert, "Generic Model Building the Emergence of a New Appraisal Specialty", *Assessment Digest* (May/June 1989): page 9-11.
- 2. Jonathan Mark & Michael A. Golberg, "Multiple Regression Analysis and Mass Assessment: A Review of the Issues", *Appraisal Journal* (January 1988): page 89-109.
- 3. Stephen J. Venura, *Implementation of Land Information Systems in Local Government Steps Toward Land Records Modernization in Wisconsin*, Wis. State Cartographer's Office, April 1991.
- 4. Improving Real Property Assessment, Chicago, International Association of Assessing Officers, 1978.
- 5. Standard on the Application of the Three Approaches to Value in Mass Appraisal, International Association of Assessing Officers, August 1989, 130 East Randolph Street, Suite 850, Chicago, IL 60601.
- 6. Norman Draper and Harry Smith, *Applied Regression Analysis*, 2nd Edition, 1981, John Wiley & Sons, Inc.
- 7. Alan Agresti and Barbara Finlay Agresti, *Statistical Methods for the Social Sciences*, 1979, Dellen Publishing Company.
- 8. Michael J. Miller, "The Changing Office", *PC Magazine*, (June 14, 1994): page 112-145.
- 9. Standard on Contracting for Assessment Services, International Association of Assessing Officers, August 1989, 130 East Randolph Street, Suite 850, Chicago, IL 60601.
- 10. Standard on Facilities, Computer, Equipment, and Supplies, International Association of Assessing Officers, August 1989, 130 East Randolph Street, Suite 850, Chicago, IL 60601.
- 11. Nancy Von Meyer, *Database Design Primer: An introduction to Database Concepts*, May 1990, Fairview Industries, 8616 Fairway Place, Middleton, WI 53562.

# CHAPTER 21

# **LEGAL REVIEW OF 2009-2010 COURT DECISIONS**

The following cases relevant to assessors were decided by Wisconsin appellate courts and presented at the Department of Revenue Assessor Schools in 2010. For details or clarification, the assessor should refer to the actual court documents, consult with the municipal attorney, or contact their district equalization office.

# WISCONSIN SUPREME COURT

**Saddle Ridge Corporation v. Board** of Review for Town of Pacific, Wisconsin Supreme Court of Appeals, Appeal No. 2007AP2886, June 18, 2010

# WISCONSIN COURT OF APPEALS

Adams Outdoor Adver., Ltd v. City of Madison, Wisconsin Court of Appeals, District IV, Appeal No. 2009AP1373, July 8, 2010

**Covenant Healthcare System, Inc. v. City of Wauwautosa**, Court of Appeals, District I, Appeals No. 2009AP1469 & 2009AP1470, August 10, 2010

Northwestern Community Services Agency v. City of Montreal, Court of Appeals, July 20, 2010

**Sager v. Board of Review of Ta** ycheedah, Wisconsin Court of Appeals, District II, Appeal No. 2009AP972, December 30, 2009

Legal Review 1

**Saddle Ridge Corporation v. Board** of Review for Town of Pacific, Wisconsin Supreme Court of Appeals, Appeal No. 2007AP2886, June 18, 2010

The Wisconsin Supreme Court reversed the circuit court's order, which vacated the board of review's determination affirming a property tax assessment against Saddle Ridge.

Town of Pacific assessed Saddle Ridge for 41 declared and platted undeveloped condominiums. Saddle Ridge contended they were not units "until it is four walls or a cubicle of air or a building."

The Supreme Court held each "unit identified in the condominium declaration is a "unit" for purposes of separate taxation under Section 703.21, Wis. Stats., regardless of whether the unit has been constructed. For purposes of identifying the "unit" as defined in Section 703.21(15), a unit may exist without a building.

Adams Outdoor Advertising, Ltd v. City of Madison, Wisconsin Court of Appeals, District IV, Appeal No. 2009AP1373, July 8, 2010

The court of appeals affirmed the circuit court's decision, which concluded that the City's assessments were improper.

In 2002 and 2003 the City included a portion of the billboard permits' value in the assessment. The Circuit Court held that the permit values were not part of the billboard assessment, but were stand-alone taxable real property, untethered to either the billboards or the land underneath them.

The Court of Appeals agreed that a portion of the tax burden related to the billboard permits is retained by its holder and that treating the permits as stand-alone real property, untethered to either the billboards or the land underneath them is a viable approach to taxing that portion.

Covenant Healthcare System, Inc. v. City of Wauwautosa, Court of Appeals, District I, Appeal No. 2009AP1469 & 2009AP1470, August 10, 2010

The court reversed the trial court's conclusion that Covenant Healthcare's clinic was a tax-exempt property under Section 70.11(4m)(a), Wis. Stats., and remanded for entry of judgment in favor of the City.

The clinic is a freestanding outpatient medical facility with a twenty-four-hour Urgent Care service, occupying less than ten percent of the clinic's space. Doctors saw patients during scheduled business hours by appointment mostly, had cubicles to complete paperwork.

The court held the facility was a doctor's office after considering the nature of services provided and the manner in which those services were provided to the patients.

A petition for review by the Wisconsin Supreme Court is pending.

#### Northwestern Community Services Agency v. City of Montreal, Court of Appeals, July 20, 2010

The court of appeals affirmed the judgment of the circuit court ordering the City to refund taxes previously paid by Northwestern, but reversed the portion of the judgment exempting Northwestern from future taxes.

The City denied a tax exemption request from Northwestern Community Services Agency in 2007. Northwestern sued the City alleging the taxes imposed after denying the exemption were unlawful since Northwestern was entitled to tax exempt status by statute.

The circuit court exceeded the scope of Section 74.35, Wis. Stats., when it granted Northwestern future tax exemption. Section 74.35 Wis. Stats., only authorizes courts to determine whether a taxpayer is exempt from taxes already paid, not taxes that might be assessed in the future.

**Sager v. Board of Review of Ta** ycheedah, Wisconsin Court of Appeals, District II, Appeal No. 2009AP972, December 30, 2009

The circuit court's decision was reversed and the case was remanded with directions to affirm the Board's decision, which upheld the Town's assessment.

The Sager's appealed their board of review determination, which upheld the assessment, to circuit court. The circuit court did independent research and remanded the case back to the board of review with directions to value the property between \$5,176.50 and \$12,390.30.

The court of appeals held that the circuit court had exceeded it authority by going outside of the record to determine the appropriate assessment and by remanding the matter back to the board of review to reassess the property at set amount.

# Chapter 21

# INDEX TO LEGAL DECISIONS AND ATTORNEY GENERAL OPINIONS BY SUBJECT AND BY CITATION

	Page
INTRODUCTION	21-15
ASSESSOR	21.1-1
Liability	21.1-1
Records Open to Public Inspection	21.1-2
Notice of Changed Assessment	21.1-4
Assessor Holding Another Office	21.1-5
Assessor As De Facto Public Officer	21.1-6
ASSESSMENT ROLL	21.2-1
Signature on Roll	21.2-1
Names On Roll	
Descriptions	21.2-1
Correction of Errors	
REAL PROPERTY	21.3-1
Definition	21.3-1
Classification	21.3-1
Omitted Property	21.3-2
Where Assessed	21.3-3
To Whom Assessed	21.3-4
Valuation	21.3-5
Arm's-Length Sale	21.3-13
Absence of Arm's-Length Sale	21.3-18
Highest & Best Use	21.3-24
Going Concern	21.3-24
PERSONAL PROPERTY	21.4-1
Definition	21.4-1
Classification	21.4-1
Omitted Property	21.4-5
Where Assessed	
To Whom Assessed	
Valuation	

21-1

REAL PROPERTY V. PERSONAL PROPERTY	21.5-1
Importance of Proper Classification	21 5-1
Improvements on Leased Land	
Improvements on Government Land	
Fixtures	
UNIFORMITY OF ASSESSMENTS	21.6-1
EXEMPTIONS OF PROPERTY	21.7-1
General	21.7-1
70.11(1) Property of the State	
70.11(2) Municipal Property	
70.11(4) Educational, Religious and Benevolent Institutions	21.7-4
70.11(4m) Nonprofit Hospitals	21.7-13
70.11(8m) Property of U.S. Government	21.7-17
70.11(9) Memorials	21.7-17
70.11(13) Cemeteries	21.7-18
70.11(13m) Archaeological Sites	
70.11(20) Property Held in Trust	
70.11(21) Waste Treatment, Pollution Abatement	
70.111(1) Jewelry, Household Furnishings, and Apparel	
70.111(3) Boats	
70.111(4) Crops	
70.111(9) Tools, Machinery	
70.112 Property Exempted by Special Tax	
Special Property & Gross Receipts Taxes or License Fees	
Motor Vehicles, Bicycles, Snowmobiles	
Mobile Homes	
Native American Property	
Denial of Computer Exemption Claim	
Denial of Exemption – Exclusive Appeal Procedure	
Waste Treatment Facility	21.7-29
Denial of Exemption for Rented Personal Property	21.7-30
BOARD OF REVIEW	21.8-1
General	21.8-1
Procedures	21.8-2
Organization	21.8-3
Notice	21.8-4
Objections	
Oral Testimony	
Assessor Presumed Correct	
Witnesses	21.8-8

Evidence	21.8-9
Appeals	
CENIEDAI	21.9-1
GENERAL	21.9-1
Tax Incremental Financing	21.9-1
Objection to County Assessment	21.9-1
Municipal Services On Tax Roll (Special Assessments)	21.9-2
Forest Crop Land	21.9-2
State Assessment of Manufacturing Property	
Recovery of Taxes Paid	
Subdivided Property	21.9-5
Use-Value of Farmland	
Compensation for Partial Taking of Land	
Billboards	
Constitutionality of Appeals Options.	

A		
ABKA Limited Ptns. v. Wisconsin DNR (2002)	. REAL PROPERTY - Definition	21.3-3
ABKA Partnership v. Vil. Fontana on Geneva Lake (1998)		
ABKA Partnership v. Vil. Fontana on Geneva Lake (1999)		
Adams Outdoor Advertising v. City of Madison	. GENERAL - Billboards	. 21.9-7
Ahrens v. Town of Fulton (2002)	. EXEMPTION - Mobile Homes	. 21.7-25
Ahrens et al v. BOR, Town of Fulton (2000)		
All City Comm. Co & Waukesha Tower v. WI DOR		
Allright Properties, Inc. v. City of Milwaukee	. REAL PROPERTY – Valuation	. 21.3-5
Amer. Laundry Machine v. Larsen (1935)	. REAL/PERS Adapted	. 21.5-7
Amer. Legion v. City of Milwaukee (1969)		
American Motors v. City of Kenosha, 274 Wis. 315 (1957).		
Anglo-American Mill v. Wis. Hydro-Electric, (1926)	. REAL/PERS. – Time	. 21.5-7
	REAL/PERS Intention	
APV North America, Inc., v. Wis. DOR (2002)	. GENERAL - Manufacturing	. 21.9-3
Assessment Technologies of WI v Wire Data (11/2003)	. ASSESSOR – Records Open	. 21.1-2
Assessment Technologies of WI v Wire Data (3/2003)	. ASSESSOR – Records Open	. 21.1-3
Assoc. Hospital v. Milwaukee (1961)	. EXEMPTION - Hospitals	. 21.7-16
Atwater and Moore v. Schneck (1859)	. ASSESSMT ROLL - Description	. 21.2-3
Austin v. Holt, 32 Wis. 478 (1873)	. ASSESSMT ROLL - Description	. 21.2-1
Auto Acceptance & Loan v. Kelm, 18 Wis. 2d 178 (1962)	. REAL/PERS. – Annexed	.21.5-5
B	A GGEGGA (EN IER DOLLA G.	21.2.1
Bass v. Fond du Lac County, 60 Wis. 516 (1884)		
D T. CALL 16 W. 01111 (1060)	BOR - Assessor Presumed	
Bauermeister v. Town of Alden, 16 Wis. 2d 111 (1962)		
Bayview Foundation v. City of Madison (1978)		
Bethel Conval. v. Town of Richfield, 15 Wis. 2d 1 (1961)	*	
Bitters v. Newbold, 51 Wis. 2d 493 (1971)		
Bloomer Housing Ltd v. City of Bloomer (2002)		
Bogue v. Laughlin 149 Wis. 271 (1912)		
7 (4000)	BOR - Notice	
Boorman v. Juneau County (1890)		
Bradley Co. v. Town of Rock Falls, 166 Wis. 9 (1917)		
Bratton v. Town of Johnson, 76 Wis. 430 (1890)	BOR – Objections	. 21.8-5
Brody v. Long, 13 Wis. 2d 288 (1961)		
Brown v. Oneida County, 103 Wis. 149 (1899)		
Brunswick v. Franzke-Shiffman Realty (1933)		
Buildings Development Co. v. Milwaukee (1937)		
Bunker v. City of Green Bay Prop. Assessment BOR (2004)	BOR - Evidence	. 21.8-15
C		
Cady v. Alexander Const., 12 Wis. 2d 236 (1960)	PERS PROP - Where Assessed	21 4-6
Cass County, MN, et al v. Leech Lake Band		
Catholic Woman's Club v. City of Green Bay (1923)		
Central Cheese v. City of Marshfield (1961)		
Contain Cheese v. City of Marishmold (1701)	PERS PROPERTY - Valuation	
	BOR – Appeals	
Century Holding v. Pathe Exchange (1922)	REAL/PERS - Intention	21.6-13
Chicago & N.W.R. Co. v. State, (1906)		

21-4 REVISED 12/10

City of Green Bay v. Wisconsin DOR	EXEMPTION -Waste Treatment	21.7-29
City of Janesville v. Markoe, 18 Wis 350 (1864)		
City of Milwaukee v. Shoup Voting Mach. (1972)		
City of West Bend v. Continental IV Fund (1995)	* *	
Columbia Hosp. v. City of Milwaukee (1967)		
Columbus Park Housing Corp. v. City of Kenosha (2003)	*	
Columbus Park Housing Corp. v. City of Kenosha (2002)		
Curtis v. Bd. of Supers. of Brown Cty, (1867)		
D		
Darcel, Inc. v. City of Manitowoc (1987)	REAL PROP - Arm's-length	. 21.3-15
Dean v. Gleason, 16 Wis. 1 (1862)		
Delorme v. Ferk, 24 Wis. 201 (1869)		
Dempze Cranberry Co. v. Biron, 143 Wis. 2d 879 (1988)		
Deutsches Land, Inc. v. City of Glendale (1997)	_	
Deutsches Land, Inc. v. City of Glendale (1999)		
Dolan v. Trelevan, 31 Wis. 147 (1872)		
Dolphin v. Village of Butler, 70 Wis. 2d 403 (1975)		
Dominican Nuns v. City of La Crosse (1987)		
Doneff v. City of Two Rivers, 184 Wis. 2d 203 (1994)	_	
DOR v. A. O. Smith, 72 Wis. 2d (1976)		
, , ,	REAL/PERS. – Adapted	
	REAL/PERS. – Intention	
	REAL/PERS Annexed	
DOR v. Radtke and Herro, No. 79-CV-5952, (1980)		
Duesterbeck, Linn et al, No. 98-3048 (1999)		
E		
Engineers/Scientists of Milw. v. Milwaukee (1968)	EXEMPTION - Educational	. 21.7-4
Evangel. Alliance Mission v. Williams Bay (1972)		
F		
F. F. Mengel Co. v. Fond du Lac, 25 Wis. 2d 611 (1964)	EXEMPTION - State Property	. 21.7-2
3	PERS PROP Where Assessed	
FH Healthcare Development v. City of Wauwatosa (2004)		
First National Leasing v. Madison, 81 Wis. 2d 205 (1977)	•	
	EXEMPTION Hospitals	
Fitzgerald v. Town of Gibraltar, No. 80-2163	BOR - Notice	. 21.8-4
Flood v. Village of Lomira 153 Wis. 2d 428 (1990)		
Future Bldg. v. Mazzochi 107 N.J. Eq. 422 (1931)		
G		
Gehl & McDonough v. City of Madison (1978)	REAL PROP - Arm's-length	. 21.3-15
GHC v. Zeuske & City of Glendale (1999)		
Goff v. Bd of Supers of Outagamie Cty (1877)		
Gottlieb v. City of Milwaukee, 33 Wis. 2d 408 (1967)		

21-5 REVISED 12/10

H		
Hahn v. Walworth County, 14 Wis. 2d 147 (1961)	. EXEMPTION - Benevolent	21.7-8
Hansen v. Ryan, 185 Wis. 566 (1925)		
Hermann et al., v. Town of Delavan (1996)		
Hermann et al., v. Town of Delavan (1998)		
Highland Mem. Park v. City of New Berlin (1975)		
Highlander Co. v. City of Dodgeville, 249 Wis. 502 (1946).		
Hixon v. Oneida County, 82 Wis. 515 (1892)		
Hobe v. Rudd, 165 Wis. 152 (1917)	. ASSESSMT ROLL – Description .	21.2-2
I IBM Credit Corp. v. V. of Allouez, 188 Wis. 2d 143 (1994)	ASSESSMT POLL Correction	21 2 3
Intern. Foundation v. City of Brookfield (1981)		
J	EVENDTION Educational	21.7.4
Janesville Community Day Care v. Spoden (1985)		
Jenkins v. Sharpf, 27 Wis. 472 (1871)		
Johnson v. Ashland Lumber Co., 52 Wis. 458 (1881) Joyce, Karen v. Town of Tainter (1999)		
Joyce, Karen v. Town of Tainter (1999)	BOR - Appeals	
K		
Keweenaw Bay Indian Community v. Naftaly, et al (2006)	. EXEMPTION – Native American .	21.7-27
Kennedy & Son v. Town of Albany (1975)		
Kickers of Wis. v. City of Milwaukee (1995)		
Knowlton v. Bd of Supers of Rock Cty (1859)		
Krembs v. City of Merrill, 183 Wis. 241 (1924)	BOR - General	21.8-1
Krom v. Antigo, 220 Wis. 542 (1936)	BOR - Assessor Presumed	21.8-7
Krukowski v Village of Greendale (2008)	. REAL PROP – Valuation	21.3-7
L		
Lawrence v. City of Janesville, 46 Wis. 364 (1892)		
Lefferts v. Bd of Supers of Calumet Cty (1867)		
Letter from Attorney General (1977)		
Letter from Attorney General (2004)		
Little Sissabagama v. Town of Edgewater (1997)	.EXEMPTION – Trust Property	21.7-19
M		
Madison Particular Council v. Dane Cty (1944)	. EXEMPTION - Religious	21.7-6
Mallo, Ray and Wanda v. Wis. Dept of Revenue (2002)	. GENERAL - Use-Value	21.9-6
Mallo, Ray and Wanda v. Wis. Dept of Revenue (2001)		
Marina Fontana et al. v. V. of Fontana (1975)	ASSESSOR - Notice	21.1-5
	BOR - Appeals	
Marsh v. Bd of Supers of Clark Cty, 42 Wis. 502 (1877)		
Marshfield Clinic v. City of Eau Claire and Al Andreo (2004)	,	
Marshfield Clinic v. City of Eau Claire and Al Andreo (2003)		
Massing v. Ames 37 Wis. 645 (1875)		
McCorkle v. Robbins, 222 Wis. 12 (1936)		
Mendota Club v. Anderson, 101 Wis. 479 (1899)	. ASSESSMT ROLL – Descr	21.2-1

21-6 REVISED 12/10

Menominee Restoration Act (December 22, 1973)	EXEMPTION - Gov	21.7-27
Menominee Termination Act (June 17, 1954)	EXEMPTION - Gov	21.7-27
Menomonee Falls v. Falls Rental World (1986)	PERS PROP- Classify	21.4-2
Men's Halls Stores v. Dane Cty, 269 Wis. 84 (1955)	EXEMPTION - General	. 21.7-2
Methodist Episcopal Church v. Madison (1918)	EXEMPTION Benevolent	. 21.7-7
Metropolitan Associates v. City of Milwaukee	GENERAL – Constitutionality	. 21.9-9
Midtown Church of Christ, Inc. v. Racine (1978)	EXEMPTION - Religious	21.7-6
Milwaukee County v. Dorsen, 208 Wis. 637 (1932)	BOR - Notice	21.8-4
	BOR Appeals	21.8-16
Milwaukee Iron Co. v. Schubel, 29 Wis. 444 (1872)	BOR - Evidence	21.8-10
Milwaukee Prot. Home for Aged v. Milwaukee (1969)		
Milwaukee Regional Med Center, Inc. v. C Wauwatosa	EXEMPTION – Hospitals	21.7-17
Mineral Point Valley Ltd. v. City of Mineral Point (2004)	REAL PROP - Valuation	. 21.3-8
Mirosalv Anic et al v. Board of Review of Town of Wilson	REAL PROP – Valuation	.21.3-7
Mitchell v. Pillsbury, 5 Wis. 407 (1856)	ASSESSMT ROLL Descr	21.2-1
Mitchell Aero Inc v. City of Milwaukee (1969)	EXEMPTION Munic Prop	21.7-3
•	PERS PROP Whom	
Morse v. Stockman, 73 Wis. 89, 40 N.W. 679 (1888)	ASSESSMT ROLL Descr	21.2-2
Murphy v. Hall, 68 Wis. 202 (1887)		
N		
N. Boyington Co. v. Southwick 120 Wis. 184 (1904)	REAL PROP Whom	21.3-4
	ASSESSMT ROLL Descr	
Nankin, Armin, Trustee of G.H. Weiss v. Shorewood		
National Auto Truckstops, Inc. v. State of Wis DOT (2003).		
National Foundation v. Brookfield (1974)		
Nestle, Inc. v. Wisconsin Department of Revenue		
Nikis v. Commonwealth, 131 S.E. 236	· ·	
Noah's Ark Family Park v. Village of Lake Delton (1998)		
Noah's Ark Family Park v. Village of Lake Delton (1997)		
Non-Citation Rule, sec. 809.23(3) Wis. Stats.		
Norquist v. Zeuske (2002)		
Norquist v. Zeuske (1997)		
Northeast Corp. Centre v. BOR of City of Glendale (1997)		
Northeast Corp. Centre v. BOR of City of Glendale (2000)		
F		
0		
Old Line Life Insurance v. Hawn 225 Wis. 627 (1937)	REAL/PERS Annexed	21.5-5
Opinion of Attorney General (January 12, 1968)		
Opinion of Attorney General (July 2, 1968)		
Opinion of Attorney General 290 (1931)		
Opinion of Attorney General 599 (1974)		
Opinion of the Attorney General (August 12, 1986)		
13 Opinion of Attorney General 43 (1924)		
13 Opinion of the Attorney General 291 (1924)		
18 Opinion of Attorney General 193 (1929)		
1912 Opinion of Attorney General 989		
20 Opinion of Attorney General 352, (1931)		
20 Opinion of Attorney General 771 (1931)		
20 Opinion of Attorney General, 1202 (1931)		
20 Opinion of Amorney General, 1202 (1731)	Ezzerii 11011 State Hoperty	. 4 1 . / -4

21-7 REVISED 12/10

21 Opinion of Attorney General 92 (1932)	. ASSESSMNT ROLL - Description	. 21.2-1
22 Opinion of Attorney General 1018 (1933)	. PERS. PROP Where Assessed	. 21.4-7
22 Opinion of Attorney General 749 (1933)	. EXEMPTION - Hospitals	. 21.7-15
24 Opinion of Attorney General 541 (1935)	. REAL PROPERTY - Omitted	. 21.3-2
25 Opinion of Attorney General 145 (1936)		
27 Opinion of Attorney General 362 (1938)		
27 Opinion of Attorney General 508 (1938)		
28 Opinion of Attorney General 302 (1939)		
28 Opinion of Attorney General 523 (1939)		
29 Opinion of Attorney General 17 (1940)		
3 Opinion of Attorney General 737 (1914)		
30 Opinion of Attorney General 358 (1941)		
38 Opinion of Attorney General 126 (1949)		
38 Opinion of Attorney General 600 (1949)		
39 Opinion of Attorney General 615 (1950)		
39 Opinion of Attorney General 78 (1950)		
5) Opinion of Attorney General 76 (1950)	REAL/PERS Improv. Gov	
4 Opinion of Attorney General 379 (1915)	EYEMPTION Municipal Prop	21.3-3
40 Opinion of Attorney General 430 (1951)		
42 Opinion of Attorney General 126 (1953)		
42 Opinion of Attorney Ocherai 120 (1933)	BOR - Objections	
49 Opinion of Attorney General 93 (1960)		
52 Opinion of Attorney General 387 (1963)		
53 Opinion of Attorney General 110 (1964)		
58 Opinion of Attorney General 247 (1968)		
58 Opinion of Attorney General 8 (1969)		
60 Opinion of Attorney General 154 (1971)		
65 Opinion of Attorney General 162 (1976)		
• • • • • • • • • • • • • • • • • • • •		
66 Opinion of Attorney General 290 (1977)		
Opinion of Attorney General (1986)		
Opinion of Attorney General (1974)		
Opinion of Attorney General (July 2, 1968)		
Orton v. Noonan, 23 Wis. 102 (1868)		
Oshkosh v. Graf, Ct. App., Dist. II (1982)	. EXEMPTION - Religious	.21./-6
Otradovec v. City of Green Bay (1984)		
O'Keefe v. City of De Pere (1960)		
O'Malley et al v. U.S.A. 220 Fed. Suppl. 30 (1962)	. REAL/PERS Annexed	. 21.5-5
P		
	DEAL DDOD Voluction	21 2 0
Paradise Place Assoc v. City of West Bend (1995)		
Patrick P. Fee & Mark P. Fogarty v. BOR Florence (2003)		
Pelican Amusement v. Pelican, 13 Wis. 2d 585 (1961)		
Phelps v. Ayers, 142 Wis. 442 (1910)		
Prairie du Chien Sanitarium Co. v. Pra du Chien (1943)		
Prantice v. Proving 17 Wig 625 (1962)	EXEMPTION Hospitals	. 41./-16
Prentice v. Brewer, 17 Wis. 635 (1863)	. ASSESSIVE KULL DESCRIPTION	. 21.2-2
Pulsfus Poultry Farms v. Town of Leeds (1989)	. EAEMPTION TOOIS & Machinery .	. 21./-21

21-8 REVISED 12/10

K		
Rahr Malting Co. v. City of Manitowoc (1937)		
Reese, James and Kenneth v. City of Pewaukee (2002)		
Revenue Department Informational Bulletin (6/21/62)	•	
Revenue v. Radtke and Herro (1980)		
Rinzel v. Sumpf, 116 Wis. 287 (1903)	REAL/PERS. Fixtures	21.5-4
Ritchie v. City of Green Bay 215 Wis. 433 (1934)	REAL PROP - Whom Assessed	21.3-4
Rite-Hite Corp. v. BOR, V Brown Deer (1997)		
Riverview Hosp. v. City of Tomahawk (1943)	EXEMPTION - Hospitals	21.7-15
Rosen v. Milwaukee, 72 Wis. 2d 653 (1976)		
Ryerson's Estate, 239 Wis. 120 (1941)	BOR - Evidence	21.8-11
	BOR - Testimony	21.8-7
	PERS PROP Valuation	21.4-9
$\mathbf{s}$		
S.C. Johnson & Sons, Inc. v. DOR (1996)		
S.C. Johnson & Sons, Inc. v. DOR (1995)	REAL PROPERTY - Valuation	21.3-10
S.C. Johnson & Sons, Inc. v. Town of Caledonia (1996)	TAX RECOVERY	21.9-4
Saddle Ridge, Corp., The v. BOR for Town of Pacific	REAL PROP – Whom Assessed	21.3-4
Salscheider v. City of Fort Howard, 45 Wis. 519 (1878)	REAL PROPERTY - Valuation	21.3-12
•	BOR - Assessor Presumed	21.8-8
Schmidt v. Town of Almon, 181 Wis. 244 (1923)	REAL PROP - Whom Assessed	21.3-5
Section 19.31, Wis. Stats.	ASSESSOR Records Open Public	21.1-2
Section 70.01, Stats.	REAL PROPERTY - Definition	21.3-1
Section 70.03, Stats.		
Section 70.04, Stats		
Section 70.05, Stats		
Section 70.11(1), Stats		
Section 70.11(2), Stats		
Section 70.11(3), Stats		
Section 70.11(4), Stats		
Section 70.11(4m)(a), Wis.Stats.		
Section 70.11(9), Stats	EXEMPTION - Memorials	21.7-17
Section 70.11(17), Stats		
Section 70.11(18), Stats		
Section 70.11(30), Stats		
Section 70.111(4), Stats		
	REAL PROP – Arm's Length	
	PERS PROP – Classification	
Section 70.112(4), Stats		
Section 70.112(5), Stats.		
Section 70.112(7), Stats		
Section 70.12(15), Stats		
Section 70.13, Stats.		
Section 70.17, Stats.		
Section 70.174, Stats.	-	
Section 70.18, Stats.		
~~~~~ , 5.10, 5 <b>mi</b>	REAL/PERS - Improv. Leased	
Section 70.25, Stats		

21-9 REVISED 12/10

Section 70.29, Stats.	REAL/PERS – Improv. Leased	. 21.5-1
Section 70.32, Stats.		
	REAL PROP – Valuation	. 21.3-4, 3-5
Section 70.32(1), Stats	REAL PROP – Valuation	. 21.3-4, 3-5
	REAL PROP – Arm's Length	
Section 70.34, Stats.		
	REAL PROP – Arm's Length	
Section 70.35, Stats.		
Section 70.365, Stats.		
Section 70.43, Stats.		
	ASSESSMT ROLL - Correction	
Section 70.43(1)(c), Stats		
Section 70.43(2), Stats.		
Section 70.43(3), Stats.		
Section 70.44, Stats.	REAL PROPERTY - Omitted	21.3-2
Section 70.47, Stats.		
Section 70.47(7), Stats		
Section 70.47(7)(a), Stats		
Section 70.47(16), Stats		
Section 70.49(3), Stats		
Section 70.50, Stats.	ASSESSOR _ Liability	21.3-13
Section 70.57, Stats.	PEAL DROD	21.1-1
Section 70.85, Stats		
Section 70.995(1), Stats		
Section 70.995(1)(a), Stats		
Section 70.995(2), Stats		
Section 70.995(2)(k), Stats		
Section 70.995(5), Stats		
Section 74.12, Stats	REAL/PERS – Improv. Leased	. 21.5-1
Section 74.35, Stats		
Section 74.35(5)(a), Stats		
Section 74.37(2)(b)(5), Stats		
	BOR – Appeals	
Section 74.37(3)(d), Stats		
Section 74.37(4)(a), Stats		
	BOR – Appeals	
Section 74.37(4)(b), Stats		
Section 74.37(4)(c), Stats		
Section 74.456, Stats	-	
Section 74.47, Stats.		
Section 74.55, Stats		
	REAL/PERS – Improv Leased	
Section 74.57, Stats.		
Section 75.14, Stats.		
Section 75.145, Stats.		
Section 75.19, Stats.	REAL/PERS – Improv Leased	. 21.5-2
Section 75.25, Stats.	ASSMENT ROLL - Description	. 21.2-2
Section 75.521, Stats	REAL/PERS – Improv Leased	. 21.5-2
Shields v. Hansen, 201 Wis. 349 (1930)		
Shove v. City of Manitowoc, 57 Wis. 5 (1883)	BOR - General	. 21.8-1

21-10 REVISED 12/10

21-11 REVISED 12/10

State ex rel.	Foster Lumber v. Williams (1904)	BOR - Witness	. 21.8-9
		BOR - Evidence	. 21.8-12
		BOR - Testimony	. 21.8-7
State ex rel.	Fountain v. City of Green Bay (1981)	ASSESSMT ROLL - Correction	. 21.2-4
		PERS PROP - Valuation	
	, ,	BOR - Appeals	. 21.8-16
State ex rel.	Geipel v. City of Milwaukee (1975)		
	Giroux v. Lien, 108 Wis. 316 (1900)		
	Giroux v. Lien, 112 Wis. 282 (1901)		
	Gisholt Machine v. Norsman (1918)		
State ex 101.	Official viacinic v. (vorsinan (1910)	REAL/PERS Annexed	
State ev rel	Goldsmith Building v. Bolan (1951)		
		BOR – Witness	
		PERS PROP - Omitted	
	· /		
	Hansen Storage Co. v. Bodden (1917)		
	Hein v. City of Barron (1958)		
	Heller v. Fuldner (1901)		
	Hellere v. Lawler (1899)		
	Hennessey v. Milwaukee (1942)	9	
State ex rel.	Hensel v. Town of Wilson (1972)		
		REAL PROPERTY - Valuation	
	Home Insurance v. Burt (1964)		
State ex rel.	IBM v. City of Fond du Lac (1939)	BOR - General	
		REAL PROP - Sales Absence	
		PERS PROP - Valuation	
	Kaskin v. Cty of Kenosha (1979)		
	Kenosha Off. Bldg. v. Herrmann (1944)		
State ex rel.	Kesselman v. Sturtevant (1986)	REAL PROP - Sales Absence	. 21.3-23
State ex rel.	Kimberly-Clark Co. v. Williams (1915)	BOR - Assessor Presumed	. 21.8-8
		BOR - Evidence	. 21.8-11
		BOR - General	. 21.8-1
State ex rel.	Lake Nebagamon Ice v. McPhee (1912)	BOR - Evidence	. 21.8-12
State ex rel.	Levine v. V. of Fox Point (1995)	UNIFORMITY	. 21.6-2
State ex rel.	Lincoln Fireproof v. Milw. (1973)	REAL PROP - Arm's-length	. 21.3-15
	M.A. Hanna Dock v. Willcuts (1910)		
		BOR – Evidence	. 21.8-9
		PERS PROP - Omitted	
State ex rel.	Markarian v. City of Cudahy (1970)	REAL PROP - Arm's-length	. 21.3-16
	Mautz Paint v. City of Madison (1975)		
	Miller v. Thompson, 151 Wis 184 (1912)		
	Mitchell Aero v. Milwaukee (1976)		
	N. Shore Dev. Co. v. Axtell (1934)		
State ex 101.	11. Shore Bev. eo. v. rikten (1931)	BOR - Evidence	
State ev rel	N.C. Foster Lumber v. Williams (1904)		
State CX 1C1.	iv.c. Poster Edinoci v. Williams (1904)	BOR - Evidence	
		BOR - Witness	
State ov rol	National Dairy Prod. v. Piasecki (1957)		
	•		
	Nekoosa Papers v. Saratoga BOR (1983)		
	Northwestern Mutual Life v. Weiher (1922)		
state ex rel.	N/S Assoc. v. Greendale (1991)	KEAL PKOP - Arm s-length	. 41.3-1/

21-12 REVISED 12/10

State ex rel. Olson v. Baraboo Joint Review Board (2002)	GENERAL - TIF	. 21.9-1
State ex rel. Park Falls Lumber v. Stauber (1926)		
State ex rel. Pierce v. Jodon, 182 Wis. 645 (1924)	BOR - Evidence	. 21.8-10
	REAL PROP - Sales Absence	. 21.3-19
State ex rel. Reiss v. Town of Erin (1965)	BOR - Objections	. 21.8-5
State ex rel. Schilz V. Town of Darien (1996)	UNIFORMITY	. 21.6-1
State ex rel. Stearns Lumber v. Fisher (1905)	BOR - Appeals	.21.8-16
State ex rel. Steensland v. City of Madison (1975)	REAL PROP - Sales Absence	. 21.3-19
State ex rel. Thomson v. Giessel (1953)		
State ex rel. Van Dyke v. Cary (1923)	REAL PROP - Going Concern	. 21.3-24
State ex rel. Vilas v. Wharton (1903)		
` ,	BOR - Notice	. 21.8-4
	BOR - Assessor Presumed	. 21.8-7
State ex rel. Walthers v. Jung (1921)	UNIFORMITY	. 21.6-2
State ex rel. Wis. Allied Truck v. Public Serv. (1932)		
State ex rel. Wis. Electric Coop v. Madison (1967)	REAL PROP - Sales Absence	. 21.3-20
State ex rel. Wis. University Bldg. v. Bareis (1950)		
State ex. rel. Y.M.C.A. of Wis. v. Richardson (1928)		
State ex. rel. Youmans v. Owens (1965)		
Steele v. Dunham (1870)		
Sturgeon Bay Housing v. Sturgeon Bay (1995)		
	BOR - Procedures	. 21.8-3
Superior Nursing Homes v. Wausau (1968)	BOR - Evidence	. 21.8-12
` ` ` `	REAL PROP – Sales Absence	
Superior-Kuetemeyer, Inc. v. City of Milwaukee (1975)	PERS PROP - Whom Assessed	. 21.4-7
T		
Talley v. Schlatitz, 180 Mo. 231	ASSESSMT ROLL - Description	. 21.2-1
TDS R E Investment Corp. v. City of Madison (1989)		
Thompson v. Kenosha County (1974)	GENERAL - Object to Cty Assess.	.21.9-2
TOPS Club, Inc., v. City of Milwaukee (2003)	EXEMPTION – Denial of	. 21.7-29
Town of Amnicon v. Kimmes (1946)	BOR - Notice	. 21.8-4
Town of LaPointe v. Madeline Island Ferry (1993)	EXEMPTION - Boats	. 21.7-20
Town of Liberty Grove v. Voight Marine Service (1998)	EXEMPTION - Boats	. 21.7-20
Town of Menominee v. Skubitz (1972)	UNIFORMITY	. 21.6-3
	REAL/PERS Improv. Leased	. 21.5-3
	EXEMPTION – Native American	
Town of Wauwatosa v. Gunyon (1870)	BOR - Testimony	. 21.8-7
Trustees of Indiana University v. Town of Rhine (1992)		
U		
U. S. v. Wis. & City of Superior (August 30, 1971)	EXEMPTION - Gov.	.21.7-17
U. S. Bank National Assoc. et. al. v. City of Milwaukee		
U. S. Shoe Corp. v. DOR (1995)		
Union Falls Power Co. v. Marinette Co. (1941)		
Union Refrig. Transit Co. v. Kentucky (1905)		
United Rentals, Inc. v. City of Madison (2007)		

21-13 REVISED 12/10

$\mathbf{V}$		
Village of Lannon v. Wood-Lawn Contractors, Inc (2003) Village of Lannon v. Wood-Lawn Contractors, Inc (2002) Village of Middleton v. Lathers (1933)	EXEMPTION Tools & Machinery	21.7-23
Village of Silver Lake v. DOR (1978)		
W		
Wadleigh v. Marathon Cty Bank (1883)	REAL PROP - Where Assessed	21.3-3
Walgreen Co. v. City of Madison (2008)	REAL PROP – Valuation	21.3-12
Walthers v. Jung (1921)	BOR - Assessor Presumed	21.8-7
Waste Mgmt. v. Kenosha Cty (1994)		
Wauwatosa Ave United Methodist Church v. C Wauwaut	osa EXEMPTION – Religious	21.7-6
Whitecaps Homes v. Kenosha Cty. BOR (1997)	SUBDIVIDED PROPERTY	21.9-5
Whitney v. Gunderson (1872)	ASSESSMT ROLL - Description	21.2-3
Whitney v. Morrow (1874)	ASSESSMT ROLL - Description	21.2-3
WIREdata Inc v Village of Sussex, et al (2008)	ASSESSOR – Records Open	21.1-4
Wis. Central R. Co. v. Taylor County (1881)	EXEMPTION - General	21.7-1
Wis. Trans. Co. v. V. of Williams Bay (1932)	PERS PROP - Where Assessed	21.4-6
Worthington Pump v. City of Cudahy (1931)	BOR - Evidence	21.8-12
Wrase, Timothy and Barbara v. City of Nennah	EXEMPTION – Archaeological Site .	21.7-18
X, Y, Z		
Xerox Corp. v. Wisconsin DOR	PERS PROP - Valuation	21.4-8
Xerox Corp. v. Wisconsin DOR (2007)		
Xerox Corp. v. Wisconsin DOR (2009)	EXEMPTION – General	21.7-28
Zip Sort, v. Wisconsin Department of Revenue (2001)	GENERAL - Manuf	21.9-3

21-14 REVISED 12/10

# **LEGAL**

The statutes form a small, but basic part of the overall legal picture of which the assessor must be aware. Once the legislature has passed a law it becomes the responsibility of the judicial branch of government to interpret the legislative intent. These court interpretations and decisions become as important as the statutes, themselves, in guiding the assessor's decision-making process.

The bulk of this manual discusses what the statutes require and how the Department of Revenue suggests the law should be interpreted and implemented. This section of the manual is intended to be a miniature law library, a resource book where the assessor can easily and quickly review statutory requirements and legal interpretations. The chapter following this one contains a handy reference guide in determining the taxable status of specific property.

The case law in property tax is developed, for the most part, from appeals of Board of Review decisions; first to the circuit court level and finally to the Supreme Court of the State of Wisconsin. Any case which deals with state law and has been decided by the Wisconsin Supreme Court will apply to all areas of the state. Decisions made at the circuit court level and not appealed to the Wisconsin Supreme Court can also be applied to all areas of the state.

When questions of law arise which have no direct applicable court case decisions, the Office of the Attorney General, State of Wisconsin, may write an opinion as to how the law should be interpreted. Previous decisions of the courts are reviewed and the basic concepts of law developed in the past are applied to the present situations. It should be emphasized that these decisions and opinions are based on specific cases or on a specific set of facts. No two cases are exactly alike, and the outcome of any case before the court is based on how well the present set of facts fit the concepts of law the two opposing attorneys develop in their presentations.

The following cases and opinions are either excerpts or summary statements of the concepts of law developed in various decisions. They are meant to provide a partial historical account of relevant assessment cases and opinions to assist assessors in understanding legal concepts, but are in no way meant to be a complete legal reference nor should they be considered superior than cases or opinions contained in other reference sources. While these opinions should help answer some of the questions which may be raised, there will always be legal questions that require the assessor to look to other sources for assistance. The complete case or opinion may be found by looking up the references provided. For example, additional information can be found on the Supreme Court Case: **Bogue v. Lauglin, 149 Wis. 271, 136 NW 606 (1912)**, by looking in Volume 149, page 271 of the *Wisconsin Reports* or Volume 136, page 606 of the *Northwestern Report*. The same procedure is followed for Attorney General Opinions; information on **60 Opinion of the Attorney Ge neral 19** can be found in Volume 60, page 19 of the bound *Opinions of the Attorney General*. These reference books are available for review at the county courthouse.

Once it is determined that there is a legal question, the assessor should gather as much relevant data as possible concerning the question. While the assessor may look to the Volume 1 legal reference for similar cases or contact the Property Tax District Office for direction, the municipal attorney is the person who should be approached first. The municipal attorney is the best judge of whether the question should be further pursued. If the question is pursued further, it is the municipal attorney who will ultimately have to defend the assessor's decision.

While the cases are grouped under general headings, often the concept of law applies to more than one area. For cross-referencing of specific subjects it would be best to refer to the general index.

**NOTE:** The Non-Citation Rule, sec. 809.23(3) Wis. Stats., regarding unpublished legal cases/opinions states the following:

"An unpublished opinion is of no precedential value and for this reason may <u>not be cited in any court of this state</u> as precedent or authority, except to support a claim of res judicata [a thing or matter settled by judgment], collateral estoppel [prior judgement between same parties on different cause of action], or law of the case [final judgment of highest court is final determination of parties' rights]" (emphasis added)(bracketed definitions cited from *Black's Law Dictionary*, 5th ed.).

Only the Supplement to this Manual should contain unpublished cases. Unpublished cases carry only one restriction: they may not be cited in any Wisconsin court unless they meet the above conditions. Unpublished cases can certainly be shared with others for informational purposes with the understanding that they contain no precedential value.

# **ASSESSOR**

The legal opinions and decisions in this section deal primarily with the responsibilities of the individual who holds the office of assessor. Legal questions that concern valuation decisions by the assessor are discussed in later sections

#### LIABILITY

According to s. 70.50l, Stats., an assessor who makes fraudulent valuations shall forfeit to the state not less than \$50 but not more than \$250. An assessment made in good faith cannot be questioned in a court of equity and the assessor, in such case, is not personally liable for errors in the performance of official duties. *Lefferts v. Board of Supervisors of Calumet County, 21 Wis. 688 (1867)* This was a case where the plaintiff alleged that he had been fraudulently overassessed and brought action to restrain the collection of the tax levied and to have the tax declared void. The court said, "We think no considerations of convenience or public policy should counteract or overcome the right of the aggrieved citizen to an injunction, when he rests the application upon the ground of the corrupt and fraudulent conduct of the taxing officers. Errors of judgment in the valuation of the property, when officers are attempting in good faith to discharge their duties, may well be held not to vitiate (invalidate) a tax, although, the effect of such erroneous valuation may be to increase the burdens of a citizen beyond his just proportion.

This doctrine we have frequently recognized. But, we think this rule should not be extended to cover a case where the officers fraudulently make a distinction in the assessment and taxation, with the intention and design of making a party pay more than his just and equal portion of the taxes. We have found no direct authority in support of the proposition that fraud on the part of the officers in assessing and levying taxes, is a good ground for the interference of a court of equity; but, such interference appears to us to be in accordance with sound reason and justice. The absence of authority upon the point may probably be accounted for on the ground that officers have not often been guilty of such misconduct. And, it is hoped that these allegations of fraud in the complaint will be disproved when it comes to a hearing of the case upon the merits.

But it is further contended that these taxing officers, in the discharge of their duties, act judicially, and, therefore, that a court of equity cannot set aside a decision made by them on a subject within their jurisdiction, even when they act corruptly and fraudulently. It is said to be strictly analogous to a case where a judge decides a cause corruptly and from improper motives. But, for such a judicial determination the aggrieved party has his remedy, if it be erroneous, by appeal or writ of error. There are cases which hold that no civil action lies for misconduct or delinquency in the performance of judicial duties however gross . . . but, it is doubtful whether our statute has not changed even that rule in certain cases. . . . we do not think the acts of taxing officers, whose duties are chiefly of a ministerial character, come within the reason of the rule applicable to strictly judicial officers."

- **42 Opinion of Attorney General 126 (1953)** "Generally speaking, an official cannot be removed from office for irregularities in the discharge of official duties during a prior term of office."
- **3 Opinion of Attorney General 737 (1914)** A town assessor is not subject to removal under s. 1059(a), Stats., for having knowingly and willfully undervalued property during a prior term.

# **RECORDS OPEN TO PUBLIC INSPECTION**

Section 19.31, Stats., commonly known as the "open records law", took effect in 1983 and states "it is declared to be the public policy of this state that all persons are entitled to the greatest possible information regarding the affairs of government and the official acts of those officers and employees who represent them... The denial of public access generally is contrary to the public interest, and only in an exceptional case may access be denied". This Statute makes it clear that except in unusual circumstances all records must be open to the public. The following court case lays the groundwork for allowing public access to records.

State ex. rel. Youmans v. Owens, 28 Wis. 2d 672 (1965) Although this case does not deal specifically with assessor records, it does set forth the general guidelines that should be followed in determining what records must be open to the public.

The court held that the public has a right to inspect public documents and records except where such inspection would do harm to the public interest. An example of records to which public access can be denied would be records containing information that has been gathered under a pledge that it would be kept confidential. The court stated that in certain limited cases to allow public access would seriously hamper future government efforts to gather information under a similar pledge. However, the court went on to state "public policy favors the right of inspection of public records and documents, and it is only in the exceptional case that inspection should be denied".

The court also held that if only inspection of a single record or document is sought, and only a portion of the document was gathered under a pledge of confidentiality, that portion of the document could be blocked out before granting inspection.

**Attorney General Letter (February 5, 2004)** to Mr. Grant F. Langley, Milwaukee City Attorney regarding access to manufacturing property reporting forms (MP forms)

Attorney General Peggy Lautenschlager responded in a letter dated February 5, 2004, stating in part:

"I therefore conclude that, pursuant to Wis. Admin. Code § Tax 12.10, the local assessor in the assessment district in which manufacturing property is located may have access to manufacturing personal property self-reporting forms (Form MP) filed with DOR by the manufacturer."

Opinion of the Attorney General (August 12, 1986) Due to the rapid growth in the use of computers in the assessment field, the question has arisen as to what information stored on computer tapes and diskettes should be considered public records. This concerns not only the data stored on the tape and diskette but also copies of the tapes and diskettes. Based on the preceding court case and legal opinions, the data on the tapes and diskettes is clearly a public record, unless gathered under a pledge of confidentiality. Regarding copies of tapes and diskettes, the Attorney General's Opinion stated "Therefore, it is my opinion that any agreement to refuse to provide copies of computer tapes, other than those containing computer programs, would be inconsistent with the state's public records law."

Assessment Technologies of WI, LL C., v. Wire Data, Inc., United State s Court of Appeals for the Seventh Circuit, Case Number 03-2061, November 25, 20 03. The United States Court of Appeals reversed the judgment of the United States Circuit Court with instructions to vacate the injunction and dismiss the copyright claim.

21 1-2 REVISED 12/10

Wire Data wants access to specific property data from three municipalities in southeastern Wisconsin. The municipalities refused to turn over the information claiming they are not allowed to release the information as a condition of their license with Assessment Technologies of WI.

The United States Circuit Court issued a permanent injunction prohibiting Wire Data from attempting to obtain any Market Drive database, digital compilation and derivative work from any person, entity or municipality that uses the copyrighted works identified in the disclosed attachment of users.

In addition to this case, Wire Data has filed suits against Assessment Technology in Wisconsin State courts. The raw data collected by assessors is not covered by Assessment Technologies copyright.

There are four ways for Wire Data to get the property data without infringing on Assessment Technologies copyright. The municipalities can decide the method to select as to applicable trade secret, open-records, and contract laws.

The municipalities can:

- 1) Extract the data and place it in an electronic file.
- 2) Use Microsoft Access to create an electronic file.
- 3) Allow Wire Data programmers to extract the data from their database.
- 4) Give Wire Data a copy of the database to extract the data.

Assessment Technologies of WI, LL C., v. Wire Data, Inc., United States District Court, Eastern District of Wisconsin, Case Number 01-C-789, March 21, 2003. The United States District Court, Eastern District of Wisconsin issued a judgment in a Civil Case for Assessment Technologies of WI, LLC.

Wire Data requested electronic or digital copies of real estate information under Wisconsin's Open Records law. The requests were not honored. Wire Data filed separate legal actions in the state courts against three municipalities seeking the release of the records.

Assessment Technologies (Assessment) did not provide the requested information since they believe it is subject to copyright protection. Assessment brought action to prohibit Wire Data from infringing on their copyright.

The issues of the case were:

- 1) Will providing the information requested by Wire Data infringe on Assessment's copyright?
- 2) Will providing the information requested by Wire Data misappropriate trade secrets from the Assessment?

The court issued a permanent injunction prohibiting Wire Data from:

- Attempting to obtain any Market Drive database, digital compilation and derivative work from any person, entity or municipality that uses the copyrighted works identified in the disclosed attachment of users.
- It's not a violation to attempt to obtain any database, digital compilation or derivative work from others not listed as users.
- Wire Data may continue its state court "open record" actions provided they don't attack the validity or the original existence of the Market Drive copyright.
- Assessment will provide Wire Data with periodic updates to the user list.

WIREdata, Inc. v. Village of Sussex, et al. , Wisconsin Court of Appeals, Appeal Nos. 2005AP14 73, 2006AP174, and 2006AP175, (2007) The court ruled: 1) The Villages contracting out collection and maintenance of their assessment information does not mean they relieve themselves of their responsibilities under the open records laws. The municipalities are the responsible authorities, under Wis. Stat. § 19.36(3), and the private contractors who merely maintain custody of the records are not; 2) Since the Villages and the Appraisers did not raise any objections regarding reasonable limitations as to the records' subject matter and length of time in their initial response, the Court refused to consider them. However, if the Court had considered those objections, it would have found that the information contained in the computer database clearly defined the reach of WIREdata's requests, the programming subcontractor testified that the information could be exported fairly easily and quickly, and that the requests were specific enough as to time and subject matter that the subcontractor was able to offer WIREdata a quote on the costs of responding to the requests; 3) The Villages' failure to promptly respond to WIREdata's requests constituted a denial, authorizing the requester to pursue a mandamus action in order to compel an appropriate response. Also, an offer of compliance with a request that is conditioned on unauthorized fees and terms constitutes a denial of that request; and 4) The open records law itself and the public policy behind the open records law require access to the source material, the material as it is both entered and stored in the database, regardless of its physical form or characteristics. The Villages and Appraisers did not enter the data into or maintain the assessment records in a PDF. WIREdata may request access to the Microsoft database for purposes of examination and copying of the source data, and this request does not require the Villages or their Appraisers to create a new record.

**WIREdata, Inc v. Village of Sussex, et al** ., Wisconsin Supreme Court, Appeal No. 2005AP1473, 2006AP174 and 2006AP175, June 25, 2008.

WIREdata made an open records request to the municipalities for assessment data and was offered the information in paper form. They declined the paper copies and specified that they wanted electronic/digital data. The municipalities referred the request to private contract assessors that they used. Those contract assessors maintained the municipalities' assessment data. The contract assessors denied or delayed response to WIREdata's request, citing access fees and copyright restrictions.

WIREdata then filed a mandamus action against the municipalities alleging that the fees were unreasonable and that they had refused to provide data under the open records law. After federal litigation on the copyright restriction issue, the municipalities subsequently provided WIREdata with PDF files of the data.

After receiving the PDF files, WIREdata made a second request, this time directly to the contract assessors for 'enhanced data' which included very specific data fields to be provided in a very specific format. WIREdata was told by the contractor that a fee would be charged to extract the data in a form that didn't violate the software license agreement. WIREdata claimed the fees were unreasonable and exceeded the cost of providing the data.

With regard to the first record request, the court ruled that 1) The request for mandamus was improperly filed as the municipalities had not yet had an adequate opportunity to respond to the request; 2) the municipalities met their obligation under open records requirements at the point when they supplied WIREdata with PDF files containing the requested information; and 3) WIREdata incurred no fee for the PDF files supplied by the municipalities therefore no violation occurred.

21.1-4 REVISED 12/10

The court went on to state, "In cases where the requests are complex, municipalities should be afforded reasonable latitude in the time frame for their responses so long as the municipality is acting diligently to respond in a timely manner. What constitutes a reasonable time for a response by an authority "depends on the nature of the request, the staff and other resources available to the authority to process the request, the extent of the request, and other related considerations."

With regard to the second request, the court held that the existence of a contract between a municipality and an independent assessment firm does not confer authority to accept open records requests, therefore WIREdata's second request for 'enhanced' electronic records was not properly filed. The court cautioned that municipalities may not use the existence of a contract to avoid open record requests and reminded the parties that the charge-back to requesters for providing data under open records may not exceed the actual cost incurred to provide the information.

# NOTICE OF CHANGED ASSESSMENT

**NOTE:** Section 70.365, Stats., now requires a notice of changed assessment for any change in value from the previous year.

Marina Fontana et al. v. Village of Fontana-on-Geneva Lake, 69 Wis. 2d 736, 233 NW 2d 249 (1975) The taxpayers claimed that they were not given proper notice of an increased assessment as required by s. 70.365, Stats., even though the increase was in excess of \$100.00. The taxpayers were not aware of the increase until receiving their tax bills (after the Board of Review had already adjourned), at which time they brought action against the Village for the recovery of illegal taxes under s. 74.35, Stats. The Village countered these claims by pointing out that according to the case of *Pelican Amusement Co. v. Pelican*, 13 Wis. 2d 585, any objection to the assessment must begin at the Board of Review.

The court found that the Pelican case was decided in 1961 and the later enactment of s. 70.365, Stats., modified the holding in Pelican. The failure of the Village to give the taxpayers the notice of increased assessment, effectively waived the obligation of the taxpayer to proceed under the Board of Review requirements of s. 70.47(7)(a), Stats., as a prerequisite to commencing suit to recover illegal or excessive taxes under s. 74.35. Stats.

James Reese and Kenneth Reese v. City of Pewaukee, 252 Wis.2d 361, 642 N. W.2d 596, 20 02 Wis. App. 67 (2002) The Reeses were not required to proceed before the board of review because one of the "circumstances where an owner is not required to file a §70.47(7), Stats., objection [is] when a town fails to give notice where notice is required under § 70.365, Stats." *Duesterbeck v. Town of Koshkonong*, 2000 WI App 6, ¶19, 232 Wis. 2d 16, 605 N.W.2d 904. That exception is also codified by Wis. Stat. §74.37(4)(a). The question that remains is what, if any, procedures were the Reeses required to follow to bring this claim of excessive assessment.

Section 74.37(2)(b)5, Wis. Stats., states that a claim for excessive assessment must be filed by January 31 of the year in which the tax is due. The procedure designed by the legislature allows for the mailing of tax bills in December and the payment of those taxes by the following January 31. That procedure also contemplates that any objections to assessments will be brought before the board of review or filed with the taxation district by January 31 (the same day that the taxes are due). We must conclude that the legislature found the days between receipt of the tax bill and the due date of the taxes sufficient for notice to the taxpayer of the procedures for appeal of the assessment.

# ASSESSOR HOLDING ANOTHER OFFICE

Otradovec v. City of Green Bay, 118 Wis. 2d. 393 (1984) An individual was employed as a residential appraiser in the City of Green Bay's assessor's office. This individual was also elected to the City of Green Bay Common Council.

The common council approves the terms and conditions of employment for residential appraisers after agreement with a local union. Since election to the common council, this individual has not been a union member and has abstained from negotiating or voting on this specific contract. In addition, the mayor appoints the city assessor, subject to approval by the common council.

The court ruled that these two positions were incompatible. As a member of the common council, the individual had the power to vote on contracts setting the individual's terms of employment. The individual may also vote on approval of the appointment of the city assessor, in whose office the individual must work. These potential conflicts are substantial and establish the incompatibility of the two positions. That the individual could be permitted to abstain from voting in these areas, does not affect the incompatibility of the positions. It is sufficient that substantial conflict might arise that would be detrimental to the public.

Letter from Attorney General (1977) You have requested any informal advice concerning the following question: May the same person be elected to and lawfully hold the office of town chairman and also serve as the appointed paid certified town assessor in the same town?

I am of the opinion that he cannot. My opinion in this regard rests principally on the general rules governing the incompatibility of public offices. These rules are simply summarized, insofar as applicable here, in 58 OAG 247 (1969), as follows:

Public offices may be made incompatible by statute or they may be incompatible according to well-settled principles of common law. In some instances, offices which appear to be incompatible because of a possible conflict of duties or power of one over the other as to appointment, supervision, and pay, may be designated as compatible by statute.

Public policy requires, that an office holder discharge his duties with undivided loyalty, therefore, in general terms, two offices are incompatible if there is conflict of interest or duties, so that the incumbent of one office cannot discharge with fidelity and propriety the duties of both. Incompatibility is not simply a physical impossibility to discharge the duties of both offices at the same time, but is an inconsistency in the functions of the two offices. This might arise, for example, where one office is subordinate to the other, or where a contrariety and antagonism would result in the attempt by one person to discharge faithfully and impartially the duties of both.

In towns where the Board is authorized to fix the number of town assessors and assistants that will be appointed, to fix their salaries, and to fix their term of office as well, the offices of town chairperson and town assessor would clearly be incompatible, since the assessor in such town would, as town chairperson, be voting on such questions as the assessor's own salary and term of office and whether or not tax monies would be expended to provide the assessor with assistant assessors. These duties would present a clear conflict of interest for any person holding both offices.

The provision that all appointive town assessors are subject to removal at any time at the pleasure of the town board emphasizes the subordinate position held by the assessor and the fact that a majority of the members of the Board may dispense with an assessor's services when it feels he or she is not adequately discharging his or her duties as assessor. It cannot be reasonably expected that a town chairman/assessor could discharge such a duty with complete fidelity.

While several statutes would affect the ability of a town chairman to act as town assessor, the principal reason why a town chairman may not simultaneously act as town assessor is because the two offices are incompatible under common law principles.

Opinion of Attorney General 599 (1974) The county assessor or an employee of the county assessor may also hold the office of town supervisor. The electorate or appointing authority has the responsibility to judge on the compatibility of both offices. The county may adopt reasonable regulations concerning outside employment.

Opinion of Attorney General (July 2, 1968) "You have inquired whether the positions of county supervisor and town assessor are compatible so that they may be held by one person at the same time.

I am of the opinion that they are probably compatible. Separate municipalities are involved. There is no specific statutory bar and I am not aware of any conflict of duties which would necessarily bar one person from performing the duties of both positions. . . . In the absence of a specific statutory prohibition or apparent conflict of duties, the question of whether one person should hold both positions is best left to the electors or appointing authorities."

## ASSESSOR AS DE FACTO PUBLIC OFFICER

Karen M. Joyce v. Town of Tainter, Court of Appeals, District III, Case Numbers 99-0324 and 99-1421, (1999) The Court concluded the assessor acted as a de factor public officer, even if the assessor was not appointed correctly.

## ASSESSMENT ROLL

Every municipality must have its own assessment roll listing all real and personal property assessable in the municipality that year.

For real property, the assessor enters on the assessment roll, opposite the name of the person to whom assessed. . . . a correct and pertinent description of the real property assessed. It is important that correct descriptions appear on the roll to ensure that the taxpayer pays only taxes on property actually owned.

For personal property, the assessor must make sure that the property is assessed to the proper person since the lien created by the assessment is not on the property itself, but against the owner or person in charge of the property.

# SIGNATURE ON ROLL

Bass v. Fond du Lac County, 60 Wis. 516 (1884) The court ruled, "The Board of Review and the clerk should see to it that the assessor's affidavit is signed and attached to the roll, for its absence is prima facie evidence of the inequality or injustice of the assessment and shifts the burden of proving it equitable and just to the municipality."

## NAMES ON ROLL

Massing v. Ames 37 Wis. 645 (187 5) If names of the owners were known to the assessor and omitted, the assessment is invalid, but the assessor is not chargeable with notice of record title, and if an honest mistake is made the assessment is not void.

#### **DESCRIPTIONS**

**21 Opinion of Attorney General 92 (1932)** Section 70.86, Stats., permits the governing body of any city to adopt a simplified system of describing real property in either the assessment roll and/or the tax roll. But a system whereby only numbers are entered as descriptions in the rolls is of doubtful validity and compliance with s. 70.86, Stats.

Austin v. Holt, 32 Wis. 478 (1873) The description in the tax deed must be accurate enough to convey to the purchaser the precise land which has been bought and no other, and must be sufficiently clear and certain for all purposes of identification, both in support of the tax title and in order that it may not injuriously mislead parties interested in the land; if it fails in this it is void and passes no title.

Mendota Club v. Anderson, 101 Wis. 479 (18 99) It has been held in some cases that if the description in a tax deed is not certain and complete in itself, the deed is void and cannot be aided by extrinsic evidence. The rule more generally adopted is that such evidence is not admissible to supply defects of uncertainties apparent on the face of the deed or to explain a patent ambiguity.

**Talley v. Schlatitz, 180 Mo. 231** A mere clerical error in a tax deed may be corrected by the proper officer; but not so a defect of substance. In the latter case the proper remedy is to procure the issuance of a new deed; but it must be observed that this remedy cannot be employed to cure a fatal defect in the anterior proceedings. For correcting an incomplete, indefinite or incorrect real estate description see Wis. Stats. Sec. 75.145.

Mitchell v. Pillsbury, 5 Wis. 407 (1856) A variance between the description in the roll and in the deed is immaterial if the land be adequately described in each, although in different language.

- **N. Boyington Co. v. Southwick, 120 Wis. 184 (19 04)** Describing land in the assessment roll as being in the "original plat" instead of S.E. & O.'s plat, as the fact was, is held not to have been such an error as would void the tax proceedings, where the evidence showed that such plat was the first plat of the city, and was commonly referred to as the original plat in conveyances and former assessments, and that such facts were known to the owner when the tax proceedings were held.
- **Brody v. Long, 13 Wis. 2d 288 (1961)** A tax deed is an independent source of title and it is unnecessary to go further back than the assessment which gave rise to the tax sale certificate upon which tax deeds are issued. This same case also said that in construing a tax deed, no part of the description is to be rejected as surplusage.
- **Prentice v. Brewer, 17 Wis. 635 (1 863)** The "south half" of a quarter section would ordinarily be construed to refer to the government survey, but it may be shown by extrinsic evidence that the parties intended one-half of the area of the quarter. If the description were expressed "according to the government survey" the idea of quantity would be excluded and extrinsic evidence inadmissible.
- **38 Opinion of Attorney General 600 (1949)** Errors in descriptions in the tax roll which do not affect the substantive justice of the tax shall not affect the validity of such tax or assessment. Such errors may be corrected (under ss. 74.55 and 74.456, Stats.) by action brought in circuit court or by an affidavit, correctly describing the lands by the assessor and filed with the treasurer. As an alternative, s. 75.25, Stats., permits the county Board to cancel the certificate of sale and charge back the tax to the municipality.
- **Delorme v. Ferk, 24 Wis. 201 (1 869)** A description in a tax deed as "lot 14, block 19, to the Village of Theresa" is sufficient.
- **Dolan v. Trelevan, 31 Wi s. 147 (1872)** An exception of fifteen acres in the northeast corner of a forty-acre tract is construed to be in a square form.
- **Johnson v. Ashland Lumber Co., 52 Wis. 45 8, 9 NW 464 (1881)** A tax deed of "lot 3, and northeast quarter of the northwest quarter, less 7 acres, of section 5," was held void for uncertainty of description.
- Morse v. Stockman, 73 Wis. 89, 40 N.W. 679 (1888) A quitclaim deed describing land as the southeast corner of the southeast fractional part of the north half, etc. without further description as to dimensions, quantity or location is void for uncertainty.
- Orton v. Noonan, 23 Wis. 102 (1868) Necessary words will not be supplied by intendment, nor will any part of the description be rejected as surplusage in construing the description of land in a tax deed.
- Hobe v. Rudd, 165 Wis. 152 (19 17) Where a tax deed purported to convey an undivided one-half of certain land and it appeared that the grantee owned the other undivided one-half and paid the taxes thereon, the description was held sufficient as to the undivided half on which taxes had not been paid.
- Murphy v. Hall, 68 Wis. 202 (1887) A description in tax certificates as "part 4 of lot 4 of section 20," in a designated town and range, without referring to said tract or to any book or map made in pursuance thereof, or to any record, plat, or description, is so uncertain as to be fatally defective.
- Curtis v. Board of Supervisors of Brown County, 22 Wis. 167 (1867) Parol evidence is not admissible to aid or correct an imperfect description. A description of lots in "Arndt's Addition," where there are no such lots therein, is void. The word "second" cannot be supplied.

Whitney v. Gunderson, 31 Wis. 359 (1872); Whitney v. Morrow, 36 Wis. 438 (1874) A description of land in a tax deed as the north third of the north half of the "vacant strip", the designation by which it had been commonly known, assessed, etc., is valid.

**Jenkins v. Sharpf, 27 Wis. 472 (1871)** A description of the north twenty feet of a certain lot, held to describe a strip twenty feet wide off the northerly side thereof, of equal width throughout, though the boundary lines of the lot deflected twenty-five degrees from east to west lines, would be sufficient.

**Atwater and Moore v. Schneck, 9 Wis. 160 (1859)** Land described in a contract as being in a certain section, town and range east, but not mentioning any county or state was not held void for uncertainty where both vendor and vendee resided in the state, and one party offered to identify the land by witnesses.

Simmons v. Johnson, 1 4 Wis. 523 (1861); City of Janesville v. Markoe, 18 Wis. 350 (18 64) A description of lots by their numbers as designated on the recorded plat of a village is sufficient, although the plat referred to was not acknowledged nor entitled to record. The plat had been recorded.

#### **CORRECTION OF ERRORS**

IBM Credit Corporation (ICC) v. Village of Allouez, Paul M. Quigley, Assessor of the Village of Allouez, Village Board of Allouez and Village of Allouez Board of Review, Wisconsin Supreme Court, 188 Wis. 2d 143 (1994), Docket No. 93-1012, December 6, 1994.

Appeal from the Wisconsin Court of Appeals: Reversed and remanded. If a personal property tax is erroneously paid on tax-exempt property, and the taxpayer discovers the error after the date that the tax was due, is the taxpayer entitled to a refund under sec. 70.43, Stats., which provides for correction of a "palpable error," including taxation of exempt property?

In order to recover unlawful taxes under sec. 74.35(5)(a), Wis. Stats., a taxpayer must file a claim by January 31 of the year in which the taxes are payable. In this case, the taxpayer did not discover the error until after the January 31 deadline. No claim was filed under sec. 74.35, Wis. Stats., instead, the taxpayer filed a claim under sec. 70.43, Wis. Stats.

Under sec. 70.43(2), Wis. Stats., if an assessor discovers a "palpable error" in the assessment of personal property, it must be corrected. Section 70.43(1)(c) defines "palpable error" to include "an assessment of property that was exempt by law from taxation at the time fixed by law for making the assessment." The assessment of exempt property in this case is considered "palpable error."

The Village argued it may keep the \$214,046 in taxes because sec. 70.43, Wis. Stats., provides a procedure for the Village to follow, but does not provide the taxpayer with either a substantive right or a procedure to recover unlawful taxes. The Court, however, disagreed and held that sec. 70.43, Stats., provides the taxpayer with both a substantive right or and a procedure to recover unlawful taxes.

Sec. 70.43, Wis. Stats., was repealed and recreated in a clear response to the decision in *State ex rel*. *Fountain v. City of Green Bay, 105 Wis.2d 741 (Ct. App. 1981)*. In *Fountain* the court ruled that sec. 70.43, Wis. Stats., did not authorize an assessor to recapture or refund erroneously assessed taxes by increasing or decreasing the following year's property tax. In *Fountain*, the court opined that the statute simply provided an administrative procedure for correcting the present year's tax roll. The effect of the amendment of Sec. 70.43, Wis. Stats., as shown by its language and legislative history, was to overturn the decision in *Fountain*.

The legislature clearly intended that any correction noted on the previous year's assessment roll would result in the collection of additional taxes or a refund. The court held that this section provides the taxpayer with a substantive right and a procedure to recover unlawful taxes. According to the court, to hold otherwise would render the refund language of the statute useless. It would be an absurd result to limit the taxpayer to sec. 74.35, Wis. Stats., as the sole refund provision.

This interpretation would allow the taxing body greater discretion and time under sec. 70.43(3) to recover or refund taxes caused by palpable error whereas taxpayers would be strictly limited to compliance with the January 31 deadline. This result is absurd, unfair and clearly not intended by the legislature. The interpretation advanced by the Village would frustrate the general purpose of the taxing statutes which seek to ensure that taxing bodies collect the correct amount of tax and no more or no less. Sec. 74.35, Wis. Stats., is not the exclusive method for recovering unlawful taxes. The Court instructed the board to recognize that section 70.43, Wis. Stats., provides the taxpayer with an alternative remedy for recovering unlawful taxes.

State ex rel. Fountain v. City of Green Bay, 105 Wis. 2d 699, 314 N.W. 2d 904 (Court of Appeals 1981) The court held that while s. 70.43, Stats., provided for the assessor to correct the preceding year's assessment roll for an error in making the assessment, this statute contained no provision to recapture the taxes not collected as a result of this error.

NOTE: Section 70.43, Stats., was repealed and recreated to allow the municipality to collect or refund the taxes caused by a "palpable error." "Palpable error" is defined in the new statute.

21 2-4 REVISED 12/10

## REAL PROPERTY

## LEGAL DEFINITIONS OF PROPERTY FOR ASSESSMENT PURPOSES

Section 70.01, Stats., provides that, "Taxes shall be levied, under this chapter, upon all general property in this state except such as is exempted therefrom. . . ." Real and personal property, as the words are used in this manual are clearly defined by the statutes. As they are defined, they are controlling in all assessments made by the local assessor.

**49 Opinion of Attorney General 93 (1960)** The assessment of property as of the close of May 1 (now January 1) is not affected by May 1 occurring on a Sunday. The May 1 date is a reference point of time to which the value of a property is fixed. It is not a limitation on when the assessor has to do or be done with the assessments.

**28 Opinion of Attorney General 523 (1939)** No change in ownership of a property that occurs after May 1 (now January 1) will affect the taxability of the property for that year.

# **REAL PROPERTY DEFINED**

Section 70.03, Stats., defines real property, "The terms 'real property', 'estate', and 'land', when used in Chs. 70 to 79, shall include not only the land itself but all buildings and improvements thereon, and all fixtures and rights and privileges appertaining thereto."

# REAL PROPERTY LEGAL REFERENCE

Court cases and legal opinions concerning real property deal primarily with listing and valuation. The problem of listing (ownership and location) is much easier to solve when dealing with real property rather than personal property. The valuation problem centers on the statutory requirement of determining market value.

## RECOMMENDED CLASSIFICATION OF ITEMS AS REAL ESTATE

# Land:

Land and natural (not man-made) improvements

#### **Improvements:**

Buildings
Curbs and gutter
Electrical wiring and fixtures
Elevators and conveyor systems
Fences
Heating, ventilating and air conditioning system
Leasehold improvements (not removable)

Paving
Plumbing
Railroad sidings
Septic systems
Shelving, racks, bins (not portable)
Wells

All machinery and equipment installed by the fee owner under the Wisconsin Law of Fixtures should be assessed as real estate.

Satellite dishes, small metal sheds, and above-ground swimming pools that are not attached to the real estate and can be removed without damage to the item or to the real estate are not improvements and are not assessable as real estate.

## **OMITTED PROPERTY**

According to s. 70.44, Stats., property omitted from the previous two year's assessment may be added to the present year's roll. This applies to property completely missed or property which was exempted incorrectly. This does not permit an assessor to increase the assessed value due to an error in valuation of property that was previously assessed. Any property discovered to have been omitted for 2010 after the Board of Review has adjourned, will be assessed and taxed in 2011 as "omitted for 2010".

#### Land:

If the assessor places a value for the land on the assessment roll, the assessor cannot assess the property for any omitted land. This is true whether or not the assessor has the correct legal description. For example, assume that the legal description includes 40 acres but the assessor only values 38 acres. The assessor cannot assess the 2 acres as omitted property. Similarly, assume that the legal description includes only 38 acres and the assessor discovers that the legal description is incorrect and should include 40 acres. Then the assessor cannot assess the 2 acres as omitted property.

#### **Improvements:**

If the assessor places a value for improvements on the assessment roll, the assessor cannot assess the property for any omitted improvements. For example, assume that the assessor places a value on the improvements that includes only the value of the house. Later the assessor discovers that the value of a garage was missed. Since the assessor has placed a value on the improvements, the assessor cannot add the value of the garage as omitted property. To assess omitted improvement value, there must be no value for the improvements on the assessment roll. In addition, the assessor would not be able to assess this garage under Correction of Errors.

**24 Opinion of Attorney General 541 (1935)** Lands omitted from assessment by a town on the mistaken theory that the land was owned by the federal government and, therefore, exempt, could be assessed by the town as omitted property the next year.

**20 Opinion of Attorney General 771 (1931)** Land that was omitted from assessment by the city because of a circuit court decision detaching such land from the city, when this decision was later reversed by the Supreme Court, could be assessed by the city as omitted property the next year.

**Bogue v. Laughlin 1 49 Wis. 271, 136 NW 60 6 (1912)** It was held that property omitted from assessment during an individual's lifetime could be assessed to the individual's heirs.

25 Opinion of Attorney General 145 (1936) Taxable lands upon which the tax had been imposed in previous years but which inadvertently were omitted from the 1934 tax roll should have been placed upon the subsequent assessment roll for the 1934 taxes. The assessment when made created a lien for the 1934 taxes which was attached as of August, 1934, to land acquired by the United States of America in April, 1935. The federal government's sovereignty could not be extended so as to destroy the state's right to collect a lawfully levied tax which was justly due and owing.

18 Opinion of Attorney General 193 (1929) Lands owned by the state are exempt from taxation except land which the state is selling on land contract. Failure to pay any interest, principal or tax on such contracted land, voids the contract with land becoming state land and, therefore, exempt from taxation.

ABKA Limited Ptns. & Abbey Harb or Condo Assoc. v. Wisconsin Dept of Natural Resources, 648 N. W. 2d 854, 2002 WI App. 106, (2002) The Supreme Court found the following on each of the three issues: 1) The court stated that the filing of an objection to a permit doesn't limit the agency's jurisdiction protecting the rights of the public as required by statute. 2) The Court ruled that the DNR does have jurisdiction to regulate ABKA' s conversion of its marina to a condominium form of ownership. However, the court also concluded that the Administrative Law Judge erred in applying secs. 703.02(15) and 30.133, Wis. Stats., to ABKA's condominium project. The court concluded that the attempted conversion of the marina to a condominium was a conveyance of riparian rights in violation of sec.30.133, Wis. Stats. 3) Lastly the court stated that sec. 703.02(15) of the Wisconsin condominium statutes require a "unit" to be intended for independent use. The court stated "Wisconsin's definition of a unit reveals no legislative intent to permit a boat slip to be conveyed as a condominium unit. Considering this, and applying the rules and principles from the condominium statutes, we determine that four-by-fiveby-six inch lock boxes are not intended for any type of independent use. Rather, they are phantom units that to not meet the statutory definition. Because there are no valid units, there is not a valid condominium conveyance of real property.

The court noted the following about the current condominium statutes. "We note that residential condominium units that provide for the use of boat slips are readily distinguishable from ABKA's lock boxes. Residential units are intended for independent use. Their true purpose, living space for human beings, may readily and accurately be stated in the condominium declaration. Such units would comply with the statutory definition of a unit, and would allow for a valid condominium conveyance, that would create common interest ownership in riparian property. Therefore residential units that provide for the use of a boat slip would not contravene statute 30.113."

## WHERE ASSESSED

Section 70.12, Stats., describes where real property is to be assessed. "All real property not expressly exempt from taxation shall be entered upon the assessment roll in the assessment district where it lies."

Wadleigh v. Marathon County Bank, 58 Wis. 546, 17 NW 314 (18 83) When a town assesses for taxation, as part of such town, lands that were not at the time, and never had been a part of or under its jurisdiction, a tax deed for the taxes is void.

Union Falls Power Co. v. Marinette Co., 238 Wis. 134, 298 NW 598 (1941) There is no question that the flowage right appertains not to the land flowed, but to the land upon which the dam is constructed and should be assessed against the land to which it is appurtenant. An easement cannot apply to both the dominant and servient estate. It therefore does not pass upon the transfer of the servient estate.

## TO WHOM ASSESSED

Real property shall be assessed in the name of the owner, if known by the assessor, otherwise to the occupant thereof, if ascertainable, and otherwise without any name. When the real estate taxes are levied they become a lien upon the property against which they are assessed, superior to all other liens. The courts have interpreted at least two types of ownership. One is the owner of the legal title and the other is commonly referred to as the beneficial or equitable owner. It has been determined that the assessment should be placed against the beneficial owner. Beneficial ownership usually depends on: (1) possession, (2) benefits gained by the possessor of the property, and (3) control of the use or responsibility in case of loss of the property. When it is not physically possible to divide and assess the ownerships separately as real estate, they should be assessed together to the legal title holder of the land. This is especially true in the case of standing timber not owned by the landowner or buildings on leased lands that are assessed as real estate.

Ritchie v. City of Green Bay 215 W is. 433, 254 NW 113 (1934) The court held that a vendee in possession under a land contract was the beneficial owner of the real property. The legal title was in the vendor, the equitable title was in the vendee and possession was in the vendee. The court did not consider itself bound by the legal title owner, but upon the consideration as to who was the owner "for all practical purposes."

The Saddle Ridge Corp. v Board of Review for Town of Pacific, Wisconsin Court of Appeals, District IV, No. 2007AP2886, August 27, 2009

Saddle Ridge had rights to develop 41 condominium units which had not yet been built. The town assessed the declared, unbuilt units to Saddle Ridge as the beneficial owner. Saddle Ridge contended that the undeveloped units are common area until such time as a unit is built. They pointed to the condominium documents which designated all common area to be under the ownership of unit owners, each unit owner having an undivided interest in the common areas. Saddle Ridge concluded that since they didn't own any units, they did not own any of the common area. The circuit court sided with the town.

The appeals court reversed the circuit court decision, ruling that the beneficial ownership test was not relevant due to the Condominium Ownership Act, Chapter 703 Wisconsin Statutes, which specifically addressed ownership of units and common area. The appellate court ruled that Chapter 703, and the condominium documents of the project, carried greater weight than the concept of beneficial ownership.

One appellate judge wrote a lengthy dissenting opinion, stating that the interpretation given by the appeals court produces a nonsensical result wherein developers of a condominium project could avoid paying property taxes for years until a unit was built. He wrote that the term 'unit' applies to those units declared, whether built or unbuilt. The court determined that the decision would not be published.

**PENDING**. The town of Pacific appealed to the Supreme Court to render judgment on the following issues: 1) who is assessable for the fair market value of declared but unbuilt condominium units; 2) Is the property in condominiums assessable to its beneficial owner, just as all other real property is assessable to its beneficial owner; and 3) is the condominium developer the beneficial owner of the declared but unbuilt units that will be built on undeveloped land? Oral arguments will be heard in 2010.

N. Boyington Co. v Southwick 120 Wis. 184, 97 NW 903(1904) The failure of an assessor to assess real estate in the name of the true owner was insufficient to render the assessment void, when the circumstances indicated that the assessor had readily believed that the party assessed was the owner.

Schmidt v. Town of Almon, 181 Wis. 244, 194 NW 168 (1923) Where one person owned the land and another the timber standing thereon, both the land and the standing timber were to be assessed against the owner of the land. The timber is to be considered an element that added value to the land.

## **VALUATION**

Although tax statutes are strictly construed against the taxing authority, the courts have allowed some departures from strict interpretation. The courts realize that it may not be physically possible to actually view all property as stated in s. 70.32, Stats. The assessor has to take into account all factors affecting the value of property in making an equitable assessment. While this assessment should be at full market value, it has been held that an assessment may be a fraction of the market value, as long as the same percentage of market value is used for all classes of real estate as well as all items of personal property.

Waste Management v. Kenosha County Review Board, 184 Wis. 2d 541 (Wisconsin Supreme Court 1994) The issue in this case involving the tax assessment of a landfill is whether the assessor's use of the income approach required that "business value" be determined and then subtracted from the assessment. Because there was substantial evidence that the business value of the landfill was appended to the property, and not independent of it, the assessment was proper, the Court of Appeals affirmed. The Wisconsin Supreme Court agreed by adding that "such appended value is 'inextricable intertwined' with the land and is transferred to the new owner upon a sale of the land."

Waste Management argued that the Board of Review violated the law by failing to deduct business value. They cited sec. 70.32(1), Stats., which requires assessors to consider all factors that, according to professionally acceptable appraisal practices, affect the value of the property to be assessed including information in the Wisconsin Property Assessment Manual which, according to Waste management, requires assessors to exclude values of assets other than real property when using the income approach. The Court of Appeals said, "While it is true that the Manual cautions assessors to be 'careful to make sure that only the real estate is being valued and not the quality of management and goodwill,' that statement must be read in the proper context." The Wisconsin Supreme Court determined that this section of the Manual (chap. 9) "cites the income approach as an appropriate method of valuing a number of different properties, including commercial structures, apartment buildings, hotels, and golf courses."

The Manual did not dictate a certain procedure for cases where the income capacity is found to be interrelated with the land. The Manual directs assessors to other texts and treatises when the Manual's examples do not accurately fit certain specific commercial properties. The assessor followed the advice of those texts which the Manual does not prohibit, but recommends.

Allright Properties, Inc. v City of Milwaukee, Wisconsin Court of Appeals, District 1, Appeal No 2008AP510, March 10, 2009

Allright owned a paved parking lot near the airport which had 1450 marked spaces. The area was fenced, had a ticket booth, and a 1420 square foot building containing an office and warehouse/garage. The assessed value for Allright's parking facility was greater than that of some nearby airport hotels. Allright appealed to Circuit Court.

Two issues emerged: whether the assessor erred by utilizing the income approach to value the property when it should have used the tier 1 sales comparison method, and, whether the assessor violated the constitution's uniformity clause by assessing Allright's property at a value considerably more per square foot than was applied to other commercial properties along the same street. The value issue was complicated by the sale of the Allright property, after filing the appeal, for a value higher than the city's assessment.

The trial court ruled in favor of Allright on the basis that comparable sales must be used, if available. The appellate court reversed the circuit court's decision because Allright's appraiser admitted that recent sales of comparable parking lots were not available. His method of applying the comparable sales approach was to choose sales of vacant land in the area and then utilizing the cost approach to value the buildings and improvements. Allright's appraiser developed a second value using the income approach. This value was also deemed flawed because the appraiser developed value based on what an owner of real estate elsewhere in the city would charge to rent the property to a parking lot operator, then capitalized the income stream.

The appellate court ruled that the city had correctly followed the *Wisconsin Property Assessment Manual* in developing a value using the income approach and considering income that appertained to the land. The city assessor's conclusion that "since most investors purchase commercial property for its income producing potential, the income approach is given the most weight" was correct. The Court also concluded, "When business value is transferable with the underlying real estate, the business value is appended to the real estate rather than attributable to the personal skill and expertise of the owner." Operation of the parking lot is a transferable value that is **inextricably intertwined with the land**, buildings, and improvements thereon.

The court also ruled that case law establishes taxpayers cannot succeed on a uniformity claim by 'selectively picking a few low comparison assessments'. The Court stated, "Uniformity requires that the evaluation and the rate of assessment of all properties be uniform" and referred to **Algoma Housing** where that court determined that "the method of evaluation and the process of assessment, not the dollar amount involved, is where the uniformity requirement is directed".

Flood v. Village of Lomira, Board of Review, 153 Wis. 2d 428 (Wisconsin Supreme Court 1990) The Wisconsin Supreme Court affirmed the Court of Appeals by saying "When a seller finances the purchase of real property, sec. 70.32(1) requires the Board of Review to consider whether the financing terms between seller and buyer affected the price of the real property in determining market value. We also hold that sec. 70.32(1) proscribes [prohibits] assessing real property in excess of market value."

Although both parties agreed the sale was an arm's-length transaction, sec. 70.32(1) also states the sale must be "under normal conditions." The Wisconsin Property Assessment Manual concludes that assessors should use a "cash equivalency adjustment" to ensure that the purchase price is an arm's-length transaction when seller financing reflects the market value of the real property in the same way that the sale price in an arm's-length transaction not involving unique financing arrangements between the seller and buyer reflects market value.

The Wisconsin Supreme Court said that using the "cash equivalency adjustment" does not violate the requirement of the Wisconsin Constitution that taxation shall be uniform and the adjustment is applicable whether the analysis is of the market value of comparable property or the market value of the taxpayer's property.

In determining the additional six percent assessment of the property's market value made by the assessor to reflect the equalized value of the property established by the Department of Revenue pursuant to sec. 70.57, the Wisconsin Supreme Court referred to the Court of Appeals ruling in *State ex rel. Kesselman v. Sturtevant, 133 Wis. 2d 122, 132* as follows: "We [the Court of Appeals] are aware of no authority in the statutes or the assessment manual for use of equalized value by a local assessor in estimating fair market

value of a particular parcel for property tax assessment purposes. The [assessment] Manual, in fact, stresses [that] the equalization is concerned with equity between municipalities, while the local assessor's concern is properly with equity among individual property assessments. The assessor is required to assess property based on fair market value."

**Krukowski v Village of Greendale, Wisconsin**, Board of Review, Wisconsin Court of Appeals, District I Appeal No. 2007AP330, November 14, 2007.

There were two issues: 1) whether the Board of Review was arbitrary in dismissing the square footage measurements of the property owner's appraiser in favor of the square footage based on measurements taken by the assessor's office, and 2) whether the assessor was in error by failing to adjust the comparable sales for age, condition, and differences in property amenities, namely an inground swimming pool and an outdoor Jacuzzi

The court held that the Board was not remiss in upholding the measurements of the assessor in the absence of clear and compelling evidence to the contrary and that the Board had not acted arbitrarily but had, in fact, heard extensive testimony as to the calculation of gross living area. The court also held that comparable sales used by the assessor were similar in age and condition to the property in question and therefore did not require an adjustment for these variables. The Krukowski's demand for a lowered assessment due to obsolescence and depreciation was denied as these factors are irrelevant to the sales comparison method of valuation.

Mirosalv Anic et al v. Board of Review of the To wn of Wilson, Wisconsin Court of Appeals, District II, Appeal No 2007AP761, April 2, 2008. Assessor examined sales of waterfront property and determined that the two factors affecting value of the land were the waterfront footage and the quality of the beach. Plaintiff claimed this was too formulaic because it neglected to consider excess frontage and excess acreage. The court ruled that the assessor had adequate comparable sales data to show that excess frontage and acreage did not affect value on waterfront properties in this area, and that the assessor was correct in limiting assessment criteria to only those factors shown by comparable sales to have a direct affect value.

City of West Bend v. Continental IV Fund Limited Partnership and Board of Review of the City of West Bend, Wisconsin Court of Appeals, 193 Wis.2d 481 (Ct.App.1995), District II, Docket No. 94-1913, April 12, 1995.

Appeal from Wisconsin Circuit Court: Affirmed. Should all interests or only the owner's interest in real estate be assessed?

The Manual does not control the assessment. Rather, the assessment is first controlled by the common law as set forth in the language of sec. 70.32(1), Wis. Stats., and the decisions in Darcel, Inc. v. City of Manitowoc Bd. of Review, 137 Wis. 2d 623 (1987), and in Metropolitan Holding Co. v. Board of Review, 173 Wis.2d 626 (1993).

In *Darcel*, the issue before the Wisconsin Supreme Court was whether an assessment was properly based on market rental income when there was a recent arm's length sale of the property to use as evidence of value. Also, in *Darcel*, the Court held that the sale of the subject was the best evidence and that an encumbrance, such as a long-term lease, would subject all potential buyers to the same decreased use or rent and should be considered as lowering the full market value of the property.

The Board did not err in reducing the tax assessment of Continental to \$1,722,000 because this reflects what would be received in a sale of the property based upon the income generated by the lease.

The Court stated that where property is encumbered by a bundle of rights, we must appraise or assess the property at its value using the current value of those bundle of rights. In this case, we cannot speculate as to what the lease rights might bring on the market, but we must accept what the lease is being paid right now under the negotiated lease terms.

The leasehold interests were properly considered as an encumbrance on the property and were not exempted from assessment despite the City's argument that leasehold interests were exempt from assessment under this approach. The language of sec. 70.32(1), Wis. Stats. is clear and unambiguous and that the *Darcel* decision was not overruled by the amendment to sec. 70.32(1), Wis. Stats.

The City argued that the decision in *Darcel* was reversed by the subsequent amendment of sec. 70.32(1), Wis. Stats. According to the City, the amended law provides that an arm's-length sale of property is not to be considered unless it conforms to recent sales of comparable property and therefore an arm's-length sale is not necessarily the best information to determine value. The Court of Appeals concluded that the subsequent legislation did not repeal Darcel.

The Court affirmed the Board of Review's reduction in assessed value and held that the actual value of the property was what would be obtained at an arm's-length sale based on the current value of the leases. A petition for review to the Wisconsin Supreme Court was denied on August 20, 1995.

Paradise Place Associat es Limited Partnership, a Wisconsin Limited Partnership, c/o Capital Associates v. City of West Bend, Wisconsin Circuit Court, Washington County, Docket No. 94-CV-236, May 23, 1995. Appeal from Board of Review: Affirmed. The issue in this case is whether or not the assessor considered alternate and appropriate methods of assessment when assessing a federally subsidized property.

The City did not have a valid argument when they said that total cost of the property results in the equivalency of a sale. In other words, the City argued that since the plaintiff bought the land and built on it, the total cost was the same as the sale.

The case did not require the conclusion argued by the plaintiff when they stated that the Metropolitan Holding case required the use of the income method in assessing subsidized housing. (Metropolitan Holding vs. Milwaukee Review Board, 173 Wis. 2d 626,495 N.W. 2d 314 (1993)). In that case, both the assessor and Metropolitan Holding used the income method and the argument was whether to use actual income, as Metropolitan Holding asserted, or the estimated market rents which the assessor used. In this case, the issue is whether the income method should be used instead of the cost method.

Case law is clear that the restrictions placed upon subsidized housing must be considered by the assessor in setting the value. The assessor considered both the cost and income methods. The Court held that the Board of Review acted according to law. It considered the information presented including both the cost and income approaches and concluded that the assessor's use of the cost approach was appropriate.

Mineral Point Valley Li mited Partnership vs. City of Mineral Point Board of Revie w, Court of Appeals District IV, Appeal Num ber 03-1857, July 15, 2004 The Court upheld the judgement rendered by the Second District Court of Appeals in the 2002 Bloomer Housing decision (WL 2016430). Specifically, that the stated contract mortgage (Market) interest rate must be used in the capitalization of income when valuing 515 subsidized housing.

What is the proper interest rate to use in the capitalization of income when valuing a 515 subsidized housing?

The parties agree that the income approach is the most appropriate method to value the property. The assessor for the City of Mineral Point developed his opinion of value for the 515 subsidized housing project using the band of investment method to set the capitalization rate. In the development of the rate he used the subsidized rate of 1% for the mortgage rate in the band of investment rate formula. The property owner felt that the actual contract rate of 8.75% should be used because of the long-term contractual rent restrictions the property is subject to under the FMHA rental assistance agreement.

The court found that this property was subject to the same rent restrictions as those in the Bloomer case. As such, the court turned to the decision in the *City of Bloomer* for guidance on which mortgage rate fairly reflects the unique nature of federally subsidized housing. The court in the Bloomer case found,

"...the beneficiaries of the subsidy, according to the manual, are the tenants. Nonetheless, the subsidy affects the property's value. Any potential buyer would reasonably consider the subsidy's value when determining the appropriate price. The subsidy, however, is not determinative. It must be weighed with all the other factors."

We conclude that if the market rate was proper in the *City of Bloomer*, the use of a subsidized interest rate here cannot be. Thus, the board of review did not act according to the law when it accepted an assessment using the subsidized rate. Based on the *City of Bloomer*, we conclude that a capitalization rate based on a subsidized interest rate in impermissible, and that a market rate must be used together with "all the other factors influencing value," to produce the fair value of the partnership's real estate.

Bloomer Housing Limited Partnership v. City of Bloomer, 2002 WL 2016430 Wis. App. 2002 . The Court of Appeals—noting §74.37(3)(d)—stated that new evidence is appropriate and that the court can enter a judgment if it is in the best interest of the parties. The court considered the City's issues and determined the income approach was the proper method. The court reviewed the differing positions about which mortgage rate was appropriate and sided with Bloomer Housing.

The Appellate Court used the reasoning in the *Metropolitan Holding Co. v. Milwaukee* case when deciding on the mortgage rate. The *Metropolitan* case stated, "By not considering actual income and expenses, the court said, the assessor 'essentially pretended' the property was not hindered by the rent restrictions." The Appellate Court in the Bloomer case refers to the Circuit Court and quotes, "Specifically, the court agreed with Bloomer Housing that the City's assessment 'essentially pretended' the property was not hindered by the governmental restrictions."

The Appellate case states, "The City, however, also relies on *Metropolitan*, arguing its requirement that assessors use actual income and expenses when valuing subsidized housing means the actual mortgage rate of 1% must be used in calculating the capitalization rate. It argues Bloomer Housing's suggested valuation uses actual figures on the income side of the equation, but then unfairly uses an artificially inflated figure on the other. Thus, the City suggests the trial court erred as a matter of law by not taking the interest subsidy into account."

In response, the Court of Appeals stated "we do not agree with the City's interpretation of *Metropolitan*." As we understand it, *Metropolitan* only addresses the income half of the income approach equation. It does not address the capitalization rate half and we do not read the case as requiring the use of the subsidized mortgage rate. The assessor's responsibility is to determine the "full value" of the property in accordance with the manual. The 1999 manual required assessors to consider the mortgage terms and conditions, the rents, expenses, and expected yield rate. The assessor's job is to examine all these factors

and determine how they affect the value of the property. In this case, these factors are all subject to various governmental restrictions. By establishing the capitalization rate based on the 1% "actual" mortgage rate, the court determined the City's assessment failed to accurately account for these restrictions.

The City also argues the 1% rate is appropriate because the interest subsidy flows to the property, not the tenants. The Circuit Court determined the subsidy flows to the tenants in the form of reduced rents. Although the witnesses offered conflicting testimony on the subsidy's beneficiary, the Court of Appeals determined the Circuit Court's finding is consistent with the assessment manual. In its description of sec. 515 housing the manual says, "After construction of the project, FmHA may provide a limited distribution owner with mortgage interest subsidies. Tenants receive lower rents as a benefit." The beneficiaries of the subsidy, according to the manual are the tenants. Nonetheless, the subsidy affects the property's value. Any potential buyer would reasonably consider the subsidy's value when determining the appropriate price. The subsidy, however, is not determinative. It must be weighed with all the other factors influencing value. Our examination of the record suggests this is exactly what the Circuit Court did. The Circuit Court properly determined that the City failed to consider the effects of all the other restrictions on the property's value when it assessed Bloomer Housings' North Lakeview Apartments.

**S.C. Johnson & Sons, Inc. v. Wisco nsin Department of Rev enue**, Circuit Court, Branch II, Dane County, Docket No. 95-CV-338, October 16, 1995. Appeal from the Wisconsin Tax Appeal Commission: Affirmed. Should certain property of the Petitioner (property known as "Armstrong Park") that includes recreational facilities be considered "manufacturing property" within the meaning of secs. 70.995(1) and (2), Wis. Stats.?

The property of the Petitioner is not "manufacturing property" within the meaning of sec. 70.995(1) Stats. Although sec. 70.995(1)(a) Stats., does not limit manufacturing property to where actual manufacturing takes place, for other structures to qualify as manufacturing property, they must be determined to be warehouses, storage facilities or office structures. The property of the Petitioner is not a warehouse, storage facility or an office structure within the meaning of sec. 70.995(1)(a) Stats. Recreational, child care and meeting facilities, though frequently incorporated into office buildings or manufacturing plants, does not make these facilities automatically manufacturing property as the Petitioner contends. The Petitioner's assertion that recreational, day care, and meeting facilities located on the property at issue constitute "office structures" within the meaning of sec. 70.995(1)(a) Stats., is not substantiated.

The Petitioner's "person-hours" evidence does not establish that the predominate use of the property at issue is in support of its manufacturing property. The Petitioner has not shown that the predominant use of the property is in support of its manufacturing property.

The property fails to qualify as manufacturing property as required within the meaning of sec. 70.995(2) Wis. Stats. The Petitioner argued that Armstrong Park's recreational facilities are classified in group 28 of the *SIC Manual* and therefore under sec. 70.995(2)(k), Wis. Stats., the property is "deemed prima facia manufacturing property..." and assessment by the department is required under sec. 70.995(5) Stats.

The SIC Manual classification merely creates a rebuttable presumption that must be disproven by the Department that the nonexistence of the presumed fact is more probable than its existence. "Prima facia" means "a fact presumed to be true until disproven by some evidence to the contrary." (Commission ruling, p.7; citing Black's Law Dictionary).

The property is not eligible for assessment under sec. 70.995(5) Stats. The Department met its burden by demonstrating that the Petitioner has failed to meet any of the permissible statutory definitions of property qualifying as manufacturing property, using any standard.

The Court grants summary judgement to the Department and denied the Petitioner's request for the Department to assess this property as "manufacturing property."

**Sturgeon Bay Housing Limited Partn ership v. City of Sturgeon Bay Boar d of Review**, Wisconsin Circuit Court, Door County, Docket No. 94-CV-173, March 30, 1995. Appeal from the Board of Review: Affirmed. Was one particular valuation method for federally subsidized housing better than another?

Because this case is a review on certiorari, the Court is concerned with four factors: (1) whether the board kept within its jurisdiction; (2) whether it acted according to law; (3) whether its decision was arbitrary, oppressive, or unreasonable; and (4) whether there was evidence before the board that would reasonably support its determination.

From review of the record, the Board acted according to law because they listened to the evidence giving both sides an opportunity to present all the information they wished to show.

The City assessor's use of the cost valuation method was incorrect in that he failed to provide additional factors besides building costs to justify his valuation figure.

The additional expert testimony produced by the City clearly substantiated the value to be \$635,000 and since the City's figure is lower, the City's valuation of \$624,500 stands. The valuation remained at the figure set by the Board.

State ex rel. Flint v. Kenosha County Rev. Bd. 126 Wis. 2d 152 (1985) The assessor and the Board of Review must consider the affect of owner financing (cash equivalency) on assessments based on the sales of comparable properties in order to establish the "full value" of the property.

Wisconsin Department of Revenue v. Radtke and Herro, Dane County Circuit Court, Case No. 79-CV-5952 (April 18, 1980) The issue presented was whether, in using the income of real estate to arrive at the market value for assessment purposes, such income is to be measured by the rent specified in the lease (contract rent) or by that which the property would command in the marketplace if not subject to lease (economic rent).

While this issue is a novel one as far as Wisconsin case law is concerned, many courts of other states have passed on this issue. The overwhelming majority of these decisions hold that the rent in such situation is to be measured by what the rent would be if the property were not under lease.

In researching the out-of-state decisions, the court made it a point to determine whether the holding might be dependent on an assessment statute that was essentially different from Wisconsin's standard of fair market value. The court was satisfied that none of the out-of-state cases favoring the use of economic rent were dependent upon a statute that set the standard for determining assessed value differently from the Wisconsin standard.

The court believed "that under the court holdings of the great majority of the courts which have dealt with the problem, the Wisconsin Supreme Court, if confronted with the same problem, would hold economic rent rather than actual rent should be utilized in applying the income factor in valuing real property for taxation in a situation similar to the instant one."

Boorman v. Juneau County, 76 Wis. 550, 4 5 NW 675 (1890) The mere fact that the assessor did not value lands from actual view did not invalidate the assessment

City of Jane sville v. Markoe, 18 Wi s 350 (1864) It is the duty of the assessor of lands within the corporate limits of a city, to assess them at their true value, whether they are used for farming purposes or subdivided into lots for building purposes.

State ex rel. Hensel v. Town of Wilson, 55 Wis. 2d 101, 197 NW 2d 794 (1972) The section of the law providing the method in which a town assessor shall classify real property did not prohibit the assessor from considering that commercially zoned property was actually used for farming.

Salscheider v. City of Fort Howard, 45 Wis. 519 (1878) The court stated, "An assessment at a price at which the whole property of the city, if thrown on the market on the day of the assessment would bring in cash, is not the price which could ordinarily be obtained for each parcel at private sale and is not the rule of the statute."

**United States Shoe Corp. v. Wisconsin Department of Revenue**, Wisconsin Tax Appeals Commission, Docket No. 93-M-02, March 29, 1995.

Appeal from the Wisconsin Department of Revenue: Affirmed. In this case, the issue is whether a sale well after the assessment date is appropriate evidence of value.

The only fact in dispute was the value of petitioner's property on January 1, 1992. The department assessed the property at \$6,502,900 and the petitioner alleged the value to be \$4,000,000. The petitioner submitted an appraisal of the property indicating the value to be \$4,400,000. On August 31, 1994 the petitioner sold the property in an arm's length sale for \$6,450,000.

The department brought a motion for summary judgment alleging the 1994 sales price to be the best evidence of value as of January 1, 1992. The petitioner argued that its appraisal was the best evidence of value.

Despite the date of the sale, it is evidence of value. Petitioner's appraisal report, which relied on evidence of other comparable sales, cannot be used to refute evidence of value resulting from a sale of the subject. The Commission awarded summary judgment to the department.

**Walgreen Co. v. City of Madison,** Wisconsin Supreme Court, Appeal No. 2006AP1859. July 8, 2008. The main issue is the appropriate method of assessing retail space being leased at above-market rents. The City argued that such assessments should be based on the contract rent of the lease while Walgreens believed the assessments should be based on market rents. Walgreens alleged that because the City based its assessments on contract rents rather than fair market rents, the assessments violated the uniformity clause of the Wisconsin Constitution.

The court held that the *Wisconsin Property Assessment Manual* aligns with both statutory and case law in requiring that an assessment based on the income approach shall develop an assessed value based on fair market rents rather than actual contract rent, *except* the assessment can reflect the reduced value of properties with leases below-market rents, or encumbrances bringing a leased property's value below the market rate. The court declined to comment on the issue of uniformity.

Walgreen Co. v. City of Madison, Wisconsin Court of Appeals, District IV, Appeal No. 2006AP1859, May 17, 2007. NOTE: The Court of Appeals called on the Department of Revenue to revise the language. The case is currently on appeal at the Supreme Court. A revision decision will be made by the Department after a decision is handed down by the Supreme Court. The courts upheld the City's assessment. The main issue is the appropriate method of assessment. Walgreen's argued that the assessments should have been based on several factors, including sales of comparable properties, and to the extent the income-producing capacity of the properties is relevant, the City was required to use estimated market rent, not the contract rents. The City argued that there were no comparable properties because of Walgreen's atypical leasing arrangement and that the income approach was the only appropriate assessment method.

#### **ARM'S LENGTH SALE**

Section 70.32, Stats., states, "Real property shall be valued . . . at the full value which could be obtained therefor at private sale." When the assessor signs the affidavit affixed to the roll, the assessments are assumed to have been made according to statutory requirements and are correct. The "private sale" specified in s. 70.32, Stats., may be an arm's-length transaction, that is, a sale on the open market between knowledgeable parties, neither of whom holds a dominant bargaining position. Non-arm's-length transactions provide poor evidence of market value and should not be used for assessment purposes. According to s. 70.32, "In determining the value, the assessor shall consider recent arm's-length sales of the property to be assessed if according to professionally acceptable appraisal practices those sales conform to recent arm's-length sales of reasonably comparable property; and all factors that, according to professionally acceptable appraisal practices, affect the value of the property to be assessed."

If there is a recent sale, the assessor should use the sale price as a basis for the assessment or be prepared to show why the sale price does not reflect market value. Once the assessor can show that a transaction does not reflect market value, there is no sale of the property, or that there are no reasonably comparable sales, the assessor is free to use any other information available in determining the market value.

**Noah's Ark Family Park v. Village of Lake Delton**, Wisconsin Court of Appeals, Docket No. 96-1074, April 17, 1997. Reversed and cause remanded with directions.

The scope of review on certiorari is the same as that of the circuit court. State ex rel. Levine v. Board of Review of Village of Fox Point, 191 Wis.2d 363, 370, 528 N.W.2d 424, 427 (1995).

Noah's Ark need not comply with sec. 70.47(7)(a), Wis. Stats., because it objects not to its own property valuation, but to other commercial properties' valuations.

The assessor must value property at its purchase price if recently involved in an arms-length sale. *Levine*, 191 Wis.2d at 372, 528 N.W.2d at 373, 538 N.W.2d at 428.

The use of other means to value the property in the presence of an arms-length sale violates § 70.32(1) and constitutes an error of law, which this court may correct on certiorari.

Since the assessor has recent sales of commercial properties in the Lake Delton Village district, he should not look to comparable properties to value Noah's Ark. See *Rosen*, 72 *Wis.2d at 662-63*, 242 *N.W.2d at 685*.

By approving the increased assessment of Noah's Ark Water Park in spite of the evidence that other commercial properties with recent sales at a price above prior assessments did not have their assessments increased to reflect the sale price, the board acted arbitrarily and in violation of the law.

To take the equalized value into account when considering the fair market value of individual properties violates sec. 70.32(1), Wis. Stats.

Compliance with sec. 70.05(5), Wis. Stats., is not a substitute for compliance with sec. 70.32(1), Wis. Stats.

To satisfy the constitutional mandate of uniformity the Appellate Court directs the board to reassess Noah's Ark Water Park for 1995 by disregarding the evidence of the recent sale. Oral arguments scheduled for 12/02/97.

Noah's Ark Fam ily Park v. Village of Lake Delton, Sauk County Supreme Court Case #96-1074 February 26, 1998. Remanded to Sauk County circuit court.

The 1995 assessment of Noah's Ark violated the uniformity clause in this case. Singling out one commercial property for special treatment, under a mistaken view of proper assessment practice, cannot withstand a uniformity challenge. On remand. The Board of Review is directed to reassess Noah's Ark Family Park for 1995 by disregarding the 1994 sale.

Doneff v. City of Two Ri vers Board of Review, 184 Wis. 2d 203 (Wisconsin Supreme Court 1994) The Wisconsin Property Assessment Manual on page 7-3 lists six conditions that are necessary for a sale to be considered a "market value" transaction as follows:

- 1. It must have been exposed to the open market for a period of time typical of the turnover time for the type of property involved.
- 2. It presumes that both buyer and seller are knowledgeable about the real estate market.
- 3. It presumes buyer and seller are knowledgeable about the uses, present and potential, of the property.
- 4. It requires a willing buyer and a willing seller, with neither party compelled to act.
- 5. Payment for the property is in cash, or typical of normal financing and payment arrangements prevalent in the market for the type of property involved.
- 6. The sales price must include all of the rights, privileges, and benefits of the real estate. For rental property, this includes both the lessor's and lessee's interests.

In discussing whether conditions two and three made "legal presumptions that shift the burden of proof to the city," the Wisconsin Supreme Court held, "the taxpayer, rather than the assessor, retains the burden of proof on each condition set forth in the Property Assessment Manual that must be met to show that the sale was a market or an arm's-length transaction."

In addition, the Wisconsin Supreme Court overruled the Court of Appeal's earlier decision in *Martinsen* v. Board of Review of Iron River, 163 Wis. 2d 807, 472 N.W. 2d 574 (1991) which also stated that conditions two and three are "legal presumptions that are deemed satisfied unless rebutted." The Wisconsin Supreme Court added, "This language [the six conditions] does not indicate that an assessor, or a board reviewing an assessment, can assume any of the conditions exist. Rather, each condition must be shown to exist by proof submitted by the taxpayer. The Court of Appeals misread these conditions."

State ex rel. Brighton Square Co. v. City of Madison, 178 Wis. 2d 577 (Court of Appeals 1993) The city claims that the sale of Kingswood Hills, the adjacent property to Brighton Square, was not an arm's-length sale and therefore the assessor and the Board of Review were not required to consider that sale when determining the fair market value of Brighton Square. However, the assessor conceded that he had assessed Kingswood Hills at its sale price before and after its sale in 1989. The Court of Appeals reversed the Board of Review's decision of the 1991 Brighton Square real property assessment by agreeing with the Circuit Court decision that the assessment was not made according to sec. 70.32(1) Stats., because the assessor and the Board failed to consider the 1989 sale of the adjacent Kingswood Hills apartment complex.

The City of Madison contends that the assessor valued Kingswood Hills erroneously from 1989 through 1991, thereby impeaching the assessor's affidavit which sec. 70.49(1), Stats., requires be annexed to the completed assessment roll. However, section 70.49(3), Stats., provides: "No assessor shall be allowed in any court or place by oath or testimony to contradict or impeach any affidavit or certificate made or signed by the assessor as assessor." The Court of Appeals ruled, "When the assessor or the city disavows the correctness of a valuation of comparable property shown on the assessment roll, the burden is on the assessor or city to explain why the valuation is incorrect."

The only evidence the city presented to the court to refute the validity of the arm's-length sale was the assessor's testimony that the Kingswood Hills sale was a "sale out of Bankruptcy." However, the city did not introduce any evidence to support this testimony or other evidence which would support its argument that the sale of Kingswood Hills was not an arm's-length sale.

Darcel, Inc. v. City of Manitowoc Board of Re view, 137 Wis. 2d 623 (Wis consin Supreme Court 1987) The Board of Appeals erred by affirming property tax assessment based on market rental income by the Board of Review when there was a recent arm's-length sale of property from which to determine fair market value. The Wisconsin Supreme Court states, "an arm's-length sale price is the best indicator to determine fair market value for property tax purposes and an approach that considers factors extrinsic to the arm's-length sale is not statutorily correct and therefore in error as a matter of law."

The Board of Review argued that the "presence of the long-term leases [of subject property] artificially lowered the sale price to less than 'full value'" and although the sales transaction was arm's-length, "not all of the 'bundle of rights' that make up the property were transferred to the new owners because some of the value of the rights were retained by the long-term tenants. However, these were the rights of the tenants, not the seller-owner." The Wisconsin Supreme Court determined that "it is immaterial that the lease was a detriment to the property; it was transferred to the new mall owners, and its value was reflected in the sales price of the property."

Gehl and McDonough v. City of Madison Board of Review, Wisconsin Circuit Court, Dane Co. No. 156-263, May 8, 1978 An assessment of real property that had its basis on the sale price of the property several months after the assessment date, was made on a statutory basis. Real property must be assessed at the full value obtainable at a private sale, determined by either the actual sale of the property or sales of comparable properties.

State ex rel. Lincoln Fireproof Warehouse Co. v. Board of Review, City of Milwauke e, 60 Wis. 2d 84, 208 NW 2d 380 (1973) "Since it was clear from the undisputed evidence in the instant case that the parties were willing but not compelled to transact, it follows that the sale was fair and the sale price did adequately reflect the fair market value. The assessor, the Board of Review, and the circuit court on certiorari erred in rejecting the sale price of the subject property as evidence of its fair market value. There is nothing in the record to support the conclusion that the sale was not an arm's-length transaction conducted by parties willing but not compelled to transact."

State ex rel. Markarian v. City of Cu dahy, 45 Wis. 2d 683, 173 N.W. 2d 627 (1970) When market value is established by a fair sale of the property, or sales of reasonably comparable property are available, it is an error for an assessor to resort to other factors in order to determine its fair market value although such factors in the absence of such sales would have a bearing on its value. Rules on judicial review of valuation of real estate for tax purposes presuppose the method of evaluation is in accordance with the statutes; hence errors of law should be corrected by the court on certiorari and the failure to make an assessment on the statutory basis is an error of law. Only in the absence of a sale of the property in question or sales of reasonably comparable property, can the tax assessor, in determining fair market value, consider all factors collectively which have bearing on the value of property.

The court decided that the assessor reasonably concluded that the allocations were influenced by considerations which made their use questionable in determining the fair market value of the elements of the sale. This did not require the assessor to completely reject the comparables. It was proper to accept the sales as they represented reasonable comparability but to determine the market value of the exempt and taxable parts of the sale by other methods.

State ex rel. Hennessey v. City of Milwaukee, 241 Wis. 548, 6 NW 2d 718 (19 42) Prior to the assessment date, property was purchased at a price considerably lower than the assessment value. Evidence clearly shows that the instant sale was as a result of negotiations between a willing seller not obligated to sell and willing buyer not obligated to buy. Evidence also showed that sales of like property brought like prices in the same locality. It was held that when value is established by sale of instant and like property, there is no occasion to resort to reproductive value less depreciation.

State ex rel. Evansville Mercantile Ass'n. v. City of Evansville, 1 Wis. 2d 40, 82 NW 2d 899 (1957) The assessed valuation of a certain property exceeded the sale price of such property when the sale was made on May 1, 1955, the date of assessed valuation. All evidence showed that the parties dealt at arm's-length; the owners were willing but not obliged to sell and the buyer willing but not obliged to buy. Therefore, the purchase price or sale price is the fair market value of the property in question, notwithstanding possibility of greater intrinsic value.

State ex rel. Farmers & Merchants State Bank v. Schanke, 247 Wis. 182, 19 NW 2d 264 (1945) In order for an actual sale to be controlling on assessment value of real estate for purposes of taxation, it must be shown that the sale was made under such circumstances as would lead to the conclusion that the price was that which ordinarily could be obtained at a private sale. The price paid by the property owner for a bank building, records of other assessments and sales in the immediate vicinity, and uncontradicted testimony as to the fair market value of the building, established that the assessment exceeded its fair market value and justified reversal of the action of the city Board of Review.

**State ex rel. Baker Mfg. Co. v. City of Evansville, 261 Wis. 599, 53 NW 2d 795 (1952)** In discussing s. 70.32(1), Stats., the court held that this section and s. 70.34, Stats., presuppose a value at which a willing buyer and a willing seller would deal, but where the property has a restricted or nonexistent market or is unique, the appraisal is based on many factors other than actual sales and the assessor must determine as accurately as possible the amount which the property would bring in the period for which the assessment is made, if both buyer and a seller were willing and able to deal.

Goff v. Board of Supervisors of Outa gamie County, 43 Wis. 55 (1877) Where the assessor, in 1872, valued lands in town at what he thought they would bring at forced sale, knowing that this was less than the value which could ordinarily be obtained therefor at private sale, this violation of statutory rule of assessment vitiated the tax, and sale of the land for nonpayment of the tax would be restrained.

State ex rel. Flambeau Paper Co. v. Windus, 208 Wis. 583, 243 NW 216 (1932) The court held that even the sale price of some properties is not controlling because of motives and circumstances which may prevent the price from being a true measure of value.

State ex rel. Collins v. Brown, 225 Wis. 593, 275 NW 455 (1937) "Evidence of the sale of property for less than the assessed value must be accompanied by evidence showing that the price paid was ordinary market value, otherwise the presumption of the correctness of the assessment is not rebutted."

State ex rel. Hein v. City of Barron, 3 Wis. 2d 127, 87 NW 2d 785 (1958) Property recently purchased for \$15,000 was assessed at \$28,850 and affirmed by the board since the owner failed to prove that the purchase was made under normal and usual circumstances. This was the owner's burden. The court held, "The fact that the property was purchased by the taxpayer at a figure less than that at which it was assessed for property taxes, does not demonstrate the assessment's inaccuracy in the absence of evidence establishing that the sale was made under normal circumstances."

Dempze Cranberry Co. v. Biron Review Bd, 143 Wis. 2d 879 (1988) This case concerns the fair market value of the taxpayer's cranberry beds, exclusive of the vines exempted under s. 70.11(30) and The assessor used six relatively contemporaneous sales of marshes reasonably 70.111(4), Stats. comparable to the taxpavers' marshes to determine the fair market value of the beds and vines. However, she did not accept the allocation by the parties of the sales price between the beds (taxable) and the vines (exempt).

The assessor testified that her investigation established values for vines which were considerably less than the values allocated by the parties to the sale. The assessor determined the value of the vines through the income, cost, and sales approaches. She deducted that value from the sales prices to determine the value of the beds in each comparable sale.

The taxpayers contend that because the sales are comparable, arms-length transactions, the assessor and the Board of Review must accept the allocations of the purchase prices made by the parties to these sales.

The court said that the general comparability rule does not require the fair market value of the assessable part of the property to be set by the allocation by the parties to the sales. Internal comparability may be destroyed by a factor or factors which allocate too much of the purchase price to one part of the sale and too little to another part.

The court decided that the assessor reasonably concluded that the allocations were influenced by considerations which made their use questionable in determining the fair market value of the elements of the sale. This did not require the assessor to completely reject the comparables. It was proper to accept the sales as they represented reasonable comparability but to determine the market value of the exempt and taxable parts of the sale by other methods.

State ex rel. N/S Associates by JMB Group Trust IV v. Greendale Board of Review, 164 Wis. 2d 31, 473 NW 2d 554 (1991). The appeal related to the assessor's valuation of a shopping mall based on the sale of the mall. N/S Associates raised several issues in an attempt to show that the sales price did not represent market value.

N/S Associates contended that the sale was simultaneous with, and contingent on, its purchase of additional property from the same seller. Thus, it was not a stand-alone market sale. The court ruled that the evidence before the Board was mixed and N/S Associates failed to prove how, if at all, the sales price was affected by the combined ownership.

N/S Associates argued that the sales price was affected by its "extensive relationships" with the parties to the sale. The court ruled that there was no evidence in the record to show that the extensive relationships affected the sales price.

N/S Associates argued that the mall was not sufficiently exposed to the market prior to sale. The court ruled that the requirement that the property be exposed in the open market for a time typical of the turnover time for the type of property involved is intended to insure that the property is sold for as high a price as possible. The court ruled that it is "dead-end logic" to rely on this provision to argue that the property would have sold for less if it had been exposed to the market for a longer period of time.

N/S Associates argued that the sales price should have been adjusted to reflect an assumed mortgage. The court ruled that the mortgage was for a small portion of the sales price and no evidence was introduced to show the affect of the mortgage on the sales price.

N/S Associates argued that the investors were purchasing a syndicated deal and the total consideration exceeded the value of the real estate. The court ruled that no evidence was introduced to justify this argument.

N/S Associates argued that the sales price included the mall's intangible value as a growing concern, or "business value," because the replacement cost less depreciation was less than the sales price. According to the court, assessable real property includes not only the land itself but all buildings and improvements thereon and all fixtures, rights, and privileged appertaining thereto. The key is whether the value in question is part of the property and thus transferable with the property or whether it is in effect independent of the property so that the value either stays with the seller or dissipates upon sale. According to the court, because the mall's income producing capacity was inseparable from the building, improvements, fixtures, rights, and privileges, the assessor made no error in this regard.

## **ABSENCE OF ARM'S-LENGTH SALE**

In the absence of an arm's-length sale price or reasonably comparable sales, the assessor should use all other information available in determining a market value. Other information can include replacement cost less depreciation (through Volume II of the Wisconsin Property Assessment Manual Series), income generated, book value, amount of insurance carried, appraisals procured by the owner, sales of like properties based on price per cubic or square foot, location, and any restrictions on the use of the building. The value should not vary based on the ownership (corporate v. private) nor should the quality of the management affect the value.

State ex rel. Brighton Square Co. v. City of Madison, 178 Wis. 2d 577 (Court of Appeals 1993) In discussing whether Kingswood Hills (an adjacent apartment complex) is "reasonably comparable" to Brighton Square (also an apartment complex), the city argued: "Kingswood is a bigger complex, has a decidedly different 'mix' of units with Kingswood's greater number of two-bedroom apartments and exclusive offering of three-bedroom townhouses. Kingswood has recreational facilities which the subject [property] lacks." However, the Court noted that "Brighton Square and Kingswood Hills are physically adjacent" and thus essentially have the "same rental location" with the "same exterior design" and "similar interior design."

Although the number and type of apartment units differ, the court determined that the properties were "reasonably comparable" and the approach of the taxpayer to make adjustments because of the differences between the units was appropriate. The Court of Appeals affirmed the circuit court's order remanding the assessment to the Board of Review for reconsideration.

State ex rel. Steensland v. Board of Review, City of Madison, Case No. 145-448, Dane County Circuit Court (Septem ber 2, 1975) An increase in the assessment of petitioner's residence is not improper where comparable residences were increased by like amounts for the same year. Where the clear market value of property is not established by sales, the assessor or the Board of Review can consider all the facts collectively which have a bearing upon the market value of the property. Sales made several years ago can and must be adjusted to reflect current inflationary trends.

State ex rel. Kaskin and Sokolski v. Board of Review, County of Kenosha, 91 Wis. 2 d 272, 282 NW 2d 620 (1979) The taxpayers challenged the use of annual percentage increases based on comparative sales as a method of arriving at an assessment. The county makes an assessment based on actual view and on-site inspections of each property in each tax district once every four years. The assessments in the other three years are based on factoring up the on-site assessments by a percentage. This percentage was developed by first classifying the property in a district as either residential, commercial, industrial, or agricultural. All sales within each classification were examined to determine if they were arm's-length. The arm's-length sale prices were then compared to the current assessment of the properties that sold, a percentage by which the sale prices were greater or less than the assessed value was calculated. An average of these percentages was taken to give an overall percentage increase to value of property within each category in each district.

The court held that this "percentage increase method" was not the best information available to the assessor and the assessments made by this method were not valid.

State ex rel. Pierce v. Jodon, 182 Wis. 645, 197 NW 189 (1924) Assessment officers must ascertain the market value of property from the best evidence obtainable, and place that value on the assessment roll.

State ex rel. Enterprise Realty Co. v. Swiderski, 269 Wis. 642, 70 N.W. 2d 34 (1955) Where there was not evidence of sales of office buildings in the vicinity of the office building being assessed for taxes, the city assessor and Board of Review did not act arbitrarily, in bad faith, or in excess of their jurisdiction in declining to be limited by original purchase price paid for the building by the owner two years before the assessment and the cost of owner's subsequent alteration thereof, but properly considered also the owner's conversion of the building from light manufacturing into office buildings attracting more desirable tenants, present income therefrom, and reproduction cost less depreciation.

Where the clear market value of realty to be assessed for taxes is not established by sales of other realty, the city assessor or Board of Review should consider all facts bearing on such value collectively, but such facts should not be resorted to when market value is established by the fair sale of the property in question or like property.

In determining the market value of realty, the assessor may consider such elements as cost, depreciation, replacement value, income, industrial conditions, location and occupancy, sales of like property, book value, amount of insurance carried, value asserted in prospectus, and appraisals procured by the owner.

Superior Nursing Homes, Inc. v. Board of Review, City of Wausau, 37 Wis. 2d 570, 155 NW 2d 670 (1968) Where the assessor is confronted with real estate that has not been recently sold in an arm's-length transaction, nor are there any recent sales of comparable property which could constitute a reliable basis for determining the market value of the property in question, the assessor must determine the market value from the best information that the assessor can practicably obtain, which may or may not coincide with the construction costs less depreciation.

State ex rel. Northwestern Mutual Li fe Insurance Co. v. Weiher, 177 Wis. 445, 188 NW 598 (1922) In valuing large business buildings for taxation, it was not improper to use a basic price per cubic foot found by experience to roughly represent the value of the average large office building, where this was merely a starting point to which was added or deducted the proper amount depending on a character of the construction of the building, the amount of depreciation, obsolescence, location, and other elements.

A large office building having an intrinsic value in excess of the sum for which it would sell, because it was built for a specific purpose, can only be valued at the selling value; depreciation, cost of reproduction, location, etc., can only be considered in arriving at the market value.

State ex rel. Flambeau Paper Co. v. Windus, 208 Wis. 583, 243 NW 216 (1932) While the sale value is the point to which the evidence must be addressed, the Board of Review was not confined solely to the testimony of the witnesses in arriving at its determination. The prospectus, book value, appraisals procured by the plaintiff, and the amount of insurance carried might properly be considered by the Board of Review.

Buildings Development Co. v. City of Milwaukee, 225 Wis. 357, 274 NW 298 (1937) The assessment of municipal taxes on land and office buildings thereon did not rest wholly on prospective income, and assessors and Board of Review in determining valuation properly considered income, cost depreciation, replacement value, earnings, industrial conditions, location of property relative to business section of city, insurance carried, and statements of owners in prospectus issued to induce sale of bonds, issued against property.

Use by municipal tax assessors of percentages of increase in valuation of land based on location in respect to street corners and alleys was not improper as to taxpayers who suggested no proper separate valuation of land, but contended that the method used had no bearing on sale value of land, on which office buildings were located.

State ex rel. Wisconsin Electric Cooperative v. Bo ard of Review of City of Madison, Dane County Circuit Court, Case No. 11930 (1967) "The restrictions placed upon the use of building, coupled with the provision that in the event of termination of the lease, the lessee, Wisconsin Electric Cooperative is obliged to remove the building from the property at its own expense and restore the land to its original condition, very substantially diminishes the value of the building to any owner, including Wisconsin Electric Cooperative. . . . The method of assessment followed by the assessor is founded upon an erroneous legal concept. This erroneous legal concept is that the value of the building is substantially the same as that of an average building for which a fair price can be reached in the absence of market value by utilizing the standard of reproduction cost new, less depreciation. . . . By following such standard the assessor unquestionably over-assesses the building because it is given the same value as a like building unencumbered by the lease restriction which must be taken into consideration. Thus, if we accept the statement received before the board as evidence, the realtor has established absolutely that the assessor did not follow the statutory provisions relative to assessing the property in question at fair market value or its equivalent."

State ex rel. International Business M achines Corp. v. Board of Review, C ity of Fond du Lac, 231 Wis. 303, 285 NW 784 (1939) In determining market value of real estate for taxation purposes, it is proper to consider such elements as cost, depreciation, replacement value, income, industrial conditions, location and occupancy, sales of like property, book value, amount of insurance carried, value asserted in a prospectus and appraisals procured by the owner.

Net income from the rental of either real or personal property is a proper element to consider in fixing value for taxation purposes, but it cannot be considered as the sole controlling factor.

State ex rel. North Shore Development Co. v. Axtell, 216 Wis. 153, 256 NW 622 (1934) In the absence of a sale of the property or comparable sales, evidence of the value of property based on the income the property was producing and was capable of producing was competent for consideration in determining the assessment value. Cost, depreciation, replacement value, earnings, industrial conditions, location, and occupancy are proper for consideration in determining the assessed value of improvements on land.

**State ex rel. Miller v. Thompson, 151 Wis 184, 138 N.W. 638 (1912)** The fact, shown before a Board of Review, that real property is not on a paying basis as presently managed does not establish its value, nor does the fact that old buildings thereon if torn down would be worth only the wreckage, establish their value as a going concern; nor does the fact that the owner will derive a larger revenue from a lease of the land for ninety-nine years, which has been made to one who will tear down the old and erect new buildings, show that the present buildings are not worth the assessor's valuation. Evidence of such facts is not evidence of the market value of the property or the price which could ordinarily be obtained for it at private sale.

State ex rel. Gisholt Ma chine Company v. Norsman, 168 Wis. 442, 169 NW 429 (1918) Two lots lying side by side, one having improvements and the other without improvements, were to be valued the same by the assessor, if the improvements are the only element of difference in value.

The assessor properly valued the land of a manufacturing company independent of buildings, then valued the buildings independent of the land, and reached a total valuation by adding the two items, instead of first finding the value of land and improvements as a whole, and then apportioning it.

An assessor's method of assessment by reducing the front-foot valuation of lots by blocks, \$5.00 a block, proceeding away from the center or business part of the city, was not so arbitrary as to meet with condemnation, there being nothing to indicate it was unreasonable or unfair.

Chicago & N.W.R. Co. v. State, 1 28 Wis. 553, 108 NW 5 57 (1906) Property owned by private corporations is to be valued the same as if owned by a private person. In assessing property of ordinary corporations, the same is to be valued with reference to its use, situation, and all that concerns the same, no value being placed on such intangibles, as ordinary corporate rights or other mere circumstances other than the same is included in the actual value of the tangible things in the places and under the conditions in which they are found.

**Bradley Co. v. Town of Rock Falls, 163, N.W. 168, 166 Wis. 9 (1917)** Considering the value of water rights relating to each lot, as determined by the relation it bore to value of all water privileges, was proper in assessing taxes under St. 1915, 1039, 1052.

Rosen v. Milwaukee, Wisco nsin Supreme Court, 72 Wis. 2d 653, 242 NW 2d 681 (1976)

The taxpayers contended that the assessor and the Board of Review did not make the valuations on their three parcels of improved real estate in accordance with the statutes, and that there was no credible evidence to sustain the decision of the Board of Review

A certified public accountant testified on the behalf of the taxpayers to the total costs, gross rental income, and net income for each parcel as was stated in the owner's records. An investment real estate broker, using this information, expressed an opinion of fair market value for each parcel by multiplying a gross rent multiplier times the net income of each parcel.

The assessments were arrived at after a visual inspection of each parcel and were obtained by adding the estimated replacement cost of each building minus estimated depreciation, to the estimated market value of the land. The assessments based on this method of valuation were substantiated for parcels B and C by an analysis of comparable sales and their income-producing capacity. These comparable sales took place a year after the assessment was made. No specific comparable sales information was provided for parcel A.

It was the taxpayer's position that the assessor should have used the reported actual costs and that the sales used as comparables were not actually comparable, citing both the time and size differences.

As a basis for making its decision, the court reviewed the standards for considering the correctness of a valuation of real property for tax purposes. The function of the court is not to make an assessment, but to determine from evidence presented to the Board of Review, whether the valuation has been made on the statutory basis of fair market value. Without evidence to show that an assessment is incorrect, the assessor's opinion of value is presumed correct. It is the responsibility of the taxpayer to produce credible evidence overcoming the assessor's opinion of market value.

The best information as to market value is established by a recent fair sale of the subject property or sales of reasonably comparable property. Where there has been no recent sale of the subject property or of reasonably comparable property, market value determination is based on relevant factors, including costs, depreciation, replacement value, income, industrial conditions, location, occupancy, sales of like property, book value, amount of insurance carried, value asserted in a prospectus and appraisals procured by the owner.

In this case it was disputed that there were no recent sales. The appealed assessments were based on the estimated replacement cost of the buildings less depreciation, plus the value of the land. The taxpayer's contention was that the assessment should be based on actual reported cost.

The court responded to this by indicating that there may be occasions where assessments based on estimated costs will be set aside in favor of actual costs. These occasions would be based on the existence of at least the following circumstances: (1) fair market value cannot be established by a recent sale of the subject property or of reasonably comparable property; (2) the assessor and the Board of Review must have considered reconstruction costs less depreciation as the only element in arriving at market value; (3) there must be evidence that the Board excluded from consideration other relevant evidence of value; (4) the construction must have been completed and the cost incurred, reasonably close to the time of valuation; and (5) there must be no question concerning the veracity or bona fide nature of the amounts submitted as evidence of actual costs.

The court in this case sustained the assessments for parcels B and C since the replacement cost less depreciation method of valuation was supported by reference to sales of comparable property which indicated that the gross rent multiplier of assessed property was comparable to that of comparable properties that had sold. The court held that in the absence of a sale of the subject property, the sale of a reasonable comparable property provides the best information of market value. Important considerations in determining comparability include location, including the distance from the assessed property, its business or residential advantages or disadvantages, its improvements, size, and use. It is also important to consider the conditions of the sale including its time in relation to the date of valuation, and its general mode and character insofar as they tend to indicate an arm's-length transaction.

The court concluded that the Board's action concerning parcel A should be reversed because the uncontroverted testimony as to the actual costs indicates that the assessor's unconfirmed valuation based on estimated replacement cost less depreciation was not an adequate basis to sustain the valuation.

State ex rel. Kesselm an v. Sturtevant, 133 Wis. 2d 122 (1986) Equalization is the Department of Revenue's independent evaluation of the total value of real property within the municipality. It is not a measure of fair market value of a particular parcel within the municipality. Rather it is a test of the local assessor's overall valuations. Equalization is concerned with equity between municipalities, while the local assessor's concern is equity between individual properties.

# **HIGHEST AND BEST USE**

**Nestle, Inc., v Wisconsin Department of Revenue**, Wisconsin Court of Appeals, District IV, Appeal No. 2008AP322, October 8, 2009.

Nestle claimed the city assessor should have applied an adjustment for functional obsolescence when using the cost approach to value a newly constructed plant that contained specialized FDA-mandated equipment for manufacturing powered infant milk formula. Nestle contended there was no market for a plant manufacturing powdered infant formula and that the typical buyer of the property was likely to be a general food processor or other type of manufacturer to whom the cost of the specialized equipment would have little or no value.

The appellate court sided with the Tax Appeals Commission, upholding the city's assessment. The city assessor's analysis of the highest and best use of the property, as improved, indicated that the property would have greatest appeal and value to buyers wishing to utilize the facility for the production of powdered infant formula. The court ruled that Nestle failed to prove there was no market for a plant capable of producing powdered infant formula. Because there was a market for the type of facility, and because the specialized equipment was mandated by the FDA, no adjustment for functional obsolescence was necessary.

#### GOING CONCERN

State ex rel. Van Dyke and Others v. Cary, 181 Wis. 564, 191 NW 546 (1923) In the absence of express statutory language otherwise providing, property should ordinarily be valued for taxation at its actual going value, rather than at a fictitious or mere book value.

State ex rel. N.C. Foster Lumber Co. v. Williams, 123 Wis. 61, 100 N.W. 1048 (1904) In proceedings before a Board of Review for reduction of an assessment of sawmill property for taxation, the testimony of the owner bore mainly on what the property was worth to disorganize and dispose of its parts. The testimony in support of the assessment bore mainly on what the property was worth as an entirety and as a going concern; that is, what the property would bring at private sale, assuming that a buyer, with the same opportunity for the use of the mill as the owner, was at hand, and had the means to buy it. The court held that under St. 1898, 1052, providing that real property shall be valued at the value which could ordinarily be obtained therefore at private sale, and prescribing what elements the assessor shall consider in determining the value, the evidence of the owner, furnished no basis for valuing the property, while the evidence in support of the assessment was sufficient to warrant the board in adopting the assessor's valuation. [Also see State ex rel. Miller v. Thompson, 151 Wis. 184, 138 NW 638 (1912) page 19.

## PERSONAL PROPERTY

## **DEFINITION**

Section 70.04, Stats., defines personal property in a broad and comprehensive way in the following words:

"The term 'personal property', as used in Chs. 70 to 79, shall include all goods, wares, merchandise, chattels, and effects of any nature or description, having any real or marketable value, and not included in the term "real property' as defined in s. 70.03."

The legislature enumerated certain specific kinds of property which should be included in personal property, in the following language of subs. (1) and (2):

- "(1) Personal property also includes toll bridges; private railroads and bridges; sawlogs, timber and lumber, either upon land or afloat; steamboats, ships and other vessels, whether at home or abroad; ferry boats, including the franchise for running the same; ice cut and stored for use, sale, or shipment; and entire property of companies defined in s. 76.02(8), located entirely within one taxation district."
- "(2) The term "personal property" as used in Chs. 70 to 79, shall also include irrigation implements used by a farmer, including pumps, power units to drive the pumps, transmission units, sprinkler devices and sectional piping."

# PERSONAL PROPERTY LEGAL REFERENCE

Personal property as a class, presents questions in discovery, listing and valuation which are not present in real estate. The proper classification of personal property will be very important in determining whether the property is exempt or taxable. Section 70.11(17), Stats., exempts merchants' stock-in-trade, manufacturers' materials and finished products, and livestock as of January 1, 1981. The court cases and legal decisions discussed in this section are directed toward answering those questions once property has been correctly classified as personal property. Cases and opinions dealing with stocks are still included in this section even though they are exempt as of January 1, 1981 because the assessability of these stocks may still surface in the form of omitted property or pending court cases.

#### RECOMMENDED CLASSIFICATION OF ITEMS AS PERSONAL PROPERTY

Livestock (exempt January 1, 1981)

Merchants' stock (exempt January 1, 1981)

Manufacturers' stock (exempt January 1, 1981)

Machinery, tools, and patterns

Furniture, fixtures, and equipment

Leasehold improvements, removable (lighting, ceiling, floor covering)

Signs

Supplies -materials purchased for use in business but not for resale such as: fuel, office and cleaning supplies.

Non-domesticated animals (deer, bear)

Furniture, fixtures and equipment not classified as realty should be valued at their "true cash value". Numerous court decisions have held "true cash value" to have the same meaning as "market value". Thus, the basis for valuing personal property should be same as real property, this is the arm's-length sale of the

subject or sales of comparable properties. However, the assessor rarely has arms's-length sales of the subject personal property or comparable personal property from which to make the valuation. Therefore, in the absence of sales information, an alternative method is the use of the index method for valuation of fixed assets with recommended composite lives of the various group classifications. The index factors and composite lives provide a measure with which all applicable classes of personal property may be assessed on a uniform and equitable basis. A complete discussion of this method is found in Chapter 16 - Valuation of Fixed Assets.

**State ex rel. Dane County Title Co. v . Board of R eview, City of Madison, 2 Wis. 2d 51, 85 NW 2d 864 (1957)** Title records of a title company constitute personal property in that they are chattels and in that they have a real or market value all within the definition of s. 70.04, Stats. These records would be classified as "all other personal property."

Menomonee Falls v. Falls Rental World, 135 Wis. 2d. 393 (1986) The court ruled that property held for rental was not exempt as "merchants' stock-in-trade".

The taxpayer was in the business of renting personal property to others. Occasionally, some of the rental property was sold either to someone who had rented the property or because the property was no longer usable as rental property.

The court stated that a merchant is defined as one who buys and sells goods; and, "merchants' stock-in-trade" is defined as goods held for resale. Since the personal property was held for rental and not for resale, it was not entitled to exemption as "merchants' stock-in-trade".

Revenue Department Informational Bulletin (June 21, 1962) RE: Classification of Logs, Timber and Other Forest Products. Personal property in this category includes logs, timber, lumber, shingles, poles, posts, cordwood, pulpwood, bolts, lath, and other forest products.

The aforementioned property is determined to be merchants' or manufacturers' stock only when belonging to a person or persons, or a corporation whose principal activity is related to: (a) the buying and selling or (b) the buying and use for manufacture of such property.

- **52 Opinion of Attorney General 387 (1963)** Do the following items fall within the terms "merchants' stock-in-trade" or "manufacturers' materials and finished products"?
- 1. Seed potatoes raised and used by growers, a portion of which are held for sale to other growers;
- 2. Hay and grain raised by a farmer, but held for sale;
- 3. Ice cut and stored or made and stored and held for sale;
- 4. Dogs in commercial kennels;
- 5. Eggs in a commercial hatchery;
- 6. Boats and motors owned and kept by a resort for the purpose of leasing to patrons, but which are occasionally sold;
- 7. Golf carts owned by a pro shop and rented to golfers, but occasionally sold;
- 8. Junk cars and used parts taken therefrom sold to persons in need thereof;

- 9. The stock of "job tradesmen" (plumbers, carpenters, heating contractors, etc.) who stock a certain amount of goods which they sell to a property owner and usually (but not always) install;
- 10. The goods of service trades (shoe repair shops, beauty parlors, etc.) part of which is used in repairing items or rendering a service, and part of which is sold separately across the counter as, for example, shoe polish, shoe laces, shampoo, etc.;

The word "merchant" is defined in Webster's New International dictionary in the second edition as: "Anyone making a business of buying and selling commodities; a trafficker; a trader; one who carries on a retail business; a storekeeper or shopkeeper."

And in the third edition as the following:

"A buyer and seller of commodities for profit; TRADER, the operator of a retail business; STOREKEEPER."

There have been many court decisions interpreting the word. In *White v. Commonwealth 78 Va. 484* it was said that a merchant is a dealer in goods, wares, and merchandise who has the same on hand for sale and immediate delivery. *Magnolia Petroleum Co. v. City of Broken Arrow, 184 Okla. 362, 87 P. 2d 319* defines the words as meaning one who buys to sell and sells goods or merchandise in a store or shop. A merchant is defined in *City of Joliet v. O'Sullivan, 303 Ill. App. 108 24 N.E. 2d 751* as one engaged in the business of buying commercial commodities and selling them again for the sake of profit or one whose business is the buying and selling of merchandise.

It was indicated in *Com v. Wytheville Knitting Mills Emp. Welfare Ass'n.*, 195 VA. 663, 79 S.E. (2d) 621, that a merchant ordinarily does not resell to the same class of persons from whom the merchant buys, and that the merchant is a middleman in the distribution of goods. There are numerous other decisions the composite of which is that a merchant is one who is engaged in the business of buying commercial commodities for the purpose of selling them at a profit, at an established location and maintains on hand a stock or supply thereof for immediate sale and delivery.

The term "stock-in-trade" as ordinarily used among businessmen includes the supply, inventory, or stock of goods, wares, and merchandise held and kept on hand by a merchant for sale. In the case of *Story v*. *Christin, 14 Cal. (2d) 592, 95 P. 2d 925*, it was variously interpreted as meaning the goods kept on hand by a merchant or shopkeeper for resale. In my opinion it is in this sense that the term is used in this statute.

The word "manufacturer" as used in this instance is to be given its common and ordinary meaning, which is generally accepted to be one who engages in the business of making from, working up, or changing materials (usually raw materials) into a different form or shape as an article or ware of use or value. Sharpe v. Hasey, 134 Wis. 618 (1908).

As stated in *State v. Magnolia Packing Company*, 213 La., 661, the cases on the subject are legion. However, in the *City of New Orleans v. Ernst & Co.*, (1883) 35 La. Ann. 746, a manufacturer was defined to be:

"One who is engaged in the business of working raw materials into wares suitable for use; who gives new shapes, new qualities, new combinations to matter which has already gone through some artificial process. A manufacturer prepares the original substance for use in different forms. He makes to sell, and stands between the original producer and the dealer, or first consumer, depending for his profit on the labor which he bestowed on the raw material."

A manufacturer is different from a merchant who buys articles and resells them for a profit. The manufacturer sells to realize a profit earned whereas a merchant sells to earn the profit. The manufacturer sells to realize a profit from the work upon raw materials or in producing the finished product but a merchant sells to realize a profit from the activities in the distribution of goods made or produced by others.

Upon the application of the above definitions, the following are my conclusions in respect thereto:

- 1. A grower raising seed potatoes and holding a portion of the crop for sale to other growers is not a merchant or manufacturer. Although the potatoes are sold for a profit, the primary occupation is the cultivation of the soil to produce a potato crop. The grower thus does not derive the potatoes from a manufacturing operation as it is from a cultivation of soil and the grower is not a merchant. (Section 70.111(4), Stats., exempts growing and harvesting crops in the hands of the grower.)
- 2. In my opinion a farmer raising hay and grain for sale does not come within the definition of a merchant or a manufacturer. A farmer makes a living primarily by the tilling of the soil. The income derived from the sale of such hay and grain is not as a merchant as the farmer does not buy and sell the same for the purpose of obtaining income. A farmer is not a manufacturer. A farmer does not work raw materials into wares suitable for use. A farmer is a grower. To call a farmer who cultivates land and reaps and markets crops a manufacturer would do violence to the common concept of a farmer. Sharpe v. Hasey, supra.
- 3. A dealer in ice in my opinion is a merchant within the meaning of this statute. The ice is either cut or made and stored for sale and is thus a dealing in goods, wares or merchandise. The ice is a commodity kept on hand for sale and for present delivery. The ice dealer does not till the soil and raise crops as does a farmer, grower or producer of agricultural products. Such ice dealer's primary source of income is from the sale of the ice as a commodity and in doing so, the dealer is acting in the capacity of a merchant. It was held in *Kansas City v. Vindquest*, 36 Mo. Appeal 584 that an ice dealer was a merchant within the meaning of the word as used in a city licensing ordinance.
- 4. If a commercial kennel buys dogs for the purpose of immediate resale and it regularly engages in that activity, it could be that such dogs so held for resale would be stock in trade of a merchant.
  - In order for such dogs to qualify, it would be necessary that it be established that such kennel regularly and rather extensively engages in buying dogs for resale and selling them. Just an occasional instance would not be sufficient to make the commercial kennel a merchant. Such dogs clearly would not qualify as livestock as that term includes hogs and sheep, but not dogs. Howard & Herrin v. Nashville C. & St. L. Ry. Co., 153 Tenn. 649, 284 S.W. 894. In White Mountain Fur Co. v. Town of Whitefield, 77 N.H. 340, 91 A. 870 it was held that one raising and selling foxes is not a merchant
- 5. Eggs in a commercial hatchery would in general not qualify for the exemption. The eggs are not purchased for resale as such and they would not constitute stock in trade nor the owner of the hatchery a merchant. The eggs are products of the farm but are not livestock and therefore, would not be entitled to the exemption as such. The eggs, which are to be hatched into baby chicks are not stock in trade of a merchant or a finished product or the material of a manufacturer. The method of operation by which the owner of a hatchery derives income from conducting the same is the hatching of chickens and not the purchase and resale of a product.
- 6,7. Boats and motors owned and kept by a resort for the purpose of leasing to patrons and golf carts owned by a pro-shop and rented to golfers, although occasionally sold, are similar in classification.

The primary purpose of both the resort owner and the operator of the pro-shop is the service of customers. Neither of such operations would qualify as a merchant as they do not buy such boats, motors and golf carts for the express purpose of resale at a profit.

- 8. Junk cars and used parts taken therefrom to be sold to persons in need thereof, in my opinion, qualify for the exemption on the basis that the operator of such a business is a merchant and the cars and parts are stock in trade within the meaning of the provisions. The primary function of the junk cars and parts enterprise is one of purchase and resale for profit.
- 9. The stock of "job tradesmen" (plumbers, carpenters, heating contractors, etc.) who maintain a stock of a certain amount of goods which they sell to and install for a property owner, although not always, is a closer question. In my opinion such "job tradesmen" are contractors or sub-contractors to the extent that they maintain any parts or stock on hand to sell to a property owner and to be installed by the tradesmen as such. They are not in that respect merchants or manufacturers. Their main source of income is derived from the services they render in their trade. In order to render this service, such tradesmen must stock a certain amount of goods and wares for which the property owners are charged when installed. Such goods are not purchased for resale as a merchant would do, but are purchased by the tradesmen only to complete the services rendered. However, if what the tradesmen has is a complete unit or appliance which might and could be sold to a customer without being installed by the tradesmen, then it would appear to that extent the tradesmen is a merchant in respect to those items. In order to qualify as a merchant and have sufficient materials of that character to qualify as stock in trade the tradesman would have to be engaged substantially in maintaining on hand such complete units or appliances for resale without regard to whether someone else installs the same. If the tradesmen specifically orders and has on hand goods or wares of this character for the express purpose of selling them to customers and they are designed for such, it would appear that then such property would constitute stock in trade.
- 10. The goods of service tradesmen (shoe repair shops, beauty parlors, etc.) that are used in rendering a service are like similar goods maintained by a tradesmen, not stock in trade. However, items that are sold separately across the counter, as for example, shoe polish, shoe laces, etc., are purchased by the shop operator expressly for the purpose of resale at a profit. To the extent of the last type of merchandise, the shop operator in my opinion would qualify as a merchant and those mentioned items would be stock in trade.

## **OMITTED PROPERTY**

Like real estate, personal property omitted from assessment in any of the previous two years may be added to the present year's roll under s. 70.44, Stats. Often property is omitted because it is assumed to be exempt or is completely missed. This is particularly true of personal property, which by nature, is harder to discover than real estate.

**State ex rel. Davis & Starr Lumber Company v. Pors, 107 Wis. 420, 83 NW 706 (1900)** The general provision of s. 70.34, Stats., requiring property to be assessed from actual view does not apply to an assessment of personal property omitted from a previous assessment under s. 70.44, Stats., as amended, since the latter section provides that assessment thereunder shall be according to the assessor's best judgment.

State ex rel. H.A. Morton Co. v. Board of Review, City of Milwaukee, 15 Wis. 2d 330, 112 NW 2d 914 (1962) The entire assessment must be set aside where some merchandise was improperly assessed, but the assessment was not null and void, and taxable property could be reassessed as omitted property.

**State ex rel. M. A. Hanna Dock Company v. Will cuts, City Clerk, 143 Wis. 449 (1910)**. The fact that the assessor omitted a portion of the taxpayer's personal property from assessment on the mistaken pretext that such portion was exempt, does not preclude the assessment of that property in the following year as omitted property under section 70.44.

#### WHERE ASSESSED

According to s. 70.13, Stats., "All personal property shall be assessed in the assessment district where the same is located or customarily kept. . . ." Customarily kept refers to location the item may be brought back to from time to time, either for repairs or storage. Customarily kept is not necessarily synonymous with the same location where the property is used. If it is not possible to determine where personalty is customarily kept, it may be assessed by the municipality in which the owner (individual, partnership, or corporate) resides.

## F. F. Meng el Co. v. Village of North Fond du Lac, 25 Wis. 2d 611, 131 NW 2d 283 (1964)

Reinforcement steel, to be used in the construction of a United States highway, temporarily in a village on May 1, then the assessment date, did not have such a fixed location in the village as to subject it to the personal property tax. The taxpayer, a Wisconsin corporation, with its principal place of business in the Town of Stockton, Portgage County, had been awarded a contract to construct 15 miles of U.S. Highway 41, part of which was located five miles from the limits of the village of North Fond du Lac. The steel was placed along the railroad right of way in the Village between March 30 and April 11, until its removal for use in the construction between May 5 and June 23. The steel had no fixed location in the village within the meaning of s. 70.13(1), Stats., to permit the village to impose personal property tax.

Cady v. Alexander Construction Co., Inc. 12 Wis. 2d 236, (1960) Taxable situs was held to be in said town as of May 1, 1958 for said assessment year. The court held that "situs" of property for tax purposes is determined by whether the taxing state has sufficient contact with the personal property sought to be taxed to justify in fairness the particular tax.

The court went on to state the facts and explain that a foreign corporation's road construction machinery, which was in town from fall of 1957 until the personal property assessment in May 1958, was present in town for a sufficient period of time to be located there within this section authorizing assessment of the personalty where it is located.

Construction machinery which was in the state for somewhat less than a year, but which was not used for the purpose for which it was made, and for the benefit of its owner's business, acquired a taxable situs in the state, which had justification to tax it, and was subject to tax in a town in which it was located for some time, even though it had no fixed location therein.

Wisconsin Transportation Co. v. Village of Williams Bay, 207 Wis. 265, 240 NW 136 (1932) It was held that for purposes of this section customarily kept refers to personalty which is moved from place to place but brought back at regular intervals to a given place for a time of nonuse. "Customarily kept" is not synonymous with "customarily used."

Village of Middleton v. Lathers, 213 Wis. 117, 250 NW 755 (1933) The court held that it was the evidence which sustained a finding that the highway equipment which was kept in the Village of Middleton during the winters was nevertheless taxable in the different tax district in which the owner resided because it was property without a fixed location.

- 22 Opinion of Attorney General 1018 (193 3) That road construction machinery belonging to a corporation, having no fixed location, should be assessed either where customarily kept or at the place of residence of the corporation, depending upon the facts of the case.
- O'Keefe v. City of De Pere, 9 Wis. 2d 496, 101 NW 2d 649 (1960) Said that under this section personal property having no fixed location shall be assessed in the district where the owner or person in charge or possession thereof resides. Personal property belonging to a partnership of a construction company but having no fixed location could be assessed by the municipality in which the partnership maintained its principal place of business.
- William J. Kennedy & Son, Inc. v. Town of Albany, 66 Wi s. 2d 447, 225 NW 2d 624 (1975) A bituminous plant which manufactures a product used in road construction is moved from location to location on road construction sites. The court held that the personal property had no fixed location so the assessment should be made where the owner resides, not where it was located on the assessment date.

Union Refrigerator Transit Co. v. Kentucky, 199 U. S. 194 (1905) and Sancho v. Humacao Shipping Corporation, 108 F. 2d 157 (1939) It was held that tangible personal property may not be taxed at the owner's domicile when it has acquired a taxable situs in another state.

## TO WHOM ASSESSED

Section 70.18, Stats., states that "Personal property shall be assessed to the owner thereof, except when it is in the charge or possession of some person other than the owner it may be assessed to the person so in charge or possession of the same." The owner has been interpreted to be the beneficial owner, who is not necessarily the same as the owner of the legal title. The determination of who is the beneficial owner is based on (1) possession, (2) benefits gained by the possessor of the property, and (3) the control of the use or responsibility in case of loss of the property.

Mitchell Aero, Inc. v. City of Milwa ukee, 42 Wis. 2d 656, 168 NW 2d 18 3 (1969) This is the case where Mitchell Aero, Inc. built two hangers on county property and expected them to be exempt since the title of the hangers was given to the county. Mitchell, however, had use and control of the buildings and basically built the hangars to fit their needs.

"The court held that Mitchell Aero, Inc. was properly assessed the property tax on two hangars constructed by it and in which they vested the title to Milwaukee County."

State ex rel. Mitchell Aero v. Board of Review, City of Milwaukee, 74 Wis. 2d 268, 246 NW 2d 521 (1976) Mitchell Aero, Inc. built an addition to an existing structure owned by the County. Mitchell Aero, Inc. argued that this addition should be exempt from property tax because this improvement was made to a county owned building. The court held that Mitchell Aero, Inc. was the beneficial and true owner of the improvements to the structure for personal property tax purposes.

Superior-Kuetemeyer Co., Inc. et al v. City of Milwaukee, Milwaukee County Circuit Court (1975) Contractors were to build low income housing on non-contiguous sites on land owned or leased by the Housing Authority of the City of Milwaukee. The City of Milwaukee assessed personal property taxes on the uncompleted housing units to the contractors. The court found the contractors had the:

- 1. legal title;
- 2. risk of loss up to settlement; and

3. construction financing, insurance, employees, and equipment.

The Housing Authority, which is exempt from property tax under s. 70.11(18), Stats., had:

- 1. established requirements for design, costs, plans and specifications;
- 2. obtained a guarantee of federal funding for the project;
- 3. paid for units as soon as they were completed; and
- 4. arranged for code modifications, sewer and water, and street improvements.

The court held that the personal property taxes levied against contractors were invalid due to the fact that the Housing Authority is the beneficial owner. In doing so, the court felt that the risk of loss and insurance cost was actually an additional charge to the Housing Authority by the contractors.

State ex rel. Wisconsin University Building Corp. v. Bareis, 257 Wis. 497 (1950) The court held that the property was exempt from taxation. The reasoning was that although title in the real estate was in the name of the dummy corporation, it was clear the land was held for the benefit of the university and thus the beneficial owner was the State of Wisconsin. Thus the court held "owned" in the statute meant beneficial ownership, not mere technical title. In taking this view, the court stressed the substance of the transaction and not the form for the purpose of tax exemption in favor of the state.

American Motors Corp. v. City of Kenosha, 274 Wis. 315, 80 NW 2d 363 (1957) Personal property in the possession of a Wisconsin company was subject to taxation even though, by contract with the federal government, the property belonged to the U.S., where the U.S. had not paid for it, the company could add to and dispose of it, and all property not finally accepted by the U.S. was to revert to the company.

#### **VALUATION**

According to s. 70.34, Stats., the assessor is to value personalty at its true cash value, which is basically, the value at which a willing buyer and willing seller, neither obliged to transact, would agree to in an arm's-length transaction. The valuation of personal property causes problems not present in real property valuation such as few sales and numerous methods of depreciation. As with real estate, if there are no sales or market comparables, the assessor must rely on any information that can be obtained. This information may include insurance on the property, rental income, and cost less depreciation. The legislature, as an aid to the assessor, has authorized the assessor to require certain property owners to furnish information on a personal property form. This information then may or may not be used by the assessor in making the assessment.

**Xerox Corp. v. Wisconsin Departme nt of Revenue, Dane County Circuit Court, Case No. 81-CV-4918** Conceding that Xerox's market for copying machines has generally been a leasing rather than a sales market, the court nevertheless concluded that the Department could properly use a sales approach to value where between May 1, 1976, and April 30, 1977, Xerox sold only 262 or 5% of the machines leased during that period. Prior to 1977, an income approach to valuation was used to determine the true cash value. However, in the year preceding May 1, 1977 (then the assessment date), the number of machines sold in Wisconsin were 70% of the total sales ever made. This greatly increased figure was sufficient to warrant using the sales approach, which is preferred as a matter of law over the income approach under Wisconsin Law.

Ryerson's Estate, 239 Wis. 120, 300 NW 120 (1941) In all cases, parties who rely upon sales of property to establish fair market value for general and inheritance tax purposes should bear the burden of establishing that the sales were made by a person willing to sell but not obliged to sell to a willing buyer who was not obliged to buy, together with such other circumstances that indicate the price was fairly obtained in an open market.

State ex rel. Baker Mfg. Co. v. City of Evansville 261 Wis. 599, 53 NW 2d 795 (1952) Section 70.34, Stats., presupposes a value at which a willing buyer and a willing seller would deal, but where the property has a restricted or nonexistent market or is unique, the appraisal is based on many factors other than actual sales and the assessor must determine as accurately as possible the amount which the property would bring in the period for which the assessment is made, if both a buyer and a seller were willing and able.

State ex rel. Berg Equipment Corp. v. Board of Review, Town of Spencer 53 Wis. 2d 233, 191 NW 2d 892 (1971) Inspection whereby assessors visited corporate taxpayer's barn-cleaning equipment manufacturing plants and viewed not only real estate but contents of the plants constituted "as far as practicable" an "actual view" of the personal property and thus complied with this section requiring that all articles of personal property shall as far as practicable, be valued by the assessor upon actual view at their true cash value, though assessor made no actual count of inventory.

Even if the town assessor agreed to accept, without further proof, figures submitted by the president of corporate manufacturer as to portion of manufacturing stock exempt from personal property tax as stock being held for direct retail sale, such agreement would have no validity, in view of the mandatory obligation of assessor to value personal at its "true cash value."

Tax assessment must be based on market value and not on depreciated book value.

Lawrence v. City of Janesville, 46 Wi s. 364, 50 NW 1102, rehearing denied 46 Wis. 364, 1 NW 338 (1892) When a person has given the assessor a statement, not under oath, of the moneys and securities owned or held by that person, the assessor is not bound by the valuation stated therein, but may resort to any means of information to determine the amount which should be assessed, even though the unsworn statement was accepted as satisfactory, and no request was made that it be a sworn statement.

State ex rel. Garton Toy Co. v. Town of Mosel, 32 Wis. 2d 253, 145 NW 2d 129 (1966) Assessment of personalty solely on book value figure for raw materials, work in process, and finished goods as reflected in the taxpayer's department of taxation form without consideration of undisputed evidence to effect that certain inventories were distressed merchandise having cash value below book value was invalid as not having been made on the basis of statute providing that all personalty shall as far as practicable be valued by assessor upon actual view at true cash value.

Central Cheese Co. v. City of Marshf ield, 13 Wis. 2d 524, 109 NW 2d 75 (1961) Where information necessary to make a computation on the value of cheese on hand in the taxpayer's warehouses was not given on the return nor in response to a written request, and the assessor made the assessments based on inventory figures from the close of the previous fiscal year of each taxpayer, and resulting figures were substantially less than the year-end figures and in line with the quantity of cheese that the assessor observed, assessor complied with this section as having valued the property "as far as practicable upon actual view."

State ex rel. Beloit Iron Works v. City of Beloit, 257 Wis. 422, 43 NW 2d 47 3 (1950) Evidence established that the inventory of the corporation engaged in manufacture and sale of large machinery was as claimed by the corporation, and the local Board of Review exceeded its jurisdiction by affirming the assessment on personalty of the corporation based on a larger inventory, which the assessor believed more reasonable than the inventory claimed by the corporation.

State ex rel. Dane County Title Co. v . Board of R eview, City of Madison, 2 Wis. 2d 51, 85 NW 2d 864 (1957) Where the cash sale value of title records owned by an abstract title company could not be determined because of the absence of such sales, the assessor was justified in employing cost, depreciation, replacement value and earnings, as the basis of the assessment.

State ex rel. International Business Machines Corporation v. Board of Review, City of Fond du Lac, 231 Wis. 303, 285 NW 784 (1939) In assessments involving property which is not bought and sold on the market, inquiry should relate to the price that such property would probably bring if offered for sale.

Where electrical tabulating machines were not sold, but always leased by the manufacturer under contracts requiring the manufacturer without further charge to render valuable and expert services to lessees by highly trained employees during the lives of contracts, the value of the machines for purpose of taxation could be determined by considering the price obtained for other patented electrical machines manufactured and sold by the same manufacturer, the actual cost of which was known or could be ascertained with reasonable certainty, but the value thus obtained was required to be reasonably depreciated in accordance with credible evidence relating to depreciation. Net income from the rental of either real or personal property is a proper element to consider in fixing value for taxation purposes, but it cannot be considered as the sole controlling factor.

State ex rel. National Dairy Products Corp. Sealtest Central Division v. Piasecki, 2 Wi s. 2d 421, 86 NW 2d 402 (1957) In proceeding to review the assessment of leased milk packaging machines which were assessed on a method of valuation amounting to a capitalization of net rent received for the machines, assessment without consideration of the ratios between rent and selling price of other types of milk packaging machines was improper in the absence of explanation why such ratios were irrelevant. In making an assessment of personal property leased to another, evidence as to insurance carried on the property should be considered if it can be obtained.

- 27 Opinion of Attorney General 362 (1938) In the assessment of merchandise under this section, according to true cash value, consideration should be given to state and federal excise taxes already paid and which will be included in the final retail price; but where such taxes are paid only by the ultimate purchaser and are not included in the price, such taxes form no part of true cash value of the commodity while in the hands of the manufacturer, wholesaler or retailer.
- **53 Opinion of Attorney General 110 (1964)** The "true cash value" under s. 70.34, Stats., of gasoline carried in this state for sale should be determined by the actual market price on May 1 (now January 1), undiminished by the amount of any state and federal taxes chargeable thereto, whether or not such taxes have in fact been paid to the taxing governments.

#### REAL PROPERTY V. PERSONAL PROPERTY

### **Importance of Proper Classification**

One of the more common questions asked by assessors concerns whether a particular property is assessed as real estate or personal property. With the exception of buildings on leased land and possibly leasehold improvements, which can be assessed as either, this is not a choice of the assessor, but a question of definition as written in the statutes and clarified by interpretation in the courts. Some things that seem to have the characteristics of real property have been defined by statute to be personal property, and vice versa.

The statutes have defined real property as "the land itself and all buildings and improvements thereon together with all fixtures and rights and privileges appertaining thereto." Personal property is in essence anything which is not real property. It is important that the assessor understand these definitions in order to properly classify the property to be assessed. There are a number of reasons why the assessor should properly classify property.

- 1. **May Determine Assessability.** Proper classification of real and personal property, in some instances, determines whether the property is taxed at all. A good example of this is farm machinery, which when used by any person in farming is exempt from property tax as personal property. In some cases the individual's farming machinery may be attached to the real estate in a more or less permanent manner so as to become regarded by law as part of the real estate and therefore taxable.
- 2. **Determine On Which Rolls to be Listed.** Sections 70.25 and 70.29, Stats., require that real estate and personal property be listed on the proper assessment and tax rolls.
- 3. **May Affect to Whom Asses sed.** Section 70.17, Stats., requires that "Real property shall be entered in the name of the owner, if known to the assessor, otherwise to the occupant thereof if ascertainable, and otherwise without any name. . . ." Section 70.18, Stats., says personal property shall be assessed to the owner thereof, except that when it is in the charge or possession of some person other than the owner it may be assessed to the person so in charge or possession of the same. . . ." For personal property the assessor must find some person to whom to assess the property.
- 4. **Different Permissible Dates of Payment of Tax.** All personal property taxes must be paid on or before the last day of January, while real estate taxes may be paid in two installments due January 31 and July 31.
  - Municipalities, other than a city authorized by its charter to sell land for nonpayment of city taxes, may by ordinance provide for the payment of real estate taxes or special assessments in 3 or more installments as provided in s. 74.12, Stats. The time for payments may not exceed 6 months from January 31. The payments must begin on or before January 31 and at least one-half of the total tax bill shall be due and payable on or before April 30.
- 5. **Different Procedures for Collection of Delinquent Taxes.** When personal property taxes are delinquent, s. 74.55, Stats., provides "Delinquent personal property taxes together with any interest and penalty under s. 74.47, may be recovered by the taxation district in a civil action, including an action under ch. 799, if the action is brought within 6 years after the January 1 of the year in which the taxes are required to be paid."

"When real property taxes are delinquent, s. 74.57, Stats., provides "Annually on August 15, the county treasurer shall issue to the county a tax certificate which includes all parcels of real property included in the tax roll for which real property taxes, special charges, special taxes or special assessments remain unpaid."

"Two years after the issuance of the tax certificate," the county is entitled, as to any property included in the tax certificate which has not been redeemed, to any of the following:

- 1. Take a tax deed under s. 75.14.
- 2. Commence an action to foreclose the certificate under s. 75.19.
- 3. Commence an action to foreclose the tax lien represented by the certificate under s. 75.521.

Please refer to Chapter 15 for recommended guidelines on classifying individual items as real or personal.

#### IMPROVEMENTS ON LEASED LAND

Section 70.17, Stats., states that "Improvements on leased lands may be assessed either as real property or personal property."

State ex rel. Hansen Storage Co. v. Bodden, 166 Wis. 219 (1917) Held that a building erected upon leased premises for a temporary purpose, the lessee having the right to remove the same at the end of the term, does not appertain to the land upon which it stands and should be assessed as personal property.

Chapter 244, Laws of 1919 reversed this holding and made buildings on leased lands assessable as real estate.

In 39 Opinion of Attorney General 615 (195 0) regarding an assessment of the building only as real estate, the confusion of the 1919 amendment was pointed out. "If the building only were assessed as real estate and no owner was known nor tax paid, . . . the ultimate result was a deed to the buildings." The opinion continued, "This presented many problems to the tax collectors and particularly in respect to cottages at lakes and other more or less movable buildings which were assessed as real estate. By the time of the tax sale, the buildings would be gone. . . . the remedy of personal liability for the tax was of no value in such instances. . . . The situation became very badly confused. It essentially arose from the splitting up of the lands and buildings into separate items of real estate taxation."

**Present Law.** This same 1950 Attorney General's Opinion goes on to explain that Chapter 444, Laws 1933 "deleted from the definition of real property (now in s. 70.03) the language specifically mentioning buildings on leased lands as such language was not necessary to an inclusion to them in an assessment of land and all buildings thereon as a single unit of real property. It also took out of s. 70.17 the language that previously dealt with buildings on leased lands and provided that they should be assessed separately as real estate, and substituted therefore the following: "Improvements On Leased Lands May Be Assessed Either As Real Property Or Personal Property"

This opinion explains further that in view of this change, where buildings on leased lands are assessed as real estate, "they are to be included as part and parcel of the land and assessed with it as a unit . . . and where assessed as personal property, . . . separately from the land. There is no place in the statutes as I view them for a separate assessment of buildings on leased lands alone as real estate. It was to get away from such handling of them that the amendment in 1933 was framed as it was."

**Town of M enominee v. Skubitz**, **53 Wis. 2d 430, 192 N.W. 2d 887 (1972)** A person owning improvements on lands of another without a written lease is a tenant at will or sufferance and is deemed to hold improvements on "leased lands" and therefore such tenant was properly assessed for personal property tax on such improvements pursuant to an assessment under s. 70.17, Stats.

All City Communication Company, Inc. and W aukesha Tower Associates, v. State of Wisconsin Department of Revenue, 2003 WI App 02-1 201, District IV, March 27, 2 003 In December of 1985, Waukesha Tower Associates (Waukesha) leased rural agricultural land to build a communications tower. The ten-year lease allowed Waukesha to "occupy and use the land for the operation of a 500 foot broadcast radio tower" and remove any of the improvements at the end of the lease term. Waukesha constructed a 480-foot steel tower on a concrete foundation and secured by 30 guy wires anchored in concrete. Waukesha rented space on the tower to All City Communication Company, Inc. (All City) beginning in 1992.

DOR classified the communication tower as personal property and issued a sales and use tax assessment against Waukesha and All City for the tax years 1992 through 1995 for use of the tower. All retailers must pay sales taxes under Wisconsin Statutes Section 77.52(1) on "the gross receipts from the sale, lease or rental of tangible personal property..."

The court used the following three common law rules or tests to determine if the tower was personal property or real estate:

- actual physical annexation to the real estate
- application or adaption to the use of purpose to which the realty is devoted; and
- intention on the part of the person making the annexation to make a permanent access to the leasehold.

The court agreed with DOR that the tower was personal property subject to sales and use taxes.

#### IMPROVEMENTS ON GOVERNMENT OWNED LAND

Section 70.174, Stats., reads, "Improvements made by any person on land within this state owned by the United States may be assessed either as real or personal property to the person making the same, if ascertainable, and otherwise to the occupant thereof or the person receiving benefits therefrom."

In view of the preceding 1950 Attorney General's Opinion, it would appear that there would be no way in which said property should be assessed as "real" under s. 70.174, Stats. The cases of whether the personal property owned by a private person and used in the business and located on government owned (U.S.) property was exempt are controlled by ss. 1.01, 1.02 and 1.03, Stats., which are concerned with the degree of sovereignty of the United States Government and concurrent state jurisdiction over any places acquired by said U.S. Government within the State of Wisconsin.

**39 Opinion of Attorney General 78 (1950)** held that "Machines owned by a private corporation located in the Federal Forest Products Laboratory (at Madison, Wis.) are not exempt from local taxation." Cited with approval is *Nikis v. Commonwealth*, *131 S.E. 236*. "That the right of a state to tax the property of others located upon lands owned by the United States, although it cannot tax such lands, will not be held to be abandoned by the state, except for the most compelling reasons, is quite manifest from several decisions of the Supreme Court of the United States. . . ."

## **FIXTURES**

In the assessment of real estate and personal property, the assessor is confronted at times with the difficult question of whether to classify items referred to as "fixtures" as personalty or realty. Whether fixtures are real or personal property is often a very complicated question that ends up being resolved in the courts.

For the purposes of this chapter a fixture can be defined as "An article that was once personal property but has been installed in, or attached to, land or buildings in some more or less permanent manner so that such article is regarded in law as part of the real estate."

Rinzel v. Stum pf, 116 Wis. 287 (1 903). Baringer v. Everson, 1 27 Wis. 36 (1906). Wisconsin Department of Revenue v. A. O. Sm ith Harvestore Products, Inc., 240 N.W. 2nd 357 (1976) In determining whether articles in a building are fixtures, three things should be considered:

- 1. Actual physical annexation including removability from the real estate without damage to the article being removed or to the realty from which it is removed.
- 2. The intention on the part of the person making the annexation to make the article a permanent part of the real estate.
- 3. Application or adaption to the use or purpose to which the realty is devoted.

The intention of the parties, number 2 above, has been held to be the principal consideration.

When a tenant adds property to the land or to a building, and the intention is to remove the property at the expiration of the lease, if the removal does not materially damage the lessor's property, the tenant's property is considered personal property.

When an owner of the land and buildings adds property, the owner's "intent" is judged by how the added property is adapted to the principle use of the land and buildings.

**ACTUAL PHYSICAL ANNEXATION.** Annexation attempts to answer several questions. One question is "How connected is the article to the real estate?" The connection may be by gravity or weight of the object itself, physical connection, and/or the objects incorporation to the real estate. Common examples of this include: water pipes, electrical wiring, linoleum, and heavy industrial machinery kept in place by its own weight.

Another question that relates to physical annexation is "Can the article be removed from the real estate without material damage to the article or to the real estate?" This question has at times been considered a separate test of fixtures, however, it more properly should be considered a part of physical annexation. Some examples of this include: machinery bolted to the floor, bookcases attached to a wall, or temporary farm sheds.

In the case of **State ex rel. Gisholt Machine Co. v. Norsman, 168 Wis. 442, 169 NW 429 (1918)**, it was held that where the Gisholt Company installed certain heavy and light machinery on its own premises and which was connected to the building by power wires and belts and was not attached to floors by screws, but held in position by its own weight, was "real property" notwithstanding evidence that said company carried said machinery on its books as movable equipment and that the local assessor had properly assessed these articles as real estate.

In the case of McCorkle v. Robbins, 222 Wis. 12 (1936), it was held that where the mortgagor (owner) installed "machines adapted to the purposes of and used in a soft drink manufacturing and bottling plant, which were not fastened to the floor or walls by bolts or screws but were kept in place by their own weight and attached to pipes and wires supplying water and electricity with the intention of continuing to operate the plant in manufacturing soft drinks, and which were assessed and taxed continuously as part of the realty, constituted fixtures passing with the realty to the mortgagee as against the mortgagor."

The McCorkle case also held that "Although the question of whether machines installed in a manufacturing plant constitute fixtures is largely one of intent, such intent may be established where the machines were clearly adapted to (the realty), and were put by the owner of the machinery and the realty, to the use to which he devoted the realty and the installed machines as an entirety."

In the case of Wisconsin Department of Revenue v. A.O. Smith Harvestore Products, Inc., 72 Wis. 2d 60 (1976) it was held a silo, weighing 30 tons and consisting of 105 steel sheets, 7,000 bolts and sealant, and affixed to a 60-ton concrete base by numerous bolts was annexed to real estate. Where the owner of realty puts an article of property on a foundation especially prepared for the article and actually uses the article for the same purposes as the realty, this is conclusive evidence of intent to make permanent accession to realty.

**Future Bldg. & Loan Assoc. v. Mazz ochi et al. 107 N.J. Eq. 422 (1931)** The supplier of refrigerators, ranges, and cabinets to the builder of an apartment building executed a subordination agreement with the mortgagee of the builder to forego their mechanic's lien in favor of the mortgagee. The mortgagee foreclosed on the builder and the supplier wanted to remove the refrigerators and ranges claiming that they were personal property not subject to mortgage. The court held that if such property had not changed from personalty to realty, the supplier was estopped from denying that it had not. Material injury to the property upon removal also means material injury to the value of the structure of which the refrigerators and ranges are a part.

**Standard Oil Co. v. LaCrosse Super** Auto Services, In c., 217 Wis. 237 (1935) Tanks, pumps and concrete structures are held to be personal property removable by the tenant at end of the lease term.

**Old Line Life Insurance Co. of America v. Hawn 225 Wis. 627 (1937)** Buildings erected by the tenant on farm property were removable at end of the lease term.

**O'Malley et al v. U.S.A. 220 Fed. Suppl. 30 (1962)** The Federal Court followed Wisconsin Law in permitting farm buildings erected by the tenant to be removed at end of the lease term.

Auto Acceptance & Loan Corp. v. Kelm, 18 Wis. 2d 178 (1962) Where there was an agreement that the bar on the premises was part of the leasehold between tenant and landlord, erection of a new bar by the tenant without the landlord's approval became real property not subject to chattel mortgage.

**INTENTION OF THE PARTIES.** The intention test is a hard test to prove in court. Generally, it is thought of as what an average person would consider to be a permanent fixture. Wall to wall carpeting, whether over hardwood, concrete slab or masonite is considered by an average person as fixture and part of real estate. In some instances carpeting may be considered a fixture because of the physical annexation test.

Anglo-American Mill Co. v. Wis. Hydro-Electric Co. and Chetek Light and Power Co. 189 Wis. 120 (1926) A tenant had leased a building, and by agreement with the landlord was to be permitted to install a new 13,000 pound flour roller mill in place of an old one which said tenant would remove. After two years the tenant gave up the lease, left the machinery in place and later the landlord sold the premises to

the Wisconsin Hydro-Electric Co. There was an agreement between tenant and landlord that at the termination of the lease the new mill might be removed and the old machinery reinstalled.

This was not done and the question was, could the tenant's assignee to the rights in the new mill maintain an action against the owner of the real estate for replevin of the said new machine. The court held that "From all physical appearance it was part of the plant, and, in the absence of any notice on the part of a purchaser of the premises, title to the mill passed to the purchaser by virtue of the deed of conveyance."

The court held that as between tenant and landlord "the mill clearly retained its character as personal property. . . . In permitting the mill to remain upon the premises (the tenant) took the chance of losing his right to remove it if the premises were conveyed, and this right he did lose when the conveyance. . . was executed and delivered."

Shields v. Hansen, 201 Wis. 349 (1930) "The property when first leased, was entirely vacant, and it can be restored to its original condition by the removal of the tanks, building and concrete slab . . . so that the premises will be in identical condition that they were when leased."

"The common law with reference to trade fixtures has been much modified in this country, so that the question of attachment to soil and adoption for the purpose is not considered of so much importance as the intention of the parties at the time of the attachment."

"Accession to the realty must affirmatively appear, and the tenant needs no express stipulation in the lease to give him right to remove fixtures."

Century Holding Co. v. Pathe Exchange Inc., 192 N.Y. Supp 1. 380 (1922) A lease provided that alterations and improvements "except movable office furniture put in at the expense of the tenant" should remain as part of the premises after termination of the lease. Sectional and interchangeable movable partitions were installed in premises by tenant and were held to be a part of the "movable office furniture". It had been agreed between landlord and tenant that such removal would not result in injury to the building.

Wisconsin Department of Revenue v. A.O. Smith Harvestore Products, Inc., 72 Wis. 2d 60 (1976) In determining whether the annexor intended to make permanent accession to realty, the test to be applied is not the subjective intent of the actual annexor, but rather the objective intent of a hypothetical, reasonable person under similar circumstances. It was held that the objective intent of a hypothetical farmer in purchasing a silo was to create a permanent fixture which was not affected by facts supporting the defendant's contention that silos were financed under the Uniform Commercial Code as personalty and sometimes were traded in, since subjective agreements between the annexor and another had no bearing on the objective test and evidence of trade-ins supported the conclusion of permanence.

# APPLICATION OR ADAPTATION TO THE USE TO WHICH THE REALTY IS DEVOTED. Personal property designed for and used in the "normal use" of a parcel of land may be classified as a

fixture. Physical, permanent attachment is not always necessary for personal property to become a fixture to the real estate. Storms and screens specifically built for a house, a built-in oven which merely sits in a cabinet specially built to hold it, house keys and church pews are some common fixtures that meet this test.

Brunswick-Balke-Collender Co. v. Franzke-Shiffman Realty Co. et al, 211 Wis. 659 (1933) Evidence showed that bowling alleys were placed in a building built expressly for such purpose and not usable without such alleys, but also hinged the decision on the fact that they were built into the building to remain a permanent part of it and were attached to the building by screws and nails and only removable

by sawing them into pieces and removing the screws and nails, and that this was sufficient to support a finding that they were so affixed to the realty as to become a part thereof. The court went on to say that the fact that bowling alleys are commonly treated as personal property in dealings does not overcome the above presumption (that they should be considered as realty).

American Laundry Mac hine Co. v. Larsen, et al, 217 Wis. 208 (1935) In reference to personal property which is attached to the realty and adopted to the use in which the realty is devoted, the fact that such property is subject to a chattel mortgage does not guarantee that it cannot be classified as part of the real property.

Wisconsin Department of Revenue v. A.O. Sm ith Harvestore Products, Inc., 72 Wis. 2 d (1976) It was held that inasmuch as the purpose of a silo weighing 30 tons and consisting of 105 steel sheets, 7,000 bolts and sealant was to store and process fodder into silage, the silo was adapted to the same use that the realty was devoted.

**TIME ELEMENTS.** In addition to the three tests of a fixture, time often plays an important part in determining the ownership of a fixture.

**Phelps v. Ayers, 142 Wis. 442 (1910)** It was held that if a lessee surrenders possession of the premises before removal of a fixture without an express reservation of the right of removal, ALL RIGHTS TO REMOVAL ARE LOST. The law implies in such case that the lease and the use and occupation of the premises thereunder constitute a consideration compensating the lessee for the cost of adding the fixture to the land, and can afford no relief if the lessee sustains a loss by omission to remove it.

Hansen v. Ryan, 185 Wis. 566 (1925) Where the plaintiff leased a portable garage to the tenant without the defendant's (landlord) knowledge, failure to remove such portable garage on surrender of the possession of premises by the tenant at expiration of the lease does not forfeit the right of the plaintiff to remove the portable garage. The defendant, (landlord) is not a purchaser for value without notice.

Anglo-American Mill Co. v. Wis. Hy dro-Electric Co. and Chetek Light and Power Co., 189 Wis. 120 (1926) The tenant had the right to remove the mill at termination of the lease, which the tenant failed to do. The assignee of the tenant had no right to remove the mill after the landlord had sold to the purchaser for value.

#### UNIFORMITY OF ASSESSMENTS

The assessor is required to value all real estate "at the full value which could ordinarily be obtained therefor at private sale" (s. 70.32, Stats.), and personal property "at their true cash value" (s. 70.34, Stats.). The courts have interpreted these statutes to mean that the valuation must be completed in a uniform manner, but the assessed value placed on the roll may be a fraction of the market or cash value. When the assessed value is less than the market or cash value, the assessor must use the same percent of market value for all classes of real estate as well as all items of personal property. See Section I, Article VIII of Wisconsin Constitution as to uniform treatment of property taxation.

Marsh v. Board of Supervisors of Cla rk County, 42 Wis. 502 (1877) "The exercise of taxing power must be upon a uniform rule; and it is only upon an equal assessment, as the foundation of uniform apportionment, that the taxing power can be put in operation. . . . The constitution clearly implies uniform assessment of values as an essential prerequisite to taxes upon property . . . and such a tax, to be valid under the constitution, must proceed upon a regular, fair, and equal assessment of the property to be taxed, made by the officers, in the manner and with the securities and solemnities provided by statute."

**State of Wisconsin ex rel. Wayne Schilz and Lela I. Schilz v. Town of Darien BOR**, Wisconsin Court of Appeals, District II, Docket No. 96-0722-FT, June 26, 1996. Under sec. 70.32(1), Wis. Stats., real property must be assessed based upon an assessor's "[a]ctual view or from the best information that the assessor can practicably obtain, at the full value which could ordinarily be obtained therefor at private sale. In determining the value, the assessor shall consider . . . recent arm's-length sales of reasonably comparable property; and all factors that, according to professionally acceptable appraisal practices, affect the value of the property to be assessed."

A fair market value assessment must reflect the amount the property could be sold for in the open market. State ex rel. Levine v. Board of Review, 191 Wis. 2d at 372, 528 N.W. 2d at 427 (1995).

Unrefuted evidence shows the sewerage facility's presence reduced the value of the Schilzes' property by ten to twenty percent.

The assessor failed to consider the impact of the facility on the property's fair market value.

The assessor testified he considered two methods in valuing the Schilzes' property: (1) adjustment of all residential property by the same formula using a multiplier and (2) cost of replacement less depreciation. Neither method considered a highly relevant feature of the property: the neighboring sewerage treatment facility.

Although the Schilzes' concerns regarding odor and the knifing of sludge depend on the future operation of the facility, a fair market value assessment could not simply ignore the presence of the facility.

The Schilzes' concerns imitate the same concerns of a prospective purchaser of the property in a private sale.

The assessor failed to consider "all factors that ... affect the value of the property to be assessed." (sec. 70.32(1), Wis. Stats). The Board approved an assessment that did not comply with sec. 70.32(1), Wis. Stats

**State ex rel. Robert A. Levine, Ileen K. Levine, Russell Yale and Susan Yale v. Board of Review of the Village of Fox Poin t**, Wisconsin Supreme Court, 191 Wis.2d 363 (1995), Docket No. 93-0249, March 14, 1995. Must taxpayers whose properties were assessed at fair market value, but who object to their assessments on the grounds that other properties in the district were underassessed, present evidence that at least two percent of other properties in the tax district were underassessed?

The assessor clearly failed to use the best information available when he ignored the purchase price of certain older properties in assessing their value. The Wisconsin Constitution and sec. 70.32(1), Wis. Stats. require that property be assessed uniformly using the best information that the assessor can obtain. The assessor must value property involved in a recent arm's-length sale at its purchase price.

By using arbitrary and improper considerations in making the assessment, the assessor violated sec. 70.32(1), Stats., and committed an error of law.

In this case, the assessor admitted that he did not rely on sale prices of certain older properties and that he used an "arbitrary" method for assessing older homes that resulted in their being assessed for an amount that was dramatically less than their subsequent sale values.

The decision in *Walthers* is not a "bright line" (strictly construed) two percent rule for determining whether taxpayers have met their evidentiary burden. Such a rigid rule would place an onerous burden on taxpayers who live in populous districts and a large financial burden on those who live in small districts.

In Walthers the taxpayer argued that the assessed value of his property was too high relative to the assessment of certain other properties in the district. The only evidence presented was testimony that nine other properties in the district were assessed at a lower value. No evidence was presented to show that the assessor used an arbitrary method or that improper considerations influenced the valuation. Nor did the taxpayer show the properties were assessed below market value or were comparable. The Walthers court sought to prevent taxpayers from selectively picking a few lower assessments and then complaining that their property was overassessed. The two percent figure was used as a method of underscoring the inadequacy of the evidence in that case and is tied to the facts of that decision.

The Levines and the Yales introduced ample evidence that improper considerations influenced the valuation of older properties in the tax district. It is difficult to fashion a remedy in this case in order to satisfy the mandate of uniformity. Ordering the board to reassess the entire district for each of the years in issue would be too costly.

The Court, despite acknowledging that the action is at odds with the statute, ordered the Board to reassess the taxpayers' properties to harmonize with the lesser assessed values of older comparable properties.

State ex rel. Walthers v. Jung, 175 Wis. 58, 183 N.W. 986 (1921) "A taxpayer has no complaint when a valuation which could ordinarily be obtained therefor at private sale is placed upon his property, unless there is such a general undervaluation of the other property of the assessment district as will result in an excessive tax as to him."

**State ex rel. Baker Mfg. Co. v. City** of Evansville, 261 Wis. 599, 53 N.W. 2d 79 5 (1952) Section 70.32, Stats., requires real property to be valued at the "full value" which ordinarily could be obtained at a private sale. Section 70.34, Stats., provides that articles of personal property shall be valued at their "true cash value." The court said, "In each class of property they presuppose a value at which a willing buyer and willing seller would deal."

The city claimed that there is a uniformity of taxation if one fraction of true value is applied to real estate and another fraction applied to personal property as long as there is uniformity within the class of property. The court viewed Section 1, Article VIII of the Wisconsin Constitution, to require uniformity of taxation, according to the value of real and personal property without distinction. To assess real property at a different fraction of the value than personalty is error, discriminatory, and not in compliance with the constitution or with ss. 70.32 and 70.34, Stats.

Knowlton v. Board of Supervisors of Rock County, 9 Wis. 410 (1859) "when property is the object of taxation, it should all alike, in proportion to its value, contribute toward paying the expense of such benefits and protection. These are plain and obvious propositions of equity and justice, sustained as we believe by the very letter and spirit of the constitution. Its mandate, it is true, is very brief, but long enough for all practical purposes; long enough to embrace within it clearly and concisely the doctrine which the framers intended to establish, viz: that of equality. 'The rule of taxation shall be uniform,' that is to say, the course or mode of proceeding in levying or laying taxes shall be uniform: it shall in all cases be alike. The act of laying a tax on property consists of several distinct steps, such as the assessment or fixing of its value, the establishing of the rate, etc.; and in order to have the rule or course of proceeding uniform, each step taken must be uniform. The valuation must be uniform, the rate must be uniform. Thus uniformity in such a proceeding becomes equality; and there can be no uniform rule which is not at the same time an equal rule, operating alike upon all the taxable property throughout the territorial limits of the state, municipality or local subdivision of the government, within and for which the tax is to be raised."

State ex rel. Boostrom v. Board of Review, Town of Linn, Walworth County, 42 Wis. 2d 149, 1 66 N.W. 2d 184 (1969) Evidence established that a reassessment was not made upon the statutory basis and there was a pattern of unequal underassessment of agricultural land as contrasted to residential land which resulted in an unequal burden of property taxation.

**Town of Menominee v. Skubitz 53 Wis. 2d 430, 192 NW 2d 887 (1972)** Section 70.17, Stats., allowing improvements on leased lands to be assessed as either personalty or real property does not violate the constitutional "uniformity rule" on theory that real property is assessed at full value which could ordinarily be obtained therefor at private sale while personal property is assessed at true cash value, in absence of any contention that town had used different fractions in assessing the two classes of property.

**Dean v. Gleason, 16 Wis. 1 (1862)** An agreement among the assessors of a district that they will assess all property at about one-third its value, if faithfully carried out, works no injustice to the taxpayers of the district, and furnishes no reason why equity should interpose to restrain the collection of the tax.

State ex rel. Hensel: Scotty Smith Construction Co. v. Town of Wilson, Sheboygan Co unty, 55 Wis. 2d 101 (1972) "Under the rule of uniformity, the appellant should be allowed, as here, to demonstrate that, despite the fact that he has paid a fair price for the property, the assessments of comparable property were significantly lower and that this amounted to a discriminatory assessment of this property. . . .

The court must determine not only that the assessment is based upon fair market value of the real estate, but also that the assessment does not discriminate against a property owner even though his property has been acquired at a recent sale. . . .

The factual record in this case was completely developed before the town Board. The board took evidence relating to the comparable value of other property in the area. Thus, while the trial court affirmed the review board on too narrow a basis, there is still a full evidentiary record on the issue of comparable value to allow this court to review the record and determine if the evidence supports the trial court's determination.

The 4.6 western acres of appellant's land are assessed at a rate in excess of \$1,000 per acre, while the eastern 5.6 acres are assessed at the rate of \$200 per acre. The entire parcel is agricultural land actually used for farming (both before and after the recent sale), although the western 4.6 acres are zoned for commercial use. The trial court, in reviewing the same evidence as it relates to the 1968 assessment, found that the land involved in this case was disproportionately assessed because of its zoning. It should be noted, however, that other farm land not assessed at this high rate was also commercially zoned. . . .

As we have noted, the precise question in this case is not how the land was evaluated-that was based on the 1969 sale-but how the property was assessed once the evaluation was made. How were other lands of comparable location, zoning and use assessed? Extensive evidence was produced before the review board that shows beyond any question that other land which was used for farming was located in the same area, and that some of this land had the same zoning as appellant's land, yet it was assessed at between \$80 and \$400 an acre as compared with the assessment of part of appellant's land at the rate of \$1,000 an acre. . . .

There is no question but what other comparable lands in the immediate area were not assessed at anything like a comparable figure. . . .

There is no question that the assessment was improperly made and in violation of the rule of uniformity. The fundamental equity of the entire real estate property tax is based on the fairness of the assessment procedures, both as to the evaluation and the subsequent assessment."

Gottlieb v. City of Milwaukee, 33 Wis. 2d 408, 147 N.W. 2 d 633 (1967) Section 66.409(1), Stats., authorized any local governing body to adopt an ordinance to allow a partial exemption of real property for up to 30 years where owned by a redevelopment corporation. This meant that such corporation would pay less than the full property tax which would normally be due regarding such property. This statute was held to be unconstitutional because it violated the uniformity requirements of Article VIII, Section 1 of the Wisconsin Constitution.

"For reasons that the legislature considered sufficient, the property of the redevelopment corporation is given preferential treatment and bears less of its tax burden on the true ad valorem basis than does other property. This law accomplishes its intended, but constitutionally prohibited, purpose—the unequal taxation of property. Property taxes where such a freeze is in force are not uniform in their impact on property owners. Such lack of uniformity is accomplished by a prohibited partial exemption from taxation. While it may be conceded, as contended by respondent, that, if the law accomplishes its purpose, new building may be stimulated and the tax base broadened to the extent that at some time in the future taxpayers not covered by the freeze might be benefited, nevertheless, the fact remains undisputed and undisputable that, if redevelopment corporations are assessed at a figure less that which would be assigned to other taxpayers holding equally valuable property, other taxpayers will be paying a disproportionately higher share of local property tax. This is not uniformity."

The determination that a partial exemption for urban redevelopment corporations is unconstitutional has placed a cloud over the constitutionality of s. 70.105, Stats., (assessment freezes) and s. 70.11(24), Stats. These statutes, however, have not been tested in the courts. NOTE: ss. 66.409(1) and 70.11(24), Stats., have been repealed; however, the rationale of this decision still applies to s. 70.105, Stats.

#### **EXEMPTIONS OF PROPERTY**

#### General

The largest portion of the court cases and legal opinions dealing with property tax concern the assessability of property. The assessor begins with the premise that all property both real and personal, is assessable. The only exceptions to this premise are the specific exemptions allowed by the legislature. The courts have interpreted exemptions strictly against the taxpayer, it is up to the individual requesting an exemption to prove that the property fulfills all the exemption requirements.

Wisconsin Central R. Co. v. Taylor County, 52 Wis. 37, 8 NW 833 (188 1) The power to prescribe what property shall be taxed necessarily implies the power to prescribe what property shall be exempt.

State ex rel. Thomson v. Giessel, 265 Wis. 207, 60 NW 2d 763 (1953) The legislature, subject only to constitutional restrictions and limitations, may exempt property from taxation and limit exercise of taxing power of municipal corporations.

State ex rel. Wisconsin Allied Truck Owner's Ass'n. v. Public Service Commission of Wisconsin, 207 Wis. 664, 242 NW 668 (1932) Legislature can exempt an entire class of property from taxation, and make such class very narrow.

State ex rel. Dane County Title Co. v . Board of Review, City of Madison, 2 Wis. 2d 51, 85 NW 2d 864 (1957) All presumptions are against exemption from taxation and exemption will not be extended by implication.

Tax exemptions are matters purely of legislative grace and one claiming such an exemption must point to an express provision granting such exemption and thus bring oneself clearly within the terms thereof. The basis for allowing an exemption can be found in one of the four criteria listed below.

- 1. **Ownership.** The property must be owned by an individual or group that is exempt from property tax such as the federal government.
- 2. **Use.** The property must be used by an individual or group that is exempt from property tax such as the personal property used by a nonprofit hospital.
- 3. **Taxes collected through other sources.** If the property is taxed through sources other than property tax, it is exempt from property tax. Common examples of this include: some occupational taxes, motor vehicles, and mobile homes subject to a parking fee.
- 4. **Ownership and use.** Sometimes property must be owned and used by the same individual or group to qualify for exemption, such as property owned and used exclusively by a labor organization.

First National Leasing Corp. v. City of Madison, 81 Wis. 2d 205, 260 NW 2d 251 (1977) Equipment leased by a corporation to a hospital was "used exclusively" by the hospital within the meaning of s. 70.11(4m)(2), Stats., and was, consequently, exempt from property tax assessment. The municipality's position was that the property was not "used exclusively" for hospital purposes because the leasing company does business for profit, takes depreciation on the leased property for income tax purposes, and has put the property up as collateral on a loan. In enacting the exemption, the legislature set as the only criterion that the property be "used exclusively" by a hospital; no weight was given to ownership or

21.7-1 Revised 12/10

incidents of ownership, such as the right to take depreciation or use the property as loan collateral. Personal property is "used exclusively" for hospital purposes when it is in possession of the hospital and is operated only by authorized hospital personnel and only in connection with the regular activities of a hospital. It is irrelevant that an owner derives a profit or secures a benefit from the ownership. What is relevant is the fact that property is physically used exclusively by a hospital.

Men's Halls Stores v. Dane County, 269 Wis. 8 4, 69 NW 2 d 213 (1955) Plaintiff, which was a nonstock corporation whose members were students occupying a men's dormitory erected and owned by the University of Wisconsin and which was engaged in selling merchandise in a store in the dormitory to occupants of dormitories was not exempt from personal property taxation as an educational association which was an integral part of an educational institution, even though students who operated the store received experience and training of some educational value and corporate articles provided that profits would be used for literary and educational purposes beneficial to students occupying dormitories and that upon dissolution of the corporation its assets would go to the Men's Halls library.

The court felt that the main function was the selling of merchandise and only a very few people received any educational benefit. This was compared to publishing the student newspaper, where those publishing the paper as well as those purchasing the paper received the educational benefits.

It is use of property and not purpose of income therefrom that determines taxability of property which is asserted to be exempt from taxation.

#### PROPERTY OF THE STATE

Section 70.11(1), Stats., exempts all state owned property from property tax except for land sold on land contracts and land devised to the state while allowing the grantor or others the benefit of the land. The exempt status of acquired property depends on the date the property was acquired. The controlling date for determining the taxability of newly acquired land by the state is the January 1 assessment date.

- **20 Opinion of Attorney General 352, (1931)** Under a land contract to the state deferring the right of possession until the following year, the vendor was obligated to pay taxes for the year the vendor remained in possession but if the vendor failed to pay such taxes the county could collect them from the state under s. 74.57, Stats., by filing a claim with the land commissioners, and the state would have cause of action against the grantor for breach of warranty against encumbrances.
- **1912 Opinion of Attorney General 989** Lands held by the state under a contract of purchase by which the state agreed absolutely to pay for such land, was not taxable even though the state contracted with the vendor to pay all taxes assessed on the land.
- **20 Opinion of Attorney General, 1202 (1931)** Where the sale of escheated property was made by the commissioners of public lands, title did not pass until the entire purchase price was paid and deed issued, and such property was not taxable so long as the title thereto remained in the state although the purchaser had made a down payment on the purchase price.
- **F. F. Mengel Co. v. Village of North Fond** du Lac, 25 Wis. 2d 611, 131 NW 2d 283 (1964) Steel which was used in the construction of a highway under contract with the state but which had not been accepted by state or paid for so as to be appropriated by the state was not exempt from personal property taxes assessed by the village in which the steel had been unloaded. The grounds for the exemption request had been that it was impressed with trust for use and benefit of the state.

21.7-2 Revised 12/10

## MUNICIPAL PROPERTY & PROPERTY OF CERTAIN DISTRICTS, EXCEPTION

Section 70.11(2), Stats., exempts from property tax "Property owned by any county, city, village, town, school district. . . ." Ownership is the deciding factor with municipal property exemption. This section goes on to state that "any residence located upon property owned by the county for park purposes shall not be exempt. . . . this exemption shall not apply to land conveyed after August 17, 1961, to any such governmental unit or for its benefit while the grantor or others for his or her benefit are permitted to occupy the land or part thereof in consideration for the conveyance." This statement refers to the previously discussed concept of beneficial owner-ship. The courts have decided in both the *Shoup Voting Machine* and *Mitchell Aero* cases that use and control of property, not necessarily title, decide ownership for exemption purposes.

**4 Opinion of Attorney General 379 (1915)** Property owned by a city is exempt from taxation under s. 70.11(2), Stats., and the fact that the land is located in a different county from that of the city makes no difference.

City of Milwaukee v. Shoup Voting Machine Corp., 54 Wis. 2d 549, 196 NW 2d 694 (1972) Provision of the city charter allowing the city to lease, purchase, and hold real or personal estate sufficient for the convenience of its inhabitants, allowing it to sell and convey the same, and providing that the same shall be free from taxation was not repealed or superseded by the enactment of chapter providing the basis on which general property, both real and personal, may be taxed.

Voting machines leased by the city were exempt from taxation under provisions of city charter, since the charter provides that personal property leased by the city for the convenience of its inhabitants shall be free from taxation, and since the voting machines were personal property, were leased by the city, and were for the convenience of its inhabitants on election days.

The city was the beneficial owner of the voting machines for purposes of the state ad valorem tax, where, inter alia, the voting machines were leased to the city under a 10-year lease, where, at end of the first four years, the city could terminate with a 60-day written notice, where, after an initial 4-year period, that lease was deemed in effect for additional 2-year periods, where the lessor had no right to terminate the lease, and where the city had the option of electing to purchase the machines with the rental payments to apply on the purchase price.

The person who provided insurance was an important consideration in determining the beneficial ownership of the voting machines leased by the city, but it was only one of several factors to be considered and a disregard of it did not prevent a valid determination of beneficial ownership.

Mitchell Aero Inc v. City of Milwaukee, 42 Wis. 2d 656, 168 NW 2d 183 (1969) The word "owned" within the statute exempting from taxation property owned by any county means real or true ownership and not paper title only.

An airport tenant which had constructed hangers at its own expense on land leased from the county had sufficient "ownership" to sustain taxation of hangers by the city, notwithstanding the facts that legal title to the hangers was in the county, that no modification of hangers could be performed by the tenant without written consent of the county, and that use of the hangers was restricted by lease and subject to approval of the airport director. Such control as the county keeps over these hangers is not indicative of true ownership but concerns the operation of the airport.

21.7-3 Revised 12/10

# EDUCATIONAL, RELIGIOUS AND BENEVOLENT INSTITUTIONS; WOMEN'S CLUBS; HISTORICAL SOCIETIES; FRATERNITIES; LIBRARIES

Many of the legal questions about exemptions deal with the interpretation of Section 70.11(4), Stats. The following court cases and legal opinions are designed to serve as a guideline for the assessor. The assessor should also review the material in Chapter 22.

Whether a property qualifies for exemption depends on the specific facts regarding each property. The assessor must determine exemptions on a case-by-case basis.

#### **EDUCATIONAL**

Engineers and Scientists of Milwaukee, Inc. v. City of Milwaukee, 38 Wis. 2d 550, 157 NW 2d 572 (1968) The property was owned by a nonprofit, nonstock corporation. The purpose of the organization was the continuing education and professional advancement of engineers and scientists. The court ruled that such activities are not "traditional" educational activities, and therefore, the organization is not exempt.

National Foundation v. Brookfield, 65 Wis. 2d 263 (1974) To qualify as an "educational association", an organization must meet five criteria:

- 1. It must be an educational association.
- 2. The property must be owned and used exclusively for the purpose of the association.
- 3. The property must be less than 10 acres.
- 4. The property must be necessary for the location and convenience of buildings.
- 5. The property must not be used for profit.

**International Foundation v. City of Brookfield, 100 Wis. 2d 66,** 301 N.W. 2d 175 (1981) The Supreme Court upheld an Appeals Court ruling that the foundation organized to educate trustees of employee welfare and pension plans is not engaged in "traditional" education. Therefore, it is not entitled to exemption as an education association.

"Traditional" education includes systematic instruction, formal or informal, directed to an indefinite class of persons; benefits the general public directly; is of a nature that would ordinarily be provided by the government in that it lessens the government burden; and is the primary, rather than incidental, purpose of the organization. "Traditional" education does not include continuing education or education for the professional advancement of its members.

Janesville Community Day Care Center, Inc. v. Spoden, 126 Wis. 2d 231 (1985) This case involved a non-profit day care center that sought exemption as an educational association. It made daily use of structured instructional programs. These programs were administered by a staff of teachers who had post-secondary education in early childhood training. In addition, an educator from the Janesville school system testified to the educational value of this educational program.

The court ruled that the Day Care Center met the five criteria for exemption as an "educational association" including providing "traditional" educational activities.

21 7-4 Revised 12/10

**Kickers of Wisconsin, Inc. v. City of Milwaukee**, Wisconsin Court of Appeals, District I, Docket No. 94-2140, October 17, 1995.

Appeal and cross-appeal from the Circuit Court for Milwaukee County: Affirmed. Does Kickers of Wisconsin, Inc. (Kickers), a youth soccer association, qualify as an "educational association" entitled to property tax exemption under sec. 70.11(4) Wis. Stats?

In considering whether Kickers is entitled to an exemption under sec. 70.11(4), Stats., we are guided by certain principles:

"Taxation is the rule and exemption from taxation is the exception. Tax exemption statues are matters of legislative grace and are to be strictly construed against the granting of an exemption. A strict construction does not mean the narrowest possible reading, however. Rather, the statute should be construed in a 'strict but reasonable' manner. The party claiming the exemption must show the property is clearly within the terms of the exception and any doubts are resolved in favor of taxability."

Trustees of Indiana Univer. v. Town of Rhine, 170 Wis. 2d 293, 299, 488 N.W. 2d 128, 130 (Ct. App. 1992) (Citations omitted). Further, "[a]n exemption from taxation must be clear and express. All presumptions are against it, and it should not be extended by implication." Janesville Community Day Care Ctr., Inc. v. Spoden, 126 Wis. 2d 231, 233, 376 N.W. 2d 78, 80 (Ct. App. 1985) (citation omitted). Finally, "the burden of proving an entitlement to a tax exemption is on the party seeking the exemption." Friendship I, 181 Wis. 2d at 219, 511 N.W. 2d at 350.

To qualify for the property tax exemption under sec. 70.11(4), States., Kickers must satisfy five criteria. We conclude that Kickers does not qualify as an "educational association." A two-step test determines whether Kickers is an "educational association."

Step One: The organization and its property must be substantially and primarily devoted to educational purposes. Although Kicker's activities do indeed carry important educational values in many ways, their programs, as measured by their own summary judgement submissions describing its programs, conclude that Kickers is "substantially and primarily devoted to" recreational purposes.

Step Two: The organization's educational activities must be "traditional," in the sense that their benefits are in the general public interest and are available to an indefinite class. Although Kickers provides carefully structured programs comparable to those that the Wisconsin Department of Public Instruction requires of public school physical education programs, and although that may further support Kicker's undisputed claim to educational value for its programs, that does not qualify Kickers as an educational association any more than a school's physical education department, independent of the school's other programs and academic curriculum, would necessarily qualify as an educational association. The trial court correctly granted summary judgement to the City.

#### **RELIGIOUS**

**13 Opinion of the Attorney General 291 (1 924)** A parsonage owned and occupied by a minister is not exempt from taxation. The parsonage must be owned by the church to be exempt from property tax.

State ex. rel. State Association of Y.M.C.A. of Wisconsin v. Richardson, 197 Wis. 390, 222 NW 222 (1928) The 10 acre exemption for a religious association applies to each municipality in the State.

21.7-5 Revised 12/10

Madison Particular Council of St. Vincent De Paul Society v. Dane County, 246 Wis. 208, 16 NW 2d 811 (1944) The Society consists of members of the Roman Catholic Church. Its purpose is to provide necessities without cost to poor persons who are unable to pay for them, and its net income is devoted wholly to that end.

The Society receives gifts of clothing, furniture, and discarded articles of all sorts. The articles are distributed to the poor so far as they have need for the articles. The articles not required by the needy are sold to the public. The proceeds of these sales and any contributions are used to buy articles not contributed for which poor persons have need.

The court ruled that such sales to the public were "incidental" and the proceeds of the sales were used to further the Society's religious or benevolent purpose. Therefore, the property is exempt.

**Evangelical Alliance Mission v. Williams Bay, 54 Wis. 2d 187, 194 NW 2d 646 (1972)** Under Section 70.11(4), exempting property owned and used for housing for pastors and their ordained assistants, members of religious orders and communities, and ordained teachers, "housing" means shelter or lodging.

A religious association owned a duplex house and two lots. It was used for rest and recreation of missionaries and employees of the Mission. This qualifies for exemption as "housing."

Midtown Church of Christ, Inc. v. City of Racine, 83 Wis. 2d 72, 264 NW 2d 281 (1978) A parsonage occupied by a pastor's widow is not exempt from property taxes. Section 70.11(4), Stats. exempts church-owned property that is not used for profit and that is occupied by pastors, their ordained assistants, members of religious orders and communities, or ordained teachers.

The church contended that the pastor's widow met this criteria because the church designates all of its members "missionaries" or "members of a religious order and community." Including all members of the church would be inconsistent with the statutory purpose of exempting housing occupied by persons whose employment is integral to the functioning of the church.

Wauwatosa Ave. United Methodist Church v City of Wauwatosa, Wisconsin Court of Appeals, District 1, Appeal No 2009AP202, October 6, 2009

Circuit Court ruling was upheld. Property housing a church custodian does not qualify as exempt property. Only property used as housing for the four categories of persons listed in the statute is exempt. The categories are pastors, their ordained assistants, members of religious orders and communities, and ordained teachers.

The appeals court also upheld the circuit court ruling that the onus for proving exemption status is on the property owner and that the city's failure to include the property on the roll in previous years did not change the fact that it should be taxable.

The appeals court also ruled that Sec 74.35 Wis. Stats. relates exclusively to the procedure for obtaining a return of tax money paid and is not a procedure for determining whether a property is taxable or exempt.

**Oshkosh v. Graf, Ct. App., Dist. II, Case No. 82-215 (1982)** Taxpayer argued that his chiropractic personal property had been given to a church (he founded) and was exempt religious personal property under Section 70.11(4), Stats. The court disagreed on the basis that no gift to the church had occurred because he never relinquished his control over the property which he continued using in his practice.

21.7-6 Revised 12/10

**Dominican Nuns v. City of La Crosse, 142 Wis. 2d 577 (1987)** The order maintained a convent on the property from 1953 to December, 1983, when it moved its headquarters and all its members to new facilities in another part of the country. The order continued to maintain heat and electric service at the property and arranged for its continued maintenance until it was sold on December 31, 1985. The assessor placed the property on the assessment roll for the years of 1984 and 1985.

The order argued that the property was exempt as "exclusively used" for religious purposes because: (1) it stored some maintenance tools and lawn implements there; (2) it retained a groundskeeper to maintain the property; (3) it had the property listed for sale; and (4) it maintained a mortgage on the property.

The court ruled that the property was not being "used" for any of the order's regular activities or benevolent purposes. Heating the property, keeping it in repair, listing it for sale, and maintaining a mortgage did not make the property "exclusively used" for religious purposes. The former convent was vacant, and premises which are "wholly vacant and unoccupied" do not qualify for exemption.

#### **BENEVOLENT**

Methodist Episcopal Church Baraca Club v. City of Madison, 167 Wis. 207, 167 NW 258 (1918) A church organized a club to provide for Bible study and to promote religious, social, and moral culture. It maintains a clubhouse as a home for its members and also serves meals. The club rented rooms to nonmembers when not desired by members and operated a public cafe.

Its benevolent activities consisted of securing positions for a few young men and in furnishing an inconsequential number of free meals. The court stated that this was insufficient to qualify as a benevolent association. The dominant purpose of the club was to furnish a home and meeting place for its members. While this purpose was laudable and wholesome it was not considered benevolent.

Catholic Woman's Club v. City of Green Bay, 180 Wis. 102, 192 NW 479 (1923) In determining whether an organization qualifies for exemption under Section 70.11(4), Stats., it must not only be judged by its declared objectives, but also by what it actually does.

Sisters of St. Joseph v. Plover, 239 Wis. 278 (1941) A benevolent institution does not lose its exemption on the ground that it attempts to operate at a profit. But as the profit made by these institutions, if any, is payable to nobody, but is only turned back into improving facilities or extending the benevolence in which the institutions are primarily engaged, the profit element becomes immaterial.

**Prairie du Chien Sanitarium Co. v. Prairie du Chien, 242 Wis. 262 (1943)** To qualify for exemption, an association claiming to be a "benevolent association" must use its property so that it is free from any connection with profits accruing to those owning it.

A group of doctors owned a hospital. The doctors receive no salary from the hospital. However, they receive rent free use of offices and other hospital facilities. The articles of incorporation say that the institution is a benevolent association.

The court denied the exemption. It ruled that the hospital was maintained for the convenience and profit of the managing doctors in the practice of their profession. The articles of incorporation do not control whether the association is exempt. The actual financial setup of the hospital determines if the property meets the criteria for exemption.

21.7-7 Revised 12/10

**Hahn v. Walworth County, 14 Wis. 2d 147 (196 1)** An individual held title to the property as a trustee for a corporation. The corporation is a nonprofit educational and benevolent association incorporated under the laws of another state. The corporation is considered the beneficial owner of the property. If the association meets the requirements of Section 70.11(4), Stats., it is entitled to exemption as an educational and benevolent corporation.

Milwaukee Protestant Home for the Aged v. City of Milwaukee, 41 Wis. 2d 284, 164 N .W. 2d 289 (1969) To qualify for exempt status as a benevolent association, three tests must be met: 1. The organization must be a benevolent association. 2. The property must be used exclusively for the purposes of such association. 3. The real and personal property must not be used for pecuniary profit.

The Milwaukee Protestant Home had operated since 1884 "to own and operate a residence and nursing home for aged persons and to do and perform any and all acts as may be necessary to the furtherance of such purposes." Its articles of incorporation provided that no part of its net earnings shall be used for the benefit of or be distributable to its members, directors, officers or any private shareholders or individual.

In 1963, it opened an addition partially funded by a loan from its endowment fund. To repay this loan, initial residents of the addition were required to pay a founder's fee plus a monthly occupancy charge. These proceeds are to be paid into the endowment fund to cover the outstanding loan and the annual operating expenses.

The court found that the operating of a non-profit retirement home for the aged is a benevolent purpose. The property is used exclusively for the purposes of the organization.

The challenge is does the fact that the founder's fee and occupancy charges exceed the present operating costs of the addition mean that the addition is operating "for pecuniary profit"? The court ruled that the founder's fee and the occupancy charges paid by the residents are used solely to carry out the corporate purpose: i.e., operating a home for the aged. In this case, the fact that there is some present margin of income does not make the organization taxable. Where there is no element of gain to anyone and where all of the net income is devoted exclusively to carrying on the benevolent purposes of the institution, there is not an operating for "pecuniary profit."

66 Opinion of the Attorney General 232 (1977) The Opinion commented on the criteria for exemption as a retirement home established by the Milwaukee Protestant Home case. The Milwaukee Protestant Home case established three criteria: (1) the organization must be a benevolent association; (2) the property must be used exclusively for the purposes of the association; and (3) the real and personal property must not be used for pecuniary profit.

The Opinion went on to state that in order to qualify as "benevolent", the persons benefited need not be objects of charity but the classification must have some limits, i.e., to help retired persons of moderate means live out their remaining years. Further, all phases of the operation of any such retirement home should have the common denominator of serving aged and retired persons. Also, there must be a significant age limitation as to occupant eligibility.

Bayview Foundation, Inc. v. City of Madiso n, Dane County Circuit Court, 161-054 (1978) The Bayview Foundation provides low cost housing to low and moderate income families under the Federal Housing Act. The rent paid by a given tenant is determined under a formula which considers the size of the family, the apartment, and the family's adjusted gross income. Families whose income is below a certain level pay a base rent with supplemental rent paid by HUD. No profit or dividend is paid to any officers or directors of the foundation. The assets of the corporation consist of less than 10 acres of land, buildings and land improvements, equipment for rental to tenants, furnishings, and maintenance

21.7-8 Revised 12/10

equipment. All of the assets transfer to the City at the time the mortgage is paid or if the corporation dissolves.

The term "benevolent association" has a broad meaning. The basic nature and dominant purpose of the organization determine whether it is benevolent. The purpose and operation of Bayview is benevolent under any reasonable construction of that term. Here it is undisputed that no profits are generated. No dividend or profit has ever been paid to anyone in connection with the operation of Bayview. The articles of incorporation preclude the officers and directors from receiving compensation for services, much less dividends or profits.

Therefore, the Bayview Foundation meets the tests of a benevolent association as outlined in *Milwaukee Protestant Home v. Milwaukee* and is exempt.

**St. John's Lutheran Church v. City** of Bloom er, 118 Wis. 2d 398 (198 4) The church organized St. John's Lutheran Foundation, Inc. to operate a home for the aged. The City argues that, because the residents do not receive rental discounts or services without charge, no benevolent aid is provided and the home is not entitled to exemption. In addition, the City argued that the facility is not exempt because it does not provide nursing care.

The court ruled that based on Milwaukee Protestant Home, the property is exempt. The fact that neither rental discounts, services without charge, benevolent aid, nor nursing services are provided does not change the benevolent purpose and character of the organization.

The failure to include the word "benevolent" in the articles of incorporation does not affect the exemption. It is the facts as a whole that determines whether the property is exempt.

The court also ruled that provision in the articles of incorporation for distribution of its remaining assets upon dissolution to one or more organizations which are exempt under Section 501(c)(3) of the Internal Revenue Code satisfies the requirement that the assets not be used for pecuniary profit. It is not necessary that these organizations also be exempt from property taxation.

**Deutsches Land, Inc., v. City of Glen dale,** Wisconsin Supreme Court decision, case number 96-2489, April 16, 1999. Deutsches Land sought review of the decision from the Court of Appeals that reversed the granting of exemptions from real property taxes by the circuit court.

Beginning in 1993, Deutsches Land sought an exemption from Wisconsin property taxes under section 70.11 of the Wisconsin Statutes.

Deutsches Land sought a full exemption for its soccer fields and Old Heidelberg Park and a 25% exemption for the Bavarian Inn building for the years 1993 through 1995. The City of Glendale denied the applications for exemption and Deutsches Land filed suit in the Milwaukee County Circuit Court. The court ruled Deutsches Land was entitled to a full exemption on the soccer fields and Old Heidelberg Park and a 25% exemption for the Bavarian Inn building.

Glendale appealed to the Court of Appeals and the decision was reversed. The Court of Appeals determined Deutsches Land did not meet the "used exclusively" requirement of Wisconsin Statute section 70.11(4). As a result, Deutsches Land could not receive an exemption for Old Heidelberg Park and the Bavarian Inn. Based on the same subsection, the court ruled there was no evidence in the record that the soccer fields were necessary for the location and convenience of any building that was exempt from taxation. The Court of Appeals held that Deutsches Land was not entitled to a real property tax exemption on any of its property.

21.7-9 Revised 12/10

Deutsches Land appealed to the Wisconsin Supreme Court to rule that it was entitled to an exemption from real property tax.

Deutsches Land is a non-stock, non-profit corporation that owns property on behalf of five other nonstock, non-profit cultural corporations devoted to advancing German culture including dancing, singing, camaraderie and soccer. The five non-stock, non-profit cultural corporations are the sole shareholders in a for-profit corporation the Bavarian Waldhaus Inn, Inc. that operates the Bavarian Inn a for-profit restaurant, bar, and banquet facility on the property.

Deutsches Land holds title to approximately 14 acres in Glendale for the benefit of the benevolent associations. The land has not been subdivided and is considered a single parcel. Deutsches Land treats the property as four lots, two of the lots have buildings. The other two lots, which are approximately five and one half acres, are used as soccer fields.

Deutsches Land did not offer sufficient evidence to support its requested exemptions from property taxes for the years 1993 through 1995. Deutsches Land must show its actual exempt use to sustain its burden of proof. A benevolent organization must detail its use of the property for tax assessors to determine what types of activities occur on the property.

Benevolent organizations may seek exemption from property tax for up to 10 acres provided they satisfy the conditions stated in the statute. Deutsches Land did not meet its burden of proof.

The taxation of property is the rule and exemption is the exception. The Supreme Court on previous cases has ruled that an organization must show three facts to qualify for a total exemption under Wisconsin Statute section 70.11(4). The organization must prove the following: 1) they are a benevolent organization; 2) it owns and exclusively uses the property, and 3) it uses the property for exempt purposes.

Deutsches Land is not entitled to an exemption on the soccer fields. Wisconsin Statute section 70.11(4) does not allow exemptions for "buildings necessary for the location and convenience of lands."

To determine if there is a partial exemption, organizations must meet the criteria set forth in the preamble to Wisconsin Statute section 70.11. The preamble lists the conditions under which exemption organizations may lease their property and maintain their exempt status. The conditions are: 1) if the lessor uses all of the leasehold income for maintenance of the leased property, construction debt retirement of the leased property or both and, 2) if the lessee would be exempt for taxation under this chapter if it owned the property. Deutsches Land is not an exempt organization, and is not entitled to a partial exemption for Waldhaus or the Bayarian Inn. Deutsches Land did not provide documentation to support its partial exemption claim.

Deutsches Land, Inc. v. City of Glendale, Wis. Court of Appeals, District I, Docket No. 96-2489, (1997) Is the real property necessary for the location and convenience of buildings and/or used exclusively by a benevolent institution. The Court determined the following.

- 1. There is no evidence in this record that Lots 1 and 4, the soccer fields, are "necessary for location and convenience" for any building that is exempt from taxation under s. 70.11(4) ("convenience" as used in s. 70.11(4) connotes a "condition factorable to achieving the function or purpose of a building or group of buildings"). Lots 1 and 4 are not exempt from taxation under s. 70.11.
- 2. Section 70.11(4), Stats., requires as a condition to the tax exemption it grants to "benevolent

21.7-10 Revised 12/10 associations" that the property be "used exclusively by" those benevolent associations and not for profit. This condition is not ambiguous; the term "exclusively" brooks no exceptions. The trial court did not address the exclusivity" issue.

Both the Bavarian Inn (Lot 2) and Old Heidelberg Park (Lot 3) are used by members of the public, who pay for that privilege. There is no dispute about this. The money collected from members of the public is paid to the for-profit corporation, Bavarian Waldhaus. There is also no dispute about this. Thus, neither Lot 2 nor Lot 3 is "used exclusively by benevolent associations", as is required by s.70.11(4), Stats.

3. Section.70.11(8) Stats., does not permit the tax-exemption apportionment as to the Bavarian Inn made by the trial court. First, by its own terms, s.70.11(8) "does not apply to property that is leased by an exempt organization to another person". Both the Bavarian Inn and Old Heidelberg park are leased to Bavarian Waldhaus, the for-profit corporation. Second, the preamble to s. 70.11 Stats., specifically requires as a precondition to the exemption of leased property that the lessee ":be exempt from taxation under this chapter if it owned the property." Bavarian Waldhaus would not be exempt from taxation if it owned the property. Lots 2 and 3 are not exempt from taxation under s. 70.11.

Columbus Park Housing Corporation v. City of Kenosha, Wisconsin Supreme Court, Case No. 02-0699, November 19, 2003 The Supreme Court reversed the Court of Appeals decision.

Kenosha raised three issues on appeal. However, the Supreme Court only addressed the following:

"(1) whether a benevolent association satisfies the lessee identity condition in the preamble of Wis. Stats., §70.11 when it rents property to low-income individuals participating in Section 8 of the Federal Fair Housing Act;...". The Supreme Court did not address the two remaining issues since Columbus Park did not satisfy the lessee identity condition in the preamble of Section 70.11.

Kenosha sought review of the Court of Appeals decision granting a summary judgment affirming Columbus Park's property tax exemption. Kenosha argued Columbus Park does not meet the lessee identity condition in the preamble to Wisconsin Statutes Section 70.11. Both parties agree that Columbus Park is a benevolent association under Wisconsin Statutes Section 70.11(14). The parties also agree the low-income tenants would not qualify for a property tax exemption if they owned the property.

The Court held Columbus Park did not satisfy the lessee identity condition in the preamble of Wisconsin Statutes Section 70.11. The property is taxable since the condition was not met. The Court stated when tax exemptions are reviewed, taxation is the rule and exemption is the exception as required by Section 70.109, Wis. Stats. The Court applies a "strict but reasonable" interpretation to exemption statutes.

The Court does not have the authority to determine policy related to property tax exemptions. Property tax exemptions "... exist purely by virtue of "legislative grace." **NOTE**: As a result of the Supreme Court decision, the legislature enacted 2003 Wisconsin Act 195. Act 195 changed the language in the introduction on Section 70.11 to read "... and except for residential housing,...". This language allows property leased for residential housing to maintain its property tax exemption.

Columbus Park Housing Corporation v. City of Kenosha, Case Number 259 Wis 2d 316, November 20, 2002 The Court of Appeal affirmed the Kenosha County circuit court decision that Columbus Park is entitled to tax exemptions for the properties in question. The City of Kenosha (Kenosha) has appealed to the Wisconsin Supreme Court.

21.7-11 Revised 12/10

The following question is before the Supreme Court, "Is a residential property that is owned by a benevolent association, but rented to qualified low-income tenants "exclusively used" by the benevolent association for purposes of the tax exemption set forth under Wisconsin Statutes Section 70.11?"

Columbus Park Housing Corporation (Columbus Park) a nonstock, nonprofit organization seeks exemption from 1998 and 1999 real property taxes for the properties it leases in Kenosha. Columbus Park owns 16 properties they rehabilitate and lease to low-income residents of Kenosha.

The Supreme Court has ruled that in order to qualify for exemption under Section 70.11(4), an organization must show that it:

- is a benevolent organization
- owns and exclusively used the property
- uses the property for exempt purposes

In addition, Section 70.109 the preamble to Section 70.11, allows exempt property to be leased under two conditions:

- the exempt organization must use the leasehold income for maintenance of the property, construction debt retirement or both
- the lessee would itself be entitled to an exemption if it owned the property

In 1999, four of Columbus Park's properties showed a positive net income. Kenosha contends Columbus Park didn't meet the requirements of Section 70.11 due to the positive net income. In addition, Columbus Park leases to nonexempt individuals, which does not meet the eligibility requirement for the exemption.

University of Wisconsin Medical Foundation, Inc. v. City of Madison, Appeal 02-1473, District IV, September 25, 2003 The Court of Appeals affirmed the circuit court's judgment dismissing the University of Wisconsin Medical Foundation, Inc. (Foundation) exemption claim.

The Foundation claims it is exempt from property taxes as:

- a benevolent association under Wis. Stat. Section 70.11(4) and as
- a nonprofit organization performing medical research, education of physicians or treatment of deserving destitute individuals under Wis. Stat., 70.11(25).

The University of Wisconsin established the Foundation in 1995 to improve the administration of the medical school. The Foundation is a non-stock, nonprofit corporation required to operate exclusively for charitable, education and scientific purposes. It is prohibited from carrying on a trade or business for profit and from distributing any earnings or profit for the benefit of any private individual.

In 1998, the Foundation purchased the Physicians Plus Medical Group for \$8,000,000 including seven clinics in Madison and a staff of approximately 225 doctors and 1,100 other employees. This acquisition made the Foundation one of the 10 largest practice groups in the nation. Approximately 98% of the patients paid for their treatment through personal funds, private insurance or government programs. The Foundation provided services at its Madison clinics at a reduced rate or free for 2% of their patients. Research and educational activities were carried out at some of the clinics, however detailed records on

21.7-12 Revised 12/10

these activities were not kept.

The Foundation requested property tax exemptions for 1998 and 1999 from the City of Madison (City) for its clinics, administrative buildings, parking facilities and personal property acquired when it purchased Physicians Plus. The City denied the request and levied property taxes of approximately \$900,000 per year on the properties and the Foundation paid the taxes. In 2000, the Foundation filed a claim against the City to recover the property taxes based on its claim that the properties should be exempt under Wisconsin Statutes Sections 70.11(4) & (25). The City moved for a summary judgment stating the Foundation did not use the properties "exclusively" for exempt purposes as required.

In making its decision the court stated real and personal property is presumed taxable under Wisconsin Statute Section 70.109. The Foundation did not meet their burden to prove the properties were used exclusively under Sections 70.11(4) or (25). The court granted the City's request for a summary judgment on the Foundation's claim for exemption under Sections 70.11(4) or (25).

Marshfield Clinic v. City of Eau Claire and Al Andreo, City Assessor, Wisconsin Supreme Court, 679 N.W. 2d 545 (Table), 2004 WI 50, April 20, 2004 The Supreme Court denied petition for review on April 20, 2004. Marshfield claims its health care clinics are exempt from property taxes under Wisconsin Statutes Section 70.11(4).

The Supreme Court denied the petition for review. The decision by the Court of Appeals stands, Marshfield does not meet the requirements for exemption from property taxes under 70.11(4) or 70.11(25), Wisconsin Statutes.

Marshfield Clinic v. City of Eau Claire and Al A ndreo, City Assessor, Wisconsin Court of Appeals, District III, Appeal Number 03-0411, December 9, 2003 The Court of Appeals affirmed the Eau Claire County Circuit Court decision denying Marshfield Clinic's request for a property tax refund. The Clinic has not proved it uses its property exclusively for benevolent purposes under Wisconsin Statutes Sections 70.11(4) and 70.11(25).

The Marshfield Clinic operates three health care clinics in Eau Claire. Marshfield is exempt from federal income taxes as a nonprofit corporation.

Marshfield filed suit against the City and the City assessor requesting a refund of property taxes for 2000 and 2001. Marshfield claims it is exempt from property taxes under Wisconsin Statutes Section 70.11(4). The Eau Claire Circuit Court denied the request and ruled Marshfield did not meet its burden to prove it is a benevolent association, it owns and exclusively uses its property, and uses its property exclusively for benevolent purpose.

#### NONPROFIT HOSPITALS

Section 70.11(4m)(a), Stats., exempts from the property tax real property owned and used, and personal property used exclusively for the purpose of any hospital of 10 beds or more devoted primarily to the diagnosis, treatment, or care of the sick, injured, or disabled, which hospital is owned and operated by a corporation, voluntary association, foundation, or trust, no part of the net earnings of which goes to the benefit of any shareholder, member, director, or officer.

This statute denies an exemption to any hospital which is operated principally for the benefit of or as an adjunct to the private practice of a doctor or group of doctors. In addition, any part of a nonprofit hospital that is used for commercial purposes, such as a doctor's office or a for-profit pharmacy, is taxable.

21 7-13 Revised 12/10

## St. Clare Hospital of Monroe, Wisc onsin, Inc. v. City of Monroe, Wisconsin Court of Appeals, District IV, Docket No. 96-0732, March 6, 1997. Decision affirmed.

St. Clare overstates the similarities between this case and the *St. Elizabeth* case. Unlike the *St. Elizabeth* case, St. Clare's clinic physicians receive variable compensation, supervise non-physician staff, and the clinic and hospital generate billing statements by two separate software systems.

"Doctor's office" is not a technical phrase that has a peculiar meaning in the law, but is defined according to its common usage as "the building where doctors have their offices." The type of services provided, the schedule of hours, and inpatient facilities were considered by the court to determine that the building is used as a "Doctor's Office."

The fact that the doctors at St. Clare do not own the medical practice, building, or equipment does not in itself remove the clinic from being defined as a "Doctor's Office."

The definitions contained in the "Hospital & Regulation Approval Act" and "Clean Indoor Air Act" are not helpful in determining whether the clinic is "used as a doctor's office for purposes of property tax exemption." Also, Wisconsin Statutes 70.11(4m)(a) does not provide that the word "hospital" has the meaning provided by Wisconsin Statutes 50.33(2)-the definition of "hospital."

Joint use of some equipment and facilities does not change the fundamental use of the building from a "doctor's office' to something else.

The Court determined that following a "strict but reasonable" construction of section 70.11(4m)(a), Wis. Stats., leads to the conclusion that the clinic building was "used as a doctor's office" and thus is not exempt from property taxation. As of October 21, 1997, no petition for review to the Wisconsin Supreme Court has been received.

Group Health Cooperative of Eau Claire, Group Health Cooperative of South Central Wisconsin and Family Health Plan Cooperative v. Cate Zeuske and the City of Glendale, Wisconsin Court of Appeals, District I, Docket No. 98-1264, August 10, 1999.

Group Health Cooperative of Eau Claire, Group Health Cooperative of South Central Wisconsin and Family Health Plan Cooperative (collectively GHC) appeal from a summary judgment granted in favor of the Wisconsin Department of Revenue, Cate Zeuske and the City of Glendale, Wisconsin, regarding tax liabilities of GHC.

GHC states the trial court erred when it granted summary judgment due to the following:

- 1) the challenged portions of 1995 Wisconsin Act 27 are unconstitutional; and
- 2) Glendale should have exempted Family Health Plan from paying property tax in 1994 since Family Health Plan was preparing the property for a benevolent purpose.

GHC challenged three specific provisions of Act 27. They are specifically, Wisconsin Statutes section 70.11(4) and (4m) which now provides that general property tax exemptions are not available to "an organization that is organized under section 185.981 or chapter 611, 613, or 614 that offers a health maintenance organization ... or a limited service health organization." In addition, section 71.26(1)(a) and 71.45(1) Stats., remove corporate income tax exemptions for income of "cooperative sickness care associations organized under section 185.981, or of a service insurance corporation organized under chapter 613, that is derived from a health maintenance organization."

21.7-14 Revised 12/10

GHC is composed of nonprofit, benevolent, cooperative sickness care associations that provide health care services to the community. They filed an action in July, 1996, challenging the validity of the 1995 Wisconsin Act 27.

The challenged portions of Act 27 are not unconstitutional, and the Glendale property was not being used at the time of the assessment for an exempt purpose, the judgment is affirmed.

First National Leasing Corp. v. City of Madison, 81 Wis. 2d 205, 260 NW 2d 251 (1977) Equipment leased by a corporation to a hospital that is used exclusively by the hospital is exempt from property tax assessment. It is irrelevant that the lessor derives a profit or secures a benefit from the ownership.

**22 Opinion of Attorney General 749 (1933)** A nonstock hospital, the articles of which provide for no dividends or pecuniary profits to members and which excludes no one because of poverty, is a "benevolent association" and exempt from taxation.

Bethel Convalescent Ho me, Inc. v. Town of Ri chfield, 15 Wis. 2d 1, 111 NW 2d 913 (1961) A nonstock corporation which operated a hospital for the aged, was not entitled to tax exemption on its real estate which was purchased entirely with borrowed money that was to be repaid from five percent of the gross income even though the bylaws provided that the members should not convey the property, except to one engaged in a nonprofit undertaking with similar objectives, when such provision would not prohibit a sale of the property with the net proceeds available to the members.

Riverview Hospital v. City of Tomahawk, 243 Wis. 581, 11 NW 2d 188 (1 943) A hospital which a physician established for personal convenience and for a nominal consideration was conveyed to a nonprofit corporation, which the physician organized in such a way as to retain control of the hospital and use it for greater profit in the practice of the profession, was not operated by a "benevolent association" so as to be exempt from taxation under statute, even though the hospital received all patients regardless of ability to pay and operated at a loss which was made up by the physician.

Provisions of articles of incorporation are not controlling in determining whether a corporation is a benevolent association entitled to tax exemption, but the court will consider the close connection between donor and donee and reserved power of control by donor over the institution and its capability of enabling the donor to harvest the returns flowing from the combination of the institution and private practice.

Whether a hospital is operated by a "charitable organization" entitled to statutory tax exemption is to be determined from the relationship between the hospital and its actual owner, the test being its origin and the objects of its organization, its complete dedication to charitable purposes, and absolute divorce from gain to those controlling ownership.

**St. Joseph's Hospital Ass'n. v. Ashland County, 96 Wis. 63 6, 72 NW 4 3 (1897)** An association incorporated by members of a Roman Catholic religious order, without capital stock, for the purpose of conducting a hospital where the sick and maimed of all classes of persons, without distinction on account of race, religion, or position in life, are received and treated, with or without charge, according to the ability of the patient, and which permits no dividends or pecuniary profits to be paid to the members of the order, but loans, without interest, the money received in excess of expenses to other organizations of the same character, is a "benevolent association."

Columbia Hospital Ass'n. v. City of Milwaukee, 35 Wis. 2d 660, 151 NW 2d 750 (1967) This section (s. 70.11(4m)(a), Stats;) exempting nonprofit hospitals from general property taxes and applying to property which is used exclusively for purposes of any hospital of ten beds or more devoted primarily to diagnosis, treatment or care of the sick, injured or disabled does not limit the meaning of the word

21.7-15 Revised 12/10

"hospital" to institutions performing the primary purpose of a hospital or to institutions like a typical small hospital offering limited facilities, but refers to property used for any and all hospital purposes, not just for primary purpose of care, diagnosis, or treatment.

This case exempted residential property owned by the hospital and rented to residents and interns as property "exclusively used for hospital purposes". Section 70.11(4m), Stats., was subsequently amended to limit the exemption for residential property to dormitories of 12 or more units which house student nurses enrolled in a state accredited school of nursing affiliated with the hospital.

Prairie du Chien Sanitarium Co. v. City of Prairie du Chien, 242 Wis. 262, 7 NW 2d 832 (1943) The fact that a hospital takes all, or at least a fair number of charity patients applying and the fact that a hospital receives and is dependent on donations indicates that it is a "benevolent association" which is entitled to exemption from taxation under statute.

But if all books of the hospital show substantial profit, that is a circumstance tending to negate the idea that the hospital is a "benevolent association" within the statute exempting such associations from taxation.

Where a hospital was maintained primarily for greater convenience and profit of managing physicians in the practice of their profession, the hospital was not a "benevolent association" so as to be exempt from taxation under statute, although physicians received no salaries but only offices in the hospital rent free and one meal a day for supervising the hospital, and the hospital cared for county and municipal patients, comprising about 30 percent of the total patients for a contract price that was less than cost.

Associated Hospital Service, Inc. v. City of Milwaukee, 13 Wis. 2d 447, 109 NW 2d 271 (1961) Blue Cross is exempt under ss. 182.032(2) (a) and (5), Stats. It is considered a nonprofit corporation of hospital service. The test of a nonprofit corporation is whether any dividends or pecuniary profits are contemplated to be paid to its members. Blue Cross contemplates no such payments.

**St. Elizabeth Hospital v. Appleton, 141 Wis. 2d 787 (198** 7) St. Elizabeth Hospital provided walk-in medical services in its emergency room facility under the licensed trade name "First Care." Based on the severity or urgency of the injury, patients are directed to the emergency, outpatient, or "First Care" area of the facility. The "First Care" waiting area is separate and distinct from the emergency room waiting area.

The assessor assessed the real and personal property of the "First Care" portion of the emergency room. The assessor determined the "First Care" unit to be separate and distinct from the hospital's emergency room and to be "an adjunct to the private practice of a group of doctors".

The court held that if the general use of the property is for a hospital purpose and the particular use is reasonably necessary, then the facility is held to be exclusively used for hospital purposes although there may be incidental benefit to others. The court concluded that the "First Care" service is a direct function of the hospital's broad purpose of diagnosing and treating the sick or injured. Additionally, it is not necessary that the "First Care" unit be integrated into the emergency room to be exempt. It is the reasonable necessity of the facility, not its proximity to the hospital, that determines if it is exempt.

Therefore, the court concluded that providing an immediate care service is a valuable and necessary function of St. Elizabeth Hospital and its "First Care" unit is entitled to exemption.

FH Healthcare Development, Inc., and United/Dynacare, LLC., v. City of Wauwatosa, 276 Wis 2d 243 (2004) The court ruled the City properly assessed and taxed the laboratory space and equipment.

21.7-16 Revised 12/10

Milwaukee Regional Medical Center, Inc. v. City of Wauwatosa, Wisconsin Supreme Court, Appeal No. 2005AP1160, (2007) The decision of the Court of Appeals was affirmed. MRMC's property was not exempt from property tax under Wis. Stat. § 70.11(2) or (4) for the years at issue. The case was remanded back to the circuit court to determine whether beneficial ownership may change after 30 years is up on the lease and MRMC pays market value rent.

#### **U.S. GOVERNMENT PROPERTY**

All U.S. Government real and personal property is exempt from general property tax, regardless of where it is located as long as beneficial ownership does not accrue to someone other than the federal government. When personal property not owned by the federal government is located on federal real property, it is generally assessable unless it is on a federal enclave where the State of Wisconsin has given up all jurisdictional rights.

**NOTE**: The U.S. Government has consented to the taxation of certain property under the United States Code. Please see Chapter 22 for further information on taxation of certain U.S. Government property.

**39 Opinion of Attorney** General **78 (1950)** Machines owned by a private corporation located in the federal forest products laboratory are not exempt from local taxation.

**27 Opinion of Attorney General 508 (1938)** Personal property owned by the federal government on real estate used for coast guard purposes, located within a township, is exempt from taxation, and local authorities are not authorized to assess it.

United States of America v. State of Wisconsin and City of Superior, 70-C-259 U.S. Federal District Court, Western District of Wisconsin, (August 30, 1971) The City of Superior adopted an ordinance to the authority of s. 66.058, Stats., which required owners of mobile homes to pay a parking permit fee for their mobile homes. Decision by Judge Doyle: a memo of the Department of Revenue states that the monthly mobile home parking permit fee qualifies as a deduction for income tax purposes since it is in lieu of personal property taxes. Since personal property taxes are not properly assessed to members of the U.S. Armed Forces who are present in this state and absent from their home state by the provisions of the Soldier's and Sailor's Relief Act of 1950, the ordinance is accordingly not properly imposed here.

#### **TAXED IN PART**

When exempt property is used in part for unrelated trade or business, that portion is assessable. Please see the material in Chapter 22 on Taxed-In-Part.

#### **MEMORIALS**

Section 70.11(9), Stats., allows for an exemption of personal property owned and real estate owned, occupied, and used as a memorial hall by any organization of United States war veterans. Commonly these halls contain restaurant and bar facilities which are open to both members and non-members alike. Where part of the building is used for an unrelated trade or business, such as a bar or restaurant, that part may be assessed.

Alonzo Cudworth Post No. 23 American Legion v. City of Milwaukee, 42 Wis. 2d 1, 165 NW 2d 397 (1969) Under the section exempting memorial halls occupied by organizations of United States war veterans from property taxation but providing for taxation in part of any portion of hall not used for exempt purposes and used for pecuniary profits, use of any part of the building by nonmembers for which

21.7-17 Revised 12/10

compensation is received or its use by members for purposes outside of the object of the organization operate to defeat tax exemption.

Action of the commissioner of assessments and Board of assessors in holding that American Legion Post memorial hall, which contained a bar and restaurant on ground floor that was used by members and up to a limit of nine guests per member, was taxable in part was not arbitrary, capricious or unreasonable.

#### CEMETERIES

**13 Opinion of Attorney General 43 (1924)** A tract of land used as cemetery was exempt under s. 70.11(13), Stats., even though hay cut upon it was sold and a small building was temporarily leased, the proceeds of which were donated to cemetery purposes.

**30 Opinion of Attorney General 358 (1941)** Exemption from taxation under subs. (8), (now subs. (13)) of s. 70.11, Stats., is applicable to cemetery corporations organized under s. 180.01, Stats., et seq., the business corporation statutes as well as those organized under s. 157.01, Stats., et seq., pertaining to cemeteries. Burial grounds are exempt from taxation whether the lots therein be owned by a corporation or whether the corporation has sold them to individuals for burial purposes.

**Highland Memorial Park, Inc. v. Ci ty of New Berlin 67 Wis. 2d 3 63, 227 NW 2d 72 (1975)** Two types of cemetery property are exempt by s. 70.11(13), Stats: (1) land which is used exclusively as public burial grounds, and (2) land which adjoins such burial grounds, owned and occupied exclusively for cemetery purposes. The second category obviously includes land reserved for burial purposes.

#### **ARCHAEOLOGICAL SITES**

**Timothy Wrase and Barbara Wrase v. City of Neenah, Winnebago Court of Appeals, Case No. 97-3457 (1998)** The issue before the court involves the construction of s. 70.11(13m), Stats. Statutory construction is a question of law. Section 13m states Archaeological sites and contiguous lands identified under s 44.02(23) if the property is subject to a permanent easement, covenant or similar restriction running with the land and if that easement, covenant or restriction is held by the state historical society or by an entity approved by the state historical society and protects the archaeological features of the property.

The court held the proposed method of assessment of valuing the entire parcel then subtracting the covenanted portion would amount to "double-dipping" the exemption statue. Not only would you be exempting the covenanted lands but you would also be reducing the tax burden on the remaining lands not subject to the covenant.

The court cites the Wisconsin Property Assessment Manual page 22-7. The manual states, "Properties where part is exempt due to an archaeological site may not necessarily experience a reduction in total property value. As with other property factors and market conditions, the market must be carefully analyzed to determine the effect on value.

The court also determined that the language in s. 44.30 was met in that the property owner who covenants his or her land still enjoys the fact that particular land is exempt from taxation.

21.7-18 Revised 12/10

#### PROPERTY HELD IN TRUST

Little Sissabagama Shore Owners Assoc., Inc. v. Town of Edgewater and Sawyer County, Wisconsin Court of Appeals, District III, Docket No. 95-1800, January 14, 1997

This appeal requires an interpretation of the interaction between secs. 70.11(20) and 893.80, Wis. Stats. The construction of a statute presents a question of law reviewed de novo (reviewed anew; reviewed a second time). State ex rel. Frederick v. McCaughtry, 173 Wis.2d 222, 225, 496 N.W.2d 177, 179 (Ct. App. 1992).

The county board acted with authority under subsec.(d) of sec. 70.11(20), Stats., when it denied the requested tax exempt status.

The court case *DNR v. City of Waukesha*, 184 Wis.2d 178, 515 N.W.2d 888 (1994), does not declare a requirement for a notice of claim.

The Waukesha case extended sec. 893.80, Wis. Stats., to all actions including those in equity and not just to those actions seeking money damages. However, such an action does not require submitting a notice of claim when appealing a county board's determination under sec. 70.11(20), Wis. Stats., similar to the right of an inmate not to file a habeas corpus action.

This case complies with sec. 893.80, Wis. Stats., and applies in each case arising under sec. 70.11(20), Wis Stats

An exempt organization need not provide a notice of claim under sec. 893.80, Wis. Stats., if (1) the County had actual notice of the incident giving rise to the action, and (2) the exempt organization satisfied the requirements of sec. 893.80(1)(b), Wis. Stats., *Waukesha*, 184 Wis.2d at 197, 515 N.W.2d at 895; sec. 893.80(1)(a), Wis. Stats.

When the county board acts under sec. 70.11(20), Wis. Stats., automatic compliance with the elements of sec. 893.80(1)(b), Wis. Stats., occurs for the following reasons:

- (1) The County knows the location of the property in question and its owner.
- (2) The County knows about the relief sought in every case; the taxpayer requests tax exempt status for a certain parcel of property.
- (3) The entire county board knows of the claim since the county board acts on claims filed under sec. 70.11(20)(d), Wis. Stats.
- (4) The county board's vote of denial makes the taxpayer aware.

To fulfill the requirements of sec. 70.11(20), Wis. Stats., an exempt organization automatically complies with the elements of sec. 893.80(1)(b), Wis. Stats., and the presence of actual notice.

The County that acts under sec. 70.11(20), Wis. Stats., has actual notice because it specifically addresses the tax exempt status issue of this taxpayer's property.

# TREATMENT PLANT AND POLLUTION ABATEMENT EQUIPMENT: LAGOON LANDS

**60 Opinion of Attorney General 154 (1971)** The property tax exemption for pollution control facilities provided in s. 70.11(21) (a) Stats., applies to pollution control facilities incorporated into new plants to be constructed, in addition to those installed to abate or eliminate existing pollution sources.

## JEWELRY, HOUSEHOLD FURNISHINGS, AND APPAREL

**40 Opinion of Attorney General 430 (1951)** A law library used by a lawyer in the law practice was not exempted from property taxes by s. 70.111(1), Stats.

#### **BOATS**

Town of Liberty Grove v. Charles Voight and Voight Marine Service, Court of Appeals, District III, Case No. 98-1292, (1998) The court concluded that the ferry activity of the Yankee Clipper constitutes interstate movement. In the years 1995 and 1996 the Yankee Clipper was regularly employed in interstate traffic according to the meaning of Wisconsin Statute section 70.111(3) and therefore is exempt from payment of personal property tax.

**Town of La Pointe v. Madeline Islan d Ferry Line, Inc., 179 Wis. 2d 726 (Court of Appeals 1993)** The Court of Appeals reversed the trial court's ruling. The trial court concluded Madeline Island Ferry (the Ferry) was not exempt under sec. 70.111(3), Stats., from personal property taxes on its three ferry boats because none of the boats moved between states and none of the boats were employed in interstate commerce as the statute required for exemption. Section 70.111(3) exempts all "watercraft employed regularly in interstate traffic."

The Court of Appeals resorted to judicial construction of the legislative intent of sec. 70.111(3) because of the ambiguous meaning of "interstate traffic" which the Court determined is synonymous with the term "interstate commerce." This conclusion is supported by the Wisconsin Property Assessment Manual on page 15-12 which uses the terms interchangeably.

In addition, the Court of Appeals compared the principles learned from the rulings of *United States v. Yellow Cab Co.*, 332 U.S. 218, 228 (1947) with *Charter Limousine, Inc. v. Dade County Board of City Commissioners*, 678 F.2d 586 (5th Cir. 1982) and determined that the Ferry is employed in interstate commerce because an interstate vehicular traveler cannot complete a journey to or from the island without taking the Ferry. Furthermore, the Ferry carries a significant number of parcels and other freight that are moving in interstate commerce to and from Madeline Island; therefore, the Court concluded that it is regularly employed in interstate commerce within the meaning of sec. 70.111(3), Stats. and is exempt from paying personal property tax subject to sec. 70.15.

#### **CROPS**

Recent statutory revisions exempt virtually all crops. Section 70.111(4), Stats., exempts "Growing and harvested crops, and the seed, fertilizer and supplies used in their production or handling, in the hands of the grower, including nursery stock and trees growing for sale as such, medicinal plants, perennial plants that produce an annual crop and plants growing in greenhouses or under hotbeds, sash or lath. This

21.7-20 Revised 12/10

exemption also applies to trees growing for sale as Christmas trees."

In addition, any crops, seed, supplies, trees, etc. held by a merchant for sale would be exempt as Merchants' Inventory under s. 70.111(17), Stats. Trees grown for forestry purposes would still be assessable, however, some forests and forest land may be subject to special taxation under Forest Crop, Woodland Tax, or Managed Forest Land.

#### **TOOLS, MACHINERY**

In the 1989 Legislative Session, the Legislature created separate exemptions for tools and garden machines and farm machinery and equipment. Section 70.111(9), stats., exempts "the tools of a mechanic if those tools are kept and used in the mechanic's trade; and garden machines and implements and farm, orchard and garden tools if those machines, implements and tools are owned and used by any person in the business of farming or in the operation of any orchard or garden." Section 70.111(10)(b), stats., exempts "tractors and machines; including accessories, attachments, fuel and repair parts for them; whether owned or leased, that are used exclusively and directly in farming; including dairy farming, agriculture, horticulture, floriculture and custom farming services; but not including personal property that is attached to, fastened to, connected to or built into real property or that becomes an addition to, component of or capital improvement to real property and not including buildings or improvements to real property, regardless of any contribution that personal property makes to the production process in them and regardless of the extent to which that personal property functions as a machine."

Section 70.111(10)(a)2, stats., defines a machine as "an assemblage of parts that transmits force, motion and energy from one part to another in a predetermined manner."

Section 70.111(10)(a)1, stats., defines a building as "any structure that is intended to be a permanent accession to real property; that is designed or used for sheltering people, animals or plants, for storing property or for working, office, parking, sales or display space, regardless of any contribution that the structure makes to the production process in it; that in physical appearance is annexed to that real property; that is covered by a roof or encloses space; that is not readily moved or disassembled; and that is commonly known to be a building because of its appearance and because of the materials of which it is constructed." The assessor should be aware of these definitions when deciding whether property is an exempt farm machine or a taxable building. NOTE: Although the following cases were decided under the prior single exemption for tools and machinery, they still provide guidelines to the assessor for determining this exemption.

Pulsfus Poultry Farms, Inc. v. Town of Leeds 149 Wis. 2d 79 7 (1989) As part of its egg-producing activities, Pulsfus maintains a "layer house" containing approximately 10,800 cages, each cage containing eight hens. It is constructed of steel beam framing and metal siding on a concrete foundation. The layer house creates a controlled environment for the hens, automatically controlling the temperature, light, and humidity. The hens are fed, watered, medicated, and relieved of their eggs and wastes by automated machinery and equipment. The farmer-operator uses a system of suspended walkways to enter the structure, observe the hens, and repair equipment. The operator spends only a few hours a day in such activities.

Pulsfus contended that the "use or function" of the layer house is farm machinery and equipment. Therefore, it should be exempt under s. 70.111(9), Stats. The Town contended that the layer house is a building, or real property. Therefore, it should not be exempted under s. 70.111(9) Stats.

21.7-21 Revised 12/10

The Supreme Court ruled that s. 70.111(9), Stats., only exempts personal property. Section 70.03, Stats., defines real property as "not only the land itself but all buildings and improvements thereon, and all fixtures and rights and privileges appertaining thereto. . . ." Section 70.04, Stats., defines personal property as "goods, wares, merchandise, chattels and effects . . . and not included in the term 'real property' as defined in s. 70.03." The court held that the layer house is a building. The layer house is constructed of steel beams, metal siding, and a roof. It stands on a permanent concrete foundation. Its primary, and arguably only, function is to provide for the habitation of chickens.

The Town also contends that the items of equipment inside the facility are fixtures and therefore not exempt. The court applied a three part test to determine whether or not these items are fixtures. The three tests are:

- (1) Actual physical annexation to the real estate;
- (2) Application or adaptation to the use or purpose to which the realty is devoted;
- (3) Intention on the part of the person making the annexation to make the item a permanent part of the realty.

The court ruled that the items inside the facility met all three of the tests and are fixtures. The layer house structure and integrated equipment is real property. It is therefore not exempt under s. 70.111(9), Stats. Only personal property is exempt under this statute.

**28 Opinion of Attorney General 302 (1939)** A chicken hatchery is exempt only if the primary use is in the operation of a farm; the hatchery is not exempt if the commercial use is the primary use. The primary use test versus the incidental use test may be applied to farm machinery owned by a farmer and used in the operation of the farm and also in a logging operation.

Under the exemption granted by s. 70.111(17), Stats., the used farm machinery, goods on consignment, and replacement parts are now exempt as merchants' stock. Section 70.111(20), Stats., exempts "All equipment used to cut trees, to transport trees in logging areas or to clear land of trees for the commercial use of forest products." In addition to s. 70.111(9), Stats., which in general terms exempts farm machinery used by any person in farming, there are other exemptions or legal opinions regarding specific farm machinery and equipment.

- 1. Irrigation Equipment. In order for irrigation equipment to be exempt from taxation it must pass two tests:
  - a. it must be defined as personal property under s. 70.04(2), Stats., including pumps, power units to drive the pumps, transmission units, sprinkler devices and sectional piping; and
  - b. it must be used by a farmer in the operation of a farm.

If these two tests are met, the irrigation equipment is exempt. The only related item that would be taxable would be the well, which is considered part of the real estate.

2. Milkhouse Equipment. Milkhouse equipment used by a farmer including mechanical can coolers, bulk tanks, and hot water heaters is exempt from property tax under s. 70.111(14), Stats. This exemption applies whether the property is classified as real estate or personal property.

21.7-22 Revised 12/10

- 3. Manure Storage Facilities. Any manure storage facility used by a farmer is exempt from the property tax regardless of whether it is classified as real estate or personal property, s. 70.11(15), Stats.
- 4. Bees and All Bee Equipment. Section 70.111(2), Stats., exempts all bees and bee equipment from the property tax. Bees and bee equipment are no longer subject to an occupational tax.
- 4. Grain Storage Containers. In *Wisconsin Department of Revenue v. A.O. Smith Harvestore Products, Inc.* 72 Wis. 2d 60 240 N.W. 2d 357 (1976) it was held that grain storage containers assembled on farm property are considered fixtures and, therefore, assessable as real estate.

Village of Lannon v. W ood-Land Contractors, Inc., 259 Wis . 2d 879, Wi sconsin Supreme Court, 2003 WI 7, December 4, 2003 The Wisconsin Supreme Court reversed the decision of the Court of Appeals and the cause was remanded to the Circuit Court.

Wood-Land argues the Court of Appeals erred in applying the "primary purpose" of the business test instead of the use of equipment test. Wood-Land uses the equipment in question to clear land of trees. Wood-Land claims their equipment should be exempt from taxation under Wisconsin Statutes Section 70.111(20) as logging equipment.

In 2000, the Village of Lannon taxed Wood-Land's tree cutting equipment. Wood-Land refused to pay the taxes and the Village sued. The Village interprets "to clear land of trees for commercial use" to mean logging as an operation not as an incidental part of a business.

The Circuit Court ruled the statute was designed to exempt the equipment of companies systematically engaged in the logging business, not those who incidentally cut logs and sell the products.

The trail court ruled that Wood-Land was not in the "primary" business of logging and the exemption was appropriately denied. They also stated that when there is a doubt about an exemption, the statutes are interpreted in favor of taxation rather than exemption.

The Supreme Court held the Court of Appeals erred in adopting the "primary purpose" of the business test.

The Supreme Court agreed with Wood-Land that section 70.111(20) is defined by the use of the equipment.

Village of Lannon v. Wood-Land Contractors, Inc., 2003 WI App 7, Appeal No. 02-0236, December 26, 2002 The Wisconsin Supreme Court has accepted this case. At issue, is the "primary purpose test" the proper standard for determining if the defendant's equipment, which is used to clear timber, is exempt from personal property taxes under Wisconsin Statutes Section 70.111(20)?

Wood-Land claims the equipment they use to clear land of trees should be exempt from taxation under Wisconsin Statutes Section 70.111(20) as logging equipment. Wood-Land clears land for developers and removes all timber from the site. Some timber is processed on-site into wood chips and the rest is removed to its facilities and processed into logs or firewood.

In 2000, the Village of Lannon taxed Wood-Land's tree cutting equipment. Wood-Land refused to pay the taxes and the Village sued. The Village interprets "to clear land of trees for commercial use" to mean logging as an operation not as an incidental part of a business.

The circuit court ruled the statute was designed to exempt the equipment of companies systematically

21 7-23 Revised 12/10

engaged in the logging business, not those who incidentally cut logs and sell the products.

The trail court ruled that Wood-Land was not in the "primary" business of logging and the exemption was appropriately denied. They also stated that when there is a doubt about an exemption, the statutes are interpreted in favor of taxation rather than exemption.

# PROPERTY EXEMPTED FROM TAXATION DUE TO SPECIAL TAX

Certain types of property are exempted from general property tax because the tax is collected through other means. Common examples of this collection include licensing fees on automobiles and the gross receipts taxes on most utility property.

# Section 70.112(4), Wis. Stats., Special Property and Gross Receipts Taxes or License Fees

All special property assessed under Chapter 76 and such property of any telephone company, car line company, and electric cooperative association as is used and useful in the operation of the business of such company or association is exempt from general property taxes. In cases where a general structure (this does not include land) is used in part for the operation of a public utility and in part for non-operating purposes of a utility, the general structure is assessed by the local assessor at the percentage of its full market value that fairly measures and represents the extent of its use for non-operating purposes.

While part of a general structure may be assessed locally and part by the Department of Revenue, this is not the case with land. In cases where a property is used in part for the operation of a public utility and in part for non-operating purposes, the land is either completely exempt from local taxation, or entirely subject to local taxation, depending upon the predominant use. Refer to Chapter 15 for additional information on the valuation of utilities.

TDS Real Estate Investment Corp. & Central State Telephone Co. v. City of Madison, 151 Wis. 2d 530 (Court of Appeals, August 2, 1989) In an action for declaratory relief, the Wisconsin Court of Appeals, District IV, ruled that the real estate of a telephone company that is used in part for operating purposes and in part for nonoperating purposes is not subject to proportional assessment. Such real estate is exempt from local assessment and taxation only if its "dominant" or "principal" use is for operating purposes.

Under Sec. 76.38(8), telephone companies pay a telephone license fee in lieu of all other taxes on all property used and useful in the company's business. A provision in Sec. 70.112(4), which requires the proportional assessment of telephone company property used and useful in part for operating purposes and in part for nonoperating purposes, applies only to general structures and not to real estate. Therefore, if a general structure for which an exemption is sought is used and useful in part for the company's business and in part for nonoperating purposes, that general structure shall be assessed for taxation at the percentage of its full market value that represents the extent of its use for nonoperating purposes. The court rejected the company's claim that proportional assessment also applies to real estate.

In this case, the city assessor determined that the company's real estate was subject to assessment and taxation in its entirety and that 90% of the value of the improvements was subject to local taxation. (See Chapter 10, Telephone Company Assessment).

21.7-24 Revised 12/10

# Section 70.112(5), Stats., Motor Vehicles, Bicycles, Snowmobiles

**38 Opinion of Attorney General 126 (1949)** A well-drilling outfit mounted on a truck is not exempt from personal property tax as a motor vehicle.

Opinion of Attorney General 290 (1931) An automobile equipped with a sawing outfit or feed grinding outfit was exempt from taxation, but the outfit was not part of the automobile and was to be separately taxed.

29 Opinion of Attorney General 17 (1940) "You state in certain instances the use of cement mixers mounted upon trucks eliminates the necessity of a concrete mixer at the manufacturing plant and also at the place of the construction job at which the concrete is used. The right proportion of cement, sand, gravel and water are put into the mixer on the truck at the central manufacturing plant of the company operating the same and during the transportation of this material to the construction job upon which they are working at the time, the mixer is operated so that the mixture is completed upon arrival. We perceive no substantial distinction between a cement mixer so mounted and used and a feed mill or sawing outfit mounted securely on a truck, which would bring the former within the exemption provision. In either case the apparatus is installed for use on the truck. In each instance the apparatus installed is principally for a manufacturing use as distinct from a transportation use. The latter is the controlling factor. The primary purpose of the concrete mixer mounted on the truck is not to serve the ends of transportation, but to effect a manufacturing process. That the cement mixer is used while the truck is operating over the highway, while a feed mill or sawing outfit is used only when the truck is stationary is not sufficient to give the cement mixer a transportation use so as to be part of the vehicle which is exempt."

"It seems quite clear that the distinct and sole use of such freezing units in refrigerator trucks is in aid of transportation. Their function is the preservation of the commodity carried while in transit. By virtue of this function, such freezing units are an integral part of the truck. . . ."

# Section 70.112(7), Stats., Mobile Homes

In general, all mobile homes subject to a monthly parking permit fee under Section 66.0435, stats., and all recreational mobile homes as defined in Section 70.111 (19), stats., are exempt from general property taxes. The taxable status of a mobile home can be determined by using the chart found in Chapter 15 of Volume I.

Ahrens v. Town of Fulton, 242 Wis.2d 543, 629 N.W.2d 783 (Table), 2002 WI 43, March 26, 2002 The decision of the Court of Appeals was affirmed. The Town properly assessed and taxed the representative owners' mobile homes as improvements to real property. The nonrepresentative owners were remanded to the Circuit Court to determine if these owners were properly classified as improvements to real property based on this opinion.

In deciding this case, the statutory language classifying mobile homes under sections 66.058(1)(d), 70.043 and 70.111(19)(b) Wis. Stats., was reviewed. The Court stated the language in the sections is inconsistent and nearly irreconcilable and the legislature "should pay immediate attention to the statutes at issue in this case." They found it difficult to harmonize the language in sections 70.043 and 70.111(19)(b), Wis. Stats., since different criteria are used to classify the units. Section 70.043 Wis. Stats., uses location, utility hook-up and foundation for classification. Section 70.111(19)(b) Wis. Stats., classifies mobile homes based on size and intended use.

The Supreme Court ruled sec. 70.043(1) Wis. Stats., states a mobile home is an improvement to real

21.7-25 Revised 12/10

property when it is resting for more than a temporary time, in whole or in part, on some other means of support than its wheels before it can be taxed as real property. The legislature intended that anything more than a transient location would be permanent and, accordingly, is an improvement to real property.

All of the representative owners mobile homes were "set upon a foundation" within the meaning of the statute. The Court found the Town properly assessed and taxed the mobile homes as improvements to real property and dismissed the representative owners' case.

Ahrens et. al. v. Town of Fulton, Court of Appeals District IV, Case Num ber 99-2466, (2000) The Court of Appeals reversed the appealed judgment in part, and remanded for further proceedings consistent with their opinion with respect to the "non-representative" owners. "Basic unit" mobile homes not supported entirely by their wheels were properly taxes by the Town as improvements to real estate.

Owners of "non-representative" "mobile home can establish on remand both that 1) his or her basic unit rests wholly on its wheels, qualifying as personal property for purposes of taxation; and 2) the total area of the basic unit, together with that of any structures attached to it in any way, does not exceed 400 square feet (and that it is used "primarily as temporary living quarters for recreational, camping, travel or seasonal purposes," *see* Wis. Stat. § 70.111(19)(b); the mobile home is exempt from tax and the Town levied and collected an unlawful tax from that owner."

The Court of Appeals clarified two mobile home classification definitions based on the legislative intent of section 70.043 and section 66.058(1)(d), Wis. Statutes. Note: Wis. Statute 66.058 was renumbered in 1999 and the new number for this section of the Wis. Statute is 66.0435.

The Court of Appeals found that section 70.043(1) is ambiguous because its meaning cannot be readily determined from its plain language. The statute's definition of set upon a foundation i.e., "off its wheels and... set upon some other support," is capable of being understood by reasonably well-informed persons in two or more different ways. When the language of the statute is ambiguous, the court turns to extrinsic aids such as the legislative history, scope, context and purpose of the statute to determine legislative intent.

- 1) The court defined section 70.043 "off it wheels" test to mean that a unit that is not completely supported by it wheels, when it also rests in part on some "other" means of support, meets one of the three tests to be considered real estate.
- 2) In addition, they clarified the definition of a mobile home under section 66.058 (1)(d). The Court of Appeals reviewed the legislative intent of what is considered an addition, annexation, or appurtenance, to a mobile home. They also addressed the issue of what and how it needs to be attached to be included in the square footage to determine taxable status under section 70.111(19) (b), Wis. Stat.

The Court of Appeals concluded that when a mobile home, situated on land owned by its owner, is connected to utilities and is not completely supported by its wheels, but also rests in part on some "other" means of support, it is "off its wheels" and set upon some other support," and is therefore "set upon a foundation" within the meaning of section 70.043(1), Wis. Stat. We find this interpretation to be consistent with the legislature's intent and purpose, as evidenced by the history of the statute, and it provides a reasonable and workable standard for assessors and taxpayers alike.

The Court of Appeals reviewed the dictionary definitions of the terms in section 66.058, Wis. Stat. and concluded the following.

21.7-26 Revised 12/10

"It seems clear from the foregoing that any rooms, porches, decks and the like that are attached in any way to the basic unit are included within the definition of the mobile home. Thus, the area of any attached structures must be counted when determining the square footage of a mobile home."

The court also stated, "we reject the towns interpretation that would place freestanding sheds, barns and garages within the statutory definition of a mobile home. The statutory language plainly envisions only structures that are attached or affixed to the basic unit."

Since the Court of Appeals found that freestanding structures should not be included in the 400 square foot determination, it remanded the case in part back to the circuit court. The Court of Appeals stated, "On remand, any non-represented owner shall be given the opportunity to establish facts qualifying his or her mobile home for assessment as personal property under section 70.043(2), and for exemption under section 70.043(19)(b), as we have interpreted these provisions."

# **NATIVE AMERICAN PROPERTY**

**66 Opinion of Attorney General 290 (1977)** There have been a number of questions raised on the taxability of property within Menominee County and what effect the United States Supreme Court decision in *Bryan v. Itasca County* has on these questions.

In Bryan, the court held invalid the state personal property tax as applied to a mobile home of an enrolled Chippewa Indian where such mobile home was located on land held in trust for tribal members. This opinion has a limited effect on the taxation of Menominee Indians and Menominee property because taxation jurisdiction in this case is based on the Menominee termination and restoration legislation.

- 1. **Menominee Termination Act (June 1 7, 1954)** This act discontinued the reservation status of Menominee tribal land and authorized the state to tax this property when the act became effective April 30, 1961.
- 2. **Menominee Restoration Act (December 22, 19 73)** This act repealed the termination act and reinstated all rights and privileges of the tribe. The state is still authorized to tax real property until the property is placed in trust status.

On April 22, 1975, real property and other assets owned by Menominee Enterprises, Inc., were placed in trust and were therefor exempt. Some real property owned by tribal members was also placed into trust status on this date and at various dates thereafter which also removed such property from taxable status.

Keweenaw Bay Indian Community v. Naftaly, et al., United States Court of Appeals, Sixth Circuit, Appeal No. 05-1952, (2006) The issues are: 1) Whether individual parcels of land allotted to the Tribe or its members in fee simple under the 1854 Treaty are subject to property taxation under the Treaty's terms, and 2) If not, whether Congress clearly expressed its intent after 1854 to permit state taxation of reservation lands. The court ruled the State's property tax assessments were disallowed based on the following: 1) All applicable treaties and federal statutes must be read against the backdrop of Indian sovereignty; 2) Even though a treaty does not contain an express provision exempting state taxation, it is to be interpreted in the Indians' favor; 3) Because Article 11 of the treaty is unclear as to the exact meaning and scope of removal, the Court must interpret its meaning in the Tribe's favor; 4) Article 11 of the treaty prevented any form of involuntary state alienation, including the sale of the parcels in fulfillment of a tax judgment. Therefore, it also prevents state taxation of the parcels to begin with; 5) An interpretation disallowing state taxation supports the purpose of the treaty to provide a permanent home

21.7-27 Revised 12/10

for the Chippewa bands; and, 6) Since 1854, Congress has not clearly expressed its intent to abrogate these treaty rights or permit state taxation of these reservation lands.

**Town of Menominee v. Sarah Skubitz, Wisconsin Supreme Court, No. 218, 192 N. W.2d 887, 53 Wis. 2d 43 0.(Jan. 04, 1972)** Skubitz, a member of the Menominee Indian Tribe, living on lands transferred from the United States to the Menominee Enterprises, Inc., a Wisconsin corporation charged with the management of lands for the benefit of the Menominee Tribe, is subject to personal property taxes on improvements owned by the taxpayer and located on lands owned by Menominee Enterprises, Inc. The taxpayer had the option to lease or purchase the real estate after Menominee Enterprises, Inc. received title to the real estate but refused to accept either. The term "leased lands" contained in Sec. 70.17, Wis. Stats., is broadly construed so as to encompass a multitude of situations in which the occupier of lands not owned by him places improvements on those lands. Since improvements on leased lands may be assessed as either real or personal property and the Town of Menominee chose to assess the improvements as personal property taxable to the taxpayer, the assessment was upheld.

Cass County, MN, et all v. Leech La ke Band of Chippewa Indians US Supreme Cou rt, docket 97-174, (June 8, 1998) Is state and local taxation allowed on land once part of the reservation, subsequently sold off to private ownership interests, then reacquired, but not put into trust status. The Court Held the that all parcels were taxable. The Court said that because of the allowance for public sale of reservation land to non-Indians, under the Nelson act, it was the clear intention of Congress was to allow for taxation of those lands. Since the land was removed from Federal protection, the land was made freely alienable, as allowed for under the Yakima decision, unless specifically stated to the contrary. The tribal repurchase of such lands was not specifically authorized by Congress, and no Congressional legislation revoked state taxing authority. Furthermore, Sec. 465 of the Indian Reorganization Act allows the Secretary of the Interior the authority to place such lands in trust, and then stipulate it is not subject to state or local taxation. The assumption by the court is since that was not done in this case, the Tribe had no right to expect tax exempt status.

# **Denial of Computer Exemption Claim**

**Xerox Corp v Wisconsin Department of Revenue**, Wisconsin Court of Appeals, District IV, Appeal No. 2007AP2884, July 30, 2009.

The appeals court affirmed the decision of the circuit court and the Tax Appeal Commission that multifunction devices (MFDs) such as copier/printer/scanner/fax machines are not exempt as computers, servers, peripheral equipment, and printers. The court relied on the Commission's construction of Sec 70.11 (39) Wis. Stats., and its adoption of a legal rule, that in order to be exempt, an MFD must *be* an exempt item and not merely *contain* an exempt item.

**Xerox Corp. v. Wisconsin Depart** ment of R evenue, Wisconsin Circuit Court, D ocket No. **2007CV1767, September 21, 2007** The issue was whether Xerox's multifunction devices (MFDs) were exempt from property tax as "computers" or fell under the exception as "fax machines" or "copiers," under Wis. Stat. § 70.11(39). The court affirmed the Wisconsin Tax Appeals Commission's decision that Xerox's MFD's are not exempt.

21.7-28 Revised 12/10

# **Denial of Exemption – Exclusive Appeal Procedure**

TOPS Club, Inc., v. City of Milwaukee, 2003 WI App 62, District I, Appeal No. 02-1904, February 4, 2003 The Court of Appeals affirmed the circuit court's decision. TOPS appeals the circuit court order dismissing its complaint against the City of Milwaukee.

TOPS submitted a tax exemption request to Milwaukee for the tax year 2001, as an educational, charitable and benevolent organization under Section 70.11(4). Members of TOPS receive education, motivation and group support to attain and maintain physician-prescribed weight goals.

Milwaukee sent TOPS a letter denying the request and informed them the exclusive procedure for disputing the determination was to follow the procedures in Wisconsin Statutes Section 74.35.

TOPS did not follow the procedures of section 74.35; instead they paid the taxes "under protest" under section 74.33. TOPS stated they didn't need to comply with the procedures in 74.35 since the property tax was void due to their exemption from property taxes.

Under 1997 Wisconsin Act 27, section 311m was enacted with the specific legislative intent to overrule the holding in *Friendship Village* that denial of tax exemption could be challenged via a declaratory-judgment action.

"Absent a constitutional infirmity, courts must apply statutes as they are written, unless to do so would lead to an absurd result that did not reflect the legislature's intent." *State v. Young* affirmed 191 Wis. 2d 393, 528 N.W. 2d 417 (1995). The section is not ambiguous; it trumps the common-law cases it has overruled. See *Ervin v. City of Kenosha*, 159 Wis. 2d, 464, 475, 464 N.W. 654 (1991) (statute supplants common-law doctrine when that is what legislature intended).

# **Waste Treatment Facility**

City of Green Bay v. Wisconsin Department of Revenue, Wisconsin T ax Appeals Commission, Docket No. 06-M-146, December 21, 2007. Note: This case was decided under the 2005-06 statutes, so its value as precedent is limited. Wis. Stat. § 70.11(21)(a) was amended in 2007. City of Green Bay (City) appealed a determination by the State Board of Assessors (BOA) that reduced the Department of Revenue's (DOR) property tax assessment of manufacturer Green Bay Packaging, Inc. (GBP) to zero, finding that GBP qualified for a total exemption under Wis. Stat. § 70.11(21)(a) (2005-06) as interpreted in *The Newark Group, Inc. v. Wisconsin Department of Revenue*.

The court ruled: 1) The phrase "abating or eliminating pollution," used in Wis. Stat. § 70.11(21)(a), includes preventing pollution; 2) The statute did not require that the property be used *primarily* for the exempt purpose – only that the exempt purpose be one of the purposes for which the property is used; 3) The Commission refused to overturn *Newark Group* and instead affirmed its central holding, but limited the scope of the case in the following way: Where there is a combined recycling and manufacturing facility, a partial exemption is consistent with Wis. Stat. § 70.11(21)(a) (2005-06) where part of the facility may qualify as a waste treatment facility and part of the facility may not; 4) In this case, the tax-exempt parts of the mill included: bale storage and unloading areas, recycled fiber cleaning, screening, and preparation areas, the land and buildings that house the papermachine where water from the manufacturing process is recycled in a closed-loop process water system, the water storage facilities, and the boiler and baghouse used to meet environmental air standards. The taxable parts of the mill included: the main office, the maintenance shop, the sheet metal shop, and maintenance offices, the shipping

21.7-29 Revised 12/10

building, and the parking areas.

# **Denial of Exemption for Rented Personal Property**

**United Rentals, Inc. v. City of Madison, Wisc** onsin Court of Appeals, District IV, Appeal No. 2005AP1440, April 26, 2007. The issue is whether the rental property owned by United Rentals qualifies as "personal property held for rental for periods of one month or less..." and thus qualifies for a tax exemption under Wis. Stat. § 70.111(22). The court held the following:

1) Personal property is presumed taxable. Exemptions are only allowed to the extent the plain language of a statute permits; 2) Wis. Stat. § 70.111(22) is clear and unambiguous. The legislature expressly intended that the exemption apply only to property held for rental for one month or less, and, therefore, property available for rental for more than one month is taxable; 3) Because United Rentals' personal rental property may be rented for more than one month, the property does not qualify for an exemption under Wis. Stat. § 70.111(22).

21.7-30 Revised 12/10

# **BOARD OF REVIEW**

The Board of Review system was established to give taxpayers a formalized method of appealing an assessment. Before an assessment can be appealed outside the taxation district it must first be heard at the local Board of Review. It is the responsibility of the Board to correct any apparent errors in the roll and raise or lower incorrect valuations. It is important to note that the Board does not act as an appraiser or assessor to value property, but serves as a quasi-judicial body that decides on the validity of assessments from facts presented orally, under oath, before it.

## **GENERAL**

Brown v. Oneida County, 103 Wis. 149, 79 NW 216 (1899) The court held that, "the Board is a creature of the statute, and has only such powers given to it by the statute."

State ex rel. International Business Machines Corporation v. Board of Review, City of Fond du Lac, 231 Wis. 303, 285 NW 784 (1939) A Board of Review is not an assessing body but rather a quasi-judicial body whose duty it is to hear evidence tending to show errors in the assessment roll and to decide upon the evidence adduced whether the assessor's valuation is correct.

Shove v. City of Manito woc, 57 Wis. 5, 14 NW 8 29 (1883) An arbitrary increase, without examination of sworn witnesses, is void.

**State v. Gaylord, 73 Wis. 306, 41 NW 518 (188 9)** The power of the Board to review and alter extends not merely to the correction of errors in the roll, but also to lowering or raising the valuation of any property, including securities on the assessment roll; and the sworn statement as to the amount of such securities, made by the taxpayer to the assessor, is not conclusive on the Board.

Krembs v. City of Merrill, 183 Wis. 241, 197 NW 818 (1924) The Board of Review cannot rule on the taxability of property, except in a prima facie way by putting taxable property on the tax roll when it has been omitted.

State ex rel. Mautz Paint and Varnish Company, Inc. v. Board of Review, City of Madison Case No. 137-294, Dane County Circuit Court (1975) At the Board of Review hearing, the assessor and taxpayer's appraiser presented contradictory testimony on the value of the property in question. Based on this testimony the Board came to the conclusion that the improvements on the property as valued by the assessor did not represent the fair market value and therefore reduced the value on the assessment as a whole by \$32,500 or a full market value of \$50,000. The taxpayer appealed the Board of Review's decision to circuit court.

The court ruled that once the Board of Review rejected the assessor's valuation as incorrect, they had the duty to reach a reasonable figure for the fair market value. The court did not believe the value established by the Board was, in view of the evidence as a whole, adequately supported. Once the assessor's figure had been discarded, the Board was confined to work with what it had. The appraiser's figure should have become the base figure to which adjustments were made as indicated by the evidence.

**State ex rel. Kimberly-Clark Co. v. Williams, 160 Wis. 648, 152 NW 450 (1915)** The court said, "The Board of Review is not an assessing body and it is not to do over the work of the assessor or substitute its judgment for his." Court set aside an assessment made by the Board of Review after the Board had made a personal inspection of the property.

21 8-1 Revised 12/10

# **PROCEDURES**

Once the assessor has placed a value on all taxable property listed on the assessment roll and signed the affidavit attached to the roll, the assessments are presumed correct. At this time, the assessor is not allowed to impeach the information found in the assessment roll nor is the Board of Review permitted to change an assessment without sworn oral testimony. The Board of Review meets once the assessment roll has been completed and delivered to the municipal clerk.

Richard Hermann, et al. v. Town of Delavan Board of Review, Wisconsin Court of Appeals, District II, Docket No. 96-0171, December 27, 1996.

Sections 70.47(13), 70.85 and 74.37, Wis. Stats., provide the exclusive method for residents to challenge a municipality's bases for the assessment of individual parcels. Each of the above statutory sections require that the property owner first appeal the assessment to the board of review (*Bourque v. Wausau Hosp. Ctr.*, 145 Wis.2d 589, 594 (1988)).

The *Marsh* case does not provide a bypass of the board of review process.

In *Marsh*, the court did not consider the issue of whether property assessments were fair or uniform. The property owners in *Marsh* were not contesting the uniformity of tax assessments, but rather the legality of the property tax itself.

Neither the Levine nor the Friendship Village cases answer the precise question raised in this case.

The court in the *Levine* case did not consider the question of whether a plaintiff can avoid statutory prerequisites to review by asserting a claim of a constitutional violation. The court's holding in *Friendship Village* is not controlling as to the question of whether a challenge to the *uniformity* of a tax assessment procedure can be maintained without compliance with the statutory guidelines.

The taxpayers' contention that the circuit court erroneously concluded that it could not provide relief is without foundation.

Sections 70.47(13), 70.85 and 74.37, Wis. Stats., provide a comprehensive means to challenge property tax assessments. The circuit court is not without authority to provide a remedy for a *procedurally correct action*.

Richard Hermann, et al. v. Town of Delavan Board of Review, Wisconsin Supreme Court decision, 208 Wis. 2d 216, 560 N.W. 2d 280. 1998 Supreme court agreed with the court of appeals and affirmed its decision.

The detailed and comprehensive objection and appeals procedure provided in chapters 70 and 74 were intended to be the exclusive means by which taxpayers may challenge the valuation of real property assessed for taxation.

This court has adopted the general principle that, where a method of review is prescribed by statute the prescribed method is exclusive. These procedures and remedies, being expressly provided by statute, are therefore considered exclusive and must be employed before other judicial remedies are pursued.

21 8-2 Revised 12/10

**65 Opinion of Attorney General 162 (1976)** The Board of Review cannot meet in a closed session under s. 19.85(1)(2), Stats., to deliberate, discuss, or otherwise act with respect to the hearing before it. Board of Reviews do not conduct hearings as covered by s. 19.85(1)(2), Stats.

**State ex rel Nekoosa Papers, Inc. v. Saratoga Board of Review, Court of Appeals, Dist. IV, Case No. 82-572 (1983)** The court held that while s. 70.47(8)(e) Stats., requires that all hearings before the board be recorded, s. 70.47(9) Stats., which governs the board's determination is silent regarding the record the board must make when it deliberates. Thus, no record need be made of the board's deliberation.

State of Wisconsin ex rel. Richard A. Bender et. al. vs. the T own Board of Kronenwetter, et. al. Marathon County #79CV1555. In this case the court found that "complete and accurate records of the (Board of Review) meetings were not kept. . . . Sec. 70.47(8)(e) states in part that "All proceedings shall be taken in full by a stenographer or by a recording device." Yet there is no transcript or recording of a number of evidentiary and decision hearings. . . . The erratic records have made it difficult and sometimes impossible to tell whether there was a quorum at each evidentiary and decision hearing as required by s. 70.47(1) and whether any board member voted on an assessment after failing to attend the evidentiary hearing on that valuation in violation of s. 70.47(9)(b).

"Another problem is that all the board members who voted on a decision may not have attended the evidentiary hearing on that assessment or have read a transcript or listened to a recording of the evidentiary hearing at least five days before voting as s. 70.47(9)(b) requires."

"Still another problem is that a majority of the Board members may not have agreed on each of the assessment decisions. . . . the record suggests that not all voting members were at the evidentiary hearings and therefore, should not have been counted in the majority vote. . . . Allowing a board member to vote or participate in deciding an assessment when he did not attend the evidentiary hearing and deciding cases without the agreement of at least two board members are fundamental errors."

"Because the court has found numerous errors in the proceedings of the board that affect each petitioner, it finds those proceedings void and remands each of the assessments that petitioners had hearings on before the Board for a rehearing."

**Sturgeon Bay Housing Limited Partn ership v. City of Sturgeon Bay Boar d of Review**, Wisconsin Circuit Court, Door County, Docket No. 94-CV-173, March 30, 1995. Appeal from the Board of Review: Affirmed. Was it proper for a City's attorney to act as both counsel and as an advocate in favor of the assessor?

From review of the record, the Board acted according to law because they listened to the evidence giving both sides an opportunity to present all the information they wished to show.

Because the Board members asked questions of their own and made their decisions without direction from anyone, the City's attorney did not create "an aura of unfairness" when he acted as both counsel and as an advocate in favor of the assessor. The valuation remained at the figure set by the Board.

## ORGANIZATION

State of Wisconsin ex rel. Richard A. Bender et. al. vs. the T own Board of Kronenwetter, et. al. Marathon County #79CV1555. The court stated: "It is clear from s. 70.46(1) that the assessor cannot act as a Board of Review member in deciding appeals. Common sense dictates that an assessor should not be judging the merits of his own assessments when a taxpayer appeals to the Board of Review. The assessor

21.8-3 Revised 12/10

has a right to be present at a decision hearing, as any other citizen does at an open meeting, but the assessor cannot participate in any way or vote on the cases. The action by the Board in allowing the assessor to repeatedly give information, participate and even vote at decision hearings was a major error that materially prejudiced petitioners' rights to a fair appeal. Sec. 70.46(1) and due process considerations forbid this participation by an assessor."

## NOTICE

State ex rel. Vilas v. Wharton, 117 Wis. 558, 94 NW 359 (1903) The Board need not, before receiving testimony, give notice to the persons likely to be affected thereby.

State ex rel. John R. Dav is Lumber Co. v. Sackett, 117 Wis. 580, 94 NW 314 (1903) The court held, "The Board of Review must give the property owner notice of intention to increase his assessment before it can legally increase it." Section 70.47(10), Stats., states that the Board of Review can add omitted property but must notify the property owner. The Board cannot raise an assessment except upon reasonable evidence submitted to it; to do so constitutes jurisdictional error.

**Town of Amnicon v. Kim mes, 249 Wis. 321, 24 NW 2d 592 (1946)** The failure of the defendant, in action by the town to recover unpaid personal property taxes, to appear before Board of Review and present objections was not excused because of a statement by the assessor to the defendant's employee that the assessor would notify the defendant when the Board of Review met and the assessor's failure to do so, since it was no part of the official duty of the assessor to notify persons against whom assessments were made of the time of the meeting of the Board.

Milwaukee County v. Dorsen, 208 Wis. 637, 242 NW 515 (1932) A taxpayer is not entitled to specific notice of the time and place of the meeting of the Board of Review. The statute fixing the time and place of meeting, together with the giving of such general notice as statute may require, is sufficient to constitute due process.

Bogue v. Laughlin, 149 Wis. 271, 136 NW 606 (1912) Property owners cannot complain that they did not receive the statutory six days notice of the assessment of property as omitted property, where they appeared generally before the Board of Review, pursuant to the notice.

State ex rel. Baker Mfg. Co. v. City of Evansvill e, 261 Wis. 599, 5 3 NW 2d 795 (1 952) Where the original meeting of the city Board of Review to consider the taxpayer's objection to the assessment of its personal property was adjourned to no particular time, a later meeting to consider the assessment not referring to the adjourned meeting and held almost two months after the first meeting, was a new meeting and not an adjourned meeting, and the statutory 48-hour notice was required to be given to the taxpayer.

**Fitzgerald v. Town of Gibraltar Board of Review, Court of Appeals, District III, Case No. 80-2163** A postcard sent more than 10 days prior to the meeting of the Board of Review advising taxpayers that their property had been reassessed did not contain the date of the meeting of the board as required by s. 70.365, Stats. A subsequent letter informing them of the meeting was issued less than ten days prior to the meeting. The trial court erroneously concluded that taxpayers had waived the notice defect by appearing by representative at the board hearing refusing a 48-hour continuance under s. 70.47(7)(b), Stats. The appearance by representative was not a waiver where objection was made to the lack of timely notice.

A continuance is not a proper remedy for a jurisdictional defect, particularly where the adjournment would not have caused the meeting to be commenced at least 10 days subsequent to the valid notice as described in s. 70.365.

21 8-4 Revised 12/10

# **OBJECTIONS**

Bitters v. N ewbold, 51 Wis. 2d 493, 187 NW 2d 339 (1971) A taxpayers, wishing to appeal an assessment appeared at the Board of Review with an improvised objection form. At the meetings, the taxpayer refused to fill out the proper objection form or be sworn in and left the meeting without testifying. When the tax bills were later issued based on the original assessment, only the portion of the bill based on the taxpayer's estimate of value was paid. The taxpayer then filed a claim under s. 74.73, Stats. For recovery of illegal taxes. The court held that the Board of Review may deny a taxpayer a hearing if the objection is not stated on an approved form; the Board does not have to accept the information supplied by the taxpayer in a different style. A certiorari review is limited to the action of the Board. In this case the taxpayer did not meet the requirements of appearing at the Board of Review.

**42 Opinion of Attorney General 126 (19 53)** In proceedings to this section (70.47), objections to valuations must be in writing unless expressly waived by action of the Board, the clerk must take notes of testimony given unless it is reported by a stenographer or recording device, and no assessment may be raised or lowered except after a hearing as provided for in subpars. (8) and (10), Stats., herein.

**Bratton v. Town of Jo hnson, 76 Wis. 430, 45 NW 412 (1890)** The court determined that the requirement under former par. 1061, Stats., that no person would be heard, in any action or proceeding, to question the equality of any assessment unless the person has first made an objection before the Board of Review and made an offer to sustain the same by competent proof. This was determined as valid because the Board of Review procedure afforded a reasonable and sufficient time and opportunity for making such an objection.

State ex rel. Reiss v. Board of Review of Town of Erin, 29 Wis. 2d 246, 138 NW 2d 278 (1965) In this case the taxpayer had filled out answers to all the questions on the form, including date of purchase and purchase price, improvement (nature and value), amount of fire insurance carried on the buildings, and that there had been no recent commercial appraisal of the buildings. However, in answer to the question "What is the present fair market value of this property?" the objecting taxpayer wrote "I do not know." The court says, "Even if it were considered that the Board had accepted the answers to other questions, the answer remained insufficient. Surely the single most important fact relevant to an assessment is the fair market value of the property, and a taxpayer who desires to proceed with an objection in good faith must be prepared to take a position as to what the fair market value is."

The majority of the court held that the taxpayer had not properly filled out the objection form and therefore had no right to a hearing at the Board of Review.

State of Wisconsin ex rel. Richard A. Bender et. al., vs. the Town Board of Kronenwetter, et. al. Marathon County #79CV1555. In this case, the court found that "the failure of some petitioners to file standard objection forms does not lead to the conclusion that they have no standing in an appeal on a writ of certiorari. Although Board members made statements on the record that they would not consider assessments for which no forms had been filed, they went ahead and did just that . . . Because the Board heard testimony on these petitioners' assessments, and then went on to discuss and decide or change most of those valuations, this court finds that the Board waived the filing requirement. The Board's actions led these six petitioners to reasonably believe that their assessments had been reviewed like the other taxpayers and that they had a right to appeal the decisions to this court despite the failure to file forms."

21 8-5 Revised 12/10

Patrick P. Fee and Mark P. Fogarty v. Board of Review for Town of Flo rence, 2003 WI App 17, District III, Appeal 02-1758, December 23, 2002 The Court of Appeals reversed and cause remanded with directions.

Patrick Fee and Mark Fogarty (Fee & Fogarty) appeal an order quashing a certiorari appeal of their 2000 property tax assessment. They believe the circuit court improperly relied on *State ex rel. Reiss v. Board of Review*, 29 Wis. 2d 138 N.W. 2d 278 (1965) in making its decision. In *Reiss*, the Supreme Court ruled that a board of review may deny a taxpayer a hearing for failing to complete the objection form in writing as required by Wisconsin Statutes Section 70.47(7)(a). Fee & Fogarty argue the assessor should have classified the land as agricultural and the Board of Review erred in affirming the assessment. They also raised the issue that the assessor did not take into consideration the effect of a conservation contract in determining the assessment.

Fee & Fogarty own a parcel in the Town of Florence containing 93 acres of hayfield and 142 acres subject to a federal conservation easement. In November of 2000, they were notified the property was assessed at \$228,000. Fogarty appeared before the Florence Board of Review (BOR). He submitted an objection form but did not state the fair market value of the property. Fee & Fogarty argue there isn't a fair market value on the property since it should be valued according to its use as an agricultural property.

The assessor argued Fogarty was not entitled to a hearing since the objection form was incomplete. The BOR allowed Fogarty a hearing over the assessor's objection and affirmed the assessment. The Supreme Court did not address this argument because the BOR waived the writing requirement by allowing the hearing. The Supreme Court was unable to conclude the entire parcel should be classified as agricultural land based on the evidence presented.

The assessor did not value the hayfield as use value since a neighbor cut the hay rather than Fee & Fogarty. During the hearing, the assessor testified he was not aware of the easement but stated it was irrelevant to the value.

The Supreme Court ruled the assessor should have classified the land not subject to the conservation contract as agricultural under Wisconsin Administrative Code 18.05 in effect at the time of the assessment. The Court remanded to the circuit court to remand to the BOR to assess the hayfield at its use value and determine the conservation contract's effect on the property's value.

# **SWORN ORAL TESTIMONY**

State of Wis consin ex rel. Richard A. Bender et. al. vs. the Town Board of Kronenw etter et. al. Marathon County #79CV1555. The court found that "another error that the Board made was failing to swear the assessor in when he spoke at the evidentiary hearings. Sec. 70.47(8) requires that all persons be sworn before giving evidence on the valuation of property to the Board of Review. These transcripts show that each objecting taxpayer, taxpayer's attorney and witnesses (if any) were all duly sworn, but never once was the assessor sworn before he gave testimony. The assessor spoke at many hearings without being under oath. The Board should have had the assessor take an oath before speaking about any assessments or offering information. . . . The fact that the assessor testified at several evidentiary hearings without being under oath like all the other witnesses requires a finding that these hearings were void."

State ex rel. Heller v. Fuldner, 109 Wis. 56, 85 NW 118 (1901) Where no evidence under oath is given or offered before the Board of Review upon an application to reduce an assessment, the Board has no power to reduce the valuation.

21.8-6 Revised 12/10

Steele v. Dunham, 26 Wis. 393 (1870) A town Board of equalization or review, in determining the value of land within the town, is acting upon a subject within the jurisdiction; and if it increases the assessor's valuation without examining any person upon oath in relation thereto, it acts erroneously and contrary to law.

State ex rel. De Forest v. Hobe, 124 Wis. 8, 102 NW 350 (1905) Oral testimony only can be accepted by the Board of Review. In this case the court stated, "Deposition of property owner taken in another state cannot be considered by the Board. Personal appearance by owner cannot be waived."

State ex rel. Giroux v. Lien, 112 Wis. 282, 8 7 NW 1113 (1901) The court held, "The statutes contemplate oral evidence as the only thing upon which the Board can act in raising or lowering a valuation and cannot act on 'ex-parte' affidavits."

State ex rel. Vilas v. Wharton, 117 Wis. 558, 94 NW 359 (1903) Letters and affidavits of the purchasers of property are not admissible as evidence before a Board of Review upon the question of whether the title passed to them prior to the assessment date.

Ryerson's Estate, 239 Wis. 120, 300 NW 782 (1941) The taxpayer not being required to furnish the assessor with a sworn statement describing and valuing property, the assessment roll is not admissible for any other purpose than that prescribed by statute, but statements made to assessor or the Board of Review with respect to description and value of property, whether written or oral, may be received in evidence against taxpayer as an "admission against interest"; it being within the power of the assessor and Board to require a taxpayer to submit to an examination.

**Town of Wauwatosa v. Gunyon, 25 Wis. 271 (1870)** The court stated that a note should be made in the records—"refused to swear," when parties refuse to swear or present evidence under oath. The Board may then proceed to hear the appeal.

State ex rel. Foster v. Williams, 123 Wis. 73, 100 NW 1052 (1904) When a taxpayer gives evidence against the amount which the assessor has fixed, it is but right that the taxpayer furnish all the enlightenment possible without evasion or concealment. If the taxpayer refuses this in any degree, the statute denies benefit from the statement the taxpayer chooses to make.

# ASSESSOR PRESUMED CORRECT

**Krom v. Antigo, 220 Wis. 542 (1936)** The court said, "There can be no recovery of tax paid unless it can be shown that it is inequitable. A difference of opinion amounting to 12 1/2% of the value fixed by the assessor does not within the rule of cases cited warrant the court in saying that plaintiff is called upon to pay more than his just share of the tax."

Walthers v. Jung, 175 Wis. 58, 183 NW 986 (1921) Assessed valuation cannot be impeached by testimony which states that as compared with less than two percent of the value of other tracts of land in the town, the assessed valuation is too high. Such testimony also sustains the conclusion that the lands upon which the comparisons are made is assessed too low, as well as the conclusion that the taxpayer's land is assessed too high.

21.8-7 Revised 12/10

State ex rel. Vilas v. Wharton, 117 Wis. 558, 94 NW 359 (1903) Where the agent of one to whom lumber was assessed for taxation testified before the Board of Review that all said lumber had been sold prior to May 1, and produced in evidence, the contracts of sale, if the contracts were effectual to pass the title, such evidence of non-ownership overcame the presumption in favor of the assessment.

**Spear v. Do or Co., 65 Wis. 298, 27 NW 298 (1886)** A party who has conveyed real estate, with covenants of warranty, or mortgaged real estate, and covenanted to pay all taxes subsequently levied thereon, can after making such conveyance or mortgage, maintain an action to set aside an illegal tax levied upon such real estate while the party was the owner thereof.

Salscheider v. City of Fort Howard, 45 Wis. 519 (1878) Testimony from an assessor, that "had all the property in the city been thrown on the market on the day of assessment", it would not have brought in more cash than the sums at which it was assessed, has no tendency to prove that the assessment of the same is at its full value.

Bass v. Fond du Lac County, 60 Wis. 516 (1884) The court ruled, "The Board of Review and the clerk should see to it that the assessor's affidavit is signed and attached to the roll, for its absence is prima facie evidence of the inequality or injustice of the assessment and shifts the burden of proving it equitable and just to the municipality."

State ex rel Giroux v. Lien, 108 Wis. 316, 84 NW 422 (190 0) In proceedings before the Board of Review, the assessor's valuation is prima facie correct.

State ex rel. Kimberly-Clark Co. v . Williams, 160 Wis. 648, 152 NW 450 (1915) The assessor's valuation of property is prima facie correct and is binding on the Board of Review in the absence of evidence showing it to be incorrect.

State ex rel. Enterprise Realty Co. v. Swiderski, 269 Wis. 642, 70 NW 2d 34 (1955) The assessor's valuation is presumptively correct and the owner's evidence that such valuation exceeded construction costs was not sufficient to upset the assessor's valuation. Construction costs do not prove the sale price.

# **WITNESSES**

State ex rel. Baker Mfg. Co. v. City of Evansville, 261 Wis. 599, 53 NW 2d 795 (1952) While subs. (8), par. (d), Stats., provides the Board of Review may compel attendance of witnesses and, if requested by tax assessor, must compel attendance of such witnesses, it was not bound to compel such witnesses at the request of a taxpayer, and, where the Board of Review issued subpoenas for persons requested by taxpayer and delivered such subpoenas to taxpayer for such use as it might wish to make of them, the Board went as far as it was required.

NOTE: Section 70.47(8), Stats., has been revised to allow the Board of Review to hear under oath, by telephone, all ill or disabled persons who present to the Board a letter from a physician, surgeon, or osteopath that confirms their illness or disability.

State ex. rel. Park Falls Lum ber Co. v. Stauber, 190 Wis. 31 0, 207 NW 40 9 (1926) Witnesses, who neither had any personal knowledge concerning sales of lumber companies' plants, nor had been engaged or worked about a sawmill, and had no experience in construction or operation of same, were incompetent to testify as to private sale value of lumber mill equipment under St. 1925, par. 70.32(1), Stats., for purposes of assessment.

21.8-8 Revised 12/10

State ex rel. Flambeau Paper Co. v. Windus, 208 Wis. 583, 243 NW 216 (1932) The fact that assessment valuation witnesses did not participate in the sales respecting which they testified did not disqualify them on the theory that their knowledge was based on hearsay.

Witnesses sworn by the city are qualified and competent to testify respecting the value of their company's plant for taxation.

State ex rel. N.C. Foster Lumber Co. v. Williams, 123 Wis. 61, 100 NW 1048 (1904) It was the taxpayers contention that the Supervisor of Assessments had acted as the assessor, made the assessment, and furnished evidence at the Board of Review to sustain the assessment. The court held that the Supervisor of Assessments did not have the jurisdiction to take the place of the assessor and make the assessment. A Supervisor of Assessments is a competent witness to give testimony before a Board of Review, and the fact that in giving this testimony the Supervisor of Assessment was supporting the assessment, goes to the weight of the testimony, but not its competency.

State ex rel. M.A. Hanna Dock Co. v. Willcuts, 143 Wis. 449 (1910) The court held, "The assessor is a competent witness before the Board of Review."

State ex rel. Gregersen v. Board of R eview, Town of Lincoln, 5 Wis. 2d 28, 92 NW 2d 236 (1958) The court admits that extraordinary cases might arise wherein "it may be very important to the taxpayer to examine the assessor as an adverse witness at the very outset. . . ." of the proceedings. The court proceeds to quote favorably the language in the case of *Baker Mfg. Co. v. Evansville*, 261 Wis. 599, 53 NW 2d 795 (1952).

"few questions to the assessor may quickly establish facts which could otherwise be proved only by the time-consuming and expensive method of proving the values of a large sampling of properties to show that discrimination has been practiced against one class. Other examples might be suggested. Where the case is one of that sort, the taxpayer's right to determine the order in which he will present his case, and to call the assessor at the outset for cross-examination, is a matter of such substance that only extraordinary circumstances could warrant its denial. On the other hand, in an ordinary case where the sole contention is that the assessor has overestimated the value of taxpayer's own property, circumstances may justify the Board in requiring the taxpayer to present his own testimony on value or that of his expert witnesses before examining the assessor."

The court then concludes that if the taxpayer "thought he would be prejudiced by waiting until after his own testimony to examine the assessor, he owed it to the Board to assert such prejudice and explain how it might result. Having failed to do so, he cannot later be heard to say in court that the Board exceeded its jurisdiction in directing him to put in other testimony first." The court also remarked that in the certiorari proceeding the taxpayer should have, but did not, show how the Board's action was prejudicial to a material degree.

# **EVIDENCE**

**State ex rel. Hellere v. Lawler, 103 Wis. 460, 79** NW 777 (1899) The clear intent and meaning of St. 1898, s. 1061, Stats., was to place it beyond the power of the Board of Review to change the valuation of real estate without evidence, and to make it the duty of such Board to change such valuation in accordance with the evidence.

**State ex rel. M.A. Hanna Dock Co. v. Willcuts, 143 Wis. 449, 128 NW 97 (1910)** While a city Board of Review has no jurisdiction to set aside an assessment where there was no evidence to impeach it, it has jurisdiction to sustain the assessment if there is any evidence which reasonably justifies it doing so.

21 8-9 Revised 12/10

**State ex rel. Althen v. Klein, 157 Wis. 308, 147 NW 373 (1914)** The Board of Review cannot change the assessor's valuation without evidence; but if, in any reasonable view of it, the evidence furnished a substantial basis for the action of the Board in making a change, and there is nothing to show that it acted arbitrarily or dishonestly, its decision will not be interfered with by the courts.

State ex rel. Edward Hines Lum ber Co. v. Fisher, 129 Wis. 57, 10 8 NW 206 (19 06) "Board may consider evidence of an earlier hearing to support its findings and is not held to regular court rules on evidence."

State ex rel. Pierce v. Jodon, 182 Wis. 645, 197 NW 189 (1924) The court held, "All that can be asked of assessment officers is that they act on the evidence and facts before them, honestly and without discrimination against such property. When this is done and the case is before us on appeal, we will examine the record to ascertain if there is any competent, credible evidence to sustain the valuations placed upon the property by the assessing officers, and if there be such, it is not our province to weigh the testimony to determine where the preponderance lies."

Milwaukee Iron Co. v. S chubel, 29 Wis. 444 (1872) The Board of Review has no authority to value property arbitrarily or capriciously, but must be governed by the sworn evidence before it, where that is clear and uncontradicted; although, if the evidence is conflicting, the decision of the Board may be final.

State ex rel. First & Lumbermen's National Bank of Chippewa Falls v. Board of Review, Chippewa Falls, 237 Wis. 306, 296 NW 614 (1941) The rule on real estate assessment is that value for tax purposes shall be arrived at by the assessor from an actual view or from the best information that can be practically obtained as to the full value which would ordinarily be obtained for property at a private sale, and when the assessor has complied with such rule and the Board of Review has been guided by competent evidence in passing upon fairness of assessment, a court can not disturb the findings.

State ex rel. Home Insurance Co. v. Burt, 23 Wis. 2d 231, 127 NW 2d 270 (1964) Under this section requiring real property to be assessed at the full value which could ordinarily be obtained at private sale, the assessor's valuation must be taken as presumptively correct in proceedings attacking an assessment, but presumption gives way to undisputed competent evidence establishing a lower value or substantially higher value.

**State ex rel. Goldsmith Building Co. v. Bolan, 259 Wis. 460, 49 NW 2d 409 (1951)** Where a relator in a certiorari proceeding conceded that the Board of Review of real estate tax assessment could have placed a value of \$212,000 or \$175,000 upon relator's property, and in view of the fact that there was no evidence before the Board to sustain a finding of a lesser value, relator was not prejudiced by an assessment of \$150,000.

State ex rel. North Shore Development Co. v. Ax tell, 216 Wis. 153, 256 NW 622 (1934) Assessed value of land improvements would not be disturbed, notwithstanding that the taxing authorities introduced no witnesses to contradict the landowner's testimony where from such testimony it could be reasonably concluded that the improvements were assessed at fair value.

If there is credible evidence before the Board of Review that may in any reasonable view support the assessor's valuation, such valuation must be upheld by Board.

State ex rel. Collins v. Brown, 225 Wis. 593, 275 N W 455 (1937) "It has been consistently held that in this state the assessor's valuation is prima facie correct and will not be set aside in the absence of evidence showing it to be incorrect." The fact that the property was sold immediately after the assessment

at a lower price than the assessment does not prove the assessment wrong unless it is shown that the price paid is that which could be obtained at a private sale. The burden of proof is upon the person attacking the assessment.

State ex rel. Evansville Mercantile Ass'n. v. City of Evansville, 1 Wis. 2d 40, 82 NW 2d 899 (1957) The court will not substitute its opinion of property valuation for that of the Board of Review if there is a conflict in testimony respecting the value of the property, the assessor's valuation will be upheld if there is credible evidence before the Board to support it.

Where there was a contemporaneous sale of property which had been subsequently assessed at value greater than the sale price, the taxpayer still had the burden of showing that the sale was made under normal conditions so as to lead to the conclusion that the price paid was that which ordinarily could be obtained for the property.

**Ryerson's Estate, 239 Wis. 120, 300 NW 782 (1941)** In all cases, parties who rely upon sales of property to establish the fair market value for general and inheritance tax purposes should bear the burden of establishing that the sales were made by a person willing to sell but not obliged to sell to a willing buyer who was not obliged to buy, together with such other circumstances as indicate that the price was fairly obtained in an open market.

State ex rel. N.C. Foster Lumber Co. v. Williams, 123 Wis. 61, 100 NW 1048 (1904) In proceedings before a Board of Review to reduce the assessor's assessment, the Board is not bound to accept as true the evidence upon one side or that of the other, but may, in the exercise of its judgment, disregard the evidence on both sides, and fix a valuation between the two extremes.

In proceedings before a Board of Review for the reduction of an assessment of sawmill property for taxation, the testimony of the owner bore mainly on what the property was worth to disorganize and dispose of its parts. The testimony in support of the assessment bore mainly on what the property was worth as an entirety and as a going concern; that is, what the property would bring at private sale, assuming that a buyer, with the same opportunity for the use of the mill as the owner, was at hand, and had the means to buy it. The court held that under s. 70.32, Stats., providing that real property shall be valued at the value which could ordinarily be obtained therefor at private sale, and prescribing what elements the assessor shall consider in determining the value, the evidence of the owner furnished no basis for valuing the property, while the evidence in support of the assessment was sufficient to warrant the Board in adopting the assessor's valuation.

State ex rel. Kimberly-Clark Co. v. Williams, 160 Wis. 648, 152 NW 450 (1915) Disregard, by the Board of Review, of competent testimony, unimpeached by other evidence, which shows the assessor's valuation to be incorrect, is a jurisdictional error.

State ex rel. Kenosha Office Bldg. Co. v. Herrmann, 245 Wis. 253, 14 NW 2d 157, rehearing denied, 245 Wis. 253, 14 NW 2d 910 (1944) Evidence supported the findings that the action of the city Board of Review in confirming the assessment of the taxpayer's realty was arbitrary in that its conclusion to confirm the assessment was predetermined and that it failed to give fair consideration to the taxpayer's testimony to establish that the assessment had not been fixed upon the statutory basis, and hence, justified the trial court in vacating the assessment.

Rahr Malting Co. v. City of Manitowoc, 225 Wis. 401, 2 74 NW 291 (1937) If there is any competent credible evidence to sustain the valuation placed upon the property by assessing officers, the assessment must be sustained by the court, since the court cannot weigh the testimony to determine where the preponderance lies. The valuation given to realty on the taxpayer's income tax report which included

21 8-11 Revised 12/10

income from realty and deductions for insurance and repairs, when considered with evidence of the sale price of the realty, appraised price, and going value, was sufficient, competent, and credible evidence to sustain the assessment of tax officials.

Worthington Pump & Machinery Corporation v. City of Cudahy, 205 Wis. 227, 237 NW 140 (1931) The court stated, "Taxpayer's income tax return and annual report to stockholders is competent evidence as an admission by taxpayer of the value of his property."

State ex rel. Flambeau Paper Co. v. Windus, 208 Wis. 583, 243 NW 583 (1932) The court said that, "It was proper to consider cost, depreciation, replacement value, income, industrial conditions, location and occupancy, sales of like property, book value in a prospectus and appraisals produced by owner."

Superior Nursing Homes, Inc. v. City of Wausau, Board of Review, 37 Wis. 2d 570, 155 NW 2d 670 (1968) It is the obligation of the assessor and Board of Review to determine fair market value of property from best competent evidence available, which may or may not coincide with the construction costs less depreciation.

Central Cheese Co. v. City of Marshfield, 13 Wis. 2d 524, 109 NW 2d 75 (1961) If the company overstated its inventory of cheese for taxation purposes on its Form 10, it would be entitled to prove that fact, but the Board of Review could properly disregard a personal unsupported statement of an officer of the taxpayer to that effect.

The Board of Review in reviewing the assessments of personalty of taxpayers had the power to compel the attendance of witnesses and the production of all records containing material facts.

**Hixon v. Oneida County, 82 Wis. 515, 52 NW 445 (189 2)** The fact that two businessmen, in their testimony as to the value of lands which have been assessed for taxation, differ considerably from the judgment of the assessor and the Board of Review, is not sufficient to impeach the assessment or to show intentional undervaluation.

State ex rel. Lake Nebagamon Ice Co. v. McPhee, 149 Wis. 76, 135 NW 470 (1912) A mere opinion of the owner with reference to the value of personal property, unsupported by facts or circumstances and coupled with evasive answers as to the quantity and market value, does not so nullify the valuation of an assessor that the Board of Review is without jurisdiction to confirm the latter.

**Bauermeister and others v. Town of Alden, 16 Wis. 2d 111 (1 962)** Owners of 22 properties alleged that their lakeshore properties were assessed in 1959 at a much higher ratio (average 96.9%) than six farms they picked out as comparisons which were assessed at an average ratio of 53.8%. The court gave much weight to the fact that these farms were not random samples; and that testimony of tabulated sales of farms sold in 1957, 1958, and 1959 showed that "the particular farms sold were assessed at a higher percentage of the respective sales price than the particular lakeshore properties sold in the same year. . . .

These facts tend to show that there was no discrimination in favor of farms, at least in the assessment of the particular properties sold."

The court continued, "We take judicial notice of the fact that the Department (of Revenue) determined that in 1959, in the Town of Alden, the assessed value of all real estate was 99.2% of full value, and the assessed value of all real estate and personal property combined was 95.6% of full or true value. . . . It is of some significance that the Department, following its own statistical methods, arrived at a result which does not support the plaintiff's contentions." Relief to plaintiffs was denied.

21.8-12 Revised 12/10

**Dolphin v. Board of Review, Village of Butler 70 Wis. 2d 403 (1975)** A taxpayer went to the Board of Review with three separate appraisals of the property in question. No other testimony was presented and the Board stated that they would notify the taxpayer by mail of their decision. After the hearing, the Board went into executive session with the assessor present, but not the taxpayer. At this session, the assessor proceeded to attack the taxpayer's appraisals. Based on this information the assessment was reduced, but not to what the taxpayer's appraisals had indicated.

The court held that the executive session was more than a mere deliberation session. It was closer to a continuation of the quasi-judicial hearing but without the potentially bothersome presence of the objecting taxpayer. This session was ruled improper and amounted to a jurisdictional error on the part of the Board of Review.

State ex rel. 3077 Invest ors Limited Partnership, A Wisconsin Limited Partnership v. Board of Review of the City of W auwatosa, Wisconsin Circuit Court, Milwaukee County, Docket No. 95-CV-000-595, July 14, 1995. In this case, at issue is the credibility of a Board of Review decision in the presence of misstated and insufficient evidence presented by the petitioner.

The Partnership is expected to present the Court with true facts and not with misstatements of the key evidentiary facts before the Board. The Partnership submitted to the Board an <u>unaudited</u> financial report when they initially claimed it was an <u>audited</u> report and they failed to address this discrepancy to the Board in their reply.

The appraisal document the Partnership submitted to the Board fails to explain how they arrived at the valuation figure. None of the exhibits it refers to were presented to the Board, and there are no calculations as to income and/or expenses to support the appraisal. Moreover, although the Board had provided the petitioner with notice of what types of evidence must be presented to the Board, and element number 6 required a copy of an appraisal and that the "Appraiser must be present," the appraiser was not present at the hearing. Thus, there was no competent evidence to support the appraisal, or at the least, the Board was free to give the appraisal the weight it saw fit.

The Partnership provided insufficient information to rebut the presumption of correctness. The Partnership's reliance on *Levine v. Fox Point* is misplaced because that case involved the underassessment of other properties in the tax district, but the Partnership's issue rests with the overassessment of their property only.

It's permissible to use the income valuation method and verify the figures using sales and the sales comparison method (*Waste Management v. Kenosha County Board of Review*, 184 Wis. 2d 541, 558-560 (1994)). The valuation remained at the figure set by the Board.

ABKA Partnership v. Board of Review, Village of Fontana-On-Geneva-Lake, Wisconsin Supreme Court, Case Number 98-0851, (1999) The majority decision determined the management income is "inextricably intertwined" with the resort property and the assessor employed proper data and methodology. The determination of the Board of Review was made according to law and is supported by a reasonable view of the evidence.

The majority cautioned that the determination is not to be ".construed as a broad license to ignore the site of income and thus assess income derived from any off-site property that may have a tenuous relationship to the main property being assessed. It is true that the off-site location of income lends itself to the initial conclusion that the income should not be encompassed in the assessment."

21.8-13 Revised 12/10

The portion of the order upholding the assessor's "rounding" of the final assessed value was remanded with direction to reduce the rounded assessment to the actual assessed value.

ABKA Limited Partnership v. Board of Review of the Village of Fontan a-On-Geneva-Lake, Court of Appeals, District II, No. 98-0851, (1999) The Board's determination that the management income is "inextricably intertwined" with the property is in accordance with the law and is supported by a reasonable view of the evidence. The assessor's reliance on a stabilized operating statement was not improper.

The portion of the order upholding the assessor's "rounding" of the final assessed value was remanded with direction to reduce the rounded assessment to the actual assessed value.

ABKA Partnership v. Board of Review, Village on Fontana on Geneva Lake, Walworth County Circuit Court, Case No. 97CV501 (1 998) It is the Court's opinion that the decision of the Board of Review was based on substantial evidence and was made according to the law. The assessor gave detailed testimony regarding the rental income being properly included in the assessment. The plaintiff never offered any evidence to rebut the assessor. The assessor discussed Wisconsin law that supported his decision and the plaintiff offered no points of law in rebuttal. The assessor presented evidence to support is argument that the income from the rental units are inextricably intertwined with the property and should be assessed with the resort property. In addition, the evidence submitted indicates that the income from the rental units was property included because it is not related to the plaintiff's labor or skills. The management fees will be generated no matter who owns the property simply because the hotel and the off-site units are so intertwined. Next the plaintiff's expert criticized the information considered by the assessor in establishing his opinion of value. The assessor explained every one of the plaintiff's objections to the Board of Review. The plaintiff's cited cases which they believe require the use of the actual income instead of market or estimated income in applying the income approach. These cases were distinguished by the defendant and the court is not satisfied that any methodology or figures used was contrary to the law. Plaintiff's relied on hypotheticals that went beyond the record created at the Board of Review.

Northeast Corporate Centre v. Board of Review of the City of Glendale, Court of Appeals, District I, Case Number 98-2864, (2000) The Board did not require it to produce income evidence in order to perform a valuation, but rather, the Board did so in order to determine whether the properties were comparable and, therefore, could support Northeast's objections. This purpose is entirely consistent with the Board's authority. Northeast does not deny that it failed to make any good faith effort to produce income information about its own property, or to obtain any of the requested information about other properties. Nor does Northeast dispute the Board's argument that it has authority to dismiss a challenge to an assessment if, in fact, a party has failed to comply with a proper request for information.

Northeast failed to carry its burden to establish that the Board acted contrary to law. The Board acted properly when it dismissed Northeast's challenge.

21 8-14 Revised 12/10

Northeast Corporate Centre v. Board of Review of the City of Glendale, Milwaukee County Circuit Court Branch 18, Case No. 97-CV-00 8293 (1997) The court held, "The best information of fair market value is the sale of the property, but there has been no such sale. Next best information is sales of reasonably comparable property and reasonable comparability depends on the degree of similarity between the properties. The income data the Board requested about the alleged comparable properties falls within the elements outlined in the Wisconsin Property Assessment Manual which would be used when evaluating comparable properties. The requested information would have assisted the Board in determining whether the alleged comparable sales were in fact comparable. The question is whether there was an effort to comply with the subpoena. The court stated that it was significant there was no effort, nor was there any evidence on the record of any effort to comply to provide any information whatsoever.

Rite-Hite Corporation and Michael H. White v. B oard of Review of the Village of Bro wn Deer, Wisconsin Court of Appeals, District I, docket 96-3178 (1997) Appeal from a judgement of the circuit court for Milwaukee County. The court held the following: 1) "Under the scope of our review, whether the "comparable" properties identified by Rite-Hite's expert were sufficiently comparable to the Rite-Hite property to be used in arriving at a fair-market value for the Rite-Hite property was the Board's call. Further, the Board credited the assessor's cost-approach methodology over that used by the expert hired by Rite-Hite and White. This, too, was the Board's call. Rite-Hite and White have not demonstrated that the Board's determination was unreasonable or that it represented its will and not its judgement. 2) The assessor testified that he did not believe that the disparity of assessment ratios among the various statutory classes of property violated the uniformity clause. The Board, too, rejected the argument made by Rite-Hite and White that the uniformity clause required uniformity of taxation among all classes of taxable property. This was in error. Accordingly, we remand this matter to the Board for either: a reassessment of the Rite-Hite property in compliance with Article VIII, S. 1 of the Wisconsin Constitution, or a uniformity analysis that demonstrates that the assessment of the Rite-Hite property was done in conformity with that provision. 3) Rite-Hite and White's contention that the assessor cannot ask questions of the witnesses presented by the objecting taxpayer is without merit. 4) Giving the Board access to legal advise on technical and procedural matters advances rather than retards the goal of setting a fair assessment.

John J. Bunker v. City of Green Bay Property Asse ssment Board of Review, T heir Agents, Employees, or Those Acting by Their Direction, or on Their Behalf, Court of Appeals, District III, Appeal number 04-10191-FT, June 29, 20 04 The Board appropriately relied on the comparable sales method in determining the value of Bunker's property. The Board reasonably refused to rehear Bunker's case. Bunker cites no authority supporting his right to present evidence after the Board of Review's decision instead of during the initial hearing.

#### **APPEALS**

Once the Board of Review has adjourned, the appeal of an assessment must follow the procedures outlined in Chapter 18-Board of Review & Assessment Appeals. Whenever the valuation of property is being questioned, the taxpayer must have first appeared before the Board of Review and presented sworn oral testimony.

Central Cheese Co. v. City of Marshfield, 13 Wis. 2d 524, 109 NW 2d 75 (1961) Where the Board of Review had adjourned sine die, it could give no further consideration to the assessment.

**State ex rel. Bues v. Phelps, 174 Wis. 203 (1921)** The court held, "A taxpayer must first appear before the Board of Review, object to the valuation of his property and make full disclosure of this property before bringing action to question his assessment."

21 8-15 Revised 12/10

Milwaukee County v. Dorsen, 208 Wis. 637, 242 NW 515 (1932) A taxpayer who does not appear before the Board of Review and object to the validity of the tax sought to be imposed cannot thereafter question the tax imposed on either the property or the income.

Pelican Amusement Co. v. Town of Pelican, 13 Wis. 2d 585, 109 NW 2d 82 (1961) The taxpayer, who claimed that the real and personal property taxes were illegal and excessive was required to file written objections with the clerk of the Board of Review and to appear before the town Board of Review and make full disclosure of all of the taxpayer's property before bringing an action for the recovery of the alleged illegal excessive taxes paid.

In cases of illegal taxes not involving the amount or valuation of property or excessive assessment, it is not necessary to comply with the statutes requiring the taxpayer to file a written objection and appear before the town Board of Review.

**Highlander Co. v. City of Dodgeville, 249 Wis. 502, 25 NW 2d 76 (1946)** An assessment on property on any basis other than the full value obtainable at private sale, as required by statute, is illegal and if the assessment is so substantially out of line with other assessments as to impose an inequitable tax burden, the taxpayer may proceed under par. 74.73, Stats., relating to the recovery of taxes unlawfully assessed.

State ex rel. J.S. Stearns Lumber Co. v. Fisher, 124 Wis. 271, 102 NW 566 (1905) "In order for the appellate court to remove the findings of the Board, the evidence must be overwhelmingly against the Board's findings."

State ex rel. Garton Toy Co. v. Town of Mosel, 32 Wis. 2d 253, 145 NW 2d 129 (1966) If the assessor or the Board of Review has excluded from consideration evidence entitled to consideration or the assessor has based the valuation on improper considerations, has gone upon false assumption or theory in determining the amount of the assessment, has given unwarranted effect to facts considered, or has drawn from the unwarranted conclusions, the assessment must be set aside on certiorari.

On appeal, the Supreme Court would not determine the values in reassessment to follow remand upon the vacation of the assessment; reassessment would be the function of the assessor, corrected if necessary by the Board of Review.

State ex rel. John R. Davis Lumber Co. v. Sackett, 117 Wis. 580, 94 NW 314 (1903) Where a Board of Review commits a jurisdictional error in increasing the valuation of property, injustice to the owner is presumed, in the absence of any showing to the contrary in the record of the proceedings of the Board, and upon a proceeding by certiorari to challenge the assessment, if there is no affirmative showing that substantial justice has been done, it is error to quash the writ upon the ground that the petitioner has not shown injustice.

Marina Fontana et al v. Village of Fontana-on-Geneva Lake, 69 Wis. 2d 736, 233 NW 2d 349 (1975) Taxpayers bought action against the village under s. 74.73, Stats., (Recovery of Illegal Taxes) claiming an excessive increase in the valuation of the real estate owned by them. They also claimed that they were not given notice of the increased assessment even though it was in excess of \$100 as required by s. 70.365, Stats. The village countered these claims by pointing out that according to the case of *Pelican Amusement Co. v. Pelican, 13 Wis. 2d 585*, any objection to the assessment must begin at the Board of Review. The taxpayers had not appeared at the Board. The village also contended that the taxpayers failed to properly plead which alternative provision of s. 74.74, Stats., they relied on for the reassessment of the property taxes. The court found that the Pelican case was decided in 1961 and that s. 70.365, Stats., was enacted two years later. This later enactment of s. 70.365, Stats., modified the holding in the Pelican case. The

21 8-16 Revised 12/10

failure to give the required notice of assessment waived the taxpayer's obligation to appear at the Board of Review. The court dismissed the village's second contention that the taxpayers did not properly plead which alternative provision of s. 74.74, Stats., because the responsibility of determining which alternative to proceed under, lies with the trial court.

State ex rel. Geipel v. City of Milwaukee 68 Wis. 2d 726, 229 NW 2d 585 (1975) The scope of review by certiorari is strictly limited in Wisconsin. . . . the reviewing court may consider only. . . .

- 1. Whether the Board kept within its jurisdiction;
- 2. Whether it (the Board of Review) acted according to law;
- 3. Whether its action was arbitrary, oppressive or unreasonable and represented its will and not its judgement; and
- 4. Whether the evidence was such that it might reasonably make the order a determination in question.

**Duesterbeck et. al. v. To wn of Koshkonong Boar d of Review**, **Court of Appeals, District IV, Case Number 98-3048, (1999)** The Town violated the rule of uniform taxation when the assessor applied a different method when valuing the Blackhawk Bluff properties, than it applied to other lakefront residential properties, and to other residential properties in the Town in 1993.

The Appeals Court concluded that the 1994 valuations were also the result of the discriminatory appraisal practices used by the assessor in 1993, and, therefore, that the Town's 1994 valuations violated the rule against uniform taxation as well.

The court found the Duesterbeck Owners were entitled to relief for <u>both</u> years; that the circuit court had properly exercised its authority in ordering a refund; and that the Duesterbeck owners are entitled to costs. The court voided the refund for the Saenger Trust Owners, since they did not appeal their 1993 assessment to the Board of Review.

Karen M. Joyce v. Town of Tainter, Court of Appeals, District III, Case Numbers 99-0324 and 99-1421, (1999) The orders were affirmed by the Appellate Court based on the following: 1) the assessor acted as a de facto public officer, even if the assessor was not appointed correctly; and 2) a reasonable view of the evidence before the board indicates that the assessor did consider comparable sales.

U.S. Bank National Association, et. a l. v. City of Milwaukee, Court of Ap peals, District I, Appeal Number 03-0724, September 30, 2004 What impact does *Nankin* have on Wisconsin Statutes Section 74.37 for property owners in Milwaukee County?

Fourteen City of Milwaukee property appeal an order dismissing their claims for property tax refunds under Section 74.37 against the City. Prior to the *Nankin* decision, Milwaukee County property owners were not allowed to challenge property taxes under Section 74.37. *Nankin* declared this restriction to be unconstitutional.

The Court decision is based on the following issues:

**A. Wisconsin Stat. §7 4.37(2)(b)5**. Issue: The City of Milwaukee's BOR is not done by Jan 31, so taxpayers cannot meet the deadline.

21.8-17 Revised 12/10

First, a citizen's resort to the courts may not be frustrated because inaction by the governmental body whose action the citizen seeks to contest makes impossible the citizen's compliance with rules requiring the citizen to act within a certain time.

Second, "[t]he cardinal principle of statutory construction is to save and not to destroy. Thus, where part of a statute is struck, portions of other statutes that conflict with the surviving statute should not be allowed to nullify full operation of the surviving statute-especially when those now-inconsistent provisions were compatible with the statute before the excised part was removed.

B. Wisconsin Stat. §§74.37(4)(a) & 70.47. Issue: Milwaukee taxpayers cannot comply with 70.47(13).

§74.37(4)(a) says that taxpayers need not comply with §70.47(13) before they may use Wis. Stat. §74.37. It is immaterial that City of Milwaukee taxpayers cannot comply with §70.47(13); they never had to comply with it.

C. Wisconsin Stat. §74.37(4)(b). Issue: Milwaukee taxpayers cannot comply with the payment statutes referenced.

Again, under the rules of statutory construction we have already discussed, the intent of the legislature that protesting taxpayers must first pay their taxes before they may use Wis. Stat. §74.37 can be easily obeyed by, as the trial court recognized, substituting the provision applicable to City of Milwaukee taxpayers; the pre-payment concept is the significant part of the legislative scheme, not the specific provision implementing that scheme.

**D. Wisconsin Stat. §74. 37(4)(c)**. Issue: The omission of any reference to (16) in 74.37(4)(c) read literally, means that City of Milwaukee taxpayers could bring BOTH a Writ of Certiorari and a claim under 74.37.

First, as we have already discussed, Wis. Stat. §70.47(13) does not apply to City of Milwaukee taxpayers. There is thus no conflict. Second, as to the trial court's concern that City of Milwaukee taxpayers will attempt to use *both* Wis. Stat. §§74.37 and 70.47(16) to challenge a tax assessment, we question whether given the clear advantages of the procedures authorized by §74.37, *Nankin*, 2001 WI 92 at ~19-33, 245 Wis.2d at 101-108, 630N. W.2d at 148-151, any City of Milwaukee taxpayer would be tempted to also use the writ-of-certiorari procedure set out in §70.47(16).

E. Wisconsin Stat. §70.47(16). Issue: The only appeal is via certiorari, by statute.

§74.37 trumps any provision that was once, but no longer is, consistent with its provisions, and this includes that part of §70.47(16) that says that those contesting City of Milwaukee property-tax assessments may only seek judicial review of those assessments *via* certiorari.

Armin Nankin, Trustee of the Gertrude H. Weiss Revocable Trust v Village of Shorewood, Wisconsin Supreme Court decision, Case Number 99-1058, (2001) We conclude that Nankin has met his burden of proving that section 74.37(6), Wis. Stat. is unconstitutional as a violation of equal protection. The classification established in this statutory section treats members of the class significantly different than members outside the class. We cannot determine any rational basis for this disparate treatment. Accordingly, we find this statutory section unconstitutional. We reverse the decision of the court of appeals and grant summary judgment in favor of Nankin. Because the legislature has not indicated its intent otherwise, we conclude that section 74.37(6) is severable from the remainder of the statute.

21 8-18 Revised 12/10

## **GENERAL**

# TAX INCREMENTAL FINANCING

Sigma Tau Gamm a Fraternity House v. City of Menom onie, 93 Wis. 2d 392 (1980) The City of Menomonie approved the formation of a Tax Incremental District. Under the Tax Incremental Law, cities are authorized to create tax incremental districts to assist in financing needed public improvements in areas, 25% of which are blighted, in need of rehabilitation or conservation work (s. 66.435, Stats.), or suitable for industrial sites (s. 66.52, Stats.). Included in this city of Menomonie district was the Sigma Tau Gamma Fraternity House. Even though the fraternity house was in satisfactory condition, the city started condemnation proceedings to take the property for elimination of blighted slum areas and encourage improvements under the tax incremental financing.

The owners of the fraternity house challenged

- 1. the right of the city to condemn property under the Tax Incremental Law; and
- 2. the constitutionality of the Tax Incremental Law because of:
  - a) lack of uniformity and
  - b) lack of public purpose.

Addressing the first challenge, the court held that tax incremental financing is authorization for financing not condemnation. Any proceedings to take property must be done according to appropriate condemnation laws. Since all legislative enactments are presumed constitutional, the court held the Tax Increment Law as constitutional.

**State ex rel. Olson v. City of Barabo o Joint Review Board,** 252 Wis.2d 628, 643 NW2d 796, 2002 Wi. APP .64, (2002) The Court found that the meeting notice contained the required elements as required by law. They also found that anyone interested in the TIF district was reasonably apprised that they should attend the Joint Review Board meeting. The notice made clear that the board would be considering whether to approve the TIF district.

On the expenditure issue, the Circuit Court stated "It was the common councils responsibility to authorize expenditures, and that the Joint Review Board had no authority to approve or deny individual portions or items of the project plan." The Court of Appeals agreed with the Circuit Court with regard to the Joint Review Boards duties.

The Court also found that the Joint Review Board is not barred from approving a TIF District if some land within the district would have been developed without being in a TIF. The Court of Appeals noted that the review board must look at the district "as a whole" and determine whether development would occur without the use of tax incremental financing.

In conclusion the Court of Appeals found that the Joint Review Board acted according to the law and that its decision was reasonable.

21.9-1 Revised 12/10

# **OBJECTION TO COUNTY ASSESSMENT**

Village of Silver Lake and Town of Randall v. Wisconsin Department of Revenue, Kenosha County Circuit Court (1978) A request for the Wisconsin Department of Revenue to redetermine a county assessment was filed by two municipalities within the county. The court found the request was not provided for in the statutes, which limits such review or redetermination to those complaints brought on by the county, not by the municipalities within the county.

**Thompson v. Kenosha County, 64 Wis. 2d 673, 221 NW 2d 845 (1974)** The court held that abolishing the office of town assessor in favor of a county assessor system (s. 70.99, Stats.) does not violate the uniformity clause.

# MUNICIPAL SERVICES ON TAX ROLL (SPECIAL ASSESSMENTS)

**Opinion of Attorney General (January 12, 1968)** "you asked whether towns, villages and cities may add to their tax rolls the amounts due from property taxpayers for goods and services such as gravel, snowplowing and blacktopping, which have been furnished by the taxing district to the taxpayer.

Certainly in the absence of any statute authorizing such a practice, a taxing district would have no basis for adding such items to the regular tax roll and treating these amounts due as liens upon the property. In some instances the amounts due for goods and services furnished by a municipality may be added to the tax roll, but this is pursuant to express statutory authority. See, for example, section 94.22 regarding the cutting of noxious weeds by a municipality, and section 66.069(1) (b), regarding amounts due for water."

# FOREST CROP LAND

**58 Opinion of Attorney General 8 (1969)** "In order to be eligible for entry under the forest crop law, the lands must be continuous or contiguous, and 40 or more acres individually, would not be eligible even if they total more than 40 acres, for 'contiguity' is the essence of the definition of the word 'tract' as it appears in s. 77.02(1), Wis. Stats. Such detached lands would, however, be eligible for entry under the Woodland Tax Law (Sec. 77.16, Wis. Stats.)."

Section 77.16, Stats., now restricts entry under the woodland tax law to lands of 10 acres or more.

NOTE: Due to statutory changes, lands may no longer be entered in the Forest Crop Land or Woodland Tax Law programs. Lands must be entered in the Managed Forest Land program. See Chapter 6 of Volume I for further information on this program.

# STATE ASSESSMENT OF MANUFACTURING PROPERTY

S.C. Johnson & Sons, Inc. v. Wisconsin Department of Revenue, Court of Appeals, District IV, Docket No. 95-3215, (1996) The resolution of this case depends on an interpretation of Section 70.995, Wis. Stats. If the plain meaning of the statute is clear, then the rules of statutory construction or other extrinsic aids are not examined by the Court. UFE Inc. v. LIRC, No. 94-2794, [slip op. at 4 (Wis. May 22, 1996)].

The first two sentences of Section 70.995(1)(a), Wis. Stats., creates three categories of manufacturing property: (1) lands, buildings, structures and other real property used in manufacturing, assembling, processing, fabricating, making or milling tangible personal property for profit; (2) warehouses, storage facilities and office structures when the predominant use is in support of property belonging to the first group; and (3) all personal property owned or used by any person in this state engaged in any of the activities mentioned and used in the activity.

21.9-2 Revised 12/10

Section 70.995(1)(a), Wis. Stats., does not provide that structures used predominantly in support of manufacturing property are manufacturing property. It plainly limits the support structures that qualify as manufacturing property to warehouses, storage facilities or office structures.

The plain language of Section 70.995(1)(a), Wis. Stats., cannot be ignored. Armstrong Park is not incorporated into a structure that is used for manufacturing and it is not a warehouse, storage facility, or office structure.

Although the introductory language of Section 70.995, subsection (2) confuses the distinction between the activities or industries included in the definition of manufacturing and the type of property included in the definition of manufacturing property, a reasonable interpretation of subsection (2) is that it defines the activities or industries that are considered manufacturing. It does not add a fourth category of manufacturing property.

This conclusion is based on two reasons: First, subsection (1)(d) refers to the classification in subsection (2) as "activities"; Second, the Petitioner's fourth category includes the second category, making an extra requirement that the support structure be a warehouse, storage facility or office structure. Courts should avoid interpreting extra constructions into statutes. *State v. Wachsmith*, 73 Wis.2d 318, 324, 243 N.W.2d 3410, 3414 (1976).

The Wisconsin Supreme Court denied S.C. Johnson's petition for review on September 17, 1996. The Court of Appeals decision stands.

State ex rel. Fort Howard Paper Co. v. State of Wisconsin, Lake District Board of Review, 82 Wis. 2d 491, 263 NW 2d 178 (1978) The court found the assessment of manufacturing property as provided in s. 70.995, Stats., does not violate either the uniform taxation or the equal protection clauses of the Wisconsin Constitution. The taxpayer failed to prove that the revaluation of manufacturing property over a four-year period would violate s. 70.32, Stats., requiring full value assessments.

Zip Sort, Inc., d/b/a Federal Mailing Systems v. Wisconsin Department of Revenue, Court of Appeals, District IV, Case No. 00-2824, (2001) Zip Sort first argues that de novo review is necessary because the question the TAC faced was one of first impression, as well as one where it had no special expertise. Zip Sort asserts that it uses technology not contemplated by the SIC manual, which was published in 1987, and that the TAC therefore could not rely on the SIC manual. We disagree. Even assuming the TAC has not previously decided whether the application of bar codes to mail is manufacturing under section 70.995, it is still entitled to some degree of deference. Assuredly, this is not the first time that the TAC has been called upon to make section 70.995 determinations for business activities that, due to technological advances, were not specifically contemplated by the fourteen-year old SIC manual. The assessment manual is promulgated by DOR and is the primary document for defining assessment standards and practices in Wisconsin. See Campbell, 210 Wis. 2d at 258. The assessment manual explicitly recognizes that not all business activities will be covered by the SIC manual, and it sets forth the three questions precisely for the purpose of interpreting "the criteria and general definitions included in section 70.995(1)(a) and (b)". The TAC's decision to apply the three questions in the assessment manual in interpreting section 70.995 was therefore The questions themselves refer to language in the statute, and Zip Sort's assertion that the general definition of "manufacturing property" in the statute must be analyzed independently of the questions is no more reasonable that the interpretation of the TAC.

We conclude that the TAC is experienced in interpreting section 70.995, and that any inconsistency in its past decisions was with regard to an issue not dispositive of this case. We disagree with Zip Sort's assertion that the correct standard of review is de novo.

The TAC's interpretation of section 70.995(1) (a) is reasonable, and the alternative proposed by Zip Sort is not more reasonable. Therefore, we need not determine whether the proper standard of review is due weight deference or great weight deference.

**APV North America, Inc. v. Wisconsin Depart ment of Revenue,** Wisconsin Tax Appeal Commission, Docket Number 01-M-220, December 13, 2002. The Tax Appeals Commission granted the Department of Revenue's (DOR) motion and dismissed the petition for review. The Commission lacks matter jurisdiction over the petition because North America, Inc. (APV) was not aggrieved by the action of the State Board of Assessors. They requested and received a reduced assessment.

APV owns a manufacturing property in Lake Mills. The DOR assessment on the property was \$6,889,700. APV filed an objection with the State Board of Assessors stating the property should be valued at \$6,000,000 based on the asking price of the property. At the time, APV was negotiating the sale of the property.

The Board of Assessors issued its Notice of Determination for \$6,000,000 on October 16, 2001.

APV and the buyer agreed to a price of \$4,400,000 after receiving the Notice of Determination but before filing the petition for review. APV filed a petition for review with the Commission to further reduce the assessment to \$4,400,000. On January 4, 2002, the property sold for \$4,400,000.

# **RECOVERY OF TAXES PAID**

S.C. Johnson & Sons, Inc. v. Town of Caledonia, Court of Appeals, District II, Docket No. 95-270 0, October 23, 1996. Affirmed and cause remanded. Traditionally, statutes have permitted an action for the recovery of illegal taxes paid. In *Pelican Amusement Co. v. Town of Pelican, 13 Wis. 2d 585, 109 N.W.2d 82 (1961)*, the Supreme Court ad-dressed sec. 74.73(1), Wis. Stats., 1957, the predecessor statute to the present sec. 74.37, Wis. Stats. That statute permitted an action for the recovery of illegal taxes paid (*Pelican, 13 Wis.2d at 591, 109 N.W.2d at 85*). The court said: "Prior to 1955, sec. 74.73(4), Wis. Stats., required an allegedly excessive assessment to be re-viewed by an appeal from the determination of the board of review by a writ of certiorari to the circuit court." Note: By ch. 440, Laws of 1955, the provision that required an appeal from the determination of the board of review was eliminated.

The language in sec. 74.37(4)(a), Wis. Stats., when compared with the certiorari statute, sec. 70.47(13), Wis. Stats., supports the interpretation that sec. 74.37(4)(a), Wis. Stats., embodies the *Pelican* rule that envisions the alternative methods of judicial review.

In 1987, the legislature enacted sec. 74.37, Wis. Stats., in its current form. Consistent with the *Pelican* holding, subsec. (3)(d) of this statute authorizes an action in circuit court to collect the amount of the claim not allowed.

Section 74.37, Wis. Stats., carries language that signals the legislative intent to create a separate and distinct method of judicial review.

Since the legislature eliminated the certiorari method of judicial review by the language in sec. 70.47(13), Wis. Stats., it contemplated another in sec. 74.37(3)(d), Wis. Stats., by providing for a separate action in the circuit court. For example, before an action under sec. 74.37, Wis. Stats., may be commenced, the taxpayer must first pay the disputed tax and comply with the claim procedures set out in the statute—Section 74.37(4)(b), Wis. Stats. Section 70.47, Wis. Stats., carries no such requirement.

The legislature provided a clear signal that they contemplated alternative methods of judicial review at the option of the taxpayer when constructing sec. 74.37(4)(c), Wis. Stats. Section 74.37(4)(c), Wis. Stats., provides that no action may be brought under this statute if the taxpayer has contested the assessment for the same year under sec. 70.47(13), Wis. Stats., the certiorari statute. Sec. 74.37(3)(d), Wis. Stats., allows for a trial de novo as a means of judicial review when the taxpayer claims an excessive tax.

The Town failed to meet the exceptions of the "no standing rule" and thus could not make a valid argument that Johnson's interpretation of the statute produced a constitutional violation of the uniformity clause.

Because the Town raised a statutory construction argument, the trial court is correct to examine this argument as a constitutionality issue. In similar situations where a municipality sought to defend a taxpayer's suit by raising claims of unconstitutionality, the Wisconsin Supreme Court has analyzed the question under the "no standing" rule and its exceptions. See, for example, Fulton Found . v. Department of Taxation, 13 Wis.2d 1, 11, 108 N.W.2d 312, 317 (1961) and Associated Hosp. Serv., Inc. v. City of Milwaukee, 13 Wis.2d 447, 469, 109 N.W.2d 271, 282 (1961).

The rule does not apply: (1) when the governmental agency has a duty to raise the issue, or the agency will be personally affected if it fails to do so, and the statute is held invalid; and (2) if the issue is of "great public concern." The Town did not meet any of these conditions.

# SUBDIVIDED PROPERTY

Whitecaps Homes, Inc. v. Kenosha County Board of Review, Wisconsin Court of Appeals, District II, Docket No. 96-1913, (1997) The court must consider: "(1) [w]hether the board kept within its jurisdiction; (2) whether it acted according to law; (3) whether its action was arbitrary, oppressive or unreasonable and represented its will and not its judgment; and (4) whether the evidence was such that it might reasonably make the order or determination in question." Metropolitan Holding Co. v. Board of Review, 173 Wis.2d 626, 630, 495 N.W.2d 314, 316 (1993) (citations omitted).

Because the Whitecaps development has relatively small lot sizes, the front foot method is more appropriate to use than the square foot method according to the *Wisconsin Property Assessment Manual*, Part I at page 8-2

For the Board to choose an across-the-board reduction in such an instance is not arbitrary when the lots and the lots containing partially completed homes in a development are so similarly situated and it is apparent that the assessor's initial valuation considered those lots and partially completed homes which presented unique characteristics.

The Board's decision to reduce the overall land assessments by some percentage was a proper exercise of its discretion.

The value assigned to each lot by a developer who sells only home packages may not necessarily be considered comparable to an arm's-length sale.

The evidence before the Board provided a "substantial basis" for the Board's decision to reject the assessor's methodology and utilize a flat assessment value for these lots. See *N.C. Foster Lumber Co.*, 123 Wis. at 65, 100 N.W. at 1049.

## **USE-VALUE OF FARMLAND**

Mallo v. Wisconsin Department of Revenue, 253 Wis2d 391, 645 N.W2d 853, 2002 WI 70, (2002) The summary judgment from the Dane County Circuit Court in favor of DOR was affirmed and the action dismissed. Section 70.32(2r), Wis. Stats., grants the DOR authority to promulgate Wisconsin Administrative Code Section Tax 18.08, implementing full use value assessment of agricultural land beginning January 1, 2000. After reviewing the plain language of the sec. 70.32, Wis. Stats., the court concluded it is unambiguous and gives DOR the authority to promulgate Wis. Admin Cost Tax 18.08. In addition, the legislature was aware of the pending challenge to the proposed rule's impact and neither legislative committee objected to the rule.

Ray Mallo and Wanda Mallo v. Wisconsin Department of Revenue, Court of Appeals, District 4, Case #00-3252, (2001) The Court held that resolution of this appeal is undeniably a matter of substantial statewide importance because the immediate full implementation of the agricultural-use-value provides a substantial benefit to some property owners and presumably increases the tax burden of other property owners throughout the state. The three members of the Appellant Court believe the Wisconsin Supreme Court is the appropriate forum to resolve this controversy.

**Norquist v. Zeuske, 253 Wis 2d 445, 645 N.W.2d 869, 2002 WI 69 (2 002)** The Wisconsin Supreme Court was petitioned to review the unpublished decision of the Court of Appeals in *Norquist v. Zeuske*, case number 98-2795 that dismissed the complaint. The Court of Appeals affirmed the Dane County Circuit Court decision dismissing the complaint. The plaintiffs challenged the constitutionality of section 70.32 (2r), Wis. Stats., providing use-value assessment of agricultural land as of January 1, 2000, in Dane County Circuit Court. The case was dismissed after the judge concluded the plaintiffs failed to carry their burden of proving the statute was unconstitutional. The Wisconsin Supreme Court Held the decision in *Mallo* makes this case moot and the petition for review is dismissed.

John O. Norquist, et al. v. Cate Zeuske, Secretary of the DOR, Wisconsin Supreme Court, Docket No. 96-1812, (1997) Original action for declaratory judgment: Dismissed without prejudice.

Because the value of Jorgensen's agricultural land could decrease and will inevitably change by a degree different from other agricultural land, he has demonstrated the injury necessary for standing to challenge the constitutionality of sec. 70.32(2r), Wis. Stat. (Mr. Jorgensen is one of the appellants in this case).

To prove whether secs. 70.32(2r)(a) and (b), Wis. Stats., violate the Uniformity Clause of the Wisconsin Constitution, an owner of agricultural land will have to (1) satisfy the initial burden by proving that his agricultural land is over assessed and that other agricultural land is under assessed as a result of the statute, and (2) demonstrate beyond a reasonable doubt that sec. 70.32(2r), Wis. Stat., does not create uniform taxation of agricultural land to the extent practicable.

Jorgensen has not offered any evidence that his property is over assessed or that other agricultural land is under assessed, but it is apparent that some agricultural land will change in value and cause Jorgensen's property to not be treated uniformly. However, this information is not sufficiently developed and thus a decision in this case would be premature.

A determination of the constitutionality of sec. 70.32(2r), Wis. Stats., must await a more developed record. A property owner may be able to prove the statute unconstitutional in the future.

Because this action is premature, the question of whether secs. 70.32(2r)(a) and (b), Wis. Stats., are severable from sec. 70.32(2r)(c), Wis. Stats., has not been reached.

21.9-6 Revised 12/10

The Court held that Jorgensen, who owns agricultural land, has standing to challenge the constitutionality of sec. 70.32(2r), Wis. Stats., but given the state of the record, a decision by this court would be premature. Motion for reconsideration denied as of 06/26/97.

## COMPENSATION FOR PARTIAL TAKING OF LAND

National Auto Truckstops, Inc. v. State of Wisconsin, Department of Transportation, 2003 WI 95, July 8, 2003 The Supreme Court reviewed the decision from the Court of Appeals. The Supreme Court affirmed in part, reversed in part, and cause remanded.

National Auto Truckstops, Inc. (National) petitioned the Supreme Court to review the decision of the court of appeals related to exclusion of certain evidence when determining an appropriate amount of compensation for the partial taking by the Department of Transportation (DOT). DOT condemned 0.27 acres of National's frontage along Highway 12 for a reconstruction and widening project. The jury awarded National \$275,000. The circuit court denied the motions from National and DOT for a new trial. National appealed the decision and the court of appeals affirmed the judgment and order of the circuit court.

National owns a truckstop outside of Hudson near the intersection of U.S. Highway 12 and Interstate 94. Before the Highway 12 reconstruction project the truckstop had two direct access points, one for trucks and the other for cars. The truckstop consists of a travel center, diesel and gasoline sales, a restaurant, convenience store, diesel truck services and other services. Twin City East manages and operates the truckstop through a lease with National.

The Supreme Court reviewed two issues in this case:

- 1) Did the circuit court erroneously exclude evidence of the alleged damages due to a change in access to National Auto's property; and
- 2) Did the circuit court erroneously exclude evidence based on the income approach when valuing the taken property?

DOT acquired National's property under Wisconsin Statutes section 84.09. DOT claims it changed access to the truckstop as an exercise of its police power and the action is not compensable. The Supreme Court disagreed with DOT. In previous cases, the Supreme Court has stated "the Wisconsin statutes specifically provide that compensation shall be paid when there is a partial taking of premises, such as access rights under the power of eminent domain."

The Supreme Court held that the circuit court erroneously excluded evidence related to National's alleged damages due to the change in access. This issue was remanded to the circuit court for a jury to determine if the change in access was reasonable. No compensation will be awarded if the jury finds the change in access was reasonable. If the jury finds the change was not reasonable, National will be entitled to just compensation.

The circuit court did not err when it excluded income approach information to value the condemned portion of National's parcel. The Supreme Court ruled in *Leathem*, 94 Wis. 2d at 413 that income evidence is normally inadmissible to establish property values since the business income depends on too many variables, such as an owner's skill and talent, and is therefore not reliable as a guide to fair market value. There are three exceptions to this rule: 1) when the character or the property is such that profits are produced without the labor and skill of the owner; 2) when profits reflect the property's chief source of value; and 3) when the property is so unique that comparable sales are unavailable. "...Wisconsin law holds that income evidence is never admissible where there is evidence of comparable sales." The court of appeals noted that evidence of comparable sales was available in this case.

21.9-7 Revised 12/10

National believes income evidence should be allowed since there is a lease and the rental income is non-speculative. The Supreme Court disagreed stating they are bound by prior case law deeming that "income evidence is never admissible where there is evidence of comparable sales." In *Leathem* the Supreme Court stated "…because there was evidence of market value based on comparable sales, for that reason alone the trial court was justified in holding valuation based on income to be inadmissible."

#### BILLBOARDS

Adams Outdoor Advertising, v. City of Madison, Supreme Court of Wisconsin on certi fication from the Court of Appeals, Case No. 2005AP508, July 13, 2006. The Supreme Court reversed the City's assessment. The case has been sent back to the Circuit Court pending reassessment of Adams' billboards by the City or until the parties reach a settlement.

Adams appealed under Wis. Stat. § 74.37 after appearing at the Board of Review. The Court consolidated the 2002 and 2003 actions. The City's Assessor testified the billboards were appraised using the income approach since there were no recent arm's-length sales of billboards and no reasonably comparable sales information.

The City was entitled to use the 3<sup>rd</sup> tier methods of assessment to assess the billboards in the absence a recent arm's-length sale. The income approach used cannot be the sole controlling factor in determining value as the prevailing practice for assessing billboards throughout Wisconsin and the United States uses the cost approach. The City erred by including the value of billboard permits in the assessment since the permits are not tangible personal property.

"We conclude that because billboard permits are real property, as defined in Wis. Stat. § 70.03, the income attributable to them is properly included in the real property tax assessment, not the personal property tax assessment. Any value attributable to the billboard permits is not inextricably intertwined with the structure of the billboards. The primary value of the permits is unrelated to the structures; rather, the primary value of the permits appertains to the location of the underlying real estate."

The City's use of the income approach violating the Uniformity Clause was not questioned due to the (2) stated errors immediately above.

21.9-8 Revised 12/10

# CONSTITUTIONALITY OF APPEALS OPTIONS

**Metropolitan Associates v City of Milwaukee**, Wisconsin Court of Appeals, District I, Appeal No. 2009AP524, September 9, 2009

Act 86 provides an alternative appeals process in lieu of 74.37(3)(d) which grants property owners the right to appeal a BOR decision to circuit court for certiori review. The alternate appeal process was implemented in Milwaukee as the standard procedure for appeal. Act 86 also gave other municipalities the option of utilizing the alternate appeal process by passing an ordinance to that effect.

Metropolitan asserted that Act 86 violated the equal protection clauses of both the US and state constitutions by depriving property owners in Milwaukee, and those in opt-in municipalities, of an independent action in circuit court for appealing assessments. The circuit court agreed.

The appeals court reversed the circuit court's decision stating that the alternate appeals process granted under 704.47(13) and 70.47(16)(a) provides property owners with the functional equivalent of a full trial. The court ruled that the treatment of taxpayers operating under the new options were not 'substantially different' than the treatment of taxpayers in jurisdictions where an action for certiori under Sec. 74.37(3)(d) Wis. Stats., is preserved.

**PENDING.** Metropolitan appealed to the Supreme Court who is expected to render an opinion in 2010 on the following issues: Does 2007 Wisconsin Act 86 violate the equal protection clause, and specifically, is the appeal court's decision in this case in conflict with the Supreme Court's decision in Nankin v village of Shorewood.

21.9-9 Revised 12/10

# CHAPTER 22 PROPERTY TAX EXEMPTIONS

The state constitution grants the legislature power to prescribe what property shall be taxed. This mandate also implies the power to prescribe what property is exempt from taxation.

The authority to levy property tax comes from Sec. 70.01, Wis. Stats. which states "taxes shall be levied...upon all general property in this state except property that is exempt from taxation."

The power given to the legislature to exempt property from taxation can range from exempting a person to exempting an entire class of property according to its views of public policy or expediency within the restrictions of the uniformity clause of the Wisconsin Constitution.

Part I of this chapter gives general information including the process for applying for an exemption, evaluating exemptions, categories of exemptions, and definitions that are applicable to multiple exemptions.

Part II contains detail requirements and considerations related to some of the more complex exemptions.

Part III is an Exemption Guide showing all exemptions under Sec. 70.11 Wis. Stats., in table format.

22-1 Revised 12/10

# **PART 1: OVERVIEW OF EXEMPTIONS**

There are two categories of exempt property:

- Property specifically exempted by statute through ownership, use of the property, or a combination of ownership and use.
- Property that is exempt from property tax, but taxable by special methods.

Some taxable property is assessed by someone other than the local assessor. An example is manufacturing property which is assessed by the state. While the municipal assessor is not responsible for valuing such property it is still taxable and should not be confused with property which is exempt.

# **BURDEN OF PROOF**

In 1998, the state legislature codified the presumption of taxability by enacting Sec. 70.109, Wis. Stats., which states "Exemptions under this chapter shall be strictly construed in every instance with a presumption that the property in question is taxable, and the *burden of proof is on the person who claims the exemption.*"

# **EXEMPTIONS STRICTLY CONSTRUED**

In many of the cases discussed in Chapter 21, the courts consistently held that taxation is the rule and exemption the exception. In the case of *State ex rel. Bell v. Harshaw*, 76 Wis. 230 (1890), the court said: "Exemptions from taxation are regarded as in derogation of the sovereign authority and of common right, and, therefore, not to be extended beyond the exact and express requirements of the language used, construed strictissimi juris. *Railroad Co. v. Thomas*, 132 U.S. 185, 10 Sup. Ct. Rep. 68; Railroad Co. v. Dennis, 116 U.S. 668, 6 Sup. Ct. Rep. 625."

## THE EXEMPTION APPLICATION

# **REAL PROPERTY EXEMPTIONS**

In 1998 Sec 70.11 Wis. Stats. Was amended to require the owner seeking exemption of a property, to file, <u>on or before March 1</u>, an application (Form PR-230) along with any necessary attachments. The form must be filed with the assessor of the taxation district where the property is located. The filing requirement applies only to new exemption requests. Owners of properties already exempt are not required to fill out the form. Failure to complete the form in its entirety and file with the assessor by March 1 may result in denial of the exemption.

Some entities are not required to file a Property Tax Exemption Request form. These include:

Property of the State
Municipal Property
Housing exempt under section 66.12012(22)
Crops
Sec. 70.11(1) Wis. Stats.
Sec. 70.11(2) Wis. Stats.
Sec. 70.11(18) Wis. Stats.
Sec. 70.11(30) Wis. Stats.

Manufacturing Machinery & Specific

Processing Equipment Sec. 70.11(27) Wis. Stats.

The Property Tax Exemption Request (PR-230) compels an owner seeking exemption of property to provide the assessor with pertinent information to enable the assessor to determine whether the property meets the statutory requirements for exemption. The form has four sections that must be completed by the property owner or the owner's representative.

- 1. Applicant information
- 2. Subject Property Information
- 3. Tenant Information
- 4. Supporting documentation. Depending on the type of exemption, supporting documentation must be attached to the request. Examples of supporting documentation include copies of
  - Proof of non-profit status
  - Partnership Agreement, Association Documents, Articles of Incorporation, Charter and By-laws, including any amendments
  - Latest annual report filed with State Department of Financial Institutions
  - Educational curriculum
  - Part II of IRS Form 1023
  - Form 990
  - Form 990T
  - Ordination papers of occupants
  - Leases and subleases
  - Concessionaire and license agreements
  - Covenants, restrictions, rules and regulations affecting use and occupancy
  - Mortgages
  - Survey of subject property
  - Appraisal of subject property
  - Deeds
  - Income data to support an exemption for low-income housing
  - Any other information that would aid in determining exempt status

#### PERSONAL PROPERTY EXEMPTIONS

The computer exemption requires an additional step for the assessor. The property owner identifies equipment believed to be exempt by entering it in a separate section of the Personal Property Form (PA-003). The assessor reviews the computer exemptions filed on each PA-003. If the values entered by the property owner are inaccurate, or if items do not meet exemption requirements, the assessor sends the property owner a Notice of Change in Exempt Computer Value (Form PR-307). The assessor is then required to a Computer Exemption Report (Form PA-004) electronically by midnight on May 1 of the current tax year.

# **EVALUATING EXEMPTION REQUESTS**

It is the duty of the assessor to determine whether the property is exempt. In deciding whether a property meets the requirements for exemption, the assessor must look to the actual activities or dominant purpose of the organization. The assessor should be more concerned with what the organization *actually* does than *what it says it does* in its constitution or by-laws.

The assessor should make a physical inspection of the property to verify that the information in the application is correct and that the property is being used for the exempt purpose. The assessor may also wish to periodically reinspection the property to verify that it continues to be used for exempt purposes.

It is the responsibility of the party seeking exemption to show that it falls within the statutory criteria for exemption. The courts have repeatedly ruled that the assessor should base exemption decisions on a "strict but reasonable" construction of the statutes. This means that an association must clearly show that it meets the criteria for exemption. If there is any doubt, the assessor should deny the exemption. However, the assessor must not be so strict as to be unreasonable. In *St. John's Lutheran Church v. City of Bloomer*, 118 Wis. 2d 398 (1984), one reason the City denied the exemption was because the word "benevolent" was not used in the articles of incorporation. The court ruled that

the association met all of the tests for a benevolent association. To deny an exemption because the word "benevolent" was not included in the articles of incorporation was an unreasonable interpretation of the statutes.

The assessor should neither grant nor deny an exemption just because another assessor granted or denied the exemption. The assessor may wish to consult the other assessor regarding that decision. However, the facts regarding an organization may vary from municipality to municipality and from year to year. The assessor should base the decision solely on whether or not the organization meets the criteria for exemption within the particular municipality.

The assessor should be familiar with Chapter 21, Section 7 of Volume I, which deals with court cases and Attorney General Opinions regarding property exemptions. The assessor can discuss Volume I with the District Equalization Supervisor or the Bureau of Assessment Practices. In situations where the analysis is complex, the assessor may wish to confer with the municipal attorney before making a decision. The municipal attorney may in turn confer with the County Corporation Counsel the League of Wisconsin Municipalities, or the Wisconsin Towns Association legal staff. The assessor should keep a file containing all information regarding an exemption request. This includes all forms, correspondence, notes, etc. This will help when presented with similar exemption requests in the future. In addition, if the assessor's decision is appealed, a complete written record will help demonstrate that the assessor acted properly.

# RECURRING EXEMPTION REQUIREMENTS

This section contains discussion of exemption criteria that are not unique to a specific exemption, but can be applied to multiple exemptions. For requirements unique to a specific exemption, refer to Section 22.2 later in this chapter.

#### **BENEVOLENCE**

The statutes do not define the word benevolence. Wisconsin courts have recognized that "benevolence" is a broader term than charity. The following definitions and authority may be helpful to assessors:

"The word "benevolent" means, literally, `well-wishing.' It is a word of larger meaning than `charitable.' It has been well said that, `though many charitable institutions are very properly called benevolent, it is impossible to say that every object of man's benevolence is also an object of his charity." *Family Hospital Nursing Home, Inc. v. Milwaukee*, 78 Wis.2d 312, 318 (1977) (citations omitted).

Here are relevant definitions of benevolent and benevolence from The American Heritage Dictionary of the English Language, 3 ed. (1992)

"benevolent 1. Characterized by or suggestive of doing good. 2. Of, concerned with, or organized for the benefit of charity."

"benevolence 1. An inclination to perform, kind, charitable acts"

#### **NON-PROFIT**

The organization must be a non-profit organization. This means that the organization must be free from the fact or even the possibility of profits accruing to the founders, directors, officers, or members. In *Prairie du Chien Sanitarium Co. v. Prairie du Chien*, 242 Wis. 262, the court ruled that the hospital did not qualify for exemption. The court decided that a group of doctors who were members of the owners association used the hospital as an adjunct to their private practice. Therefore, the property was not exempt.

This does not mean that the organization must operate at a loss or break even. The issue is what is done with the "profit." This issue was addressed in *Order of St. Joseph v. Plover*, 239 Wis. 278. The order operated a hospital that occasionally received income that exceeded expenses. Any "profit" was used to improve the facilities or to establish or support other hospitals or educational institutions. The court ruled that since the profit, if any, was payable to no

one, but was used only to improve the facilities or expand the benevolent purpose of the organization, it was a non-profit organization.

The assessor should note that all of the income was received by the organization's pursuit of its exempt purpose. If part of the income is received from non-exempt activities, the organization may be subject to being "taxed in part." This issue is addressed more fully in another section of this chapter.

#### **ACREAGE LIMITATIONS**

Most organizations seeking exemption under Section 70.11(4), Stats., are subject to an acreage limitation, beyond which the property remains taxable. The acreage limit is specific to the exemption. For many exemptions, the limit is 10 acres however the assessor must review the statute for each specific exemption in order to determine the applicable limitation.

The acreage limitation is a cumulative figure for each municipality and does not apply to each site that an organization owns within the municipality. For example, assume that a benevolent organization has two facilities in a municipality and each facility is 10 acres. Only one of the facilities is entitled to exemption. The assessor should allow the organization to decide which one of the facilities it wants exempted. However, a benevolent organization located in several municipalities is entitled to a 10-acre exemption in each municipality. Additionally, an organization may be entitled to separate exemptions for separate purposes under Section 70.11(4). In *Wisconsin Evangelical Lutheran Synod v. Prairie du Chien, 125 Wis. 2d 541 (1985)*, the court ruled that the association was entitled to a 30 acre exemption for its educational purpose plus 10 acres for its religious housing purpose. The assessor must be sure that there are separate and distinct purposes to qualify for more than one exemption.

The acreage limitation is determined by the land necessary for the location and convenience of buildings. This means that assessors cannot exempt just the land located under the building. The exemption must include the land necessary for the convenience of the buildings, which includes driveways, parking areas, yards, etc. Likewise, an organization cannot base its claim for exemption only on the land located under its buildings. It must also include the land used for driveways, parking areas, yards, etc. in making its claim.

# **VACANT PROPERTY**

The property must be exclusively used for the exempt purpose of the organization. If the property becomes vacant or is no longer used by the organization for exempt purposes, it loses its exemption.

This issue of vacant property was addressed in *Dominican Nuns v. City of La Crosse, 142 Wis. 2d 577 (1987)*. The order maintained a convent on its property until December, 1983, when it moved its headquarters and all of its members to a new facility in another part of the country. The court held that the property was not "used" for any of the order's exempt activities. Heating the property, keeping it in repair, listing it for sale, and maintaining a mortgage did not make the property "exclusively used" for religious purposes. The former convent was vacant and premises, which are "wholly vacant and unoccupied," do not qualify for exemption.

Vacant land held solely for expansion, or acquired for future building, is not exempt even when owned by an exempt organization. However, vacant land adjacent, or in close proximity, to an exempt building, and currently used for exempt purposes, may qualify for exemption. Consider a church-owned lot located across the street from the church. The lot was used exclusively for church related outdoor activities such as parking, picnics, socials, recreational activities, etc. The lot was exempt as "land necessary for the location and convenience of buildings." However, vacant land located a substantial distance from an exempt building is not entitled to exemption.

#### IMPROVEMENTS UNDER CONSTRUCTION

Property under construction on the assessment date that is owned by an exempt association is entitled to exemption. The assessor must conduct a thorough review of the association to ensure that the property will be used for an exempt

purpose when completed. This includes monitoring the property to ensure that construction is proceeding at a reasonable pace. In addition, the assessor should review the property when construction is complete to ensure that it is being used for an exempt purpose.

In Family Nursing Home, Inc. v. Milwaukee, 78 Wis. 2d 312 (1977), the City contended that the nursing home was not "exclusively used" for benevolent purposes on the assessment date because the home was not occupied by patients until several months later. The home was equipped and in the process of hiring staff on the assessment date. The nursing home was not used for any other purpose during the period. The court ruled that the nursing home should not be taxable during the period as it was readying itself for benevolent purposes.

The assessor must base exemption decisions on a "strict but reasonable" construction of the statutes. This means that the assessor must not interpret the exemption so narrowly as to deny reasonable claims for exemption. If a property under construction is readying itself for exempt purposes and is not being used for other purposes, it would appear reasonable to exempt such property.

#### **LEASED PROPERTY**

In 1955, the Legislature revised Section 70.11(4), Wis. Stats., to require that the property be both owned, and used, by an exempt organization in order to qualify for exemption. In 2003, Wisconsin Act 195 allowed the renting of property for residential purposes provided it met the strict requirements for use of rental income.

In 2009, under Act 28, the legislature loosened restrictions on the use of rental income for certain types of residential properties, but retained strict limitations on the use of rental income for all other exemptions.

#### **Unrestricted Use of Rental Income**

Unrestricted use of rental income applies only to the following exemptions; all other exemptions are subject to the restricted use of rental income criteria below.

- benevolent low income housing
- benevolent retirement homes for the aged
- Residences occupied by at least one person who meets the medical definition of permanent disability used to determine eligibility for programs administered by the federal social security administration.

In these instances, leasing property for residential purposes "does not render it taxable, regardless of how the leasehold income is used".

#### **Restricted Use of Rental Income**

In response to the 2003 Wisconsin Supreme Court case *Columbus Park Housing Corporation v. City of Kenosha*, 267 *Wis. 2d 259*, 2003 Wisconsin Act 195 changed the preamble to Section 70.11 which allows property to be leased as residential property without losing its exemption status, provided that rental income is applied toward construction debt retirement, maintenance of the subject property, or both.

Organizations exempt under Section 70.11, Wis. Stats., may lease their property to other exempt organizations under the following conditions:

- All of the leasehold income must be used for maintenance of the leased property, construction debt retirement of the leased property, or both, *and*
- The lessee would be exempt from taxation if it owned the property, *and* The lessee does not discriminate based on race.

<u>Maintenance</u>. Maintenance is defined in *Webster's Third Unabridged Dictionary* as "...the labor of keeping something (as buildings or equipment) in a state of repair or efficiency." The International Association of Assessing Officers defines maintenance as "An expenditure of a fixed asset that increases or tends to preserve the asset's value".

Section 70.109, Wis. Stats., provides for a strict interpretation of exemptions, a presumption of taxability, and places the burden of proof with the entity requesting the exemption. In 2003, Dane County Circuit Court ruled on the definition of maintenance in *Future Madison Eastpointe, Inc. et al. v. City of Madison*. The decision stated that there was clear legislative intent to limit the expenditure of leasehold income to only include expenses for the physical upkeep of the premises.

As provided in sec 70.11 Wis Stat., "Maintenance" is specific to the leased property. Only expenses for maintenance of the exterior structure, the grounds, and the interior components of the leased property qualify. Examples of expenses that qualify as maintenance include:

- cleaning costs
- ventilation system repairs and maintenance
- elevator repairs and maintenance
- flooring repairs
- wall repairs and painting
- refuse collection, grounds maintenance, and snow removal
- property insurance
- cost of labor and related supplies required to complete the aforementioned items
- Annual allowances set aside as reserves for replacement of building components, fixtures, and equipment.

Examples of acceptable reserves that qualify as maintenance include funds set aside for:

- flooring replacement
- roof replacement
- window replacement
- ventilation system replacement
- asphalt driveways and service roads

Expenses associated with the entity's going concern do <u>not</u> qualify as maintenance. Examples of non-qualifying expenses include:

- business insurance, advertising
- depreciation
- property additions and property acquisitions
- debt payments and financing fees
- management fees, legal fees, accounting fees
- taxes, including income taxes, franchise taxes, corporation taxes, and real estate taxes
- fees and expenses associated with a different property or business of the entity
- costs associated with providing social, healthcare, and other services for residents
- costs of labor and related supplies for any of the above unqualified expenses

The examples given in this section are meant to assist the assessor in identifying the types of items to consider and should not be construed as all-inclusive.

<u>Debt Retirement</u>. Construction debt retirement is specific to the leased property under 70.11 Wis. Stats. Payment of construction debt due to initial construction of the leased property qualifies, along with debt due to subsequent construction of the leased property.

A construction loan, converted to a conventional loan, would continue to qualify as construction debt retirement. However, refinancing that includes other debt, such as new appliances, inventory, unpaid utilities, etc., is not considered construction debt retirement. When such debts are combined, the property does not comply with Sec. 70.11., Wis. Stats., and would result in the property losing its tax exempt status.

Leasehold income used for debt retirement associated with the business of operating the property, the debts of a parent or subsidiary entity, and the debts incurred from the construction of another property, are not considered construction debt and would render the property taxable.

#### **TAXED IN PART**

Under Wisconsin Statutes Section 70.1105(1), an exempt organization may be assessed and taxed in part, when:

"Property that is exempt under s. 70.11 and that is used in part in a trade or business for which the owner of the property is subject to taxation under sections 511 to 515 of the internal revenue code, as defined in s. 71.22 (4m), shall be assessed for taxation at that portion of the fair market value of the property that is attributable to the part of the property that is used in the unrelated trade or business.

This section does not apply to property that is leased by an exempt organization to another person or to property that is exempt under s. 70.11(34)."

The Internal Revenue Service provides guidelines to determine the taxability of unrelated income in *Publication 598 Tax on Unrelated Business Income of Exempt Organizations*. This document may be viewed or downloaded at www.irs.gov.

**Unrelated business income** is defined as income from a trade or business that is regularly carried on by an exempt organization that is not substantially related to the performance of its exempt purpose or function, except for the profits derived from this activity.

**Trade or business** generally includes income-producing activities related to selling goods or performing a service.

**Regularly carried on activities** are performed with frequency and continuity comparable to commercial activities of nonexempt organizations.

**Not substantially related activities** do not significantly contribute to accomplishing the exempt purpose of the organization. The following examples describe activities generating unrelated business income by exempt organizations:

- A Humane Society provides pet boarding and grooming services to the general public for a fee.
- A Nonprofit Medical Research Foundation rents its labs to a for profit drug company for research on the effectiveness of a new drug. The research is performed entirely by the drug company's staff. The Foundation's staff and students are not involved in the research.
- An Art Gallery rents the facility to a commercial event promoter for concerts, weddings, parties and lectures.

The Internal Revenue Service determines if an organization is subject to taxation for unrelated business income. If the assessor feels an exempt organization may have unrelated business income, an Unrelated Business Income Report

(PC-227) should be sent to the organization. The organization will know if it is being taxed by the IRS for unrelated business income and should complete and return this form.

After receiving the return, the assessor should estimate the market value of the part of the property used to generate unrelated business income using the three approaches to value. If only part of the building is used to generate unrelated business income, the assessor should determine that percentage and multiply it times the market value of the building. For example, assume a lodge operates a kitchen and dining room that is regularly open to the public. The assessor estimates that the market value of the building is \$500,000. The area of the kitchen and dining room is 1,000 square feet and the area of the building is 5,000 square feet. The percentage used to generate unrelated business income is 20% (1,000/5,000). The market value of the unrelated business use is \$100,000 (\$500,000 x .20). The percentage is not applied to the land unless the organization receives separate compensation for the land.

If an entire building is used part of the time to generate unrelated business income, the assessor can base the assessment on either the percentage of income attributable to the non-exempt use or the percentage of time the property is used for the non-exempt use. For example, an exempt organization publishes a student newspaper and also regularly does printing for the public which provides 20 percent of its income. The assessor would estimate the market value of the building and multiply it times 20 percent to estimate the market value of the unrelated business use.

#### APPEALING EXEMPTION DECISIONS

A property owner who wishes to appeal the assessor's decision should generally be advised to follow the procedures for Recovery of Unlawful Taxes, Sec 74.35(2m) Wis. Stats. The procedures can be found in The Property Assessment Appeal Guide which is located under publications on DOR's internet site.

There are three exemptions that cannot be appealed under Sec 74.35, Wis. Stats., and must instead be resolved by the State Board of Assessors per Sec 70.995(8) Wis. Stats. These three are:

- 1) Exempt computers under Sec 79.095(2) and (3) Wis. Stats.
- 2) Waste Treatment and Pollution Abatement Equipment exempt under Sec 70.11(21) Wis. Stats.
- 3) Manufacturing machinery and equipment exempt under Sec 70.11(27) Wis. Stats

# PART 2: SPECIFIC EXEMPTIONS

# **EDUCATIONAL INSTITUTIONS**

The exemption for educational institutions is granted under Sec 70.11(4)(a) Wis. Stats. To qualify for exemption as an educational institution, the property must meet the following criteria:

- 1. The organization must be an educational association;
- 2. The property must be owned and used exclusively for the purpose of such association;3. The property must be 10 acres or less. Property owned by churches and religious associations used for educational purposes is subject to a 30-acre limitation;
- 4. The property must be necessary for the location and convenience of buildings;
- 5. The property must not be used for profit.

The educational association must be engaged in "traditional" educational activities" and must provide systematic instruction, either formal or informal, directed to an indefinite class of persons. Furthermore, it must be a type of education which directly benefits the general public and would ordinarily be provided by the government or would in some way lessen the burden of government.

"An indefinite class of persons" means that the education is available to the general public rather than a limited or specific group of people. For example, an association that provided continuing education to the members of a certain profession was not directed to an "indefinite class of persons." The association claiming the exemption must show that the education is provided primarily to the general public rather than to a limited group of people. "Traditional" educational activities are not limited to a formal academic curriculum in a formal school setting. In Janesville Community Day Care Center, Inc., 126 Wis. 2d 231, the court ruled that the Day Care Center provided "traditional" educational activities and met all the other requirements including being a non-profit institution. The Center made daily use of structured instructional curriculum administered by a staff of teachers who had post secondary education in early childhood training. The Center offered speech therapy, vision and hearing tests, as well as special programs tailored to both gifted children and those with learning disabilities. In addition, a public school principal testified that diverse and challenging preschool experience and education reduced the burden on public schools by eliminating the need in many instances for counseling, testing, and speech therapy and by increasing the likelihood of the students' academic success.

## **RELIGIOUS INSTITUTIONS**

Section 70.11(4)(a), Wis. Stats., exempts property owned and used by churches or religious associations including property owned and used for housing for pastors and their ordained assistants, members of their religious orders and communities, and ordained teachers, whether or not contiguous to and a part of other property owned and used by such associations or churches.

Black's Law Dictionary defines religion as "man's relation to divinity, to reverence, worship, obedience, and submission to mandates and precepts of supernatural or superior beings. In its broadest sense it includes all forms of belief in the existence of superior beings exercising power over human beings by volition, imposing rules of conduct, with future rewards and punishments."

The courts have been reluctant to set down precise, clear-cut rules or guidelines to define religion. To do so could interfere with the freedom of religion. For example, the beliefs of one religion may be in disagreement with another religion. To say that one set of religious beliefs is entitled to exemption while another set of beliefs is not could seriously jeopardize the freedom of religion.

However, certain things appear to be common to most religions. These include a superior being or beings, some type of reverence, obedience, or worship of these beings, and some sort of mandates or code of conduct for the members of the religion.

Another requirement for exemption as a religious institution is that the property be used exclusively for religious purposes. There have been several instances where individuals or groups have tried to organize churches or religious institutions merely to avoid taxation. In *Oshkosh v. Graf, Court of Appeals, District II*, the taxpayer argued that his chiropractic personal property had been given to a church (he founded) and was exempt under Sec. 70.11(4), Stats. The court disagreed on the basis that no gift to the church had occurred because he never relinquished his control over the property he continued using in his practice.

In determining whether property is used for religious purposes, the assessor should ask several questions:

- How is the property used for religious purposes?
- Are religious services conducted on a regular basis? If so, when, where, and how often?
- Is any part of the property used for pecuniary profit? If so, what areas and to what extent?

#### **DONATED PROPERTY**

In the case of property purportedly donated for religious purposes:

- Does the person making the donation have any ownership or other interest, in this property, either recorded or unrecorded?
- Does the person making the donation have any control over the use of the property? e.g., Is it used for the person's business? Is it used for the person's recreational, residential, or social purposes?
- Does the person making the donation have any responsibility toward making mortgage payments or paying for repairs and maintenance of the property?
- If donated property is sold, will any portion of the proceeds pass to the donor or the donor's family, relative, heirs, or assigns?

# **HOUSING FOR RELIGIOUS PERSONS**

The assessor should obtain copies of ordination papers of pastors, assistants, teachers, etc. when determining eligibility for the housing exemption.

If the assessor is not satisfied with the answers to the above questions, the assessor may be justified in denying the exemption.

#### BENEVOLENT ASSOCIATIONS

A property must meet all of the following criteria in order to qualify for an exemption as a benevolent association under Sec. 70.11(4)(a) Wis. Stats.:

- 1. The organization must be a benevolent association.
- 2. The real and personal property must be owned by the association.
- 3. The real and personal property must not be used for pecuniary profit (compensation for purposes not included in the objectives of the organization).
- 4. The organization cannot be organized under Sec. 185.981 Wis. Stats., or Ch. 611, 613, or 614 and offer a health maintenance organization as defined in Sec. 609.01(2) Wis. Stats.
- 5. The organization cannot offer a limited service health organization as defined in Sec. 609.01(3) Wis. Stats.
- 6. The organization cannot be issued a certificate of authority under Ch. 618 and offer a health maintenance organization or a limited service health organization.

Determining whether the organization operates for a benevolent purpose is sometimes difficult. The assessor should be familiar with the definitions of benevolence found in Part I of this chapter (Section 22.1.5.1)

A mission statement of benevolence is not adequate proof that the association is a benevolent association. The assessor must look beyond the stated purpose of the organization to determine whether its activities are truly benevolent. The assessor should obtain a list of the services provided by the benevolent association. An organization claiming to be benevolent must show that it does benevolent activities and how those activities benefit society.

This does not necessarily mean that the activity benefits everyone directly. It means that because the organization provides this service, activity, or benefit, society as a whole is a better place. This includes providing services that would otherwise have to be provided at government expense and services that make people less dependent on government care. It also includes activities that make people better members of society by improving their social, physical, or mental condition.

In *M.E. Baraca Club v. City of Madison, 167 Wis. 207*, the court ruled that an organization whose benevolent activities consisted of securing positions for a few young men and furnishing a small number of free meals, is not a "benevolent association" whose property is exempt from taxation.

It is not necessary that an organization be charitable to be benevolent. An organization does not have to provide its services for free or at a reduced cost to be benevolent. Providing charity is an activity that may help demonstrate the benevolence of an organization, however, it is not a requirement for being considered a benevolent association.

#### BENEVOLENT LOW-INCOME HOUSING

Wisconsin Act 28, passed June 2009, created Sec 70.11(4a) Wis. Stats., which exempts certain benevolent low-income housing. Due to the complexity of the criteria for exemption, the assessor should approach the evaluation of the exemption request in stages.

#### REPORTING REQUIREMENTS

The property owner, must complete and submit to the assessor, no later than March 1, a *Property Tax Exemption Report* (Form PR-230) if one is not already on file. The property owner must also submit to the assessor on an annual basis, no later than March 1, the state prescribed form *Property Owner's Certification of Occupancy* (Form PR-231).

In any given year, if the property owner fails to submit the Property Owner's Certification of Occupancy (POCO), the assessor must notify the property owner. Notification must be by certified mail and state that if a completed POCO is not filed within 30 days after notification, the owner shall forfeit \$10 for each succeeding day on which the form is not received by the assessor, not to exceed \$500.

If the owner fails to file a POCO before the time the assessment roll is completed, the owner loses the exemption for the current tax year. In order to receive an exemption for the subsequent year, the property owner must reapply by submitting a Property Tax Exemption Request to the assessor, on or before March 1.

#### **IDENTIFYING A LOW-INCOME PROJECT**

The POCO requires the owner to identify all parcels that are part of the low income project. All locations included under a single contract to provide low income housing are considered one property for purposes of defining the low-income housing project. Sec. 70.11(4a) requires that property must meet the following criteria to be considered part of a low-income housing project:

- 1. Property is owned by a non-profit entity *and*
- 2. Owner is a benevolent association, and
- 3. Property is used for low-income residential housing.

#### **INCOME LIMITS**

If the property meets the three criteria above, it is then evaluated against the following income limits:

At least 75% of the units are occupied by, or vacant and only available to, persons who meet the definition of low-income for the county according to the most recent HUD data at www.huduser.org/datasets/il/ilxx/index.html where 'xx' is the two digit year.

Properties meeting the 75% requirement must also meet one of the following:

- 1) at least 20% of the units must be occupied by very-low income persons as defined by the data provided in the HUD website above, *or*
- 2) at least 40% of the units must be occupied by very low income persons, or persons whose income is no more than 120% above the limit for very-low income persons using the HUD limits at the above website.

# Are at least 75% of units at or below HUD low-income limits? YES NO Are at least 20% of units at or below HUD very low income **Property is Taxable** level? YES NO Are at least 40 of units at or **Property qualifies** As Low-Income below HUD low income level? housing YES NO Property qualifies as Low-Income **Property is Taxable** housing

# **OVERVIEW OF INCOME CRITERIA**

Diagram 22-2

#### **DETERMINE WHAT PORTIONS OF PROPERTY ARE EXEMPT**

For non-WHEDA projects, and for WHEDA projects not in existence on January 1, 2008, the following are exempt:

- All common areas
- All units occupied by low-income persons
- All units vacant and available only to low income persons

## **DETERMINE WHAT PORTIONS OF PROPERTY ARE TAXABLE**

There are some situations in which the overall project qualifies for exemption, yet portions of the project remain taxable and must be valued.

- Units occupied by persons not meeting the income limitations are taxable.
- Any portion of the project that exceeds 30 acres within a single municipality, or 10 acres at a given site, is taxable.

#### **CHAPTER 50 FACILITIES**

Sec. 70.11(4)(a) Wis. Stats., provides an exemption for property owned and used exclusively by a nonprofit entity licensed, certified, or registered under Ch. 50. Some properties may be used for multiple purposes, offering retirement facilities, assisted living facilities, and nursing home facilities. This range of services is commonly referred to as the 'continuum of care'. The assessor must distinguish between these various components as they have different exemption criteria. Benevolent nursing homes include organizations providing nursing care and assisted living services whereas a retirement home does not necessarily offer these, or offers them as part of a continuum of care. The provision of skilled medical care, and the residents' need for skilled care, determines whether the facility is a nursing home or is offering some other level in the continuum. The assessor must evaluate each of these uses separately for exemption purposes and assess, and/or exempt, the property based on the criteria for the specified use.

Under Sec. 70.11(4)(b)1 Wis. Stats., leasing part of a property owned and operated by a nonprofit organization licensed, certified, or registered under Ch 50, as residential housing, does not render the property taxable, regardless of how the lessor uses the leasehold income.

# Nursing Home vs. Retirement Home Comparison of Exemption Criteria

	Nursing Home	Retirement Home
Must be Non-Profit	Yes	Yes
Must be Benevolent	Yes	Yes
Acreage limitation	10 acres for location/convenience of buildings	30 acres for location/convenience of buildings
Rent Use limitations	No	No
Other requirements	Registered, licensed or certified under Chapter 50	Value of unit less common area is 130% or less of average single family residential for county
Exemption Status	Exemption continues if propertywas exempt in previous year and use, occupancy or ownership did not change in a way that makes it taxable	Assessor evaluates each unit on an annual basis to determine if it meets the value limitations (no more than 130% of less of average single family residence in the county)

Table 22-2b

#### RETIREMENT HOMES FOR THE AGED

In 2009, the legislature passed Act 28 which created Sec. 70.11(4d), a separate subsection exempting benevolent retirement homes specifically and identified exemption criteria different than that for other types of benevolent activities.

This is a complex exemption in that the law does not specifically define 'aged' nor does it fully define the criteria for determining whether a facility is a retirement home. Adding to complexity is the fact that property can be partially taxable, the valuation of the unit requires considerable appraisal skill, and, unlike most exemptions, the assessor must allocate value to various parts of the property to determine which portions are exempt.

#### **OVERVIEW OF PROCESS**

The statute requires that the property be used as a non-profit facility by a benevolent association, for the purpose of providing retirement housing for the aged. In addition, the value of the unit, exclusive of common areas, must not exceed 130% of the average equalized value of improved residential property in the county for the prior year.

The steps for determining whether all or a portion of the property is exempt are identified below and discussed in detail in the following sections.

- 1) Verify that the property is owned and used by a non-profit entity engaged in non-profit activities
- 2) Verify that the entity is a benevolent association engaged in benevolent activities
- 3) Verify that the property is used as retirement housing for the aged
- 4) Remove from analysis any portion of the property not related to providing retirement homes for the aged, including any portions exempt under other statutes.
- 5) Value the individual units using the assessment hierarchy. Consider sale of the subject, sales comparison approach, income approach or cost approach, where appropriate.
- 6) Deduct or exclude the value of any common area from the individual unit value.
- 7) Determine whether the unit is exempt by comparing the result of step 5 with 130% of the average equalized value of improved residential property in the county for the prior year.
- 8) If more than 50% of the units are exempt then all common areas are exempt.
- 9) Identify and value any taxable areas of the property including space used to engage in 'for-profit' activities, land and improvements in excess of 30 acres necessary for the location and convenience of buildings, units exceeding the 130% limit, and common area not excluded under #8 above.

# **Non-Profit Test**

The entity must have non-profit status for this exemption under this section. In addition, the property may not be used for profit. If the occupant has the *possibility* of recovering an amount greater than the entrance fee paid by, or on behalf of, that occupant, then the unit is being used for profit and is taxable.

There may be certain spaces within the residential facility or other buildings on the property that may appear to be profit centers for the benevolent association. For example, the retirement complex may have an association-run cafeteria for staff and residents, or a resale shop. Space utilized for these types of activities are treated as exempt common areas provided the association uses the income to support benevolent activities of the retirement facility.

Taxable profit centers may occur when the association leases space to a for-profit entity such as a salon, gift shop, restaurant, etc. Use of property in this manner does not disqualify the association from exemption so long as profits do not accrue to individuals or entities employed by or connected with the association. The portion of the property leased to for-profit organizations is subject to property taxes.

# **Benevolence Test**

The organization must be a benevolent association, the real and personal property must be owned by the association, and the property must not be used for pecuniary profit (compensation for purposes not included in the objectives of the organization). Benevolence does not require that the entity offer its services free of charge or at below-market rates.

■ In *Milwaukee Protestant Home v. Milwaukee 41 Wis. 2d 284*, the Court said, "To help retired persons of moderate means live out their remaining years is 'benevolent' whether or not it is also considered, as we would consider it to be charitable." Sec. 70.11(4d)'s limitation of the exemption based on the unit's fair market value is consistent with the Court's focus on moderate means.

Chapter 21 of this manual includes case law as it relates to the issue of benevolence and may be helpful to the assessor in determining whether this test has been met.

# **Age Test**

The Housing & Urban Development (HUD) Fair Housing Act of 1968 describes a retirement home as a residential facility in which at least 80% of the units have at least one occupant age 55 years or older.

#### PORTIONS OF PROPERTY EXCLUDED FROM ANALYSIS

If any portion of the property is used for exempt purposes other than providing retirement homes, these areas should be removed from analysis. Examples of areas to be removed are nursing homes and other entities that qualify as exempt under 70.11(4)(a) Wis. Stats.

The retirement association may lease portions of the property to a non-exempt entity without losing exemption status, regardless of how the rental income is used. However, if the lease is using the rented space to engage in for-profit enterprise then the space under lease is taxable.

## **VALUING UNITS**

This exemption requires the assessor to value the unit exclusive of the value of common areas. Note that decks, balconies, and patios that are for the sole use of the unit occupant are not considered common area and should be valued as part of the unit.

Before valuing individual units, the assessor should consider the following:

- If the value of the least expensive unit is likely to exceed the maximum of 130% of the average cost of the equalized value of a single family residence in the county, then value the least expensive unit first. If the least expensive unit is greater than the 130% limitation, then all units, plus the common area, are taxable.
- If the value of the most expensive unit is probably less than the 130% limitation in the county, then value the most expensive unit first. If the most expensive unit is at or below the 130% limitation, then all units are exempt and do not need to be valued.

When selecting comparable sales or rentals, the assessor should consider the following:

- Comparable functional utility of units
- Similar design of units (e.g, townhouse, one story, garden style, basement, parking level)
- The existence of any common area amenities (swimming pools, clubhouses, etc)
- Comparison to condominiums and/or rentals in age-restricted associations and projects, if available.
- Similar external amenities (e.g., proximity to desirable shops and services)

# **Sales Comparison Approach**

In accord with Sec. 70.32 Wis. Stats., and case law, the sales comparison method typically provides the most reliable indicator of value. The assessor should first look to whether there are adequate comparable sales to use this method for valuing units. For average to higher end retirement homes, condominium sales may be most representative of value. For modest to average retirement units, sales of rental property may yield a more accurate unit value. Sales of age-restricted apartment projects and age-restricted condominiums should be utilized, if available.

In seeking comparable sales, the assessor should attempt to avoid those with amenity-type common areas such as clubhouses, swimming pools, and fitness centers. These amenities are likely to give the unit a higher value than those without amenities. Because the statute requires that the unit be valued independent of common areas, choosing sales without these amenities will simplify unit valuation.

In cases where retirement projects have significant common area amenities, the assessor may find that the quality of units more closely approximates sales where amenities are similar. In those instances, the sale must be adjusted to exclude the value of amenities.

In small communities, it may be necessary to look for sales of age-restricted housing in nearby communities of similar appeal. Private, age-restricted facilities are likely to be more similar to subject in design, functional utility, and appeal than housing projects that have no age restriction.

#### **Income Approach**

In some cases, comparable sales will be unavailable and the assessor will need to use the income approach in valuing units.

The easiest way to apply the income approach is to base the unit value on market rents of comparable apartments and/or condominiums, whichever are most similar to the retirement units. As with the sales comparison approach, the assessor must adjust market rents to eliminate the value of common area amenities.

A more complicated application of the income approach is to base unit value on cash flow. This method is complicated because of the many steps and judgments involved, can be more prone to disputable results. Cash flow analysis requires significant data gathering by the assessor to ascertain income and expenses, apportioning them for amenities as needed. Some considerations in applying this method include:

- Develop value based on market rent for units of similar size, design, amenities, and functional utility
- Calculate a capitalization rate based on typical market expenses and income of apartment buildings or condominiums, whichever is most similar to the subject in amenities, functional utility, design, and location.

- Develop value based on the monthly fee of the unit (contract based) subtracting the cost of any items not related to the maintenance of the unit or to maintenance and repair of the common areas directly supporting the residential units. The monthly fee should be adjusted to eliminate any portion of the fee intended for medical services, nursing care, therapy, cleaning services within the unit, and any other amenities not found in the typical residence apartment or condominium.
- Consider the value and/or cost of any entrance or endowment fees, any reversionary interest of the resident, and the potential for profit of any reversionary interest.

#### **Cost Approach**

The cost approach is typically not a reliable indicator of value for retirement homes unless the facility is under construction or in its first year of operation. The assessor may need to consider the cost approach in ascertaining the value of unique amenities. An example might be tennis courts, a chapel, a commercial quality kitchen, or other unique spaces.

#### ADJUST UNIT VALUE TO EXCLUDE COMMON AREAS

By statute, common areas are to be excluded when valuing individual units. Before valuing the unit, the assessor should already have removed common area amenities such as swimming pools, fitness centers, cafeterias, etc. Following valuation of the unit, an adjustment must be made for general and service type common areas such as land under the units, parking lots and sidewalks, hallways, elevators, mailboxes and foyers, and similar areas required to service the building and provide access to units. The department suggests calculating the contributory value of these areas at 20% of the market value of the unit. The assessor should therefore reduce the value of the unit by 20% to account for these areas before comparing the unit value to the 130% limitation in the next step.

Communities who choose to adjust for common areas by a method other than the 20% adjustment must fully document the method used, apply the method consistently, and prepare to adequately defend departure from the standard 20% adjustment, should the need arise.

## **DETERMINE WHETHER UNIT IS EXEMPT**

Compare the adjusted value of the unit from step 6 with the statutory limit for the county in which the property is located. A chart of these values can be found on DOR's website under Reports, Exemptions or go to <a href="http://www.revenue.wi.gov/equ/130">http://www.revenue.wi.gov/equ/130</a> calc.pdf

The chart shows 130% of the average equalized value of residential property by county for the preceding assessment year. If the unit is at or below the 130% limit, the unit is exempt. Units exceeding 130% of the limit are taxable.

# **DETERMINE WHETHER COMMON AREAS ARE EXEMPT**

If at least 50% of the units are exempt then all common areas are exempt. If fewer than 50% of the units are exempt then all common areas are taxable.

When valuing taxable common area, exclude any common area that is shared with another activity. For example, if a hallway, entryway, or parking lot is used by both a nursing home and the retirement home, prorate the value between the two entities based on percent of use, square footage, time, or some other logical and quantifiable method.

#### **IDENTIFY TAXABLE PORTIONS OF PROPERTY**

- 1. Units are taxable if they do not house at least one resident who meets the minimum age requirement.
- 2. Units are taxable if the unit <u>value exceeds 130%</u> of the average equalized value of a single family residence in the county for the prior year.
- 3. Land and improvements supporting <u>for-profit activities</u> are taxable and must be valued.
- 4. Common areas are taxable if more than 50% of the units are taxable.
- 5. Land and improvements in excess of 30 acres, or which are not necessary for the location and convenience of buildings, are taxable and must be valued, provided the excess is not used for a separate exempt use. For example,
  - a retirement home of 40 acres could potentially have 30 exempt acres and 10 taxable acres
  - a 40 acre property that has both retirement units and a nursing home would be entitled to a maximum of 30 acres under the retirement exemption and 10 acres under the nursing home exemption.

## **FRATERNAL SOCIETIES**

Section 70.11(4), Stats., exempts fraternal societies operating under a lodge system (except university, college, and high school fraternities and sororities).

Black's Law Dictionary defines fraternal as "Relating or belonging to a fraternity or association of persons formed for mutual aid and benefit, but not for profit." Thus, the activity of the organization must be to provide mutual aid and benefit to the members. This definition is sufficiently broad to include many organizations. However, there are some limitations.

The fraternal society must be operating under the lodge system. This is a form of organization that includes local branches chartered by a parent organization. These local branches may be called lodges, chapters, etc. There must be parent and local organizations that are active. An organization that operates on its own without a parent and branches would not be exempt.

In addition, any fraternal society engaging in racial discrimination loses eligibility for this exemption. This includes not only the organization's constitution and by-laws but also its actual practices. The organization may claim that it does not discriminate. However, if its activities demonstrate racial discrimination, it is not exempt.

The assessor must also review public or non-member use of lodge facilities. Public use of parts of the lodge may make those areas subject to being "taxed in part" under Section 70.1105, Stats. In *Madison Aerie No. 623 F.O.E. v. Madison, 275 Wis. 472*, the dining area, bar, and bowling alley of the lodge were open to both members and non-members. The court ruled that because these areas were open to the public, they were no longer exempt. This issue is more fully discussed earlier in this chapter under the "Taxed in Part" section of Part I..

# UNITED STATES GOVERNMENT OWNED PROPERTY

Most U.S. Government real and personal property is exempt from the general property tax, as long as beneficial ownership does not accrue to someone other than the federal government. The assessor should refer to Chapter 21.7 for court cases and Attorney General Opinions that discuss assessment of U.S. Government property. The federal government does permit the assessment and taxation of certain federally owned property under the United States Code (USC). This generally consists of property acquired as a result of foreclosures on property on which federal agencies have insured the mortgage. As a result of these foreclosures, the federal agencies take ownership of these properties until they can be resold. The assessor should value these properties in the same manner as similarly classed properties are valued e.g., foreclosed agricultural property should be assessed as is other agricultural property.

The following federally owned properties should be assessed. The number in parenthesis is the United States Code reference that authorizes assessment. In addition, property owned by these agencies but not assessed in any of the prior 2 years should be assessed as omitted property under s. 70.44, Stats.

- 1. Real property acquired as a result of foreclosure on which the mortgage is insured by the Federal Housing Administration (12 USC 1706b).
- 2. Real property acquired as a result of foreclosure on which the mortgage is insured by the Department of Housing and Urban Development (12 USC 1714).
- 3. Real estate held by a Federal Land Bank or a Federal Land Bank Association (12 USC 2055).
- 4. Property acquired as a result of foreclosure on which the mortgage is insured by the Veterans Administration (38 USC 1820).
- 5. Non-administrative property held by the Farmers Home Administration (42 USC 1490).
- 6. Buildings and lands leased to Post Offices are taxable to the lessor (39 USC 2005).

#### ARCHAEOLOGICAL SITES

Section 70.11(13m), Stats., exempts archaeological sites that are identified by the State Historical Society including any contiguous land necessary to protect the site and are listed in the national register of historic places in Wisconsin or the state register of historic places. This exemption applies to land only.

**Note:** Properties where part is exempt due to an archaeological site may not necessarily experience a reduction in total property value. As with other property factors and market conditions, the market must be carefully analyzed to determine the effect on value.

# **NATIVE AMERICAN PROPERTY**

#### **REAL PROPERTY**

Native American owned real property on an Indian reservation is not subject to state and local taxation unless an Act of Congress provides for it. For most Wisconsin tribes, where a Native American owns real property on a reservation in fee simple it is subject to the property tax on the presumption that the Congressional Act authorizing fee simple ownership provides for taxation of the land. For the four Wisconsin Chippewa tribes included under the Treaty of 1854 (Bad River, Lac Courte Oreilles, Lac du Flambeau, and Red Cliff), real property within reservation boundaries owned in fee simple by tribal members is exempt from property taxes. 1

Non-Native American owned real property on an Indian reservation is subject to state and local taxation unless an Act of Congress expressly prohibits such taxation. It is the responsibility of the owner to provide evidence of Federal prohibition.

#### PERSONAL PROPERTY

Any personal property owned by an enrolled member of the tribe upon whose reservation the personal property is kept is not taxable. Personal property owned by the tribe and kept on the reservation is also not taxable. Personal property owned by Native Americans or tribes kept on land held in trust by the Federal Government is also not taxable unless it can be shown that beneficial ownership is shared or wholly attributable to non-Native American interests.

Personal property owned by non-Native Americans and kept on a reservation is taxable unless it can be shown that taxation has been preempted by Federal law.

Structures or buildings built on leased land and owned by non-Native Americans are taxable to the owner. These structures are taxed as personal property even if they are located on reservation or trust land. Structures or buildings and other items of personal property owned jointly by non-Native Americans and Native Americans are taxed according to the extent of non-Native American ownership.

For the purposes of determining Native American ownership, a corporation is considered to be a Native American corporation and not taxable if the corporation is owned and controlled by Native Americans who are enrolled members of the tribe of the tribal land on which the corporation operates. Control requires ownership of 51% or more of the corporation's stock.

For example, a structure used for a shopping center constructed on land held in trust for the tribe and located on the reservation where the ownership of the structure is shared by a Native American (individual or tribe) and a non-Native American the structure would be taxed at a value equal to the same percent of its fair market value as the non-Native American's ownership interest is to the total ownership; i.e., if each party owns 50% of the structure one half of its fair market value is taxable.

# **GUIDELINES**

The guidelines provide a standard for determining the property tax status of Native American property in Wisconsin. As a general rule, ownership is the deciding factor for determining taxability.

<u>Guideline One: Real Estate Held in Trust.</u> All real estate exclusively owned by a Native American or a Native American tribe when held in trust by the Federal Government is not taxable. "Exclusive ownership" means control of all rights in the property

<sup>1</sup> See Wisconsin Attorney General Opinion 72 Op Atty Gen. 74 (1983) and *Keweenaw Bay Indian Community v. Naftaly*, 452 F.3d 514 (6<sup>th</sup> Cir. 2006).

- Property held in trust by the Federal Government is not taxable, regardless of whether it is located on or off the reservation
- Either an individual tribal member or the tribe can be the beneficiary of trust status

<u>Guideline Two: Real Estate Owned by Native Americans</u>. In general, any real estate owned by either a Native American individual or a Native American tribe which is not held in trust by the Federal Government is taxable.

- Property within the reservation boundaries that is owned in fee simple by an individual tribal member or tribe is taxable, <u>unless</u> the property is within the reservation boundaries of one of the four Chippewa tribes included under the Treaty of 1854 (Bad River, Lac Courte Oreilles, Lac du Flambeau, and Red Cliff).
- Property that is not within reservation boundaries or on trust land, is taxable

<u>Guideline Three: Personal Property Owned by Native Americans</u>. Any personal property owned by an enrolled member of the tribe upon whose reservation the personal property is kept or a Native American tribe on a reservation is not taxable.

• Personal property owned by Native Americans and kept on trust land or on the owner's tribal reservation is not taxable unless beneficial ownership is shared with or wholly attributable to non-Native American interests.

<u>Guideline Four: Personal Property Owned by Non-Native Americans</u>. Personal property owned by non-Native Americans located either on a reservation or on trust land is taxable to the owner.

• This includes personal property which is leased to a Native American or to the tribe such as vending machines or gambling machines

<u>Guideline Five: Structures on Leased Land.</u> A structure owned by a non-Native American on leased land is taxable to the owner even when located on land held in trust by the Federal Government is assessed as personal property.

<u>Guideline Six: Personal Property Owned jointly by non-Native Americans and Native American individuals or tribes.</u>
Personal property owned jointly by non-Native Americans and Native Americans is taxed according to the extent of non-Native American ownership.

- Where each party owns 50% of the property it is taxed on 50% of its value
- Native American corporation's interest not taxable
- This tax treatment is similar to that allowed by s. 70.11(8), Stats.

#### COMPUTER EXEMPTIONS

Section 70.11(39), Stats., exempts "mainframe computers, minicomputers, personal computers, networked personal computers, servers, terminals, monitors, disk drives, electronic peripheral equipment, tape drives, printers, basic operational programs, system software and prewritten software" if the owner fulfills the requirement under s. 70.35 to report the fair market value of all such equipment. The exemption in s. 70.11(39), Stats., does not apply to "custom software, fax machines, copiers, equipment with embedded computerized components or telephone systems, including equipment that is used to provide telecommunications services, as defined in s. 76.80(3)." Custom software should not be reported.

Computer exemption guidelines can be found on the Department of Revenue website at: <a href="http://www.revenue.wi.gov/pubs/slf/compexgd.pdf">http://www.revenue.wi.gov/pubs/slf/compexgd.pdf</a>

**FILING DEADLINE:** The assessor must file an electronic Computer Exemption Report with the department by midnight May 1. The taxation district will not receive a municipal or TID computer exemption if the assessor fails to meet the May 1 deadline. Failure to meet the deadline also means the assessor cannot file an amended Computer Exemption report should the need arise.

#### **EXEMPTION FINE POINTS**

This section addresses common questions related to exemptions that are not particularly complex provided one has adequate definitions of the equipment and/or circumstances. These are listed in alphabetical order

<u>Manure digester equipment</u> does not qualify as waste treatment equipment under 70.11 since animal waste is not considered 'industrial waste'. Manure digester equipment may be exempt under Chapter 76 governing utility companies provided production is at least 50 megawatts and extends into more than one municipality.

# **PART 3: EXEMPTION GUIDE**

Property exempt from general property tax is listed in alphabetical order by the owner or type of property. The chart shows the respective statute reference number, a synopsis of the statute, whether the exemption applies to realty, personalty, or both, and limits or exceptions to the exemption.

Owner or Type	Wis. Statutes	Conditions	Amount Real	Exempt Personal
Agricultural Society	70.11 (5)	Property owned and used exclusively by any state or county agricultural society, or by any other domestic corporation formed to encourage agricultural and industrial fairs and exhibitions and necessary for fairgrounds or for exhibition and sale of agricultural and dairy property, not exceeding 80 acres. The use of such property for celebrations or as places of amusement shall not render it taxable.	Not to exceed 80 acres	All
Air Carriers	70.112(4)(a)	See "Public Utilities"		
Aircraft	70.112(6)	All exempt—Pay registration fee	_	All
All-terrain vehicle club	70.11(45m)	See 'Trail Groomers'		
American Legion	70.11(9)	See "Memorial Halls"	All	All
Ancient Man- works of	70.11(20)	See "Animal Life"	All	All
Animals, farm poultry & animals, fur-bearing animals	70.111(2)	Under four months of age and the hides and pelts of all farm and fur-bearing animals in the hands of the grower NOTE: 70.111(17) exempt all livestock as of January 1, 1981.	_	All
Animal Life	70.11(20)	Property that is owned by, or held in trust for, a nonprofit organization, if all of the following requirements are fulfilled:  (a) The property is used to preserve native wild plant or native wild animal life, Indian mounds or other works or ancient persons or geological or geographical formations of scientific interest. b) The property is open to the public subject to reasonable restrictions.  (c) No pecuniary profit accrues to any owner or member of the organization or to any associate of any such owner or member from the use or holding of the property.  (d) The county board of the county where the property is located has not determined that the property is not owned by, or held in trust for, a nonprofit organization and has not determined that at least one of the requirements under pars. (a) to (c) has not been fulfilled.	All	All

Owner or Type	Wis. Statutes	Conditions	Amount Real	Exempt Personal
Archaeological Sites	70.11(13m)	Archaeological sites and contiguous lands identified under s. 44.02(23) if the property is subject to a permanent easement, covenant, or similar restriction running with the land and if that easement, covenant, or restriction is held by the state historical society or by an entity approved by the state historical society and protects the archaeological features of the property.	All	_
Armed Forces (member of) Non-resident	U.S. Statutes	U.S. Soldiers' and Sailors' Relief Act, 50, United States Code 574, provides: "For the purpose of taxation in respect of any person, or of his personal property by any State or political subdivisionsuch person shall not be deemed to have lost a residence or domicile in any State solely by reason of being absent therefrom in compliance with military or naval orders, or to have acquired a residence or domicile in, or to have become resident in or a resident of any other Statewhile and solely by reason of being, so absent. For the purpose of taxation in respect of the personal propertyof any such person by any Stateor political subdivisionof which such person is not or in which he is not domiciledpersonal property shall not be deemed to be located or present or to have a situs for taxation in such Stateor political subdivision." (The section then goes on to exclude personal property used in or arising from a trade or business from the exemption.)	None	All
Armory	70.11(7)	Land owned by military organizations and used for armories, public parks or monument grounds but not used for private gain.	All	_
Arts and Arts Education Centers	70.11(43)	Property owned or leased by a corporation, organization, or association that is exempt from taxation under section 501 (c) (3) of the Internal Revenue Code, if the property satisfies the following conditions: (a) It is used for the purposes for which the exemption under section 501 (c) (3) of the Internal Revenue Code is granted to the corporation, organization, or association that owns or leases the property. (b) It includes one or more buildings that are owned or leased by the corporation, organization, or association and that are located within, or are surrounded by, a municipal park. (c) It includes one or more theaters for the performing arts that are operated by the corporation, organization, or association and the seating capacity of the theater or theaters is not less than 600 persons. (d) It includes facilities that are used for arts education.	All	All
Art Gallery Public	70.11(14)	Property of any public art gallery, if used exclusively for art exhibits and for art teaching, if public access to such gallery is free not less than 3 days in each week.	All	All

Owner or Type	Wis. Statutes	Conditions	Amount Real	Exempt Personal
Assessment Freeze	70.105	Manuel Gottlieb et al. v. City of Milwaukee, Wis. Supreme Court, August 1966 held 66.409(1) to be unconstitutional because it violated uniformity requirements of Wisconsin Constitution. This ruling may affect assessment freezes under 70.105.	_	_
Associated Hospital	70.11	Associated Hospital Services, Inc. City of Milwaukee Wis. Supreme Service, Inc. Court, (1961) 13 Wis. (2d) 447. It is considered a non-profit corporation of hospital service.	All	All
Automobiles	70.112(5)	Every automobile, motor bicycle, motor bus, motorcycle, motor-driven cycle, motor truck, power-driven cycle, road tractor, school bus, snowmobile, station wagon, truck tractor, or other similar motor vehicle, or trailer or semitrailer used in connection therewith.	_	All
Auto Bus	70.112(5)	See "Automobiles"	_	All
Barges	70.111(3)	See "Watercraft"	_	All
Bees and bee equipment	70.111(2)	Exempt from general property tax. Exempt from occupational tax.	_	All
Benevolent institutions	70.11(4)	Property owned and used exclusively bybenevolent associationsbut not exceeding 10 acres of land necessary for location and convenience of buildings while such property is not used for profit. Leasing such property to similar organizations for educational or benevolent purposes is not taxable if all of the following occurs: (1) where all the income derived therefrom is used for the maintenance, construction debt retirement or both; and (2) if the lessee would be exempt from taxation under s. 70.11 if it owned the property; and (3) the lessee does not discriminate on the basis of race.  NOTE: This does not include organizations established under s. 185.98, ch. 611, 613 or 614 AND that offer a health maintenance organization (HMO) or a limited service health organization defined in s. 609.01(2) and (3).	Not to exceed 10 acres	All
Bible Camps	70.11(11)	All real property not exceeding 30 acres and the personal property situated therein, of any Bible Camp conducted by a religious non-profit corporation organized under the laws of this State, so long as the 30 acres property is used for religious purposes and not for pecuniary profit of any individual.	Not to exceed 30 acres	All if located on the exempt RE.
Bicycle	70.111(11)	If kept for personal use by owner.		All
Blue Cross		See "Associated Hospital Service, Inc."		

Owner or Type	Wis. Statutes	Conditions	Amount Real	Exempt Personal
Boats	70.111(3) 70.111(3m)	See "Watercraft"		
Bonds	70.112(1)	See "Money"	_	All
Boy Scouts	70.11(12)	See "Certain Charitable Organizations"		
Briquettes	70.42	See "Coal"		
Buses	70.112(5)	See "Automobiles"	_	All
Camper body	66.0435 70.112(7) 70.111(19)	Installed or mounted on pickup truck (see Mobile Homes)(may be subject to parking fee -refer to Ch. 15)	_	All
Camp Fire Girls	70.11(12)	See "Certain Charitable Organizations"		
Camping Trailers (pop-up)	66.0435 70.112(7) 70.111(19)	Designed to expand into living tent (see Mobile Homes)(may be subject to parking fee in municipalities if not located in a campground or located on land where the principal residence of the mobile home owner is located.)	_	All
Camp Wawbeek	70.11(22)	Owned by Easter Seal Society (see "Easter Seal Society")		
Camp for Mentally or Physically Disabled Persons	70.11(33)	Land, not exceeding 50 acres, and the buildings on that land used as a residential campground exclusively for mentally and physically disabled persons and their families as long as the property is used for that purpose and not for the pecuniary profit of any individual.	Not to exceed 50 acres	_
Camps for visually impaired children	70.11(10m)	Wisconsin Lions Foundation Camps	Not to exceed 40 acres	_
Car Line Co.	70.112(4)(a)	See "Public Utilities"		
Carriages	70.111(7)	See "Horses"	_	All
Cemetery association	70.11(13)	Land owned by cemetery authorities, as defined in s. 157.061(2), and used 157.05 exclusively as public burial grounds and tombs and monuments therein, and privately owned burial lots; land adjoining such burial grounds, owned and occupied exclusively by the cemetery authority for cemetery purposes; personal property owned by any cemetery authority and necessary for the care and management of burial grounds; burial sites and contiguous land which are cataloged under s. 157.70(2)(a).	All	All

Owner or Type	Wis. Statutes	Conditions	Amount Real	Exempt Personal
Certain Charitable Organizations	70.11(12)	<ul> <li>(a) Property owned by units which are organized in this state of the following organizations: the Salvation Army; the Boy Scouts of America; the Boy's Clubs of America; the Girl Scouts or Camp Fire Girls; the Young Men's Christian Association, the Young Women's Christian Association, not exceeding 40 acres for property that is located outside the limit of any incorporated city or village and not exceeding 10 acres for property that is located inside the limit of any incorporated city or village;; or any person as trustee for them of property used for the purposes of those organizations, provided no pecuniary profit results to any individual owner or member.</li> <li>(b) Real property not exceeding 40 acres and the personal property located thereon owned by units that are not organized in this state of the organization listed in par.</li> <li>(a) No such unit, which is not organized in this state, may claim an exemption for more than a total of 80 rods of shoreline on lakes, rivers, and streams.</li> </ul>	All  Limited see left	All if located thereon
Charter Boats	70.111(3m)	See "Watercraft"	_	All
Checks	70.112(1)	See "Money"	_	All
Cheese—natural	70.111(11)	Natural cheese while in storage for the purpose of further aging in preparation for cutting, packaging, or other processing.	_	All
Children's Institution	70.11(19)	See "Dependent Children"		
Christmas Trees	70.111(4)	See "Crops"		

Owner or Type	Wis. Statutes	Conditions	Amount Real	Exempt Personal
Churches	70.11(4)	Owned and used exclusively for religious purposes. Lands necessary for location and convenience of buildings, including property owned and used for housing for pastors and their ordained assistants, members of religious orders and communities, and ordained teachers, whether or not contiguous to and a part of other property owned and used by such associations or churches.	Not to exceed 10 acres	All
		NOTE: Property owned by churches or religious associations necessary for location and convenience of buildings, used for educational purposes and not for profit, shall not be subject to the 10 acre limitation but shall be subject to a 30 acre limitation. Property owned and used exclusively bybenevolent associationsbut not exceeding 10 acres of land necessary for location and convenience of buildings while such property is not used for profit. Leasing such property to similar organizations for educational or benevolent purposes is not taxable if all of the following occurs: (1) where all the income derived therefrom is used for the maintenance, construction debt retirement or both; and (2) if the lessee would be exempt from taxation under s. 70.11 if it owned the property; and (3) the lessee does not discriminate on the basis of race.	Not to exceed 30 acres	All
City Property	70.11(2)	Property owned by any.city; lands belonging to cities of any other state used for public parks. Except where the grantor or others are permitted to occupy the land or part thereof in consideration for the conveyance.	All	All
	70.10	All real property conveyed to any city by condemnation, gift, purchase, tax deed, or power of eminent domain, or in any other manner, before the second day of January shall not be assessed. (Except where occupied by Grantor as part of conveyance).	All	All
Coal coke, briquettes	70.42	Coal, petroleum carbon, coke, and briquettes in the possession of a person operating a coal dock. Subject to an occupational tax.	_	All handled
Colleges (incorporated) and universities	70.11(3)	(a) Grounds of any incorporated college or university, not exceeding 80 acres, (b) The fact that college or university officers, faculty members, teachers, students or employees live on the grounds does not render them taxable. The leasing of land by a university or college, for educational or charitable purposes, shall not render it liable to taxation provided the income derived therefrom is used for the maintenance of the institution and if the lessee would be exempt from taxation under s. 70.11 if it owned the property, or for charitable purposes.  NOTE: Grounds need not include buildings. Departmental Opinion—2/13/58. Also see "State"	Not to exceed 80 acres	All

Owner or Type	Wis. Statutes	Conditions	Amount Real	Exempt Personal
Commercial Storage, merchandise in storage in a warehouse	70.18(2)	Goods, wares, and merchandise in storage in a commercial storage warehouse or on a public wharf shall be assessed to the owner thereof and not to the warehouse or public wharf, if the operator of the warehouse or public wharf furnishes to the assessor the names and addresses of the owners of all goods, wares and merchandise not exempt from taxation.  NOTE: 70.111(17) exempts merchants' stock-in-trade as		
		of January 1, 1981.		
Computer Equipment and Software	70.11(39)	If the owner of the property fulfills the requirements under s. 70.35, mainframe computers, minicomputers, personal computers, networked personal computers, servers, terminals, monitors, disk drives, electronic peripheral equipment, automatic teller machines, tape drives, printers, basic operational programs, systems software, and prewritten software. The exemption also applies to leased modems for satellite TV. The exemption under this subsection does not apply to custom software, fax machines, copiers, equipment with embedded computerized components or telephone systems, including equipment that is used to provide telecommunication services, as defined in s. 76.80 (3). For the purposes of s. 79.095, the exemption under this subsection does not apply to property that is otherwise exempt under this chapter.		All
		NOTE: Section 70.35 requires owners to report the fair market value of property exempt under s. 70.11(39) on the statement of personal property return.		
Conservation & Regulation Co.	70.112(4)(a)	See "Public Utilities"		
Counties	70.11(2)	Property owned by any countyExcept where occupied by grantor as part of conveyance and except residence located upon county property used for park purposes rented out for non-park purposes.	All	All
	70.10	All real property conveyed to any county by condemnation in any other manner, by gifts, purchases, tax deed, or power of eminent domain before the second day of January in such year should not be included in such assessment.	All	_
Crops	70.111(4)	Growing and harvested crops and the seed, fertilizer and supplies used in their production or handling, in the hands of the grower, including nursery stock and trees growing for sale as such, medicinal plants, perennial plants that produce an annual crop and plants growing in greenhouses or under hotbeds, sash or lath. This exemption also applies to trees growing for sale as Christmas trees.	All	All

Owner or Type	Wis. Statutes	Conditions	Amount Real	Exempt Personal
Crude Oil Refined in this state	70.421	Crude oil and all petroleum products refined therefrom in possession of such refiner. Subject to occupational tax.	_	All
Cultural and Architectural Landmarks	70.11(35)	Real property and improvements designated in an executive order as a valued historical landmark and an architectural masterpiece, or an educational tourist center located adjacent to the real property and improvements designed in an executive order as a valued historical landmark and an architectural masterpiece. Properties described in s. 234.935(1), 1997 stats.	All	_
Day Care Center	70.11(4)	Must qualify as a benevolent or educational organization	Not to exceed 10 acres	All
Dependent children and Persons who have Developmental Disabilities	70.11(19)	Institutions licensed under Sec. 48.60 for care of dependent, neglected, or delinquent children while property is used for such purpose and any nonprofit institution that is subject to examination under s. 46.03(5) and that has a full-time population of at least 150 individuals who have developmental disabilities, as defined in s. 51.01(5), if that property is used for that purpose.	All	All
Digital Broadcasting Equipment	70.111(25)	Owned and used by a radio station, television station, or cable television systems, as defined in s. 66.0419(2)(d).	_	All
Easter Seal Society	70.11(22)	Camp Wawbeek for persons with disabilities. Ten acres including buildings and up to 371 acres adjoining, not including caretaker's home and, so long as the property is used solely for such purposes and not for pecuniary profit of any individual.	As shown	_

Owner or Type	Wis. Statutes	Conditions	Amount Real	Exempt Personal
Educational Institutions or associations (also see "colleges")	70.11(4)	Property owned and used exclusively by educational institutions offering regular courses in 6 months in the year; but not exceeding 10 acres of land necessary for location and convenience of buildings while such property is not used for profit. Property owned and used exclusively by benevolent associations but not exceeding 10 acres of land necessary for location and convenience of buildings while such property is not used for profit. Leasing such property to similar organizations for educational or benevolent purposes is not taxable if all of the following occurs: (1) where all the income derived therefrom is used for the maintenance, construction debt retirement or both; and (2) if the lessee would be exempt from taxation under s. 70.11 if it owned the property; and (3) the lessee does not discriminate on the basis of race.	Not to exceed 10 acres	All
	70.11(3)	Property owned by churches or religious association necessary for location and convenience of buildings, used for educational purposes and not profit, subject to the 30-acre limitation.	Not to exceed 30 acres	All
Electric Co-op Association	70.112(4)(a)	See "Public Utilities"		
Electric Utilities	70.112(4)(a)	See "Public Utilities"		
Exposition District, Local	70.11(37)	The property of a local exposition district under subch. II of ch. 229.	All	All
Family Care District	70.11(2)	Property owned by any countyExcept where occupied by grantor as part of conveyance and except residence located upon county property used for park purposes rented out for non-park purposes.	All	All
Family Supplies	70.111(5)	Provisions & fuel to sustain the owner's family; but no person paying board shall be deemed a member of a family.	_	All
Farmers' Temples	70.11(17)	Property owned and used exclusively for social and educational purposes and for meetings by any corporation, all of whose members are farmers; provided no pecuniary profit results to any member.	All	All

Owner or Type	Wis. Statutes	Conditions	Amount Real	Exempt Personal
Farm Machinery and equipment	70.111(10)	"Building" means any structure that is intended to be a permanent accession to real property; that is designed or used for sheltering people, animals or plants, for storing property or for working, office, parking, sales or display space, regardless of any contribution that the structure makes to the production process in it; that in physical appearance is annexed to that real property; that is covered by a roof or encloses space; that is not readily moved or disassembled; and that is commonly known to be a building because of its appearance and because of the materials of which it is constructed.  "Machine" means an assemblage of parts that transmits force, motion and energy from one part to another in a predetermined manner.  Tractors and machines; including accessories, attachments, fuel and repair parts for them; whether owned or leased, that are used exclusively and directly in farming; including diary farming, agriculture, horticulture, floriculture and custom farming services; but not including personal property that is attached to, fastened to, connected to or built into real property or that becomes an addition to, component of or capital improvement to real property and not including buildings or improvements to real property, regardless of any contribution that personal property makes to the	Real	All
	70.11(15)	production process in them and regardless of the extent to which that personal property functions as a machine.  For purposes of this subsection, the following items retain their character as tangible personal property, regardless of the extent to which they are fastened to, connected to or built into real property:  1. Auxiliary power generators. 2. Bale loaders. 3. Barn elevators. 4. Conveyors. 5. Feed elevators and augers. 6. Grain dryers and grinders. 7. Milk coolers. 8. Milking machines; including piping, pipeline washers and compressors. 9. Silo unloaders. 10. Powered feeders, but not including platforms or troughs constructed from ordinary building materials.  Manure Storage Facilities. Any manure storage facility used by a farmer. This exemption shall apply whether the facility is deemed personal property or is so affixed to	All	All
	70.111(14)	the realty as to be classified as real estate.  Milk house equipment used by farmer.		All

Owner or Type	Wis. Statutes	Conditions	Amount Real	Exempt Personal
Federal Land Bank			_	All
Feed	70.111(6)	Feed and feed supplements owned by the operator or owner of a farm and used in feeding on the farm and not for sale.  NOTE: 70.111(17) exempts merchants' stock-in-trade as	_	All
		of January 1, 1981.		
Firearms	70.111(1)	If kept for personal use by the owner.		All
Fire Company	70.11(6)	Property of any fire company used exclusively for its purposes.	All	All
Forest Crop Lands	77.02	Must comply with Forest Crop Law.	All	_
	77.04	Special classification. Buildings on forest crop lands to be assessed as personal property. Also, see "Wood Lands" and "Managed Forest Lands."	All	_
Fox River Navigational System Authority	70.11(41)	All property owned by the Fox River Navigational System Authority, if use of the property is primarily related to the purposes of the authority.	All	All
Fraternal Societies	70.11(4)	Property owned and used exclusively by fraternal societies operating under the lodge system (except universities, college and high school fraternities and sororities) but not exceeding 10 acres of land necessary for location and convenience of buildings, while such property is not used for profit. Property owned and used exclusively bybenevolent associationsbut not exceeding 10 acres of land necessary for location and convenience of buildings while such property is not used for profit. Leasing such property to similar organizations for educational or benevolent purposes is not taxable if all of the following occurs: (1) where all the income derived therefrom is used for the maintenance, construction debt retirement or both; and (2) if the lessee would be exempt from taxation under s. 70.11 if it owned the property; and (3) the lessee does not discriminate on the basis of race.	Not to exceed 10 acres	All
Fuel (Family)	70.111(5)	See "Family Supplies"		
Fur-bearing animals	70.111(2)	See "Animals"		
Furnishings— household	70.111(1)	Personal ornaments and jewelry, family portraits, private libraries, musical instruments other than pianos, radio equipment, household furniture, equipment and furnishings, apparel, motor bicycles, bicycles, and firearms, if such items are kept for personal use by the owner and pianos if they are located in a residence.	_	All

Owner or Type	Wis. Statutes	Conditions	Amount Real	Exempt Personal
Gas Utilities	70.112(4)(a)	See "Public Utilities"		
Generating plants	70.112(4)(a)	See "Public Utilities"		
Geological or geographical formations of scientific interest	70.11(20)	See "Animal Life"	All	All
Ginseng	70.111(4)	The Wisconsin Supreme Court in Kuehn v. Antigo 139 Wis. 132 (1909) held that Ginseng was not a growing crop.		
Ginseng Structures	70.111(21)	Any temporary structure in the hands of a grower of ginseng used or designed to be used to provide shade for ginseng plants.	_	All
Girls Scouts	70.11(12)	See "Certain Charitable Organizations"		
Goods in original package	70.18(2)	Goods, wares and merchandise in storage in a commercial storage warehouse or on a public wharf shall be assessed to the owner thereof and not to the warehouse or public wharf, if the operator of the warehouse or public wharf furnishes to the assessor the names and address of the owners of all goods, wares and merchandise not exempt from taxation	_	All
Grain	70.111(6)	See "Feed"		
Grain (Malt or barley)	70.41	Malt or barley. Certain grains received in or handled by some elevators or warehouses are assessed under the occupational tax law, and exempt from general property taxes.	_	All if Occupa- tional Tax
Harnesses	70.111(7)	See "Horses"	_	All
Hay, Grain, and other feed	70.111(6)	See "Feed"	_	All
Health Care Cooperatives	185.981(5)	See "Cooperative Health Care Associations"	All	All
Hides, Pelts	70.111(2)	The hides and pelts of all farm and fur-bearing animals in the hands of the growers.	_	All

Owner or Type	Wis. Statutes	Conditions	Amount Real	Exempt Personal
High Density Sequencing Systems	70.111(26)	In this subsection, "production process" has the meaning given in s. 70.11 (27) (a) 5., except that storage is not excluded. (b) A high density sequencing system that by mechanical or electronic operation moves printed materials from one place to another within the production process, organizes the materials for optimal staging, or stores and retrieves the materials to facilitate the production or assembly of such materials.		All
Historical Properties	70.11(34)	Real property all of which fulfills the following requirements: 1. Is listed on the national register of historic places in Wisconsin or the state register of historic places. 2. Is a public building as defined in s. 101.01(12). 3. Is owned or leased by an organization that is exempt from taxation under section 501 of the Internal Revenue Code as amended to December 31, 1986. 4. Is used for civic, governmental, cultural, or educational purposes. 5. Is subject to an easement, covenant or similar restriction running with the land that is held by or approved by the state historical society or by an entity approved by the state historical society, that protects the historic features of the property and that will remain effective for at least 20 years after January 1, 1989.	All	
Historical Societies (Domestic, incorporated)	70.11(4)	Property owned and used exclusively bydomestic, incorporated, historical societiesbut not exceeding 10 acres of land necessary for location and convenience of buildings while such property is not used for profit. Property owned and used exclusively bybenevolent associationsbut not exceeding 10 acres of land necessary for location and convenience of buildings while such property is not used for profit. Leasing such property to similar organizations for educational or benevolent purposes is not taxable if all of the following occurs: (1) where all the income derived therefrom is used for the maintenance, construction debt retirement or both; and (2) if the lessee would be exempt from taxation under s. 70.11 if it owned the property; and (3) the lessee does not discriminate on the basis of race.	Not to exceed 10 acres	All
Hockey Associations	70.11(32)	See "Youth Hockey Associations"		
Homes, Mobile	70.112(7) 66.0435	See "Mobile Homes"		
Horses	70.111(7)	All horses, mules, wagons, carriages, sleighs, harnesses.		All

Owner or Type	Wis. Statutes	Conditions	Amount Real	Exempt Personal
Hospitals	70.11(4m) (a) and (b)	Non-profit hospitals, 10 beds or more used exclusively for hospital purposes. NOTE: Any portion of the property that is used for commercial purposes, such as a health and fitness center (defined in s. 70.11(4m)(c)), doctor's office or a for-profit pharmacy, is not exempt and should be assessed. For further information, please see the Legal Reference in Chapter 21.7.	All Unless used for r com- mercial purposes	All Unless used for com- mercial purposes
Hospital Services/ Insurance Corporations	613.81	Non-profit organized under s. 613.80.  NOTE: This does not include organizations established under s. 185.98, ch. 611, 613 or 614 AND that offer a health maintenance organization (HMO) or a limited service health organization defined in s. 609.01(2) and (3).	All	All
Household furniture (furnishings)	70.111(1)	See "Furnishings"—household		
Housing Authorities	70.11(18)	Property of Housing Authorities exempt from taxation pursuant to Section 66.1201(22).	All	All
Humane Societies	70.11(28)	Property owned and operated by a humane society organized primarily for the care and shelter of homeless, stray or abused animals, on a nonprofit basis, no part of the net income of which inures to the benefit of any member, officer or shareholder, if the property is used exclusively for the primary purposes of the humane society.	All	All

Owner or Type	Wis. Statutes	Conditions	Amount Real	Exempt Personal
Hub Facility	70.11(42)	"Air carrier company" means any person engaged in the business of transportation in aircraft of persons or property for hire on regularly scheduled flights. In this subdivision, "aircraft" has the meaning given in s. 76.02(1).  "Hub facility" means any of the following: a. A facility at an airport from which an air carrier company operated at least 45 common carrier departing flights each	All	All
		weekday in the prior year and from which it transported passengers to at least 15 nonstop destinations, as defined by rule by the department of revenue, or transported cargo to nonstop destinations, as defined by rule by the department of revenue. b. An airport or any combination of airports in this state from which an air carrier company cumulatively operated at least 20 common carrier departing flights each weekday in the prior year, if the air carrier company's headquarters, as defined by rule by the department of revenue, is in this state.		
		(b) Property owned by the air carrier company that operates a hub facility in this state, if the property is used in the operation of the air carrier company.		
Ice Training Center	70.11(1)	Property exempt under this subsection includes general property owned by the state and leased to a private, nonprofit corporation that operates an Olympic ice training center, regardless of the use of the leasehold income.	All	All
Implements	70.111(9) 70.111(10)	See "Farm Machinery" and "Tools"	All	All
Imported goods (in original package)	Art. I, U.S. Constitution	38 OAG563 November 10, 1949 ad valorem taxation of baked pulp and pulpwood logs, imported and stored in the original package or imported form by a Wisconsin paper manufacturing company for future use violates the provision in Art. I, Sec 10, of the Constitution of the United States against state taxation of imports, in the absence of facts, showing they are kept on hand to meet current operational needs or have been otherwise integrated into manufacturing process.		All
Indian Mounds	70.11(20)	See "Animal Life"	All	All
Industrial Development Agencies	70.11(26)	All real and personal property owned by an industrial development agency formed under s. 59.071. Any such property subject to contract of sale or lease shall be taxed as personal property to the vendee or lessee thereof.	All	All
Industrial fairs	70.11(5)	See "Agricultural Society"	Not to exceed 80 acres	All

Owner or Type	Wis. Statutes	Conditions	Amount Real	Exempt Personal
Inventories	70.111(7)	See "Merchants' Stock-In-Trade"		
Irrigation Equipment	70.111(9) 70.111(10) 70.04(2)	See discussion in the section on Special Purpose Lands and the discussion of Real v. Personal Property in the legal section		
Jewelry (& personal ornaments)	70.111(1)	Personal ornaments and jewelry if such items are kept for personal use.	_	All
Labor organizations "Labor Temples"	70.11(16)	Property owned exclusively by any labor organization or by any domestic corporation whose members are workmen associated according to crafts, trades or occupations or their authorized representatives or associations composed of members of different crafts, trades, or occupations; provided no pecuniary profit results to any member.	All	All
Leased / Subleased Property - School District	70.11(2m)	See "School District - Property Leased or Subleased to"		
Libraries, private	70.111(1)	Private libraries . for personal use by the owner.		All
Library associations	70.11(4)	Property owned and used exclusively by or by domestic incorporated, free public library associations; but not exceeding 10 acres of land necessary for location and convenience of buildings while such property is not used for profit. Leasing such property to similar organizations for educational or benevolent purposes is not taxable if all of the following occurs: (1) where all the income derived therefrom is used for the maintenance, construction debt retirement or both; and (2) if the lessee would be exempt from taxation under s. 70.11 if it owned the property; and (3) the lessee does not discriminate on the basis of race.	Not to exceed 10 acres	All
Lions Club Foundation	70.11(10m)	Camps for children with visual impairments.	Not to exceed 40 acres	_
Livestock	70.111(17)	See "Merchants' stock-in-trade"	_	All 1/1/81
Lodges—fraternal	70.11(4)	Property owned and used exclusively, see "Fraternal" Societies.	Not to exceed 10 acres	All
Logging Equipment	70.111(20)	All equipment used to cut trees, to transport trees in logging areas or to clear land of trees for the commercial use of forest products.	_	All

Owner or Type	Wis. Statutes	Conditions	Amount Real	Exempt Personal
Low Income Housing	70.11(4a)	Must qualify as benevolent association and operate as non-profit. Unit occupants must not exceed income limits. Property owner must meet annual reporting requirements to maintain the exemption. Property may be partially taxable. See Section 6.2.4 in this chapter for specific criteria.	Not to exceed 10 acres in a municipalit y. Cannot exceed 30 acres total	All
Manufacturing Machinery & Specific Processing Equipment	70.11(27)	Machinery and specific processing equipment; and repair parts, replacement machines, safety attachments and specific foundations for that machinery and equipment, that are used exclusively and directly in the production process in manufacturing tangible personal property, regardless of their attachment to real property, but not including buildings. The exemption under this paragraph shall be strictly construed.	—	All specified
Machinery—farm, orchard and garden	70.111(9) 70.111(10)	See "Farm Machinery" and "Tools"		
Managed Forest Land	77.80 to 77.91	Suitable for growing timber and other forest products. Department of Natural Resources approval required. Special tax. Buildings on Managed Forest Land to be assessed as personal property. *10 or more contiguous acres of forest land	*	_
Manure Storage Facilities	70.11(15)	Any manure storage facility used by a farmer. This exemption shall apply whether the facility is deemed personal property or is so affixed to the realty as to be classified as real estate.	All	All
Medicinal Plants	70.111(4)	"Growing crops and medicinal plants." (See "Crops")	All	All
Medical Research Foundation	70.11(25)	Non-profit foundation for the exclusive purposes of (a) medical and surgical research(b) providing instruction for physicians.(c) providing diagnostic facilities and treatment must have received a certificate under sec. 501(c) (3) of the Internal Revenue code as a non-profit organization exempt from income tax purposes.	All	All

Owner or Type	Wis. Statutes	Conditions	Amount Real	Exempt Personal
Memorial Halls	70.11(9)	All memorial halls and the real estate upon which the same are located, owned and occupied by any organization of United States war veterans organized pursuant to act of congress and domesticated in this state, containing permanent memorial tablets with the names of former residents of any given town, village, city or county, who lost their lives in the military, or naval service of the state or the U.S. in any war inscribed thereon, and all personal property owned by such organizations, and all buildings erected, purchased or maintained by any county, city, town or village as memorials under Sec. 45.05 or Sec. 45.055. The renting of such halls or buildings for public purposes shall not render them taxable, provided that all income derived therefrom be used for the upkeep and maintenance thereof. Where such hall or building is used in part for exempt purposes and in part for pecuniary profit, it shall be assessed for taxation to the extent of such use for pecuniary profit as provided in S. 70.1105(1).	All	All
Merchants' stock- in trade	70.111(17)	As of January 1, 1981 merchants' stock-in-trade, manufacturers' materials and finished products, and livestock.	_	All 1/1/81
Methane Production Equipment	Chapter 76	Equipment used to convert industrial waste to methane by a qualified utility company is exempt if it produces at least 50 megawatts and extends into more than one municipality. Manure digester equipment does not qualify under this exemption because animal waste is not considered 'industrial' waste.		2007
Metropolitan Sewerage District	70.11(2)	Property of Metropolitan Sewerage District, except where occupied by grantor or others for grantor's benefit as part of conveyance	All	All
Metropolitan Transit Authorities	66.94 (5)(b) and (c)	Special Tax category	All	All
Military Organizations	70.11(7)	Land owned by military organizations and used for armories, public parks or monument grounds, but not used for private gain	All	_
Milk House Equipment	70.111(14)	Milk House equipment, when used by a farmer.	All	All
Mobile Homes	70.112(7)	Every mobile home subject to a monthly parking fee under s. 66.0435 is exempt from the general property tax.	Qualified	Qualified
Money	70.112(1)	Money and all intangible personal property, such as credit, checks, notes, bonds, stocks and other written instruments.	_	All

Owner or Type	Wis. Statutes	Conditions	Amount Real	Exempt Personal
Motion Picture Theater Equipment	70.111(24)	Projection equipment, sound systems, and projection screens that are owned and used by a motion picture theater.	_	All
Motorcycle	70.112(5)	See "Motor Truck"	_	All
Motor truck	70.112(5)	Every automobile, low speed vehicle, motor bicycle, motor bus, motorcycle, motor-driven cycle, motor truck, power-driven cycle, road tractor, school bus, snowmobile, station wagon, truck tractor, or other similar motor vehicle, or trailer or semitrailer used in connection therewith.	—	All
Mules	70.111(7)	See "Horses"	_	All
Municipal Water District Property	76.02(13) See 70.11 (2)	Property of municipal water district or town sanitary district, except where occupied by grantor or others for grantor's benefit as part of conveyance.	All	All
Municipally owned property	70.11(2)	Exempt, unless occupied by grantor or others for grantor's benefit in consideration for the conveyance.	All	All
Musical instruments	70.111(1)	Musical instruments. See "Furnishings —household"	_	All
Nonprofit outdoor theaters	70.11(29p)	Nonprofit outdoor theaters exempt from taxation under section 501 (c) (3) of IRS Code confirmed by IRS no later than July 31, 1969.	All	All
Notes	70.112(1)	See "Money"		All
Nursery Stock	70.111(4)	See "Crops"		All
Nursing Homes	70.11(4)	Must qualify as benevolent institution.	Not to exceed 10 acres	All
Olympic Ice Center	70.11(44)	Beginning with the first assessment year in which the property would not otherwise be exempt from taxation under sub.(1), property owned by a nonprofit corporation that operates an Olympic Ice Training Center on land purchased from the state, if the property is located or primarily used at the center. Property that is exempt under this subsection includes property leased to a nonprofit entity, regardless of the use of the leasehold income, and up to 6,000 square feet of property leased to a for–profit entity, regardless of the use of the leasehold income.	* Up to 6,000 sf can be leased to a for- profit	All

Owner or Type	Wis. Statutes	Conditions	Amount Real	Exempt Personal
Ornaments— Personal and jewelry	70.111(1)	Personal ornaments and jewelry.	_	All
Orphanages	70.11(19)	Licensed under s. 48.60 for care of dependent, neglected or delinquent children while it is used for such purposes.	All	All
Parsonages	70.11(4)	Property owned by religious organization and used for housing pastors, ordained assistants, members of religious orders and communities and ordained teachers, permanently occupied whether or not contiguous to part of other property owned.	Not to exceed 10 acres	All
Petroleum and Petroleum productions	70.421	Refined in this state in possession of refinery. See "Crude Oil"	_	All
Pianos	70.111(1)	See "Furnishings—household"		
Pipeline Companies	70.112(4)(a)	See "Public Utilities"		
Plant Life—wild, native	70.11(20)	See "Animal Life"		
Pollution abatement equipment	70.11(21) (a)	See "Waste Treatment Facility"	All	All
Portraits, family	70.111(1)	Family portraits, if such items are kept for personal use by the owner.	_	All
Poultry	70.111(2)	See "Animals"	_	All
Processing Equipment	70.11(27)	See "Manufacturing Machinery & Specific Processing Equipment"		
Professional Sports and Entertainment Home Stadiums	70.11(36)	Property consisting of or contained in a sports and entertainment home stadium; including but not limited to parking lots, garages, restaurants, parks, concession facilities, entertainment facilities, transportation facilities, and other auxiliary facilities including those facilities constructed by, leased to or primarily used by a professional athletic team. Leasing or subleasing the property; regardless of the lessee, the sublessee and the use of the leasehold income; does not render the property taxable.	All	All
Provisions- (family's)	70. 111(5)	See "Family Supplies" and fuel		

Owner or Type	Wis. Statutes	Conditions	Amount Real	Exempt Personal
Public Inland Lake Protection & Rehabilitation District	70.11(2)	Property owned by public inland lake protection and metropolitan district except where occupied by grantor or others for grantor's benefit as part of conveyance.	All	All
Public Utilities: Railroads; Telegraph Co.'s; Conservation & Regulation Co.'s; Light, Heat & Power Co.'s; Air Carriers; Pipe Line Co.'s	70.112(4)(a) 76.23	Any public utility when operating in more than one taxation district is assessed by the Department of Revenue under Chapter 76 EXCEPT in cases where general structure (this does not include land) is used in part for non-operating purposes of a utility. In such cases, the general structure is assessed by the local assessor (as personal property) at the percentage of its full market value that fairly measures and represents the extent of its use for non-operating purposes. If the property is located wholly within a taxation district, it is assessed by the local assessor as personal property.	All (including leased property) except non-operating property	Qualified
Carline Co.'s Electric Co-op Association	70.112(4)(a) 76.39(2) 70.112(4)(a) 76.48(1)	All special property assessed under the provisions of Chap. 76 and property of any car line company, and electric cooperative association that is used and useful in the operation of the business of leased such company or association. If a general structure (this does not include land) is used in part for non-operating purposes of a utility, it is assessed except by the local assessor (as personal property) at the percentage of its full non-market value that fairly measures and represents the extent of its use for operating non-operating purposes. Nothing herein provided shall be deemed to exclude property any real estate from special assessments for local improvements under the provisions of Sec. 66.64, nor any property which is separately accounted for under provisions of Sec. 196.59. (Gross receipts tax in lieu thereof)	Except non- operating property	Qualified
Telephone Co.'s	70.112(4)(b) 76.38(8)	Real estate and personal property not used in the operation of the business shall be subject to general property taxes (such as appliances for sale)		
Railroads	70.112(4)(a)	See "Public Utilities"		
Railroad Historical Societies	70.11(31m)	Right-of-way and rolling stock owned by railroad historical societies.	All	All
Recreational Mobile Home	70.111(19)	Mobile homes, as defined in s. 66.0435, that are no larger than 400 square feet and that are used primarily as temporary living quarters for recreational, camping, travel or seasonal purposes.	_	All

Owner or Type	Wis. Statutes	Conditions	Amount Real	Exempt Personal
Rehabilitation or Future Construction and Later Sale to Low-Income Persons	70.11(4g)	Real property owned by a nonprofit organization if all of the following requirements are fulfilled: (a) the nonprofit organization holds the property for the purpose of rehabilitating and existing structure or constructing a new structure on the property for sale to low-income persons for use as a personal residence. (b) the nonprofit organization offers low-income persons loans to purchase the property for which no interest is charged. (c) the nonprofit organization requires prospective purchasers to participate in the rehabilitation or construction of the property. (d) the nonprofit organization acquired the property within 3 years before the assessment date.	All	
Religious associations	70.11(4)	Owned and used exclusively for religious purposes. Land necessary for location and convenience of buildings.	Not to exceed 10 acres	All
		NOTE: Property owned by churches or religious associations necessary for location and convenience of buildings, used for educational purposes and not for profit shall not be subject to the 10 acre limitation but shall be subject to a 30 acre limitation.		
Rented Personal Property	70.111(22)	Personal property held for rental for periods of one month or less to multiple users for their temporary use, if the property is not rented with an operator, if the owner is not a subsidiary or affiliate of any other enterprise which is engaged in any business other than personal property rental, if the owner is classified in group number 735, industry number 7359 of the 1987 standard industrial classification manual published by the U.S. office of management and budget and if the property is equipment, including construction equipment but not including automotive and computer-related equipment, television sets, video recorders and players, cameras, photographic equipment, audiovisual equip-ment, photocopy equipment, sound equipment, public address systems and video tapes; party supplies; appliances; tools; dishes; silverware; tables; or banquet accessories.		
Retirement Homes	70.11(4d)	Must be benevolent association and non-profit. Each unit must house at least one occupant age 55 or older and have a unit value less than 130% of the average single family residence in that county. Units are valued, exclusive of the value of common areas. Common areas may be exempt, wholly taxable, or partially taxable, depending on use of the space and the value of the individual units. The criteria for this exemption are complex and not fully defined in this table. Refer to section 6.2.6 of this chapter for specific requirements.	Not to exceed 30 acres	All
Salvation Army	70.11(12)	See "Certain Charitable Organizations"		

Owner or Type	Wis. Statutes	Conditions	Amount Real	Exempt Personal
School District	70.11(2)	Property owned by any school district, except occupied by grantor or others for grantor's benefit as part of conveyance.	All	All
Property Leased or Subleased to	70.11(2m)	All of the property that is owned or leased by a corporation, organization or association that is exempt from federal income taxation under section 501(c)(3) of the Internal Revenue Code if all of that property is leased or subleased to a school district for no or nominal consideration for use by an educational institution that offers regular courses for six months in a year.	All that meet conditions	All that meet conditions
Scouts (Boy Scouts/Girl Scouts of America)	70.11(12)	See "Certain Charitable Organizations"		
Secondary Containment Structures	70.11(15m)	Secondary containment structures used to prevent leakage of liquid fertilizer or pesticides.	All	All
Sewerage District	70.11(2)	Metropolitan Sewerage District property, except where occupied by grantor or others for grantor's benefit as part of conveyance.	All	All
Snowmobile	70.112 (5)	See "Motor Truck"	_	All
Snowmobile Club	70.11(45m)	See trail groomers		
Solar Energy System	70.111(18)	Equipment which directly converts and then transfers or stores solar energy into useable forms of thermal or electrical energy. This does not exempt equipment or components that would be present as part of a conventional energy system or a system that operates without mechanical means.	_	_
State of Wisconsin	70.11(1)	Property, owned by this state except land contracted to be sold by the state. This exemption includes general property owned by the state and leased to a private, nonprofit corporation that operates an Olympic icetraining center, regardless of the use of the leasehold income. This exemption shall not apply to land conveyed after September, 1933, to this state or for its benefit while the grantor or others for his benefit are permitted to occupy the land or part thereof in consideration for the conveyance. Nor shall it apply to land devised to the state while another person is permitted by will to occupy.		
State Owned Investment Board	70.115	All real estate owned or held by any of the funds invested by the investment board shall be assessed and taxed same as privately owned real estate.	_	All

Owner or Type	Wis. Statutes	Conditions	Amount Real	Exempt Personal
State Owned public hunting grounds etc.	70.113(1) (2)	Department of Natural Resources to pay 80 cents per acre to city, village, or town Treasurer on 10 year schedule for "ORAP" lands.	All	_
State University	See 36.33(5)	Certain University land in City of Madison is not exempt if used for commercial purposes.	_	All
State University and Colleges	70.11(3)(c)	Property leased to nonprofit corporations for construction of dormitories, stadiums, etc.	All	All
Stock Feed	70.111(6)	See "Feed"		
Stocks and Bonds	70.112(1)	See "Money"		
Telegraph Co.	70.112(4)(a)	See "Public Utilities"		
Telephone Companies	70.112(4)(b)	See "Public Utilities"		
Theater, Nonprofit	70.11(29m)	All property owned or leased by a corporation, organization or association exempt from taxation under section 501(c)(3) of the internal revenue code, if all of the property is used for the purposes for which the exemption was granted, the property includes one or more buildings listed on the national register of historic places, the property includes one or more theaters for performing theater arts which have a total seating capacity of not less than 800 persons and the corporation, organization or association operates the theater or theaters.	All	All
	70.11(45)	All property owned or leased by a corporation, organization or association exempt from taxation under section 501(c)(3) of the internal revenue code, if: a) the property is used for the purposes for which the exemption was granted, and b) it's located on land the property owner owned prior to Jan 1, 2009, or on land donated by a local business owner or a municipality, and c) it is located on land within 20 miles of the Mississippi River, and d) it's located on a parcel at least ½ of an acre but less than 2 acres, and e) it includes one or more theaters for the performing arts that are operated by the corporation, organization, or association and the seating capacity is not less than 450 persons, and f) it includes facilities used for arts education.	All	All
Tools and Garden Machines	70.111(9)	The tools of a mechanic if those tools are kept and used in the mechanic's trade; and garden machines and implements and farm, orchard and garden tools, if those machines, implements and tools are owned and used by any person in the business of farming or in the operation of any orchard or garden. In this subsection, "machine" has the meaning given in sub. (10)(a)2.		All

Owner or Type	Wis. Statutes	Conditions	Amount Real	Exempt Personal
Towns	70.10	All real property conveyed to any town by condemnation, gift, purchase, tax deed, or power of eminent domain or in any other manner before the second day of January shall not be assessed.	_	All
	70.11(2)	Property owned by any town or Town Sanitary District—Town School District, except where occupied by Grantor or others for grantor's benefit as part of conveyance.	All	All
Trail Groomers	70.11(45)	Exempt when owned by a snowmobile club or all-terrain vehicle club exempt from taxation under section 501(c)(3), (4), or (7) of the IRS Code		
Trailer, Semi	70.112(5)	See "Motor Truck"		
Trailers (travel)	70.111(19)	See "Mobile Homes"		
Universities	70.11 (3)	See "Colleges"		
University of Wisconsin Hospitals and Clinics Authority	70.11(38)	All property owned by the University of Wisconsin Hospitals and Clinics Authority and all property leased to the University of Wisconsin Hospitals and Clinics Authority that is owned by the state, provided that use of the property is primarily related to the purposes of the authority.	All	All
United States Property	70.177 U.S. Code 12USC1706 12USC1714 12USC2055 38USC1820 42USC1490	Most United States property is exempt except that property which the federal government has consented to be taxed in the United States Code (USC). Further information on the taxation of federally owned property is included in the front of this chapter and in the Legal Reference in Chapter 21.7. *All except that to which the U.S. Government has consented to taxation.	*	*
Utility Company		See "Public Utility"		
Vending Machines	70.111(23)	All machines that automatically dispense soda water beverages, as defined in s. 97.29(1)(i), and items included as a food or beverage under s. 77.54(20)(a) and (b) upon the deposit in the machines of specified coins or currency, or insertion of a credit card, in payment for the soda water beverages, food or beverages.		
Vessels	70.111(3)	See "Watercraft"		
Veterans' (U.S.) Memorial Halls	70.11(9)	See "Memorial Halls"		

Owner or Type	Wis. Statutes	Conditions	Amount Real	Exempt Personal
Veterans' Infirmary- domiciliary buildings	70.11(3a)	All buildings, equipment and leasehold interests in lands described in s. 45.38 (Wisconsin Veterans Home)	All	All
Village Property	70.11(2)	Property owned by villages except where occupied by grantor or others for grantor's benefit as part of conveyance.	All	All
Vocational School District	70.11(2)	Property owned by any vocational, technical, and adult education district except where occupied by grantor or others for grantor's benefit as part of conveyance.	All	All
Wagons	70.111(7)	See "Horses"	_	
Waste Treatment Facility	70.11(21) (am)	All property purchased or constructed as a waste treatment facility used exclusively and directly to remove, store or cause a physical or chemical change in industrial for the treatment of industrial waste or air contaminants, for the purpose of abating or eliminating pollution of surface waters, the air, or waters of the state if that property is not used to grow agricultural products for sale and, if the property's owner is taxed under ch. 76, if the property is approved by the department of revenue. (Property purchased or constructed before July 31, 1975 need not have been approved by the Department of Revenue.)	All	All
Watches	70.111(1)	If kept for personal use by owner.	_	All
Water Authority	70.11(2)	Property owned byjoint local water authority created under s. 66.0735except where occupied by grantor or others for grantor's benefit as part of conveyance.	All	All
Watercraft	70.111(3)	Watercraft employed regularly in interstate traffic, watercraft laid up for repairs, all pleasure watercraft for recreational purposes, commercial fishing boats and equipment that is used by commercial fishing boats, charter sailboats and charter boats, other than sailboats, that are used for tours.	_	All
	70.111(3m)	Motorboats, and the equipment used on them, which are regularly employed in carrying persons for hire for sport fishing in and upon the outlying waters as defined in s. 29.01(7) and the rivers and tributaries specified in s. 29.15(1)(a) 1 and 2 if the owners and all operators are licensed guides under s. 29.165 or s. 29.166 or both and licensed by the U.S. Coast Guard to operate the boat for this purpose.	All	All
Wearing Apparel	70.111(1)	If kept for personal use by owner.	<u></u>	All

Owner or Type	Wis. Statutes	Conditions	Amount Real	Exempt Personal
Wild Plant Life	70.11(20)	See "Animal Life"		
Wind Energy System	70.111(18)	Equipment which converts and then transfers or stores energy from the wind into useable forms of energy. This does not exempt equipment that would be present as part of a conventional energy system.	_	_
Wisconsin Housing & Economic Development Authority (WHEDA)	70.11(4b)	Residential housing owned by entity organized under section 501(c)(3) of IRS code and exempt from taxes under Section 501(a) of IRS code. Property must also be financed by WHEDA, who must hold a first-lien mortgage security interest on the property. Exemption applies only to projects in existence on Jan 1, 2008.		
Wisconsin Veterans Home buildings	70.11(3a)	See "Veteran's Infirmary - domiciliary buildings"		
Wisconsin, State of	70.11(1) 70.11(3)(c), 70.115	See under "State of Wisconsin"		
Wisconsin Aerospace Authority	70.11(38m)	All property owned or leased by the Wisconsin Aerospace Authority, provided that use of the property is primarily related to the purposes of the authority.	All	All
Women's Clubs	70.11(4)	Property owned and used exclusively bywomen's clubs, but not exceeding ten acres of land necessary for location and convenience of buildings while such property is not used for profit. Leasing such property to similar organizations for educational or benevolent purposes is not taxable if all of the following occurs: (1) where all the income derived therefrom is used for the maintenance, construction debt retirement or both; and (2) if the lessee would be exempt from taxation under s. 70.11 if it owned the property; and (3) the lessee does not discriminate on the basis of race.	Not to exceed 10 acres	All
Wood Lands	77.02	For reforestation purposes. Approval by Department of Natural Resources 40 acres required. Special tax. Buildings on land assessed and taxed as personal property.	40 acres or more	
	77.16	Suitable for growing timber and other forest products. Approval by Department of Natural Resources required. Special tax.	Between 10 and 40 acres	

Owner or Type	Wis. Statutes	Conditions	Amount Real	Exempt Personal
Young Men's Christian Associations or Young Women's Christian Associations	70.11(12)(a) and (b)	Property owned by units which are organized in this state of the following organizations: the Salvation Army; the Boy Scouts of America; the Boys' Clubs of America; the Girl Scouts or Camp Fire Girls; the Young Men's Christian Association, not exceeding 40 acres for property that is located outside the limit of any incorporated city or village and not exceeding 10 acres for property that is located inside the limit of any incorporated city or village; the Young Women's Christian Association, not exceeding 40 acres for property that is located outside the limit of any incorporated city or village and not exceeding 10 acres for property that is located inside the limit of any incorporated city or village; or any person as trustee for them of property used for the purposes of those organizations, provided no pecuniary profit results to any individual owner or member. * Not to exceed 10 acres in incorporated city or village.  (b) Real property not exceeding 40 acres and the personal property located thereon owned by units, which are not organized in this state of the organizations listed in. No such unit, which is not organized in this state, may claim an exemption for more than a total of 80 rods of shoreline on lakes, rivers, and streams. * Not to exceed 40 acres outside incorporated city or village.	*	All
Youth Hockey Association, Nonprofit	70.11(32)	Land not exceeding 10 acres, the buildings on that land and personal property if the land, buildings and personal property are owned by, and used exclusively for the purposes of, a nonprofit youth hockey association that owns its skating facilities, except that the exemption under this subsection does not apply to the property of a nonprofit youth hockey association if any of its property was funded in whole or in part by industrial revenue bonds. Leasing all or a portion of the property does not render that property taxable if all of the leasehold income is used for maintenance of the leased property and if the lessee would be exempt from taxation under s. 70.11 if it owned the property.	All	All

# CHAPTER 23 CABLE TV VALUATION

#### INTRODUCTION

Cable television (also called CATV or community antenna television) began broadcasting in 1948. It was developed to reach communities unable to receive television signals due to terrain or distance from TV stations. Cable systems located their antennas on hills, mountains, or other areas that provided good reception. This enabled them to pick up television signals and distribute them by cable to subscribers for a fee.

Originally, most cable systems offered 10 or fewer channels. However, the development of satellite communications broadly expanded the number and types of programs available. Cable stations could send their signal to the communications satellites that would reflect the signal back to the cable systems. The cable systems process the signal and transmit it through the cable to the subscribers. This enabled the development of "superstations," special programming such as ESPN, and premium channels such as HBO and Showtime. The large selection of cable channels made cable television attractive to almost all municipalities.

In 1950, there were only 70 cable systems serving 14,000 subscribers. In 2001, cable has expanded to 9,924 systems with 67 million subscribers. As of October 2001, Wisconsin had 260 cable systems providing service to 1,293,315 basic subscribers according to the National Cable & Telecommunications Association (NCTA). Today, most cable systems offer at least 54 channels. Some systems use dual cables to offer 72 or more channels. In addition to off-air and satellite programs, most cable systems provide access channels for public and institutional use.

The cable television industry's growth was restricted during the 1960's and early 1970's due to strict regulation by the Federal Communications Commission (FCC). These restrictive policies were developed in response to concerns from local television channels. The broadcasting of distant channels by cable systems competed with local channels. The industry's development was frozen until 1972, when FCC deregulation modified the restriction of broadcasting distant signals. The Cable Act of 1984 deregulated the industry and spurred investment in cable plant and programming. In addition, delivery of broadcasting via satellite continued to expand. Deregulation resulted in rapid growth, expansion and investment in the cable services industry.

The Cable Act of 1996 is a comprehensive rewrite of the federal communications law. This Act represents the first extensive rewrite of the law since 1934. Sweeping changes in the law opened up competition for the first time in local telephone markets. Some cable service providers began offering wire-line and wireless telephone and data services in addition to their television services.

Since 1996, the cable industry has invested \$55 billion to upgrade its infrastructure. Cable services have been expanded to include interactive and high definition digital services, advanced broadband services including high-speed Internet access, digital video, interactive television and competitive local telephone services. This industry continues to expand by providing high quality innovative programming. This Act encouraged competition by allowing telecommunications firms to provide cable services.

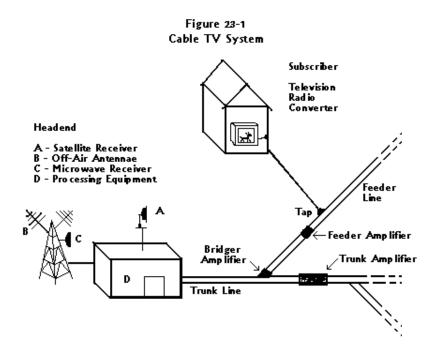
The Department of Revenue is responsible for the assessment and taxation of telecommunication providers. Please see Chapter 10 for detailed information. Personal property may be assessed at the local level or by the Department of Revenue. Please see page 10-31 for guidelines for classifying personal property of companies performing multiple activities. Examples include separate and distinct cable television activity (non-telecommunications) at a locally assessed telephone company.

#### DEFINITION

Cable television is an antenna system linked to individual subscribers by cable. The cable antenna receives broadcast, microwave, and satellite signals, processes the signals, and distributes the signals through the cable to subscribers. Amplifiers placed throughout the cable boost the signal and allow it to be transmitted over the length of the cable system. The main difference between cable TV and regular broadcast television is that cable TV sends the signals through a cable rather than through the air. Each cable TV system consists of a headend, distribution system, and subscriber connection. Cable firms typically own the land on which they locate the

23-1 Revised 12/03

headend. However, they do not own the land on which they install the distribution system. Cable firms use utility rights of way on which to install the cable. If existing utility lines are strung on overhead poles, the cable distribution line will follow. If the utility lines are underground, the cable lines must also go underground. The following sections explain the cable television distribution system. Figure 23-1 provides an aid to understanding the system.



#### Headend

Each cable TV system has a headend. This is an electronic control center that receives and processes the signal and then feeds it into the distribution system. The location of the headend is carefully chosen to assure good signal reception. Hilltops, mountains, and the tops of tall buildings are all good locations. At the headend, there is a 100 to 500 foot tower with an antenna mounted on it for each broadcast signal it receives. There are also one or more satellite dishes to receive signals sent through satellite communications. The signal passes through a processing amplifier that separates the sound and picture. It adjusts the sound and picture to provide the highest quality and prevent interference with adjacent channels. The amplifier reassembles the picture and sound and transmits the signal through the distribution system.

# **Distribution System**

The cable industry has invested significant resources to upgrade its distribution systems to fiber optic cables. Fiber optic cables increase channel capacity, decrease the need for amplifiers, provide better picture quality, and reduce power outages. Prior to the Cable Act of 1996, most cable systems did not use fiber optics since these cables are significantly more expensive than coaxial cable.

The distribution system carries signals from the headend to the subscribers' homes. The first distribution systems used coaxial cable from .25 to 1.0 inch in diameter. These cables consisted of layers with an inner conductor of copper or copper-clad aluminum surrounded by an insulator such as foam or polyethylene enclosed with a layer of aluminum and then encased in plastic sheathing.

The major arteries of the distribution system are the trunk lines. The trunk lines carry signals from the headend to the far end of the cable system. The cable used for trunk lines is .5 to 1.0 inches in diameter. The trunk is the longest cable run (up to 10 miles).

Revised 12/03

Feeder lines, which carry signals to homes, connect like branches off the trunk line and are .41 to .5 inches in diameter. Each feeder line connects to the trunk line by a Bridger amplifier. The Bridger amplifier draws signal power from the trunk line for distribution. It also protects the trunk line from electronic disturbances in the feeder lines.

Both the trunk line and feeder lines have electronic amplifiers installed along the lines. This is necessary because the signal carried by coaxial cable weakens as it passes through the cable. Weakening of the signal, or attenuation, causes a snowy picture on the TV screen. Installing amplifiers along the system boosts the signal to remedy this problem. Trunk amplifiers are located about every 1,800 feet along the trunk line (about 3 per mile). Feeder cable amplifiers, or line extenders, are located as necessary. It is also necessary to locate power supplies every 3-4 miles along the cable system to power the amplifiers. One power supply provides power for 60 amplifiers.

# **Subscriber Connection**

After installing cable lines, the main distribution cable passes by all homes. As people decide to subscribe, the feeder line connects to the subscriber's home by a subscriber drop. A subscriber drop is drop cable (typically .25 inches in diameter) that runs from the feeder line to the subscriber's home. The drop cable runs from a room wall connector to the subscriber's TV antenna terminals by a matching transformer.

When cable was first available, many television sets are unable to receive all of the channels that the cable signal carries. These sets required a converter to convert the signal on the cable to one standard VHF channel. The television set remains tuned to this channel, and the converter tuner serves as a channel selector for the television.

The assessor must be aware of who owns the subscriber drops and converters. In most cases, the cable TV firm owns the drops and converters and is subject to assessment for them. In some cases, the subscriber owns the drops and converters. The assessor cannot assess these drops and converters to the cable TV firm. The assessor can assess the drop to the subscriber to the extent that it adds value to the real estate. The converter is exempt as household furnishings under s. 70.111(1), Stats.

#### SIGNAL CARRIAGE

# **Broadcast Signals**

The FCC requires cable TV systems to carry certain television broadcast signals if the stations request it. In general, cable TV must carry all television stations, which broadcast in the area served by the cable system. This includes noncommercial educational television. In addition, cable systems will also receive microwave and satellite signals as well as non-broadcast signals. Wisconsin Statutes Section 70.111(25) exempts Digital Broadcasting Equipment owned and used by radio and television stations and cable television systems defined in Section 66.0419(2)(d).

# Non-broadcast Signals

A non-broadcast channel is any channel, which is not a licensed over-the-air broadcast station. Two types of cable channels fall into this category. They are origination and access channels. Origination channels are channels on which the cable operator provides the programming. Access channels are open to individuals or groups within the community who provide the programming. Both origination and access channels typically provide community-oriented programming such as local news, local sports, public announcements, and government meetings. Origination programming may also include specialized programming purchased by the cable operator.

#### **Microwave**

Microwave carries TV channels in situations where coaxial cable is not economically feasible or physically possible. It is useful when the terrain between the headend and the point of distribution is hilly or includes bodies of water. Microwave is especially useful for spanning long distances to bring signals from distant markets.

The three most useful applications of microwave by cable systems are Cable Television Relay Service,

Multi-Point Distribution Service, and microwave via satellite.

# **Cable Television Relay Service (CARS)**

Cable Television Relay Services are privately owned microwave systems used in connection with cable TV systems. The acronym CARS refers to Community Antenna Relay Service, which was the former name of this service.

There are two types of CARS microwave transmission - long haul and local distribution service. Long haul systems transmit a few channels over a long distance (generally 100 miles or more). Local distribution service transmits many channels to a number of receiving sites within 30 to 40 miles.

Microwave systems carry television channels may use either frequency modulation (FM) or amplitude modulation (AM). FM is better for long haul applications because it allows the repeating of the signal without significant noise degradation. FM uses the frequency spectrum inefficiently and therefore, it can carry only one channel per transmitter-receiver. Long haul applications locate a transmitter near the source station and radiates the signal toward the distant receiver. Microwave transmissions over great distances require repeaters every 25 to 35 miles to relay the signal to the headend.

#### **Local Distribution Service**

Local Distribution Service (LDS) is a method of inter-connecting cable systems when a large municipality requires more than one headend. It allows several contiguous cable systems in neighboring communities to share local programming. It also provides for transmitting several TV channels from one headend to locations 15 to 40 miles away. LDS uses AM systems because AM systems can carry as many as 80 channels at one time. An AM system consists of a transmitter and transmitting antenna and a receiver and receiving antenna for each community served by the system. AM transmitters are very expensive; however, AM receivers are relatively inexpensive. This makes it cost effective to transmit from one headend site to many receiving sites.

#### **Multi-Point Distribution Service**

Multi-Point Distribution Service (MDS) is a common carrier that transmits private TV programming to selected customer locations. MDS uses a centrally located transmitter to send a signal on higher microwave frequencies than those used by conventional broadcast stations. MDS uses AM to send one channel with a maximum range of 10 to 25 miles, depending on the size of the transmitter.

The transmitter site includes a transmitter, antenna, and transmission lines. It frequently includes an earth station to allow access to satellite programming. The receiving site includes a receiver, antenna, converter, and transmission lines. A typical application is a centrally located transmitter that sends a pay service, such as HBO, to high-density buildings such as hotels and apartment buildings.

# **Satellite**

Satellite communication basically the same as microwave transmission, except the repeater is in the sky. A TV signal, such as ESPN, HBO, or "superstations," is sent to a satellite. The satellite reflects the signal back to the cable system. The cable system requires an earth station to receive and process the satellite signal. An earth station consists of a satellite receiver dish, a low noise amplifier, and a video receiver. The satellite dish receives the signals and passes them through the low noise amplifier to the video receiver. Fiber optic cable carries the output from the video receiver to a modulator that generates a standard VHF signal. The headend combines the satellite signals with other TV signals and puts them on the coaxial cable for distribution.

The cable systems pay a fee for each of the signals that it receives from the satellite. The development of satellite communication created the technology necessary to generate a large number of cable channels. The large number of cable channels fueled the demand for cable television that led to the rapid growth of cable systems.

#### REGULATION

The Federal Communications Commission (FCC) has limited regulatory authority over cable television. The purpose of the FCC is to preserve local broadcast service and promote equitable distribution of broadcast services.

Before a cable television system can operate in a municipality, it must obtain a franchise from the municipality. A franchise is a license that contractually states the rules governing the operating of the cable television system.

The Telecommunications Act of 1996 removed the barriers for providing cable and telecommunication services. The 1984 Cable Act deregulated cable television leaving only a few regulations governing the granting or operating of a franchise. It is beyond the scope of this section to discuss the franchise process.

#### DATA COLLECTION AND REVIEW

To assess a cable TV system properly, the assessor needs to gather information on the assets involved in operating the cable TV system. Chapter 15 details Data Collection and Review procedures for all types of personal property. The assessor should refer to this chapter for guidance. In addition, the Department of Revenue has developed a form for the cable TV firm to report its personal property. The form can be found at the following address: <a href="http://www.dor.state.wi.us/forms/govtvc/pa-016.pdf">http://www.dor.state.wi.us/forms/govtvc/pa-016.pdf</a> or in Chapter 17.

When interviewing the owner or agent of the cable TV firm, the assessor should ask specific questions about the cable TV system. The following are examples of questions the assessor should ask. How long has the company been operating? What is the number of potential subscribers? How many subscribers does the cable system have? What type of equipment does the system use? What are the system boundaries? How many miles of cable are there? Where is the headend located? Is there more than one headend? Is the cable overhead or underground? Where are the taps, couplers, splitters, amplifiers, and power supplies located? In addition, the assessor should be aware that rapid technological advances may cause accelerated obsolescence. The assessor should allow the cable TV firm to prove any rapid obsolescence and how it affects the value of the cable equipment.

#### CABLE TELEVISION VALUATION

The assessor may use two methods in valuing cable television. One method is to develop separate values for the real and personal property. This is the same approach used to value other commercial property. The second method is to value the cable television system as an entity (called unit valuation) using the market and income approaches. Then split that value between the real property, personal property, and non-assessable assets. This section will explain the two methods and detail the problems of unit valuation.

#### REAL ESTATE

The assessor may value the real estate of the cable TV system by the market, cost, or income approaches to value. The approach to use depends upon the information available.

The assessor should value the land in the same manner as other land and should reflect the market value of other land in the area.

Typically, the buildings of a cable system will be similar to other commercial buildings. Part of the building will consist of typical office area. The cable system also requires an area for the electronic equipment. This will usually be a large warehouse type area.

The cable system real estate may have some unusual features. This may include unusual power supplies for the electronic equipment and additional storage buildings for vehicles and cable equipment. In addition, there may be additional costs for laying the cable and installing concrete supports for towers and antennas.

The assessor may apply the cost approach by using a cost manual or recent actual construction costs. When using the actual costs for new systems, include all productive and necessary costs incurred to make the cable system operational. The following are examples of some of these costs.

- 1. Interest on construction loans or other interest in building the system. All interest expense directly related to constructing the project should be capitalized and included in the cost.
- 2. Project development costs.
- 3. Management and insurance costs incurred during construction.
- 4. Legal fees and taxes.
- 5. Leasing costs, promotion, and publicity.
- 6. Sales staffs' salaries and commissions.
- 7. Costs associated with installing the distribution system. This includes labor, tree trimming, pole rearrangement and trenching incurred while installing the distribution system. The assessor should make sure that these costs are capitalized and included with the distribution system.

The procedures for applying the market and income approach are the same as for other commercial property. The assessor should refer to Chapter 9 - Commercial Valuation for more information on applying these two approaches. The assessor should remember that there might be special items associated with cable television. These include special wiring, installing cable, and foundations for towers and antennas. These items may make it difficult to find comparable sales and rentals.

#### PERSONAL PROPERTY

The assessor may value the personal property by either the cost or market approach. The cost approach to value involves the use of Composite Conversion Factors. Chapter 16 contains a detailed explanation of Composite Conversion Factors. This approach multiplies the original cost of the equipment by the proper factor for the type of equipment and year of acquisition. Cable television equipment may experience obsolescence due to technological advances, which may cause a rapid decline in the equipment's value.

The Department recommends the following guidelines for economic lives that the assessor may use for various equipment. Due to changes in cable technology, the assessor may discover that other economic lives may be appropriate. The assessor should realize that if equipment is there and useful to the operation, it has some value.

#### Recommended Economic Life

5-Year Life - Subscriber Converters

**8-Year Life** - Service and Test Equipment - oscilloscopes, meters, analyzers, and cable testing equipment. Mobile and Remote Location Equipment - cameras and equipment for processing and transmitting the signal to the headend and located at a remote location or in a mobile van, antennas, and earth station antenna.

**10-Year Life** - Studio Program Origination Equipment - cameras and equipment used to process the signal located at a fixed or permanent site such as the headend. Distribution System - coaxial cable and cable connecting hardware, amplifiers, subscriber drops, and taps. Headend Electronic Equipment - preamplifiers, modulators, demodulators, and other equipment used to process the signal for transmission through the distribution system.

12-Year Life - Metallic cable.

17-Year Life - Fiber optic cables and poles.

25-Year Life - Towers.

The assessor may also use the market approach to value cable television personal property. This approach involves searching the market to determine the resale value of equipment. The market approach may be less reliable since most sales involve trade-ins, obsolete, or surplus equipment. Frequently, cable systems keep older equipment as back up for emergencies. This equipment still has value and the assessor must include it in the assessment.

#### UNIT VALUATION

When the cable industry values a cable system for sale or other purposes, it values the system as a whole, or unit. The industry bases the unit valuation on the income or market approaches. The assessor may use either of these approaches provided there is adequate information. The problem with unit valuation is splitting that value between real property and personal property. The assessor must develop a separate value for the real or personal property. The assessor then subtracts this value from the unit value to yield a value for the other type of property. For example, assume that the assessor determines the unit value to be \$2,500,000. If the value of the land and buildings is \$500,000, then the value of the personal property is \$2,000,000.

Another problem that the assessor will encounter with unit valuation is that not all personal property is assessable. Intangibles such as the value of the franchise are exempt. Motor vehicles are exempt because of a special tax. The assessor must account for these exempt assets as an expense in the income approach or as a deduction from the unit valuation. This ensures that the assessor does not assess exempt property.

The assessor must also be sure to assess only those assets located in the municipality. If the headend is in another municipality, the assessor may only assess the distribution system that is in the municipality. Another problem concerns the Multiple System Operator (MSO). An MSO operates more than one cable system. The assessor must carefully analyze the income and expense statement to eliminate information applying to other municipalities.

For example, assume that the headend is outside the municipality and only the distribution system is assessable. By developing a unit value, the assessor values both the headend and the distribution system. The assessor must determine a separate value for the distribution system. The assessor can do this in several ways.

One way is to develop a total value for the cable system. Then determine the value of everything outside the assessor's jurisdiction and subtract it from the value of the system. Assume that the total value of the cable system is \$1,500,000. The assessor determines that the value of the part of the system outside the municipality is \$1,000,000. Then the value of that part of the distribution system located in the municipality is \$500,000. In addition, the assessor must make sure to eliminate the value of all intangible and other exempt assets from the value of the system.

Another method is to value that part of the distribution system located in the municipality by the cost approach. This involves determining the year of acquisition and acquisition cost of that part of the distribution system. The assessor multiplies the acquisition cost times the proper Composite Conversion Factor to yield the value of the distribution system.

# THE INCOME APPROACH TO VALUE

The income approach values cable television systems the same way as other commercial property. Chapter 9 discusses the principles of the income approach. This section applies these principles to cable television. The first step is to develop the gross income for the property.

On March 14, 2002, the FCC issued a declaratory ruling and notice of proposed rulemaking stating cable modem service (Internet access over a cable system) should be classified as an interstate information service and is subject to FCC jurisdiction. This ruling impacts the franchise fees municipalities can collect from cable operators since revenues from cable modem service are not to be used in computing franchise fees from cable operators. Municipalities receiving franchise fees on cable modem services will lose revenues as a result of this ruling.

Next, the assessor determines the operating expenses and deducts them from the gross income to give the net income. Then the assessor develops a capitalization rate and applies it to the net income to yield a value for the property.

The income approach may not be applicable during the first few years of the cable system due to the large start-up costs connected with constructing the system. In addition, the cable system cannot add subscribers until the cable reaches them. It may take several years for the cable to reach the entire municipality. Operating expenses amount to 50 percent of gross revenue for mature systems. Maturity may occur any time from the third to fifth year of operation at which time the income approach may be appropriate.

The assessor may use any of several techniques to develop an income approach to value. One commonly used technique is to develop a Discounted Cash Flow for the length of the franchise period, typically 15 years. The difficulty with this technique is to make an accurate estimate of income and expenses for 15 years. This technique is not demonstrated here because of space requirements.

#### **GROSS INCOME**

The first step is to determine the gross income for the property. This is the amount received for the basic cable service, any premium channels (e.g., HBO, Showtime), and any additional or miscellaneous income. Additional income includes installation charges and sale or rental of converters. The assessor should also be aware of any potential rate increases, expense increases, and increases in the number of subscribers. The assessor should review the income approach every two to three years to ensure that it reflects current conditions.

Assume that a community has 10,000 basic subscribers at \$30 per month, 5,000 premium subscribers at \$8 per month, and miscellaneous income of \$25,000 per month.

```
10,000 @ $30/Month X 12 Months = $3,600,000

5,000 @ $8/Month X 12 Months = 480,000

25,000/Month X 12 Months = 300,000

GROSS INCOME $4,380,000
```

# **Operating Expenses**

The next step is to determine the operating expenses. This can be done by analyzing the income and expense statement for the cable system to determine the proper expenses. Assume that the cable television system has submitted the following report.

Salaries and Wages	\$ 525,000
Repairs and Maintenance	150,000
Advertising	75,000
Origination and Programming Fees	800,000
Insurance	50,000
Office Expenses	130,000
Taxes	75,000
Mortgage Payments	400,000
NET OPERATING EXPENSES	\$2,205,000

Taxes are not a legitimate deduction, whether they are property or income taxes. The property tax will become a part of the capitalization rate. The income taxes are not a result of the value of the real and personal property. Mortgage payments are not a legitimate deduction either. Therefore, a reconstructed expense statement would show the following:

Salaries and Wages	\$ 525,000
Repairs and Maintenance	150,000
Advertising	75,000
Origination and Programming Fees	800,000
Insurance	50,000
Office Expenses	130,000
NET OPÊRATING EXPENSES	\$1,730,000

The Net Operating Income is the Gross Income minus the Net Operating Expenses.

```
4,380,000 - 1,730,000 = 2,650,000
```

#### **CAPITALIZATION RATE**

The final step is to calculate the capitalization rate and apply it to the net operating income. There are several methods of calculating the capitalization rate. One of the simplest is by the use of sales. The assessor divides the net operating income of the sales property by its sales price to give a capitalization rate. For example, a property that sells for \$3,000,000 has an annual income of \$450,000. The capitalization rate is \$450,000 divided by \$3,000,000, which equals .15, or 15%. The larger the number of sales, the higher the confidence in the rate. Because, the assessor rarely has several sales of cable television systems available for analysis, other assessors should be contacted for comparable sales or use other properties that provide a similar type of investment.

The assessor may also develop the capitalization rate by the band of investment method. In this method, the assessor determines the rate of return investors require on their equity (cash outlay). This is the equity rate. The assessor must also contact lenders to obtain current interest rates and the percentage down payment required of the investor. The next step is to multiply the equity rate times the percent of equity and the interest rate times the percent of value loaned. The sum of these products is the discount rate. The assessor can estimate the debt to equity ratio by studying financial reports of cable systems or by contacting the FCC.

#### Example:

Equity rate 15% Mortgage Rate 11% Down payment (or Equity) required 25%

Amount of Equity .25 x 15% = .0375 Amount of Mortgage .75 x 11% = .0825Discount Rate .12 or 12%

The assessor must also add the effective tax rate for the municipality. This is the tax as a percent of value and is calculated as follows:

Tax rate per \$1,000 of assessed value Times the Level of Assessment  $\frac{x}{90\%}$ Tax rate per \$1,000 of full value \$25.00
Divide by 1,000  $\frac{\div 1,000}{0.025}$ Tax rate per \$1.00 of full value .025 or 2.5%

#### CAPITAL INVESTMENT RECAPTURE

Real and personal property have a finite life; at some future time they will have no value. Thus, the investor requires a return of the capital, also called recapture. The assessor must provide for recapture in the capitalization rate. Chapter 9 and numerous appraisal texts discuss recapture in more detail. The simplest way to provide for recapture is the straight-line method. This method assumes the recapture of the asset's value in equal yearly amounts over the projection period. A projection period is the length of time for which the income is forecast and is often the economic life of the asset. In valuing cable television systems, the income projection period is often the length of the franchise period.

Assume that the franchise is for 15 years. The capital recapture rate is 100% divided by 15 years or 6.7% per year.

The capitalization rate is the sum of the discount rate, the effective tax rate, and the capital recapture rate.

Discount rate .120 Effective tax rate .025 Capital recapture rate .067 Capitalization rate .212

The value of the cable system by the income approach is the net operating income divided by the capitalization rate.

2,650,000 divided by .212 = 12,500,000

This is not the value that the assessor may use for the cable television system. The assessor must follow several additional steps before the valuation process is complete.

- 1. Usually, the assessor must make separate assessments for real and personal property. The assessor must derive a value for either the real or personal property. Then subtract it from the total value to yield the value of the other part.
- 2. The value of the cable system is more than the value of the real estate and personal property. The total value of the system includes the value of intangible assets, such as the franchise, and non-assessable assets, such as motor vehicles. The assessor must not include the value of these assets in the assessment. Determining the value of these assets is very difficult. One way is to determine the value of the real and personal property (tangible assets). Then subtract that value from the total value of the enterprise to yield the value of the intangible assets. However, if the assessor has to determine the value of the tangible assets, there is no need to calculate the value of the intangible assets. In addition, certain tangible assets, such as motor vehicles, are exempt. The assessor must subtract the value of any motor vehicles from the value of taxable real and personal property. Although the motor vehicles are exempt, the electronic equipment located in mobile vans is assessable as personal property.
- 3. To properly apply this approach all property of the system must lie within the physical boundaries of the municipality. For example, assume that the headend is outside of the municipal boundaries. The assessor can value the system in either of two ways. One method is to deduct the amount of income applicable to the headend form the Gross Operating Income. The other method is to determine the value of the headend. Then deduct this value from the total value of the cable system. The assessor will find it very difficult to use either of these methods. Therefore, this approach may not be applicable unless all property of the system lies within the municipality.

Continuing with the income approach, assume that the assessor develops the following information. The market approach indicates that the value of the land and improvements is \$300,000. The value of intangible assets (franchise) is \$1,500,000. The cost approach indicates that the value of nontaxable assets (motor vehicles) is \$150,000. The assessor can determine the value of the taxable personal property as follows:

Value of the Cable System \$5,777,500 (Via the income approach)

Less: Intangible Assets \$1,500,000

Real Property 300,000

Nontaxable Personal Property 150,000

Value of Taxable Personal Property \$\frac{1,950,000}{\$3,827,500}\$

#### **DIRECT SALES COMPARISON APPROACH**

Wisconsin courts regard the Direct Sales Comparison Approach as the preferred way to estimate market value. According to section 70.32, Wisconsin Statutes, the assessor, in determining the market value of a property, "shall consider recent arm's-length sales of the property to be assessed if according to professionally acceptable appraisal practices those sales conform to recent arm's length sales of reasonably comparable property; and all factors that, according to professionally acceptable appraisal practices, affect the value of the property to be assessed." The difficulty in valuing cable systems is finding sales that are truly comparable. The actual selling price of a cable system depends on several factors.

- 1. **Potential for expansion.** The greater the potential for expansion, the higher the price per subscriber. When purchasing a cable system, investors look not only at the present subscriber base but also at the potential for attracting new subscribers. The system that has the greater potential for expansion will usually sell for more **per** subscriber.
- 2. **The capacity of the cable system.** The average cable system carries 54 channels. As the number of channels increases, the price will increase. A system with more than 54 channels and equipment for two-way

communication should sell for more.

- 3. **The age and condition of the cable television system.** Older systems will usually sell for less than newer systems. This is especially true if the purchaser will have to make a large investment to replace deteriorated or obsolete equipment. A system that requires replacement of the coaxial cable in the distribution system will sell for less. A system with top quality, state-of-the-art new equipment will command a higher price.
- 4. **The number of years remaining for the franchise** Assume that the cable system franchise is approaching its expiration date. The purchaser may have the added expense of negotiating a franchise extension or a new franchise. This may be a problem if the municipality seeks dramatic changes that will require additional investment by the purchaser.

These are some of the elements involved in determining the sales price of the cable television system. Compare the following two systems. One system carries 12 channels, is 17 years old, serves 90% of its market, needs to replace 75% of its capital assets, and has 2 years remaining on its franchise. The other system is 3 years old, serves 40% of its market, offers 72 channels has two-way communication, and has 13 years remaining on its franchise. It's obvious that there will be a wide difference between the selling prices of the two systems. The first system has many negative factors. It will sell for much less than the second system.

The assessor must also be sure that the sale includes only the cable television system. Sometimes the enterprise will include other businesses. These include cable construction firms, sales or manufacture of cable equipment, or ownership of other media such as television stations. Sometimes the enterprise will include several franchises that are awarded and in various states of construction.

The assessor must also try to find those sales that are most comparable to the subject. The following are some items that the assessor should consider:

Does the sale have the same penetration, or percent of the market, as the subject?

Is the sale property the same age as the subject?

Does the sale offer the same services, or number of channels, as the subject?

Is the sale's market the same size and character as the subject?

Does the sale have the same distribution system as the subject? Are they above ground or below ground?

Does the sale charge rates similar to the subject?

Does the sale have the same remaining life for its franchise as the subject?

The assessor should analyze these factors when comparing the sales to the subject. Sales that are similar to the subject provide a reliable estimate of market value. The more similar the sale, the more reliable the estimate.

# Example:

The subject property is 5 years old with 10 years remaining on its franchise. It has 4,000 subscribers, or 25% of the potential market. The system offers 34 channels, 3 of which are pay channels. It uses an underground distribution system. The system charges \$14 per month for basic cable service and \$12 per month for each pay channel.

#### Sale No. 1:

This cable system is 6 years old with 9 years remaining on its franchise. It has 5,000 basic subscribers, or 30% of the potential market. The system offers 30 channels, 1 of which is a pay channel. It also has an underground system. The system charges \$12 per month for basic cable services and \$12 per month for the pay channel. The system sold for \$10,000,000, or \$2,000 per basic subscriber.

#### Sale No. 2:

This cable system is 4 years old with 11 years remaining on the franchise. It has 3,500 basic subscribers, or 20% of the potential market. The system offers 34 channels, 3 of which are pay channels. It also has an underground distribution system. The system charges \$15 per month for basic cable service and \$12 per month for the pay channels. The system sold for \$7,700,000, or \$2,200 per basic subscriber.

In comparison to Sale Number 1, the subject is newer, carries more channels, and charges slightly more per month than the sale. However, the sale has more subscribers. In comparison to Sale Number 2, the subject has more subscribers than the sale. However, the sale property is newer and charges a higher fee. Both carry the same number of channels.

In analyzing the data, the assessor may reason that all of the properties are rather similar. The subject is better in some areas and poorer in others. The sales provide a narrow range of values (\$2,000 - \$2,200 per subscriber). Therefore, the value of the subject is \$2,100 per subscriber or \$8,400,000 (4,000 subscribers times \$2,100).

In using this approach, the assessor must make sure that the comparables are truly comparable. For example, how would the assessor make adjustments for the following situations? The subject has 36 channels and the sale has 72 channels. The subject has 25% of its potential market and the sale has 75%. The subject has a 3-year-old distribution system and the sale has a 20-year-old distribution system. It is extremely difficult for the assessor to make adjustments for wide differences in property characteristics. It is similar to the valuation of residential property. An assessor should not use properties that sell for \$150,000 as comparables for a \$50,000 home.

When using the direct sales comparison approach, the assessor encounters the same problems as in using the income approach. The assessor must still develop separate values for real and personal property. The assessor must be sure not to value intangible property (the franchise) or property that is not assessable (motor vehicles). The assessor must also be sure that all cable system property is within the physical boundaries of the municipality.

Assume that the direct sales comparison approach indicates a value of \$8,000,000 for the cable system. The value of the intangibles is \$2,000,000. The assessor has used the cost approach to determine the value of the personal property. The value of the taxable personal property is \$5,500,000 and the value of the nontaxable personal property is \$200,000. The assessor can calculate the value of the real estate as follows:

Value of the Cable System
(by the direct Sales comparison approach)
Less: Intangible Assets
Taxable Personal Property
Nontaxable Personal Property
Value of the Real Estate
\$8,000,000
\$2,000,000
\$5,500,000
200,000\$7,700,000
\$300,000

The assessor must still split the value of the real estate between the land and the improvements. Through sales analysis, the assessor has found that land in the area of the cable system is selling for \$20,000 per acre. The cable system has 3 acres, which are worth \$60,000. Therefore, the improvements are worth \$240,000 (\$300,000 - \$60,000).

#### **SUMMARY**

There are several methods available to the assessor to value a cable television system. These are unit valuation and the separate valuation of real and personal property. The assessor must be aware of the special problems encountered when using unit valuation. For example, the assessor must deduct the intangible assets (franchise) and non-assessable assets (motor vehicles). In addition, the assessor must place separate assessments on the real and personal property. This requires the assessor to develop separate values for the non-assessable assets of the unit value. Then subtract these values to arrive at the value of the assessable assets. This is a difficult and complex process.

The assessor may also value the cable system by deriving independent values for the real and personal property. The real property can be valued by any of the three approaches to value: cost, income, or sales comparison. The assessor can use the cost or comparable sales to value personal property. The method used by the assessor to value the cable system will depend on the available information. The goal is to develop a market value that is both accurate and defensible.

#### Sources

National Cable & Telecommunications Association, Website is www.ncta.com.

Anita Gallucci, "Legal Note: FCC Classifies Cable Modem Service as "Information Service," *The Municipality*. May 5, 2002.

Roger Bullis and Joel Mahvic, "Local Governments Should Regulate Cable TV," *The Municipality*. *February 1982*.

Cable Television Information Center. Technology of Cable Television. Arlington, VA, 1973.

California State Board of Equalization. The Appraisal of Cable Television. Sacramento, California, 1977.

Robert M. Clatanoff. Ad Valorem Assessment of Telecommunication Property: A Review of Issues, Practice, and Literature. International Association of Assessing Officers, Chicago, Illinois, 1981.

State of Colorado. Cable Television Systems Valuation Manual. Denver, Colorado, 1982.

Donaldson, Lufkin & Jenrette. Cable Television 1981. New York, New York, 1981.

Gerald E. Ernst, "Appraising Cable TV Systems," A paper presented at the 48th International Conference of IAAO, Kansas City, Missouri, October, 1982.

Federal Communications Commission. Cable Television. Washington, D.C., 1982.

GTE Lenkurt, Inc. "CATV Update," and "Taking it to the People" *Telephony*, San Carlos, California, May 19 and June 2, 1980.

Robert C. Gray. "The Cable Accountant and Systems Development Costs," CATV, November, 1973.

Idaho Department of Revenue and Taxation, Boise, Idaho.

Mark Kamlet. "Cable TV: Its Impact on Real Property Valuations," *The Appraisal Journal*. American Institute of Real Estate Appraisers, July, 1968. pp. 426-428.

Jon Paulsen and Larry Sherman, "The Problem of Going Concern Value: The Relationship Between Cost and Income Approach," The Real Estate Appraiser and Analyst, September-October, 1979.

City of Madison, Comptroller's Office, Madison, Wisconsin.

Cynthia Pols. "Cable TV 'Home Rule' Preserved-For Now," The Municipality, February, 1982.

RVS Cablevision Corp., Wauwatosa, Wisconsin.

Rural Electrification Administration *Broadband Communications System Design*, and *Use of Microwave and Satellites in Cable Television Systems*. Washington, D.C. 1980.

TCI, Madison, Wisconsin.

Joseph M. Vick. "Appraising a Cable Television System" *Assessment Digest*. International Association of Assessing Officers, September/October, 1982 pp. 8-11.

Warner-Amex. 30 Questions People Ask About Cable Television. Milwaukee, Wisconsin, 1980.

Arlo Woolery. "Valuation of Community Antenna Television," *International Property Assessment Administration*. International Association of Assessing Officers. Chicago, Illinois, 1971.

#### **GLOSSARY**

**Access Channels-**Channels set aside for programming by groups and individuals within the community. Educational, religious and public access channels are common. The number and kind of access channels are determined by each community's needs.

**Addressable Programming-**Programming directed to specific television sets, so these sets, and no others, can receive the programming.

**Amplifier-**An electronic device, usually solid-state and transistorized, mounted at prescribed distances on the cable to intensify a weak signal.

**Antenna-**A device fixed to a metal tower located on a site that can receive incoming signals.

**Broadband-**A cable system that offers many frequencies for the transmission of both audio and video signals.

Cable-The means used to carry signals to subscribers' homes. It consists of a trunk cable and a distribution cable.

**Cable Antenna Television (CATV)-**A system including antennas, coaxial cables or other electrical conductors, and other electronic equipment. It receives and distributes radio and/or television signals, directly or indirectly, off the air, to subscribers for a fee.

**Cablecasting-**All television programming originating on a cable system.

**Cable Consortium-**A group of communities that agree to form one entity to seek a mutually beneficial cable arrangement for all.

**Cable Franchise**-The right given by a city, village or township to a company to install television cables along public rights-of-way to offer information, entertainment and other services to subscribers.

**Cable Mile-A** linear mile of cable as measured on the street or easement.

**Cable Television-**The technology of distributing television signals to homes, businesses and institutions by wire (cable) instead of through the air.

**Channel Capacity**-The number of TV stations that a CATV system is capable of receiving and distributing to subscribers.

**Channel Utilization-**Or channels in use. The total numbers of channels within a system's channel capacity that receive and distribute standard broadcast, microwave and satellite signals. This includes channels used to distribute local programming of events, news, etc.

**Coaxial Cable-**Copper or copper-sheeted aluminum wire surrounded by insulation, used by cable systems to transmit signals.

**Connect Drops (Also referred to as Housedrops)** The portion of a CATV distribution cable from the cable tap to a subscriber's house plus the portion within the subscriber's home.

**Converter-**A small electronic device placed in a subscriber's home, which permits the television receiver to accept additional cable channels. It also serves as a remote channel selector during the operation of the television receiver.

**Direct Broadcast Satellite (DBS)**-A small satellite dish providing one-way multi-channel digital video and audio service to residential customers.

**Distant Signals**-Broadcast signals that originate at a point too far away to be received by an ordinary antenna.

**Distribution System-**The equipment needed to carry signals from the headend to the subscriber. This includes amplifiers, trunk and feeder cable, subscriber taps, drop cable and assorted equipment.

**Drops**-These are the cable connections between the subscriber TV set and the tap on the cable for the CATV system.

**Dual Trunk-**The use of two cables instead of one to transmit twice the usual number of cable signals.

**Earth Station-**Facilities that use antennas and other equipment to transmit, receive and process communications beamed to each by satellite.

**Educational Access Channel-**Refers to a channel on which educational institutions are the only designated programmers.

**FCC**-Federal Communication Commission-The governmental agency regulating both public and private uses of communication technology.

**Fiber Optic-** thin, transparent fibers that can transmit data, voice, and images by the passage of light. In telecommunications, fiber optic technology has virtually replaced copper wire.

**Forced Conversion-**An involuntary conversion of all or a portion of a CATV distribution system from overhead to underground. Usually passage of local ordinances brings about forced conversions.

**Franchise-**A license to operate a cable television system that contractually states the rules governing operation of the cable system.

**Franchise Fee-**The amount paid by a cable operator to a community for the right to operate a cable system.

**Fully Dedicated Systems-**A cable system that is ready for use; i.e., all taps are installed on cable for housedrop connections.

Government Access Channel-Any channel where local government institutions are the main designated programmers.

**Hardware-**The actual equipment used to construct a cable system such as headend, antennas, videotape recorders, cameras, etc.

**Headend-**The central electronic control center where off-the-air and satellite signals are received, reprocessed and fed into the cable along with locally produced programs.

**Local Origination-**Programs produced locally by a cable company, usually on topics of interest to the viewers in that area. For example, a live broadcast of a program at State Fair would be a "local origination" broadcast.

Main Distribution Cable-A cable branching off the trunk line and passing the homes of actual and potential subscribers.

**Megahertz-**A unit used in cable technology to measure the capacity of coaxial cable to carry television signals.

**Microwave**-Point to point broadcast transmission of signals. Some systems receive signals at a distant antenna location and connect via microwave to the system headend.

**One-way Transmission-**Signal goes one way only. Examples of one-way transmission are cable television, radio or paging equipment.

**Origination Equipment-**The cameras, lights, video recorders, projectors, scanning devices, etc., that a CATV system uses to telecast local programming, such as time-weather, news and local events to subscribers.

**Pay-Per-View-**The ability to purchase cable programs on one or more channels on an individual basis. Subscribers viewing pay-per-view programs pay for the cost of the specific programs watched.

**Pay TV-**Special TV programming, (e.g., HBO, Showtime), without commercial advertising and for which an extra monthly fee is charged in addition to the standard programming fees.

**Penetration**-The percentage of cable subscriber homes within a community.

**Plant-**The total number of miles of cable (underground or aerial) in a CATV system.

**Pole Re-arrangements-**The process of spacing utility lines and CATV cable on a pole in a sequence regulated by the Public Utilities Commission. This re-arrangement often involves adding crossarms or replacing the pole.

**Pole Rental-**A fee paid to a utility company for the right to use its pole.

**Premium Channel-**Also known as "pay channel". Optional channel for which an additional monthly subscription fee allows unlimited viewing of programs featured each month on that channel.

**Program Origination Equipment-**A class of assets which may include, but is not limited to, cameras, film chains, video tape recorders, lighting, and remote location equipment; it excludes vehicles.

**Public Access**-The channel space available to individuals or community-based groups to enable them to develop and cablecast programming of their own.

**Receiver Terminal-**These terminals are part of microwave systems for transmitting television signals great distances.

**Service and Test Equipment-**A class of machines including, but not limited to, oscilloscopes, field strength meters, spectrum analyzers, and cable testing equipment.

**Spur Repeater-**Units that branch off the main "trunk line" of a microwave system. If trunk repeaters are located so that signals are beamed from east to west, the spur repeaters might branch off and run north to south.

**Subscriber Drop-**A thin coaxial cable which connects the subscriber's home television with the cable distribution system.

**Superstations**-Independent broadcast stations whose signals are beamed to a satellite and then relayed to cable TV systems across the U.S. and who pay to receive the signals.

**Taps**-The point on a distribution cable at which housedrops are attached.

**Telecommunications Services-**Is the two-way transmission of voice, video, facsimile or data messages, including telegraph messages.

Tier-A level of cable service available to the consumer.

**Transponder-**A portion of a cable satellite that permits a television signal to be received and transmitted back to any number of earth stations.

Trenching Costs-The cost of digging a trench, filling it after placement of cables, and repaving streets as necessary.

**Trunk Line-**The cable running from headend to distribution cable.

**Trunk Repeater-**Units placed every 25 to 35 miles to relay microwave signals to a receiver terminal.

**Two-Way Cable-**A cable installation that has the ability to carry signals in two directions; from the transmission center (headend) to cable subscribers as well as from cable subscribers or other remote locations back to the headend.

# **GLOSSARY OF TERMINOLOGY**

#### **PROPERTY TAX TERMS**

**Ad valorem tax**—In reference to property, a tax based upon the value of the property.

**Apportionment-**A proportional distribution of the levy of a taxing jurisdiction among municipalities based upon the value of the municipalities or parts of municipalities.

Assessed Value-A dollar amount assigned to the taxable property, both real (by parcel) and personal (by owner), by the assessor for the purpose of taxation. Assessed value is estimated as of January 1 and will apply to the taxes levied at the end of that year. Assessed value is called a primary assessment because a levy is applied directly against it to determine the tax due. Accurate assessed values ensure fairness between properties within the taxing jurisdiction. (See Equalized value for fairness between municipalities).

Assessment district—An assessor's jurisdiction; it may or may not be an entire tax district. Any subdivision of territory whether whole or part of a municipality where a separate assessment of taxable property is made. Such districts may be referred to as taxing districts, administrative districts, or special purpose districts. (See s. 70.08, Stats.)

**Assessment District**-Any subdivision of territory whether whole or in part of a municipality in which a separate assessment of taxable property is made. Such districts may be referred to as taxation jurisdictions, administrative districts, special purpose districts. etc. (see s. 70.08 WI Stats.)

Assessment Level-The relationship between the total assessed value and the equalized value of non-manufacturing property minus corrections for the prior year over and under charges within a municipality-town, village, or city. For example if the assessed value of all the property subject to property tax in the municipality is \$2,700,000 and the equalized value in the municipality is \$3,000,000 then the "assessment level" is said to be 90% (\$2,700,000/\$3,000,000 = .90 or 90%).

**Assessment level**—The ratio of the assessed value to the market value of all taxable property within a district (town, village, or city). For example if the assessed value of all the taxable property in Town "A" is \$2,700,000 and the market value of all taxable property in Town "A" is \$3,000,000 then the "assessment level" is said to be 90%.

**Assessment Ratio-**The relationship between the assessed value and the fair market value For example, if the assessment of a parcel which sold for \$150,000 (fair market value) was \$140,000, the assessment ratio is said to be 93% (140,000 divided by 150,000). The difference in the assessment level and the assessment ratio is that the level typically refers to the taxation district; the ratio refers to the individual parcel. The assessment ratio does not apply to agricultural lands, agricultural forest, or undeveloped lands.

**Assessing**—The act of valuing a property for the purpose of establishing a tax base.

**Assessment**—See Assessed value.

**Assessment roll**—The official listing of all properties within a given municipality (Town, Village, City) by ownership, description, and location showing the corresponding assessed values for each.

The completed assessment roll is an official listing which contains owners and legal descriptions of all real estate parcels and items of personal property within a taxation district, acreages of most parcels, the statutory classification and assessed value, according to land and improvements, of general taxable parcels.

**Assessment year**—The period of time during which the assessment of all properties within a given assessment district must be completed; the period between tax lien dates.

G-1 Revised 12/10

**Assessor**—The administrator charged with the assessment of property for ad valorem taxes; the precise duties differ from state to state depending upon state statutes.

**Board of Review**—A quasi-judicial board charged with the responsibility of raising or lowering assessments proven incorrect as well as correcting any errors in the assessment roll.

The Board of Review consists of a clerk and selected municipal officers (other than the assessor) or citizens. It hears all objections to the amount or valuation of property if objections are made in writing and filed with its clerk prior to adjournment of public hearings. The Board examines the assessment roll or rolls and corrects all apparent errors in description or computation, adds all omitted property to the assessment roll and determines whether an assessor's valuation is correct from evidence brought before it. The Board cannot determine exempt or taxable status of property.

**CDU rating**—A composite rating of the overall Condition, Desirability and Usefulness of a structure as developed by the Cole-Layer-Trumble Company and it is used nationally as a simple, direct and uniform method of estimating accrued depreciation.

**Certified Assessment Evaluator** —A professional designation (CAE) conferred by the International Association of Assessing Officers (IAAO) upon qualifying individuals.

**Certified property tax**—An ad valorem property tax where the assessment ratio varies for different property classes. This differs from state to state depending upon state statutes.

**Doomage assessment**—The process of arriving at an assessment from the best information available when the assessor is denied the opportunity to physically inspect a property; making an assessment without actually viewing the property or receiving and/or accepting the taxpayer's declaration of personal property.

**Electronic Computer Exemption Report**— The Electronic Computer Exemption Report was previously known as the Computer Exemption Report. The Computer Exemption Report is an electronically filed report filed by the assessor with the Department of Revenue by May 1<sup>st</sup>. Amended filings can be submitted through September 1<sup>st</sup>. this report provides the value of all exempt computer and peripheral equipment, as its true cash value.

**Equalized Value-**The estimated value of all taxable real and personal property in each taxation district, by class, as of January 1 and certified by DOR on August 15 of each year. The value represents market value (most probable selling price), except for agricultural property, which is based on its use (ability to generate agricultural income) and agricultural forest and undeveloped lands, which are based on 50% of their full value.

**Equalization**-The process of establishing the January 1 market value (or use value for agricultural land) by class of real property and item of personal property for each taxation district.

**Equated Value-**The dollar amount placed on individual parcels of manufacturing property in a taxation district for tax collection purposes. It is calculated by multiplying the market value assessment of the property as determined by DOR times the assessment level of all other property within the taxation district.

G-2 Revised 12/10

**Equity---**In reference to property taxes, a condition in which the tax load is distributed fairly (or equitably), based on the concept of uniformity provided in the state constitution (i.e. each person's share of the tax is based on each property's value compared to the total value of all taxable property). Typically, this would require periodic reviews of the assessments (local revaluations) to account for the constantly changing economic factors impacting property. In practical terms, you have equity in taxes when the assessed value of each property bears the same relationship to market or use value.

In reference to value, it is the owner's financial interest in the property remaining after deducting all liens (including mortgages) and charges against it.

**Estimated Fair Market Value- As found on tax bills -** The assessed value of each locally assessed parcel (except those including agricultural land) divided by the entire taxation district's level of assessment (titled average assessment ratio on the tax bill). This estimate gives the property owner a basis for comparison of their perception of the market vs. what is being used to base their share of taxes on. Since the level of assessment is an average for the taxation district, and there is naturally going to be some variance in the local assessor's accuracy on every parcel. Minor differences between the estimated fair market value and the property owner's opinion of value shouldn't raise concern. Large differences require further investigation.

# **Exempt property—See tax exemption.**

**Expert help**—Is employed when the governing body of a municipality not subject to assessment by a county assessor determines it is in the public interest to appoint such help to aid in making the assessments in order that they may be equitably made and in compliance with the law. The expert help may be a private firm or person, or an employee of the Department of Revenue.

**Field crew**—The total staff assigned to a specific appraisal project, including data collectors, reviewers, staff appraisers, clerical and administrative supporting personnel.

**Forest croplands**—Land taxes at a set amount per acre, must contain at least 40 or more acres, is more suitable for the growing of timber than for other purposes, assessed by the local assessor, subject to review under Chapter 70 and is open to the public for hunting and fishing.

**Fractional assessment**—When the assessment is made at some percentage of the full value as determined by policy by the government.

**Full Value** – (1) Throughout this manual this term means the value at 100% of the value standard. This is the value that should be applied in assessing the property per Wisconsin statutes, see pages 7-6 and 7-7. (2) The same as equalized value, however is often used when referring to the value of school and special districts.

General property tax — The following elements must be present: 1) a dollar amount of levy; 2) total assessed values of individual properties (parcels of real property/personal property items); and 3) uniform rate of taxation within the same common area is to be applied to all taxable real and personal property within that area.

**Improvement**—An addition to raw land intended to increase the value. Examples include buildings, structures, and attachments or annexations to land that are intended to remain so attached or annexed, such as sidewalks, trees, drives, tunnels, drains, and sewers.

**Inequity—**See equity.

G-3 Revised 12/10

**Land value maps**—A map used in conjunction with mass appraising, generally drawn to small scale and showing comparative unit land values, on a block to block basis.

**Level of Assessment --** see Assessment Level

Levy--The amount of tax imposed by a taxation jurisdiction or government unit.

**Lien**—A charge against property whereby the property is made the security for the payment of a debt.

**Market value** -- According the *Uniform Standards of Professional Appraisal Practice*, the definition of market value is the most probable price which a property should bring in a competitive and open market under all conditions requisite to a fair sale, the buyer and seller each acting prudently and knowledgeably, and assuming the price is not affected by undue stimulus. Implicit in this definition is the consummation of a sale as of a specified date and the passing of title from seller to buyer under conditions whereby:

- 1. Buyer and seller are typically motivated;
- 2. Both parties are well informed or well advised, and acting in what they consider their own best interests;
- 3. A reasonable time is allowed for exposure in the open market;
- 4. Payment is made in terms of cash in U.S. dollars or in terms of financial arrangements comparable thereto; and
- 5. The price represents the normal consideration for the property sold unaffected by special or creative financing or sales concessions granted by anyone associated with the sale.

Mass appraisal—The process of valuing a universe of properties, as of a specified date, utilizing standard methodology, using common data and allowing for statistical testing.

Mass appraisal model—A mathematical formula or equation reflecting how supply and demand factors interact on a market level

Mill rate—A mill is one-thousandth of one dollar. Tax rates are often expressed in mills per dollar.

Example: Tax = \$3,000 Taxable assessed value = \$100,000

Mill rate = 3,000/100,000 = 0.03 of a dollar per dollar of taxable assessed value

Municipal Assessment Final Report —The Municipal Assessment Report was previously known as the Assessor's Final Report (AFR). The Municipal Assessment Report is an electronically filed report filed by the assessor with the Department of Revenue. It can be filed as an "Estimate" (before the Board of Review), as a "Final" (after the Board of Review), or as an "Amended" report to make changes to a previously filed "Final" version. This electronic report provides changes is assessed values and reasons for the changes between the prior year's assessed values and the current year's assessed values of the entire taxation district. An estimated or final version of this report must be filed by the second Monday of June.

**Notice of Changed Assessment**—A written notification to a property owner of the assessed value of certain properties described therein; mandated by law to be given to each property owner following a change in value of the property.

**Overassessed**—A condition wherein a property is assessed proportionately higher than comparable properties.

**Parcel identification number (PIN)**—An identification number, assigned to a parcel of land to uniquely identify that parcel from any other parcel within a given taxing jurisdiction.

G-4 Revised 12/10

**Preferential assessment**—An assessing system providing preferential treatment in the form of reduced rates to a particular class of property, such as a system providing for farm properties to be assessed in accordance to their value in use as opposed to their value in the open market.

**Property class**—A division of like properties generally defined by statutes and generally based upon their present use. The basis for establishing assessment ratios in a classified property assessment system.

**Property record card**—A document specially designated to record and process specified property data; may serve as a source document, a processing form; and/or a permanent property record.

**Real Estate Transfer Return**-The form required to be filed with the register of deeds by the grantor when recording real estate which has been conveyed to a different entity. The form's primary use is for the assessor to use in implementing the uniformity provision Article VIII of the State Constitution. Among other things, the form documents the property transferred, the grantor, grantee and the value placed on the property.

**Reassessment**—The revaluation of all properties within a given jurisdiction for the purpose of establishing a new tax base.

When a written complaint is made to the Department of Revenue by the owners of 5% or more of the assessed valuation of the property within a municipality stating that the assessment of property in the municipality is not in substantial compliance with the law and that the interest of the public would be promoted by a reassessment, the department can order such actual doing over of the assessment roll (reassessment) of all or part of the taxable property in municipality.

**Revaluation**—Placing new values on all taxable property for the purpose of a new assessment. The previous year's assessment roll is not affected. The term is often used in conjunction with s. 70.055, Stats., where expert help can be hired to work with the assessor in revaluing the district.

**Sales ratio study**—A statistical analysis of the distribution of assessment or appraisal-to-sale ratios of a sample of recent sales made for the purpose of drawing inferences regarding the entire population of parcels from which the sample was abstracted.

**Tax bill**—An itemized statement showing the amount of taxes owed for certain property described therein and forwardable to the party or parties legally liable for payment thereof.

**Tax exemption**—Either total or partial freedom from taxation granted by specific state statute.

**Tax Increment District Assessment Report** – The TID Assessment Report was previously known as Tax Incremental Assessor's Final Report (TID AFR). The TID Assessment Report is an electronically filed report filed by the assessor with the Department of Revenue. Like the Municipal Assessment Report, the TID Assessment Report can be filed as an "Estimate" (before Board of Review), as a "Final" (after Board of Review), or as an "Amended" report. Amended reports make changes to a previously filed "Final" version. This electronic report provides the total assessed value of all locally assessed property in each Tax Increment District, by School District, Union High District (if any), and Special District. An estimated or final version of this report must be filed by the second Monday of June.

**Tax Incremental Financing District** -A contiguous geographic area, within a city or village defined and created by resolution of the local legislative body. It is targeted toward eliminating blighted areas, rehabilitating areas declining in value, and/or promoting industrial development. The taxes generated due to value increase are used to pay for TIF eligible projects such as public improvements.

G-5 Revised 12/10

Tax levy—In reference to property taxes, the total revenue realized by the tax.

**Tax mapping**—The creation of accurate representations of property boundary lines at appropriate scales to provide a graphic inventory of parcels for use in accounting, appraising and assessing. Such maps show dimensions and the relative size and location of each tract with respect to other tracts. Also known as assessment maps and cadastral maps.

**Tax rate**—The rate generally expressed in dollars per hundred or dollars per thousand (mills) applied against the tax base (assessed value) to compute the amount of taxes. The tax rate is derived by dividing the total amount of the tax levy by the total assessed value of the taxing district.

**Tax roll**—The official list showing the amount of taxes, special assessments, and charges levied against each parcel and item of personal property in the municipality.

**Tax sale**—The sale of a taxpayer's property to collect delinquent taxes from the proceeds of the sale when the taxpayer has failed to redeem it within the statutory period.

**Taxation**—The right of government to tax property to support the government.

**Taxation District-**A town, village, or city. If a city or village lies in more than one county, that portion of the city or village which lies in each county. (see s. 74.01(6), WI Stats).

**Taxation Jurisdiction-**An entity which is authorized by law to levy taxes on general property which is located within its boundaries. (see s. 74.01(7), WI Stats). In addition to towns, villages and cities, this includes school districts, sewerage districts and lake rehabilitation districts, for example.

**True Cash Value**-the statutory reference to the market value of personal property (s. 70.34, WI Stats).

**Uniformity-**The constitutional requirement that the taxable property must bear its proportionate share of ad valorem basis taxes. As applied to assessing, a condition wherein all properties are assessed at the same ratio to market value, or other standard of value depending upon the particular assessing practices. Following a 1974 amendment to the constitution, agricultural land may be non-uniform with other property, but must be uniform within its class. The standard for value for agricultural property is its value in use.

Use Value-The value a specific property has for a specific use. Beginning in 2000, agricultural property is assessed according to its use as farmland instead of its market value as indicated by sales. The guideline values are based on 5-year average income and expense data modified by the tax rate in each taxation district in the state.

**Use Value Assessment-**An assessment based on the value of the property as it is currently used, not its market value. This only applies to agricultural land. The guidelines for the use values are based on administrative rules, and developed by DOR staff serving as support for the Farmland Advisory Council who adopts the values.

Value Standard-The basis for the methods used in estimating values for the equalized or assessed values. There are two basic values used in the process, the market value ('full value' for real property and 'true cash value' for personal property), which is the basis for value of all property except agricultural land. The market value is based on the most probable selling price of the property. Agricultural land, as defined by administrative rule, is based on a valuation standard which analyzes the ability to generate income as it is currently being used, hence 'use value'.

Woodland tax lands—Land taxes at a set amount per acre, containing at least 10 acres but less than the acreage required for forest croplands, located outside villages and cities, void of an improvement having assessed value in itself and more suitable for the growing of timber than for other purposes.

G-6 Revised 12/10

## STATISTICAL TERMS

**Aggregate ratio**—As applied to real estate, the ratio of the total assessed value to the total selling price.

**Average deviation**—In a distribution of values, the average amount of deviation of all the values from the mean value equal to the total amount of deviation from the mean divided by the number of deviations.

**Coefficient**—A value prefixed as a multiplier to a variable or an unknown quantity.

**Coefficient of dispersion**—As applied to an assessment-to-sale ratio distribution, a measure of dispersion in a given distribution equal to the average deviation of the ratios from the mean or median ratio divided by the mean or median ratio.

**Frequency distribution**—A display of the frequency where each value in a given distribution occurs; or in a **grouped frequency distribution**, a display of the frequency of the values within various intervals, or value groupings occur.

**Mean**—A measure of central tendency equal to the sum of the values divided by the number. Also referred to as **arithmetic average** or **arithmetic mean**.

**Median**—A measure of central tendency equal to that point in a distribution above which 50% of the values fall and below which 50% of the values fall. The 50th percentile is the 2nd quartile.

**Mode**—A measure of central tendency equal to the value occurring most frequently in a given distribution. In a grouped frequency distribution, the mode is equal to the midpoint of the interval with the greatest frequency.

**Multiple Regression analysis**—A statistical technique for making statements as to the degree of linear association between a criterion (**dependent**) variable and one or more predicator (**independent**) variables; a simple linear regression having one independent variable, and multiple linear regression having more than one independent variable.

**Normal distribution**—A distribution in which all the values are distributed symmetrically about the mean value, with 68.26% of the values falling between  $\pm 1$  standard deviation, 95.44% between  $\pm 2$  standard deviations, and 99.74% between  $\pm 3$  standard deviations.

**Percentile rank**—The relative position of a value in a distribution of values expressed in percentage terms; for instance, as applied to an assessment-to-sale ratio distribution, a ratio with a percentile rank of 83 would indicate 83% of the ratios were lower and 17% of the ratios were higher than that particular ratio.

**Population**—As applied to real estate, all the parcels of a given type in the group under study, i.e., all the parcels of a given neighborhood, district, etc.

**Precision**—As applied to real estate, it refers to the closeness of estimated value to actual selling price on an aggregate basis.

**Price related differential**—As applied to real estate, an analytical measure of the vertical uniformity of values in a given distribution calculated by dividing the mean ratio by the aggregate ratio; a ratio of more than 1 being generally indicative of the relative undervaluation of high priced properties as compared to the less valuable properties, whereas a ratio of less than 1 would indicate the converse relationship.

G-7 Revised 12/10

**Quartile**—Positions in a distribution at 25 percentile intervals; the **first quartile** being equal to the 25th percentile, the **second quartile** being equal to the 50th percentile or the median, and the **third quartile** being equal to the 75th percentile.

**Range**—The difference between the highest and lowest value in a distribution.

**Ratio**—A fixed relationship between two similar things expressed in terms of the number of times the first contains the second; the quotient of one quantity divided by another quantity of the same type, generally expressed as a fraction.

**Sample**—As applied to real estate, a set of parcels taken from a given universe which is used to make inferences about values for the universe.

**Random sample** is a sample where each parcel in the universe is given equal chance of being included.

**Selective sample** is a sample where each parcel in the universe being chosen by other criteria, is not given an equal chance of being included. Essentially all assessment-to-sale ratio studies are non-probability samples.

**Sample size**—As applied to real estate, the number of parcels needed from a universe to achieve a desired level of precision, given the total number of parcels in the universe and the standard deviation thereof.

**Standard deviation**—A measure of dispersion, variability or scatter of values in a given distribution equal to the square root of the arithmetic mean of the squares of deviations from the mean.

**Standard error of the mean** —A measure of the statistical variability of the mean equal to the standard deviation of the distribution divided by the square root of the sample size.

**Stratified sampling**—The selection of sample parcels from distinct groups within the total universe based upon the known sizes and characteristics of these distinct groups.

G-8 Revised 12/10

## ARCHITECTURAL AND CONSTRUCTION TERMS

**Absorption field**—A drainage system consisting of a series of pipes laid in trenches filled with sand, gravel or crushed stone, through which septic tank effluent may seep or leach into the surrounding ground.

**Acoustical tile**—A ceiling or wall tile finishing material with an inherent property to absorb sound; usually made of mineral, fiber, or insulated metal materials.

**Addition**—Part of building added or joined to an existing building. Living areas built onto residence after original construction; single wall in common with residence, usually only one door connects the two.

**Aggregate**—Any of various hard, inert materials, like sand, gravel, or pebbles added to a cementing or bonding agent to make concrete, plaster, etc.

**Anchor bolt**—Long bolts cemented into the top of a foundation wall, and to which the sill of the structure is bolted.

**Apartment hotel**—A building designed for non-transient residential use divided into dwelling units similar to an apartment house, but having such hotel accommodations as room furnishings, lounges, public dining room, maid service, etc.

**Apartment house**—A multi-family residence containing three or more non-transient residential living units and generally providing a number of common facilities and services.

**Apron**—A finish strip applied below the stool of a window to cover the rough plaster or drywall edge. A paved or hard packed area abutting a garage door or other opening.

**Arcade**—A series of arches and their supports, which provides covered passage between buildings. A roofed walkway or passageway, frequently with shops on both sides.

**Arch**—A curved structural member used to span an opening, so designed that vertical loads are transmitted as vertical or oblique stresses on either side of the opening.

**Areaway**—An uncovered space next to a building, for entrance of light, air or access.

**Asbestos cement**—A mixture of asbestos fibers, portland cement, and water which can be formed into building products with high fire and weather resistance.

**Ashlar**—A wall facing of masonry slabs (stone, terra cotta) applied over the bearing masonry of exterior walls.

**Asphalt**—Bitumen mixed with mineral aggregates used as a hard surface for driveways, streets, etc.

**Asphalt flooring**—Consists of limestone dust and coarse aggregate incorporated with either asphaltic bitumen or equal proportions of asphaltic bitumen and asphalt.

**Attic**—An unfinished or semi-finished portion of a building lying between the highest finished story and the roof and wholly within the roof framing.

G-9 Revised 12/10

**Awning**—A roof-like shelter extending over a doorway window, porch, etc., which provides protection from the sun or rain.

**Backfill**—The material used for refilling an excavation.

**Backing**—Rough inner face of a wall; earth deposited behind retaining wall.

**Backup**—The inner, load bearing or structural portion of a masonry wall, usually finished with face brick, stone, ashlar, stucco or other decorative or protective veneer.

**Balcony**—A balustraded or railed elevated platform projecting from the wall or a building, usually cantilevered or supported by columns.

**Balusters** (bannisters)—A short pillar or post, usually circular, slender above and building below, supporting a rail; the uprights supporting the handrail of a staircase.

**Balustrade**—A row of balusters surmounted by a rail, coping or cornice.

**Base molding**—Finishing wood to cover construction joints between baseboard and floor.

**Basement**—A building story which is wholly or partly below grade level.

**Batten**—Narrow strips of wood or other material used to finish and cover the vertical joints where two boards meet.

**Batter board**—One of a pair of horizontal boards nailed to posts set at the corners of an excavation, used to indicate the desired level of the foundation, also as a fastening for stretched strings to indicate outlines of foundation walls.

**Bay**—1) a horizontal area division of a building usually defined as the space between columns or division walls; 2) an internal recess formed by causing a wall to project beyond its general line.

**Bay window**—A window, or group of continuous windows projecting from the main wall of a building. A bay window has its own foundation.

**Beam**—(1) a long structural load-bearing member which is placed horizontally or nearly so and which is supported by both ends, infrequently, at intervals along its length; (2) a principal load supporting member of a building; may be of wood, steel, or concrete; transmits load horizontally to vertical posts, columns, or bearing walls.

**Beam, spandrel**—A wall beam supporting the wall above, as well as the floor.

**Bearing area**—The area of contact between a bearing member (beam, girder, footing) and its underlying support (column bearing wall, load bearing ground).

**Bed**—Horizontal surface on which structural members or slabs are laid or supported.

**Bent**—A transverse frame of a building designed to support either horizontal or vertical loads.

**Beveled wood siding**—Siding board of varying widths, with lower edge thicker than upper edge is covered by lower edge of board above. Types include Dolly Varden, and shiplap.

G-10 Revised 12/10

**Board foot**—A unit of measure represented by a board one foot long, one foot wide, and one inch thick, or 144 cubic inches.

**Boiler**—Metal vessel for heating water for generating steam.

**Bolster**—A horizontal timber on a post for lessening the free span of a beam.

**Bond**—The arrangement of individual masonry units in certain overlapping patterns to give the finished structural unit additional strength and to allow the individual elements to act together as a cohesive, integrated unit.

**Brace**—A structural member reinforcing a frame or truss.

**Bridging**—A method of bracing floor joists by fixing lateral members between the joists.

**Building**—Any structure partially or wholly above ground designed to shelter people, animals or goods.

**Building, fireproof**—A building in which all parts carrying loads or resisting stresses (frame) and all exterior and interior wall, floors, and staircases are made of incombustible materials and in which all metallic structural members are encased in materials which remain rigid at the highest possible temperature in case its contents are burned, or which provide ample insulation from such a temperature.

**Building, paper**—Tarred felt paper sheathing for walls and roofs, to stop drafts and insulate against dampness.

**Building service systems**—Those units or systems providing plumbing, sewerage, heating, ventilating, air conditioning, lighting, power, vertical transport, fire protection and special services such as public address or oxygen to a building.

**Building, single-purpose**—A building designed for a specific purpose that cannot be used for another purpose without substantial alterations, e.g., a theater or church.

**Built-ins**—Items like cabinets, counters, desks, benches, shelving and equipment permanently attached to the building structure that cannot be removed without leaving evidence of removal. These items are not considered personal property.

**Built-up roofing**—Two or more layers of tarred felt, joined with bonding or sealing compound.

**Bulkhead**—A retaining structure of timber, steel, or reinforced concrete erected along the water for shore protection. Solid fill is usually placed behind it to extend the shore to the bulkhead line.

**Bungalow**—One-story dwelling unit somewhat more pretentious than a cottage.

Buttress—An external structure, usually brick or stone, built against a wall to support or reinforce it.

**Caisson foundation**—A foundation system where holes are drilled in the earth to bearing strata and then filled with concrete.

**Chamfer**—To bevel or round off a right angle corner.

G-11 Revised 12/10

**Canopy**—An ornamental roof-like covering supported by posts or suspended from a wall.

**Cant strip**—A wedge or triangular-shaped piece, generally installed on flat roofs around perimeter or at the junction of that roof and an adjoining wall.

Cantilever—A structural member projecting horizontally well beyond its vertical support.

Cap—The capital or uppermost part of a column or post; its function is to transmit supported loads to the column.

**Casement window**—A type of window having a sash with hinges on one side, allowing window to open vertically like a door.

**Catch basin**—A chamber designed in a drainage system to intercept solids and prevent their entrance into the system.

Causeway—A raised or paved way (road).

**Cavity wall**—A masonry or concrete wall consisting of two wythes with air space between them; the inner and outer wythes are tied together with metal ties.

Cellular concrete—Cement based concrete, mixed with fine sand and large amounts of air pockets no aggregate. Lightweight.

**Chimney cap**—A large stone or formed concrete which finishes the top of a chimney.

**Chimney pots**—Cylindrical earthenware pots at the top of the chimney shaft.

**Clapboard**—Siding board of varying widths, with lower edge thicker than upper edge that is covered by lower edge of board above.

**Cleat**—A strip fastened across something to give strength or hold in position.

Clerestory window—A window or series of windows in a wall above the primary roofline; designed to provide additional lighting and ventilation for the central part of the building.

**Cofferdam**—A temporary box-like structure used to hold back water or earth while work is being done inside it.

**Column**—1) a structurally isolated vertical member which is at least 8 to 10 times as long as its least lateral dimension designed to carry loads. 2) a vertical structural member supporting horizontal members (beams, girders) designed to transmit load to bearing material at base of column.

**Common brick**—Local inexpensive clay brick, no uniform face or precision mold.

**Composition siding**—A manufactured wall covering, often finished in an imitation brick pattern.

**Concrete**—A hard stone-like material made by mixing sand, an aggregate such as crushed stone or gravel, cement, and water, and allowing the mixture to harden.

G-12 Revised 12/10

**Concrete block**—Concrete formed into the shape of a block and allowed to set until it hardens. Used as a masonry unit.

**Conduit**—A pipe or tube. An artificial tunnel used to enclose wires or pipes or to convey water or other fluids.

**Construction, brick**—A type of construction where the exterior walls are bearing walls (q.v.) made of solid brick and tile masonry.

**Construction, brick veneer**—A type of construction where the exterior walls are one-layer brick curtain walls backed by a wood frame.

**Construction, mill**—A type of construction where the exterior walls are substantial masonry bearing walls, the structural members are of heavy timber and further characterized by an open design and other safeguards against fire hazards.

**Construction, reinforced concrete**—A type of construction where the principal structural members, such as the floors, columns, etc., are made of concrete poured around isolated steel bars or steel meshwork in such manner that the two materials act together in resisting forces.

**Construction, steel frame**—A type of construction where a framework of steel structural members for the support of all loads and the resistances of all stresses.

**Construction, wood fram e**—A type of construction in which there is a framework of wooden structural members for the support of all loads and the resistance of all stresses.

**Continuous windows**—Windows designed for saw-tooth roofs or roof monitors of industrial buildings; generally top hinged and opened by mechanical operators.

**Coping**—A special capping at the top of a wall, serving principally as a watershed.

**Corbel**—A supporting bracket of stone, brick or wood projecting from side of wall.

Cornice—A projecting element at the top of a wall, serving principally as a decoration or as part of the coping.

**Cottage**—One-story to two-story dwelling unit of small size and humble character.

**Course**—A uniform horizontal layer of brick, stone, terra cotta, shingles, or some other structural material, extending continuously around a building or along a wall.

**Court**—An open space bordered on two or more sides by the walls of a single building, or of two or more buildings, and by a lot line or a yard on any side not so bordered.

**Craneway**—The steel or concrete column and girder supports and rails on which a crane travels. Oftentimes the craneway is attached to the building frame.

Crawl space—An unfinished, accessible space below the first floor, generally less than full story height.

G-13 Revised 12/10

**Cupola**—A small building-like structure on a roof.

Curtain wall—An exterior wall that encloses but does not support the structural frame of a building.

**Dampproofing**—The coating of a surface to prevent the passage of moisture.

**Dead load**—The weight of the structure itself plus any permanent fixed loads.

**Dome**—A roof shaped like a hemisphere or inverted bowl, so constructed as to exert equal oblique thrust stresses in all directions.

**Dormer**—1) a relatively small structure projecting from a sloping roof, 2) a window set upright in the face of such a structure.

**Double hung window**—A type of window containing two movable sash sections that slide open vertically.

**Double tee**—A structural member of pre-cast concrete composed of two beams connected by a common slab.

**Double wall**—An exterior frame wall with siding, sheathing and interior lining.

**Downspout**—A pipe for carrying rainwater from roof gutters to the ground or the storm sewer system.

**Drain tile**—Burnt clay tile pipe, rendered impervious to water by glazing; laid with loose unsealed joints or plastic perforated pipe laid next to the foundation wall for drainage.

**Dressed and matched**—Boards which are finished, or dressed on 1 or 2 sides and tongue and grooved on the edges.

**Drilled caisson**—A hole drilled into the ground then filled with concrete. Depending on soil conditions, a pipe lining may be included.

**Drip edge**—A projecting part of a sill or cornice that sheds rainwater and protects structural parts below.

**Drop panel**—In reinforced concrete slab construction, a thickened portion of the ceiling around a column head for load distribution.

**Drywall construction**—Any type of interior wall construction not using plaster as a finish material; e.g., wood paneling, plywood, plasterboard, or other type of wallboard.

**Duct**—A pipe to convey warm or cooled air; pipe containing electrical wires or cables.

**Dwelling**—Any building or portion thereof designed or occupied in whole or in part as a place of residence.

**Dwelling, attached**—A multi-family dwelling where the dwelling units are separated vertically by means of common or party walls. See "**terrace**."

**Dwelling, double**—A two-family dwelling that the dwelling units are separated vertically, by means of a common or party wall.

G-14 Revised 12/10

**Dwelling, duplex**—A two-family dwelling in which the two dwelling units are separated horizontally with a private street entrance for each; i.e., a two-family flat.

**Dwelling, multi-family**—A building designed as a place of residence for more than two families or households; e.g., an apartment house or tenement.

**Dwelling, row**—Any one of a series of similar single-family, two-family, or multi-family dwellings having one or more contiguous common, or party walls.

**Dwelling unit**—Any room or group of rooms designed as the living quarters of one family or household, equipped with cooking and toilet facilities, and having an independent entrance from a public hall or from the outside.

**Eaves**—The portion of a sloping roof projecting beyond the wall of a building.

**Elevation**—A drawing representing a projection of any one of the vertical sides or vertical cross-sections of a building or of any other object.

**Excavation**—A hole or hollow dug in the earth.

**Facade**—The face of a building, especially one that is decorative or imposing.

**Face brick**—Generally, a hard burned brick of smooth or rough-texture face, of selected color and size; used to finish the exterior walls of a building.

**Fascia**—Any relatively broad flat vertical surface like that on the outside of a cornice. A finishing board used to conceal rafter boards.

Felt paper—A paper sheathing on walls and roofs insulating against heat, cold and dampness.

**Fenestration**—The design and disposition or arrangement of windows or other openings in building walls.

**Fiber plank**—A decking material composed of wood fibers with moisture and fire-resistive binders often used with bulb tees.

**Fiberboard**—Finespun filaments of glass made into yarn, used in wooly masses as insulation. May be added to gypsum or concrete products to increase tensile strength.

**Fill**—The material used to equalize or to raise topography to a desired grade.

**Firebrick**—A brick made of fire clay that is capable of resisting high temperatures; used to line heating chambers and fireplaces.

**Fire door**—Door consisting of a core and external surfaces especially constructed to prevent the spread of fire.

**Fireproofing**—The use of incombustible materials to protect structural components of a building so it can withstand a complete burnout of contents without losing structural integrity.

G-15 Revised 12/10

**Firewall**—A wall of fire-resisting material erected between two parts of a building to prevent the spread of fire from one part to the other.

Flashing—Small metal strips used to prevent leaking of roofs around chimneys, dormers, hops and valleys.

**Flat**—Any one floor of a building two or more stories high each floor of which constitutes a single dwelling unit and has a private street entrance.

Float finish—The surface of concrete finished by a continuous spreading of the material with a flat board.

**Floating foundation**—(Mat, raft or rigid foundation) consists of concrete slabs usually 4 to 8 inches thick covering the entire foundation area.

**Floor finish**—Top, or wearing surface made of hardwood, linoleum, terrazzo, tile, or other finish materials.

Flue—The duct or space within a chimney through which combustion gases and smoke are allowed to escape.

**Flue lining**—The tile or pipe inside a chimney.

**Fluorescent light**—Produced from a fluorescent-coated tube that glows as electrons pass from one end to the other.

**Footing**—A spreading base to a wall, column, or other supporting member, which serves to widen the ground area to which structural loads are transmitted.

**Formica**—The trade name for a hard, durable plastic sheeting used for table, sink and counter tops or for wall covering resistant to heat and chemicals.

**Forms**—The temporary panels, usually of wood, plywood, or metal that contain and control the shape of poured concrete until it hardens.

**Foundation**—The structural members below grade level, or below the first tier of beams above grade level, which transmit the load of a superstructure to the ground.

**Foyer**—The lobby of a theater or hotel; the entrance hall of a house.

**Frame**—The skeletal supporting structure of a building or construction component.

**Frieze**—A decorative horizontal band at or near the top of a wall.

**Furring**—The strips of wood or metal applied to a wall or other surface to make it level, to form an air space, or to provide fastening surface for a finish covering.

**Gable**—1) The triangular portion of a wall between the slopes of a double sloping roof. 2) The whole of the wall containing such a triangular portion. 3) A portion of a building extending from the remainder of the building and covered with a gable roof.

**Gambrel roof**—A ridged roof, with sides having two pitches or slopes.

G-16 Revised 12/10

Giant tee—A structural member of pre-cast concrete composed of a beam connected to a slab.

**Girder**—1) A large or principal beam (q.v.) used to support concentrated loads at isolated points along its length. Girders usually support the beams and structure above. 2) Any main horizontal supporting member or beam.

**Girt**—A secondary horizontal framing member extending between columns or studs to stiffen the framing system; also to provide support for the siding or sheathing.

**Glazed concrete block**—Concrete block with a glossy vitreous material surface.

**Grade**—The plane of the natural or finished surface of the ground.

**Grade beam**—A horizontal load-bearing foundation member, end-supported like a standard beam, not ground-supported like the foundation wall.

**Granolithic**—An artificial stone of crushed granite and cement.

**Grillage**—A system of beams laid crosswise to form a foundation to evenly distribute the load.

**Groin**—The sharp curved edge formed at the junction of two intersecting vaults.

**Grout**—A thin, fluid mortar used to fill small joints and cavities in masonry work.

**Gutter**—A trough or channel along or under the roof eaves which carries rainwater to downspouts or conductors.

**Gypsum**—A common mineral, hydrated calcium sulfate, found in rocks; used in plaster of Paris.

**Gypsum plank**—A lightweight pre-cast roof deck of gypsum core with steel mesh reinforcement.

**Gypsum plaster**—Substance obtained by heating gypsum that sets in a firm, hard mass when mixed with water.

**Gypsum wallboard**—A prefabricated sheet used in drywall construction as a substitute for plaster. Made of gypsum covered with paper that can be painted, textured or wallpapered.

**Hardboard**—Boards formed by combining shredded wood chips and glue with pressure.

**Header**—1) A structural member which is laid perpendicularly to a parallel series of similar members and against which the latter members abut. 2) A brick or other piece of masonry laid in a wall in such manner that its longest dimension extends along the thickness of the wall.

**Hearth**—The floor of a fireplace.

**Heat exchanger**—Cylinder with coils in it; used to transfer heat from one gas or liquid to another.

**Hip**—1) A sloping line along which two roof surfaces meet to form an external angle of more than 180 degrees. 2) A hip rafter (q.v.). Compare "**Ridge**"; "Valley."

G-17 Revised 12/10

**Hotel**—A building designed for transient or semi-transient residential use, divided into furnished single rooms and suites and having such accommodations as lounges, public dining rooms and maid service, etc.

Hotel, apartment—See "Apartment hotel."

**I-beam**—Steel beam with cross section resembling the letter "I" now designated "S" for American Standard Beam.

**Incandescent light**—Light emitted from a lamp with a fine wire filament which produces light as a current passes through it.

**Insulating board or fiberboard**—A building board made of compressed plant fibers such as wood, cane or cornstalks, usually formed by a felting process, dried and pressed to specified thickness.

**Insulation**—Any material used to reduce the transfer of heat, cold or sound.

**Jack rafter**—Shorter than a full-length rafter. Is found in hip roofs where the top edge of a roof slope is not horizontal, and in roofs with valleys.

Jalousies—Adjustable glass louvers in doors or windows to regulate light and air or exclude rain.

**Jamb**—The side framing or finish of a doorway or window.

**Joist**—One of a series of small parallel beams laid on edge and used to support floor and ceiling loads, and usually supported in turn by larger beams and girders.

**Keene's cement**—A white, hard finish durable plaster that sets quickly; used in bathrooms and kitchens.

**Keystone**—The central topmost stone or piece of an arch which holds the other in place.

**King post**—The vertical member at the center of a triangular truss.

**Lally column**—A concrete filled steel pipe used as a vertical framing support.

**Lath**—Strips of wood or expanded metal used as base for plaster walls.

**Lattice**—Any openwork panel of crossed strips, rods, or bars of wood or metal, used as a screen.

**Leader**—Pipe to conduct rainwater from roof gutters to ground or storm sewer system.

**Lean-to**—A small structure with a single pitch roof; built against an outside wall of a building.

**Light**—A window pane or section of a window sash for a single pane of glass.

**Lintel**—A beam over a wall opening, such as a door or window, designed to carry the load of the wall over such opening.

**Live load**—Any moving or variable load applied to a structure, expressed in pounds per square foot of floor areas for various types of building occupancy.

G-18 Revised 12/10

**Load bearing wall**—Weight of wall and portion of floor/roof load are supported by the wall, remainder is supported by the interior framing.

**Lobby**—An entrance passage or waiting area in a theater, hotel or other public building.

**Loft**—An unpartitioned or relatively unpartitioned upper story of a building, designed for storage, wholesaling, or light manufacturing.

**Lookout**—A short timber support for an overhanging roof at a gable.

**Louver (or louvre)**—A ventilator containing slats placed lengthwise across the ventilator opening, each slat being slanted in such manner as to overlap the next lower slat and to permit ventilation but exclude rain.

**Luminous ceiling**—A suspended ceiling of translucent materials, above, which is installed a system of fluorescent tubes, making the entire ceiling the source of light, a practice that greatly reduces glare and shadows.

**Mall**—Originally a shaded walk. Now adopted to designate an area for pedestrians in a retail section or shopping center.

**Mansard roof**—A roof with two slopes or pitches on each of the four sides, the lower slopes steeper than the upper. Convenient for adding another story to a building.

**Marquise**—A flat roof-like structure sheltering a doorway, having no floor beneath it and is usually supported wholly from the walls or the building.

**Masonry**—Anything constructed of stone, brick, concrete tile, concrete block, using mortar as a bond.

**Mastic**—An adhesive material used to cement two surfaces together. Flooring materials applied to the base floor in a stiff plastic state by spreading, rolling and troweling.

**Mercury vapor lamp**—Produced by an electric arc discharging through mercury vapor in a tube. White light.

Metal pan joist—A floor or roof system using metal pans to form a system of closely spaced beams and connecting slabs.

**Mezzanine**—Low story formed by placing a floor between what would ordinarily be the floor and ceiling of a high story.

**Mill construction**—A type of fire-resistant or slow burning construction; masonry, heavy timber framing, and planked or laminated wood floors much thicker than ordinary joist construction.

**Millwork**—All of the wooden portions of a building, whether frame construction or otherwise, which are customarily purchased in finished form from a planing mill, such as doors, windows, trim, balusters, etc.

**Mineral wool**—Insulation material made by blasting molten slag or rock with steam. Such materials are known as rock wool, glass wool, etc.

G-19 Revised 12/10

**Molding (moulding)**—A curved section formed in the edge or face of wood and/or stone, chiefly for the sake of ornament. Mostly used to fill corners. Classified by its purpose (bed, crown, shingle) or by design, cove, ogre, quarter-round.

**Monitor roof**—A raised structure on a roof having windows or louvers for ventilating or lighting a building such as a factory or warehouse.

**Monolithic**—Poured floor or structure in one piece.

Mortar—The bonding agent in masonry work made of lime, sand, and cement mixed with water.

**Newel**—The vertical post that the steps of a winding staircase turn. The post at the top or bottom of a staircase supporting the handrail or a balustrade.

Non-bearing wall—A wall that supports only its own weight.

**On center**—The distance from the center of one structural member to the center of another. Term used for spacing studs, joists, rafters, etc.

**Oriel**—Window type; ordinarily projects beyond exterior face of wall; octagonal or hexagonal in plan, commonly corbelled or cantilevered out.

**Overhang**—A finished portion of a building having full story height that extends beyond the foundation wall line if part of the ground story, or beyond the exterior walls of the ground story if part of any higher story.

**Overhead structure**—Similar to overhang above ground story, such as overhead pedestrian walkway.

**Panic device**—Door opening operator usually consisting of a door-wide bar at waist height which, when pushed against, pulls back the door latching mechanism allowing the door to open.

**Parapet**—A low wall along the edge of a roof, balcony, ridge, or terrace. Also a parapet wall.

**Parging**—A coating of cement on a masonry wall, frequently used to waterproof the outside surface of a basement wall.

Parquet floor—A hardwood floor laid in small rectangular or square patterns, not in long strips.

Partition—See "Wall, partition."

**Penthouse**—A structure or enclosure on a roof for housing stairway to roof, elevator machinery, utility room or water tank.

**Pier**—1) A thick, solid mass of masonry that is fully or partially isolated from a structural standpoint and which is designed to transmit vertical loads to the earth; 2) a structure projecting from land into water for use in loading and unloading vessels. Compare "**Column**."

**Pilaster**—A flat-faced pillar projecting somewhat from but engaged in, the wall of a building and used for decorative purposes or to help support truss and girder loads or both.

G-20 Revised 12/10

**Pile**—A heavy timber, metallic, or masonry pillar forced into the earth to form a foundation member.

**Pitch**—The slope of any structural member, such as a roof or rafter, usually expressed as a simple fraction representing the rise per lateral foot.

**Plan**—A drawing representing a projection of any one of the floors or horizontal cross-sections of a building or of the horizontal plane of any other object or area. Compare "**Elevation**."

Plaster—A mixture of lime, sand and water. Used as a finished surface for walls and ceilings.

**Plate**—A horizontal structural member laid across the top of a row of studs, serving as the frame for interior partitions, and exterior walls. The purpose of a plate is 1) to provide lateral rigidity for the wall by "tying" the studs together and 2) to serve as a support for upper story floor joists, ceiling joists and as the lower support for rafters.

**Plumb (bob)**—Exactly perpendicular vertical.

**Plywood**—A fabricated wood product constructed of three or more layers of veneer joined with glue; usually laid with grain of adjoining piles at right angles.

**Porcelain**—A vitrified, glass-like, coating of ceramic materials bonded to a base metal by fusion.

**Post**—A vertical structure member carrying stresses in compression, used where strength in bending is not a requisite.

**Pre-cast concrete**—Concrete structural components that are cast separately, either at a separate location or on a building site; not formed and poured in place in the structure.

**Pre-engineered building**—A building constructed of pre-designed, pre-manufactured, and pre-assembled units such as wall framing, floor and roof panels. Pre-engineered units are simply erected at the construction site

**Pre-stressed concrete**—A structural member with reinforcing strands placed under tension either before or after the concrete sets.

**Purlin**—A beam running along the underside of a sloping roof surface and at right angles to the rafters, used to support the common rafters, and usually supported in turn by larger structural members, such as trusses or girders (usually run along length of building).

Radiant heat—Heat transmitted from heated surface by radiation rather than conduction or convection.

**Rafter**—Structural member placed, as a rule, in a sloping position and used as the supporting element for the structural material forming the plane of the roof.

**Rafter**, hip—A rafter placed in an inclined position to support the edges of two sloping roof surfaces which meet to form an external angle of more than 180 degrees.

**Rafter, valley**—A rafter placed in an inclined position to support the edges of two sloping roof surfaces which meet to form an external angle of less than 180 degrees.

G-21 Revised 12/10

**Rake**—A board or molding plate along the sloping sides of a frame gable to cover the ends of the siding.

Ramp—An inclined plane connecting two different floor levels and used in lieu of steps.

**Reinforcement**—A system of steel rods or mesh for absorbing tensile and shearing stresses in concrete work, complementing the inherent compressive qualities of concrete.

**Reservoir**—Below-ground fluid storage tank built with concrete walls, floor and roof.

Residence—See Dwelling.

Resilient tile—Flooring which includes a number of products such as asphalt, linoleum, cork, vinyl, and rubber.

**Ridge**—A horizontal line along which the upper edges of two roof surfaces meet to form an external angle of more than 180 degrees.

**Rise**—1) In general, any vertical distance, 2) specifically, the rise of a roof, being the distance between the top of an exterior wall and the peak of the roof; the rise of a stair, being the distance from tread to tread.

**Roll roofing**—A roofing material made of compressed fibers saturated with asphalt, supplied in rolls.

**Roof, curb (or curbed)**—A roof where the pitch of the upper part of a sloping side is less than the pitch of the lower part.

**Roof, flat**—A roof that is flat or sloped only enough to provide proper drainage.

**Roof, gable**—A double-sloped roof having a cross section similar to the shape of the inverted letter "v".

Roof, gambrel—A curbed gable roof.

**Roof, hip (or hipped)**—1) In general, any roof having one or more hips, 2) usually, a roof with four sloping sides meeting along four hips or along four hips and a ridge.

**Roof, lean-to**—1) A roof having a single sloping side that is supported at the upper edge by the wall of an attached building or of a larger and higher portion of the same building, 2) any roof with a single slope.

**Roof, mansard**—A roof with two slopes or pitches on each of the four sides, the lower slopes steeper than the upper. Convenient for adding another story to a building.

**Roof, monitor**—A type of gable roof, commonly found on industrial buildings, having small raised portion along the ridge with openings for the admission of light and air.

**Roof, pyramid**—A roof having four sloping triangular sides, usually of equal pitch, meeting together at the peak.

**Roof, saw tooth**—A roof with a series of parallel sloping surfaces interspersed between a series of vertical surfaces which rise from the lower edges of such sloping surfaces and contain windows for the admission of light and air.

G-22 Revised 12/10

**Roof, single pitch**—A roof with a single slope other than a lean-to roof.

**Rotunda**—A circular building or room covered by a dome.

**Rubblework**—Masonry built of rubble or roughly dressed stones laid in irregular courses.

**Sandwich panel**—A core of insulation covered on both sides with materials such as concrete, metal, or asbestos.

**Sanitary sewer**—A sewer carrying only waste material, not surface water.

Sash—The wooden or metal framework in which the glass of a door or window is set.

**Saw kerf**—A notch made by a saw in a board.

**Scratch coat**—The first coat of plaster applied to a wall, scratched or scored to provide a bond of the second coat.

**Scuttle—**A framed opening in a ceiling or roof, fitted with a lid or cover.

**Shake**—A shingle formed by splitting a short log into a number of tapered radial sections.

**Sheathing**—The covering, usually of rough lumber, placed immediately over studding or rafters.

**Sheet piling**—Planking or steel shafts driven close together vertically to form a temporary wall around an excavation.

**Shingle**—A roof or wall covering of waterproof material.

**Shoring**—Structural bracing used as temporary support for a building during construction.

**Shutter**—Hinged door that covers a window.

**Siding**—A finish covering for exterior walls of a building.

**Sill**—1) The lower horizontal part of a door-case (the threshold) or of a window; 2) the lowest horizontal structural member of a frame building, upon which the superstructure is supported.

Skin wall—External wall covering of aluminum, porcelain enamel, steel or other material.

Slab on ground—A building floor (usually concrete) that rests on, or touches the ground.

**Slate**—A hard, fine-grained rock that cleaves naturally into thin, smooth-surfaced layers.

**Sleeper**—A structural member laid horizontally on the ground or upon a masonry base as a support to a floor or other superstructures.

**Sodium vapor light**—Produced by electric current passing between electrodes in lamp filled with sodium vapor. Orange light.

G-23 Revised 12/10

**Soffit**—The undersiding of a building member such as an arch, cornice, overhang, or stairway.

Soil stack—A general term for the vertical main of a system of soil, waste or vent piping.

**Span**—The horizontal clear distance between supports as between those of a bridge, or between columns of a structure.

**Spandrel**—A beam that lies in the same vertical plane as the exterior wall.

**Specifications**—A detailed description of the dimensions, materials, quantities, structural procedures, etc. applicable to a projected or completed piece of construction.

**Staging**—A temporary scaffolding to support workmen and materials during construction.

**Stair riser**—Vertical part of a step in a staircase.

**Stair tread**—The part of a step actually trodden on when stairs are climbed.

**Stile**—The upright or vertical outside piece of a sash, door or panel.

**Storm sewer**—A sewer that only carries rain or surface water.

**Story**—The portion of a building enclosed by a floor, a ceiling and the exterior walls.

**Story, ground**—The first story lying wholly above the ground level.

**Story, half (or one-half)**—1) For buildings with a mansard or gambrel roof, a finished portion of a building which lies above the wall plate or cornice and has a usable floor area substantially less than that of the next lower story, 2) for all other buildings, a finished portion of a building which is above one or more full stories which is wholly or partly within the roof frame and has one or more exterior walls substantially lower than the full height of the story.

**Story, one—**A building having no finished story above the ground story.

**Stretcher**—A brick or other masonry unit laid length wise in a wall.

**Stringer**—Inclined member supporting the treads and risers of a stair.

**Structural floor**—Floors above the ground resting on walls or columns.

**Strut**—Any structural member that holds apart two or more other members by counteracting a pressure that tends to bring them together.

**Stucco**—A cement plaster used as an exterior wall surface finish; usually applied over a metal or wood lath base.

**Stud**—One of a series of small slender structural members placed vertically and used as the supporting element of exterior or interior walls.

**Subfloor**—The flooring laid directly on top of floor joists but beneath the finished floor.

G-24 Revised 12/10

**Superstructure**—The part of a building above the foundation or ground level.

**Tenement**—A building, usually of obsolete nature, designed primarily for non-transient residential use and divided into three or more dwelling units having common stairs, halls, and street entrances, and sometimes common bath and toilet rooms.

**Termite shield**—A sheet metal shield placed to prevent the entry of termites into the wooden portion of a structure.

**Terrace**—An unroofed level area covered with grass or masonry or both, raised above the surrounding ground level, and having a vertical or sloping front.

**Terra cotta**—A hard-baked pottery molded into decorative tiles, brick, etc. and used particularly for facing and trim on buildings.

**Terrazzo**—A durable floor finish made of small chips of colored stone or marble embedded in cement and polished in place to a high glaze.

**Thickened edge slab**—A type of concrete floor slab foundation where the slab is thickened around the edge in lieu of a foundation.

**Threshold**—A strip of wood, stone or metal placed beneath a door.

**Tie**—Any structural member that binds together two or more members by counteracting a stress that tends to draw them apart.

**Tilt-up concrete panels**—Concrete wall sections that are cast horizontally and tilted or lifted into building position.

**Trim**—1) The wooden portions of a plastered room, such as the doors, windows, wainscotting, and molding, or the corresponding portions of a room finished otherwise than with plaster, 2) the contrasting elements on the exterior of a building which serve no structural purpose but are intended to enhance its appearance; e.g., the cornice, occasionally, the hardware of a house, such as locks, hinges, doorknobs, etc.

**Trowel finish**—The surface of concrete finished by smoothing with a trowel.

**Truss**—Any of various structural frames based on the geometric rigidity of the triangle and composed of members subject only to longitudinal compression and tension; rigid under anticipated loads, spans large area without interior support, i.e., Bowstring, Cambered, Flat Roof, Sawtooth, Scissors and Triangular.

**Unit heat**—Heat produced by factory-built, gas or electric fired heater, which contain a fan to direct heat to a specific area.

Valley—A sloping line along which two roof surfaces meet to form an external angle or less than 180 degrees.

**Vapor barrier**—Material used to retard the passage of vapor or moisture into walls and floors, thus preventing condensation.

G-25 Revised 12/10

**Veneer**—A thin ornamental or protective facing which does not add appreciably to the strength of the body to which it is attached.

**Vent (ventilator)**—Allows air to circulate in areas susceptible to dampness or condensation. (Basement, foundation, attic, roof and eave.)

**Waffle pan construction**—Flat, reinforced concrete slab foundation with a grid of projections on its lower surface to give additional rigidity. Used when bearing capacity of soil is poor or not firm enough to support a plain flat slab foundation.

**Wainscot (or wainscoting)**—1) A wooden facing on the lower portion of a contrasting interior wall, 2) by extension, a facing of marble tile, or the like on the lower portion of interior walls.

Wall, bearing—A wall designed primarily to withstand vertical pressure in addition to its own weight.

**Wall, common**—A wall owned by one party but jointly used by two parties, one or both are entitled to such use under the provisions of a lease.

**Wall, curtain**—A nonbearing wall which is supported by columns, beams or other structural members, and whose primary function is to enclose space.

Wall, partition—An interior bearing or nonbearing wall separating portions of a story.

**Wall, party**—A wall jointly used by two parties under easement agreement and erected at or upon a line separating two parcels of land held under different ownership.

**Wall, retaining**—A wall designed primarily to withstand lateral pressures of earth or other filling or backing deposited behind it after construction.

Waterproofing—To render impervious to water or dampness.

**Weep hole**—A series of small holes in a retaining wall or similar structure that permits the drainage of water through the wall and hence reduces the pressure against the wall.

G-26 Revised 12/10

## APPRAISAL TERMS

**Abandonment**—1) Cessation of the use of right of way or activity thereon with no intention to reclaim or use again. 2) The act of vacating real property and/or the leaving of fixtures or other attachments.

**Abstract**—To reduce a legal description of a property to another form; also, to identify a property from its legal description.

**Access**—1) The means or way by which a property is approached. 2) The means or method of entrance into or upon a property.

Access Rights—1) The right of ingress to and egress from a property which abuts upon an exiting street or highway. It is an easement in the street that is appurtenant to abutting property and is a private right as distinguishable from the rights of the public. It is well-established law in the United States that the right of access cannot be denied or unreasonably restricted unless other reasonable access is available or provided or compensation is awarded. 2) The right of a riparian owner to pass to and from the waters upon which the premises border.

## **Accrued depreciation**—See **Depreciation**.

Acre—A land measure of 160 square rods or 43,560 square feet.

**Actual Age**—The number of years elapsed since an original structure was built. Sometimes referred to as historical or chronological age.

**Aerial photo**—Airplane photography of entire U.S. land mass taken by Federal Government every few years. Available from County Agricultural Stabilization and Conservation Service Office.

**Age/Life Method**—A method of estimating accrued depreciation founded upon the premise that, in the aggregate, a mathematical function can be used to infer accrued depreciation from the age of a property and its economic life

**Agricultural property**—Land and improvements devoted to or best adaptable for the production of crops, fruits, timber and the raising of livestock.

**Air rights**—The right to inclusive and undisturbed use and control of a designated air space within the perimeter of a stated land area and within stated elevations. Such rights may be acquired for the construction of a building above the land or building of another, or for the protection of the light and air of an existing or proposed structure on an adjoining lot.

**Alley influence**—The enhancement to the value of a property rising out of the presence of an abutting alley, most generally applicable to commercial properties.

**Allocation**—The allocation of the appraised total value of the property between the land and improvements.

Allowance for Vacancy and Income Loss—That amount deducted from Potential Annual Gross Income to reflect the effect of probable vacancy and turnover, or non-payment of rent by tenants; commonly expressed as a percentage of Potential Annual Gross Income and then converted to a dollar figure, the percentage of vacancy and income loss is the complement of the occupancy ratio.

G-27 Revised 12/10

**Amenities**—In reference to property, the intangible benefits arising out of ownership; amenity value refers to the enhancement of value attributable to such amenities.

**Anticipation, principle of**—Affirms that value is created by the anticipation of future benefits. (Value may be defined as the present worth of all rights to future benefits.)

**Appraisal**—An estimate or opinion of value, usually in written form of the described property as of a specified date; may be used synonymously with valuation or appraised value.

**Appraiser**—One who estimates value. More specifically, one who possesses the expertise to execute or direct the execution of an appraisal.

**Appreciation**—Increased value of a property, in terms of money, from all causes. For example, or a property of any sort may appreciate as a result of inflation.

**Arm's-Length Sale**—A sale between two parties neither of whom is related to or under abnormal pressure from the other. See Market Value.

**Assemblage**—The combining of two or more continuous parcels into one ownership or use.

**Aesthetic value**—A value, intangible in nature, which is attributable to the pleasing appearance of a property.

**Azimuth**—The angle between true north or true south and an object. In surveying, it is measured clockwise from north.

**Balance, principle of**—Holds that value is created and maintained in proportion to the equilibrium attained in the amount and location of essential uses of real estate. The degree of value of a property is governed by the balance or apportionment of the four factors in production, land, labor, capital and management.

**Base price**—A value or unit rate established for a certain specified model, and subject to adjustments to account for variations between that particular model and the subject property under appraisement.

**Bearing**—1) The situation or horizontal direction of one point or object with respect to another, or to the points of the compass. 2) That portion of any member of a building that rests upon its supports.

**Blighted area**—A declining area or district characterized by structural deterioration and/or environmental deficiencies.

**Book value**—The capital amount of property shown on the books of an accountant. Usually, it is the original cost less reserves for depreciation plus additions to capital.

**Boring test**—A study of load-bearing qualities of subterranean surface by analysis of bore or drilling residue (core samples).

**Building Capitalization Rate**—A rate which includes return on and return of capital invested in improvements, separate, and apart from capital invested in the underlying land; used in the residual techniques which separate property income into components attributable to land and to improvements.

G-28 Revised 12/10

**Building Residual Technique**—A technique used to estimate the value of a property from a knowledge of normal net income, the discount rate, the remaining economic life of the property, the value of the land, the income stream attributable to the building, and the income stream attributable to the land. The technique estimates total value by discounting the income stream attributable to the building and adding the result to an independent estimate of the value of the land.

**Bundle of Rights Theory**—Ownership of a parcel of real estate embraces six rights. These include the right to buy; the right to sell it in whole or part; the right to bequeath; the right to lease; the right to use the real estate and the right to do none of these.

**Capitalization**—A mathematical procedure for converting the net income which a property is capable of producing into an indication of its current value.

Cash Flow Analysis—A study of the anticipated movement of money into or out of an investment.

**Central business district**—The center of the city in which the primary commercial, governmental and recreational activities are concentrated.

**Certificate of title**—A document usually given to a home buyer with the deed, stating that the title to the property is clear. It is usually prepared by an attorney or qualified person who has examined the abstract of title for the property. It is only an opinion that the title is good, not to be confused with title insurance.

**Change, principle of**—Holds that economic and social forces are constantly at work and because changes brought about by these forces affect real property. The appraiser views real property and its environment as in transition, observing evidence of trends which may affect the property in the future. The law of change is fundamentally the law of cause and effect.

**Chattel**—In law, any property other than a freehold or fee estate in land. Chattels are treated as personal property, although they are divisible into chattels real and chattels personal.

Comparables; comparable sales—Properties that have recently sold that are similar in important respects to a property being appraised. The sale price, and the physical, functional and locational characteristics of each of the properties are compared to the property being appraised in order to arrive at an estimate of value. By extension, the term comparables is sometimes used to refer to properties with rent or income patterns comparable to a property being appraised.

**Competition; principle of**—Hold that profit tends to breed competition and excess profit tends to breed ruinous competition.

**Component part-in-place method** —The application of the unit-in-place method to unit groupings or construction components. See **unit-in-place method**.

Condemnation—The act of government (federal, state, county, municipal), and of duly authorized units of government and public utility companies invested with the right of eminent domain, to take private property for public use and benefit, upon the payment of just compensation. It is the act of the sovereign in substituting itself in place of the owner and/or the act of taking all or a part of the rights of an owner.

G-29 Revised 12/10

**Condominium**—A form of fee ownership of whole units or separate portions of multi-unit buildings by statute which provides the mechanics and facilities for formal filing and recording of a divided interest in real property, where the division is vertical as well as horizontal. Fee ownership of units in a multi-unit property and joint ownership of the common areas. Not to be confused with "**Cooperative**."

**Conformity, principle of**—Holds that the maximum of value is realized when a reasonable degree of homogeneity, sociological as well as economic, is present. Thus, conformity in use is usually a highly desirable adjunct of real property, since it creates and/or maintains maximum value.

**Consideration**—The amount of money and other valuable goods or services upon which a buyer and a seller agree to consummate a sale.

**Consistent use**—Maintains that a property in transition to another use cannot be valued on the basis of one use for the land and another for the improvements.

**Contour line**—Outline of a figure, body, mass; lines representing such an outline as the edge of the water of a lake. A line on a topographic map or chart connecting the points on a land surface which have the same elevation.

**Contract rent**—Payment for the use of property as designated in a lease. Used to establish the fact that the actual rent designated, or contract rent, may differ from market rent.

**Contribution, principle of**—A valuation principle which states that the value of an agent of production or of a component part of a property depends upon how much it contributes to the value of the whole; or how much its absence detracts from the value of the whole. The Principle of Contribution is sometimes known as the Principle of Marginal Productivity.

**Corner influence**—The enhancement of the value of a property rising out of its corner location; most generally applicable to commercial properties.

**Cost approach**—One of the three traditional approaches to value by which an indication of the value of a property is arrived at by estimating the value of the land, the replacement or reproduction cost new of the improvement, and the amount of accrued depreciation to the improvement. The estimated land value is then added to the estimated depreciated value of the improvements to arrive at the estimated property value.

**Cost factor**—A factor or multiplier applied to a replacement or reproduction cost to account for variations in location and time, as well as for other elements of construction costs not otherwise considered.

**Cover crop**—A crop planted principally for the purpose of controlling wind or water erosion during the dormant season. It is normally plowed under and not harvested.

**Crop rotation**—The practice of alternating, usually on an annual basis, field crops, such as corn or wheat, with legumes in order to maintain or improve the structure and productivity of the soil.

**Cubic content**—The cubic volume of a building within the outer surface of the exterior walls and roof and the upper surface of the lowest floor.

**Cubic yard**—A measure of volume that is three feet wide, three feet high, and three feet deep. There are 27 cubic feet in a cubic yard.

G-30 Revised 12/10

**Curable depreciation**—Those items of physical deterioration and functional obsolescence that are economically feasible to cure and hence are customarily repaired or replaced by a prudent property owner.

**Deed**—A written instrument that conveys an interest in real property. A quit claim deed conveys the interest described therein without warranty of title. A trust deed conveys interest described therein to a trustee. A warranty deed conveys the interest described therein with the provisions that the freehold is guaranteed by the grantor, and the grantor's heirs or successors.

**Delinquent taxes**—Taxes remaining unpaid on and after a date upon which a penalty for nonpayment is normally attached.

**Depreciation**—Loss in value from all causes; may be further classified as physical, referring to the loss of value caused by physical deterioration; functional, referring to the loss of value caused by obsolescence inherent in the property itself; and economic, referring to the loss of value caused by factors extraneous to the property.

Accrued depreciation refers to the actual depreciation existing in a particular property as of a specified date.

Normal depreciation refers to that amount of accrued depreciation one would normally expect to find in buildings of certain construction, design, quality and age.

**Depreciation allowance**—A loss of value expressed in terms of a percentage of replacement or reproduction cost new.

**Depth factor**—A factor or multiplier applied to a unit land value to adjust the value in order to account for variations in depth from an adopted standard depth.

**Depth table**—A table of depth factors.

**Design factor**—A factor or multiplier applied to a computed replacement cost as an adjustment to account for cost variations attributable to the particular design of the subject property which were not accounted for in the particular pricing schedule used.

**Deterioration**—Impairment of structural condition evidenced by the wear and tear caused by physical use and the action of the elements, also referred to as physical depreciation.

**Drain tile**—A specially designed pipe used in a drainage system.

**Easement**—A non-possessing interest held by one person in land of another person whereby the first person is accorded partial use of such land for a specific purpose. An easement restricts but does not abridge the rights of the fee owner to the use and enjoyment of the easement holder's rights. Easements fall into three broad classifications: surface easements, subsurface easements and overhead easements.

**Economic life**—The life expectancy of a property during that it can be expected to be used profitably.

**Economic obsolescence**—Loss in value of a property (relative to the cost of replacing it with a property of equal utility) that stems from factors external to the property. For example, a buggy-whip factory, to the extent that it cannot be used economically for anything else, suffers substantial economic obsolescence since automobiles have replaced horse drawn buggies.

G-31 Revised 12/10

**Economic rent**—The rent which a property can be expected to bring in the open market as opposed to contract rent which is the rent the property is actually realizing at a given time. Also called market rent.

**Effective age**—The typical age of a structure equivalent to the one in question with respect to its utility and condition. Knowing the effective age of an old, rehabilitated structure or a building with substantial deferred maintenance is generally more informative than knowing its chronological age.

**Effective depth**—In reference to property valuation, that depth, expressed in feet, upon which the selection of the depth factor is based.

**Effective gross income** —The estimated gross income of a property less an appropriate allowance for vacancies and collection losses.

**Effective valuation date**—In reference to a revaluation program, the date as of which the value estimate is applicable.

**Eminent domain**—The right by which a sovereign government, or some person acting in its name and under its authority, may acquire private property for public or quasi-public use upon payment of reasonable compensation and without consent of the owner. The right or power of the government to take private property for public use upon making just compensation.

**Encroachment**—The displacement of an existing use by another use.

**Engineering breakdown**—A method of estimating accrued depreciation under which separate estimates are made for the individual components and then totaled.

**Environmental deficiency**—A neighborhood condition such as adverse land uses, congestion, poorly designed streets, etc. operating to cause economical obsolescence and, when coupled with excessive structural deterioration, blight.

**Escheat**—Reversion of property to the state when the owner dies without leaving a will or heirs.

**Excessive frontage**—Frontage because of the particular utility of the lot does not add value to the lot.

**Exchange value**—The value, in terms of money, of a commodity to persons generally; as opposed to use value of a specific person.

**Exempt property**—Property not subject to general property taxation.

**Feasibility Analysis**—A study of the cost-benefit relationship of an economic endeavor.

**Fee appraisal**—Appraisals of property one at a time for a fee.

Fee simple—In land ownership, complete interest in a property, subject only to governmental powers.

**Flood plain**—The nearly flat surfaces along the courses of rivers and streams that are subject to overflow and flooding.

Functional depreciation/obsolescence—See depreciation.

G-32 Revised 12/10

**Functional utility**—The composite effect of a property's usefulness and desirability upon its marketability.

**General property**—All taxable real and personal property except that which is taxed under chapters 76 and 77. It includes manufacturing property subject to s. 70.995, Stats., but does not include exempt property, private forest croplands, woodland tax law lands, or public lands.

**Goodwill**—An intangible, saleable asset arising from the reputation of the business and its relation with its customers as distinguished from the value of the physical plant and its stock.

**Government lots**—Those land areas which, because of location of size, could not be divided into sections and quarters under government survey. Such tracts usually lie along the edge of rivers or lakes and extend from the waterline to the first section boundary.

Government survey—A ground survey authorized by the Continental Congress in 1785 and by subsequent congressional acts, encountered in Florida, Alabama, Mississippi, and all states (except Texas) north of the Ohio or west of the Mississippi Rivers. The land is divided into townships approximately six miles square, each township normally containing 36 sections and each section normally containing 640 acres.

**Grade**—The classification of an improvement based upon certain construction specifications, and quality of materials and workmanship.

**Grade factor**—A factor or multiplier applied to a base grade level for the purpose of interpolating between grades or establishing an intermediate grade.

**Grantee**—A person to whom property is transferred and property rights are granted by deed, trust instrument, or other similar documents.

**Grantor**—A person who transfers property or grants property rights by deed, trust instrument, or other similar documents

Gross area—The total floor area of the building measured from the exterior of the walls.

**Gross income**—In reference to property valuation the scheduled annual income produced by the property.

Gross income multiplier—A multiplier by which gross income of a property is multiplied and its value estimated.

Gross sales—The total amount of invoiced sales before making any deductions for returns, allowances, etc.

**Ground lease**—A document entitling the lessee certain specified rights relating to the use of the land.

**Ground rent**—Net rent from a ground lease; that portion of the total rent which is attributable to the land only.

**Highest and best use**—A concept in appraisal and assessment law requiring that each property be appraised as though it were being put to its most profitable use, given probable legal, physical and financial constraints.

**Horizon**—A layer of soil approximately parallel to the land surface with more or less well-defined characteristics that have been produced through soil building processes.

G-33 Revised 12/10

**Income approach**—One of the three traditional approaches to value which measures the present worth of the future benefits of a property by the capitalization of its net income stream over its remaining economic life. The approach involves making an estimate of the potential net income the property may be expected to yield, and capitalizing that income into an indication of value.

**Income property**—A property primarily used to produce a monetary income.

Increasing and decreasing returns—A valuation principle stating that when successive increments of one or more factors of production are added to fixed amounts of the other factors there is a resulting enhancement of income (in dollars, benefits, or amenities), initially at an increasing rate to a point of maximum return and then decreasing until eventually the increment to value becomes increasingly less than the value of the added factor (or factors). The Principle of Increasing and Decreasing Returns is sometimes known as the Principle of Diminishing Returns or the Principle of Variable Proportions.

**Incurable depreciation**—Elements of physical deterioration or functional obsolescence which either cannot be corrected; or if possible to correct, cannot be corrected except at a cost in excess of their contribution to the value of the property.

**Industrial park**—A subdivision designed and developed to accommodate specific types of industry.

**Industrial property**—Land, improvements, and/or machinery used or adaptable for use in the production of goods either for materials, or by changing other materials and products i.e., assembling, processing and manufacturing as well as the supporting auxiliary facilities.

**Influence factor**—A factor serving to either devalue or enhance the value of a particular parcel of land, or portions thereof, relative to the norm for which the base unit values were established; generally expressed in terms of a percentage adjustment.

**Institutional property**—Land and improvements used in conjunction with providing public services and generally owned and operated by the government or other non-profit organizations, hospitals, schools, prisons etc. Such property is generally exempt from paying property taxes.

**Interest**—The premium paid for the use of money; the interest rate usually incorporates a risk factor, a non-liquidity factor, a time-preference factor, an inflation factor and potentially others, too.

**Investment analysis**—A study reflecting the relationship between acquisition price and anticipated future benefits of a real estate investment.

**Irrigation**—The artificial application of water to the soil for full crop production when the rainfall is not sufficient at the time of need, or in arid regions.

**Joint tenancy**—Refers to the situation where two or more individuals own inseparable interest in a parcel of real property, i.e., an individual does not own a particular part of a property, but owns a proportionate share of the entire property. The ownership interests of each individual expire with the individual's demise and cannot be transferred through a will, except in the case of the last survivor (the right of survivorship).

**Land classification**—The classification of land based upon its capabilities for use; and/or production.

**Land contract**—A purchase contract wherein the grantee takes possession of the property with the grantor retaining the deed to the property until the terms of the contract are met as specified.

G-34 Revised 12/10

Land residual technique —Land valuation technique which requires the value of the building(s) to be known; the value of the land can then be indicated by capitalizing the residual net income remaining after deducting the portion attributable to the building(s).

**Landscaping**—Natural features such as lawns, shrubs, and trees added to a plot of ground or modified in such a way to make it more attractive.

**Land use restrictions**—Legal restrictions regulating the use to which land may be put.

Lean-to—A small structure with a single pitched roof, usually erected against an outside wall of a larger structure.

**Lease, lessor**—A written contract by which one party (**lessor**) gives to another party (**lessee**) the possession and use of a specified property, for a specified time and under specified terms and conditions.

**Leased fee**—A property held in fee with the right of use and occupancy conveyed by lease to others. A property consisting of the right to receive ground rentals over a period of time, plus the right of ultimate repossession at the termination of the lease.

**Leasehold**—The interests in a property associated with the lessee (tenant).

**Leasehold improvements**—Additions, renovation and similar improvements made to a leased property by the lessee.

**Leasehold value**—The value of a leasehold; the difference between the contractual rent and the currently established economic or market rent.

**Legal description**—A description of a parcel of land that serves to identify the parcel in a manner sanctioned by law.

**Lessee**—One who possesses the right to use or occupy a property under lease agreement; a tenant.

**Lessor**—One who holds title to and conveys the right to use and occupy a property under lease agreement; a landlord.

**Life estate**—An interest in property that lasts only for a person's lifetime; thus the person in question is unable to leave the property to that person's heirs.

**Lister**—A field inspector whose principle duty is to collect and record property data (**not an appraiser**). Also referred to as a **data collector**.

**Management fee**—As an item of expense, the sum paid or the amount equivalent to the value of management service.

**Market Analysis**—A study of real estate market conditions for a specific type of property.

Market data approach—One of the three traditional approaches to value by which an indication of the value of a property is arrived at by compiling data on recently sold properties which are comparable to the subject property and adjusting their selling prices to account for variations in time, location and property characteristics between the comparables and the subject property.

G-35 Revised 12/10

Market rent—The rental income a property would most probably command on the open market as indicated by current rentals being paid for comparable space (as of the effective date of appraisal). This is preferred to the term "Economic Rent" which has traditionally been used in appraisal analysis, even though both are currently considered synonymous.

**Market value** -- According the *Uniform Standards of Professional Appraisal Practice*, the definition of market value is the most probable price which a property should bring in a competitive and open market under all conditions requisite to a fair sale, the buyer and seller each acting prudently and knowledgeably, and assuming the price is not affected by undue stimulus. Implicit in this definition is the consummation of a sale as of a specified date and the passing of title from seller to buyer under conditions whereby:

- 1. Buyer and seller are typically motivated;
- 2. Both parties are well informed or well advised, and acting in what they consider their own best interests;
- 3. A reasonable time is allowed for exposure in the open market;
- 4. Payment is made in terms of cash in U.S. dollars or in terms of financial arrangements comparable thereto; and
- 5. The price represents the normal consideration for the property sold unaffected by special or creative financing or sales concessions granted by anyone associated with the sale.

Metes and bounds—Angles and distances; a description of a parcel of land accomplished by beginning at a known reference point, proceeding to a point on the perimeter of the property being described, and then tracing the boundaries until one returns to the first point on the perimeter, usually a corner. The angles are described by reference to points of the compass, and the distances are described in feet or chains; curves are treated as arcs on a circle.

**Mineral rights**—The right to extract subterranean deposits such as oil, gas, coal and minerals as specified in the grant.

**Minimum rental**—The portion of the rent in a percentage lease that is fixed.

**Modeling method**—A method of computing the replacement or the reproduction cost of an improvement by applying the cost of a specified model and adjusting the cost to account for specified variations between the subject improvement and the model.

**Modernization**—Corrective action taken to update a property so it conforms to current standards.

**Mortgage, mortgagee, mortgagor**—A legal document that an owner of a property (**mortgagor**) pledges the property to a creditor (**mortgagee**) as security for the payment of a debt.

**Neighborhood**—A geographical area exhibiting a high degree of homogeneity in residential amenities, land use, economic and social trends and housing characteristics.

**Neighborhood trend**—Stages in the life cycle of a neighborhood the **improving stage** characterized by development and growth; the **static stage** characterized by a leveling off of values; and the **declining stage** characterized by infiltration and decay and revitalization.

**Net income**—The income remaining after deducting allowable operating expenses from effective gross income.

G-36 Revised 12/10

**Net lease**—A lease wherein the lessee assumes to pay certain applicable operating expenses related to the cost of ownership.

**Non-conforming use**—A use which, because of modified or new zoning ordinances, no longer conforms to current use regulations, but is nevertheless upheld to be legal as long as certain conditions are adhered to.

**Observed depreciation**—Loss in value that is discernible through physical observation by comparing the subject property with a comparable property that is either new or capable of rendering maximum utility.

**Obsolescence**—A diminishing of a property's desirability and usefulness brought about by either functional inadequacies or over-adequacies inherent in the property itself, or adverse economic factors external to the property. Refer to functional depreciation and economic depreciation.

**Occupational tax**—A tax/charge on a particular trade or profession, paid and collected in the same manner as taxes on personal property; not a general property tax.

**Omitted property**—Real or personal property not assessed in any of the 2 previous years and entered on the assessment roll once for each previous year of omission. The value affixed by the assessor is what it should have been assessed at in the year of omission according to the assessor's best judgment.

**Operating expenses**—The fixed expenses, operating costs and reserves for replacements required to produce net income and are deducted from effective gross income in order to arrive at net income.

**Operating income**—Income derived from the general operation of a business. Not synonymous with net profit, but rather indicates a stage in profit-and-loss account where all direct costs of operation and all direct income from operation have been taken into account and nothing else.

**Overall rate**—A capitalization rate representing the relationship of a net income of a property to its value it contains, in their proper proportions, the elements of both the land and the building capitalization rates.

Parcel—Piece of land held in single ownership.

**Parcel count**—The number of assessments of land/improvements by class on the assessment roll.

**Parcel identification number**—An identification number assigned to a parcel of land to uniquely identify that parcel from any other parcel within a given taxing jurisdiction.

**Parent material**—The unconsolidated mass from which the soil profile develops.

**Pasture**—Land devoted to the production of tame or native forage that is harvested directly by livestock.

**Percentage lease**—A type of lease where the rental is based on a percent of income (gross/net) usually with a guaranteed base rental.

**Percolation**—The term is used to describe the seepage of water through soil; the ability of soil to absorb water or other liquid as effluent from a septic system.

**Permeability**—A term used to discuss the behavior of water in soil. A soil easily permeated by water would be friable, deep, and without dense or compacted horizons restricting free movement of water.

Personal property—All goods, wares, merchandise, chattels and (see s. 70.04, Stats.) effects of any nature

G-37 Revised 12/10

or description having any real or marketable value and not included in the term real property. It also includes toll bridges; private railroads and bridges; saw logs, timber, and lumber either upon land or floating; steamboats, ships, and other vessels whether at home or abroad; ferry boats including the franchise for running them; ice cut and stored for use, sale, or shipment; manufacturing machinery and equipment defined in s. 70.11(27), Stats.; and entire property of companies defined in s. 76.02(8), Stats., located entirely within one municipality.

**Plat**—A map intended to show the division of land into lots or parcels. Upon recordation with the appropriate authorities, land included in the plat can be legally described by reference to the plat, omitting a metes-and-bounds description.

**Plat book**—A record showing the location, size and name of owner of each plot of land in a stated area.

**Police power**—The right of government to limit the exercise of property rights in real estate, without compensation, provided the limitation is not specific to one parcel. The limitation is to serve the interest of public health, public safety, public morals and the general welfare.

**Present worth**—The current monetary value. It is the discounted value of aggregate future payments.

**Principal meridians**—Boundary lines indicating the rectangular survey system of the continental United States. Farmland description is by rectangular survey.

**Productivity**—1) The capacity of a soil to produce crops under the environment where it occurs and under a specified system of management. 2) The amount of goods produced by labor, or other factors of production, per unit of time. 3) The net value of the services provided by space. Productivity is a direct function of use.

**Progression; principle of**—Indicates the value of a lessor object is enhanced by association with better objects of the same type.

**Property inspection**—A physical inspection of a property for the purpose of collecting and/or reviewing property data.

**Quantity survey method** —A method of computing the replacement or the reproduction cost of an improvement by applying unit costs to the actual or estimated material and labor quantities and adding an allowance for overhead, profit and all other direct and indirect construction costs.

**Quarter (Section)**—In public land survey, it is a division of a section containing 640 acres, the quarter being 160 acres.

**Range**—One of a series of government survey lines extending due north and south at six-mile intervals and are numbered east or west from the principal meridian. These form the east and west boundaries of townships.

**Real estate**—The physical land and appurtenances affixed thereto; often used synonymously with real property.

G-38 Revised 12/10

**Real property**—The terms "real property" and "real estate" shall include the land and all buildings and improvements thereon, and all fixtures and rights and privileges appertaining thereto, except that for the purpose of time-sharing property as defined in s. 707.02(32), real property does not include recurrent exclusive use and occupancy on a periodic basis or other rights, including, but not limited to, membership rights, vacation services and club memberships.

**Recapture rate**—The rate at which an investment is returned to the investor. The annual amount which can be recaptured (or allocated for future recapture), divided by the amount of the original investment.

**Reconciliation**—The process by which the appraiser evaluates, chooses and selects from among two or more alternative conclusions or indications to reach a final value estimate.

**Regression**—The measurement of the closeness with which two or more variables are associated.

**Remaining economic life**—The number of years remaining in the economic life of the structure or structural component, as of the date of the appraisal.

**Rent**—The amount paid for the use of a capital good. See **economic rent**.

**Replacement cost**—The current cost of reproducing an improvement of equal utility to the subject property; it may or may not be the cost of reproducing a replica property.

**Reproduction cost**—The current cost of reproducing an improvement having exactly the same characteristics as the improvement in question.

**Reserve for replacements**—A reserve established to cover renewal and replacements of short-lived items that will not last for the remaining economic life of a property.

**Residential property**—Vacant or improved land devoted to or available primarily as a place to live.

**Restrictive covenant**—A private agreement restricting the use and occupancy of real estate that is a part of the conveyance and is binding on all subsequent purchasers. Such covenants may have to do with control of lot size, setback and/or placement of buildings, architecture and cost of improvements.

**Right of way**—The privilege which one person or persons particularly described, may have of passing over the land of another in some particular line. Usually, an easement over the land of another. The term is used to describe a strip of land used for railroad and highway purposes, for pipe or pole lines and for private or public passageways.

**Sales ratio study**—A statistical analysis of the distribution of assessment ratios of a sample of recent sales made for the purpose of drawing inferences regarding the entire population of parcels from which the sample was abstracted.

**Salvage value**—The price one would be justified in paying for an item of property to be removed from the premises and used elsewhere.

**Scarcity value**—Value caused by a demand for a good when the supply cannot be increased. Antique furniture is an example.

**Scrap value**—The price for a part of a property for sale and removal from the premises for the reclamation of the value of the basic material itself, such as copper.

**Section**—In public lands survey, one of the 36 sections, each a mile square, that each township is divided.

G-39 Revised 12/10

**Set-back**—The term refers to zoning regulations designating the distance a building must be set-back from the front property line, or the height at which the upper floors of a building are recessed, set-back from the face of a lower structure. In tall buildings there may be more than one set-back.

**Site**—A parcel of land that is improved to the extent that it is ready for use for the purpose it is intended.

**Site development costs**—All costs incurred in the preparation of a site for use.

**Slope**—The inclination or deviation of a surface from the horizontal; the grade. The degree of inclination usually expressed as a percentage, in highway usage it refers to the graded area beyond the shoulder area extending to natural and undistributed ground.

**Software**—1) Computer programs. 2) Those parts of a computer system that are not machinery or circuits; procedures and possibly documentation are included along with programs.

**Soil erosion**—The wearing or carrying away of the topsoil by running water or wind.

**Soil productivity**—The capacity of a soil to produce crops under the environment where it occurs and under a specified system of management.

**Soil profile**—A vertical section of the soil through all its horizons and extending into the parent material.

**Soil series**—A grouping of soils having the same character of profile; the same general range in color, structure, consistence, sequence of horizons, and the same conditions of relief and drainage; and of common or similar origin (parent material) and mode of formation.

**Soil survey report**—A written report with a soil map, describing the areas surveyed, the characteristics and capabilities for use of the soil types and phases shown on the map, and the principal factors responsible for soil development.

**Soil type**—A soil that, throughout its full extent, has relatively uniform texture in addition to the soil series characteristics.

**Sound value**—The depreciated value of an improvement.

**Sound value estimate** —An estimate of the depreciated value of an improvement made directly by comparable condition, desirability and usefulness without first estimating its replacement cost new.

**Standard depth (base lot)**—The lot depth selected as the norm against which other lots are to be compared, generally the most typical depth.

**Statistics**—The science of studying numerical data systematically and of presenting the results usefully. Two main branches exist: descriptive statistics and inferential statistics.

**Stratify**—To divide, for purposes of analysis, a sample of observations into two or more subsets according to some criterion. The criterion is most often, but not necessarily, a threshold value for a single variable. Houses could be stratified on the basis of whether they were brick or frame, more or less than 1,000 square feet and so on

**Sublease**—See **lease**, the lessee in a prior lease becomes a lessor in a sublease.

G-40 Revised 12/10

**Substitution, principle of**—A valuation principle that states that a prudent purchaser would pay no more for real property than the cost of acquiring an equally desirable substitute on the open market. The Principle of Substitution presumes that the purchaser will consider the alternatives available, that the individual will act rationally or prudently on the basis of the information about those alternatives, and that time is not a significant factor. Substitution may assume the form of the purchase of an existing property, with the same utility, or of acquiring an investment which will produce an income stream of the same size with the same risk involved in the property in question.

**Super adequacy**—A greater capacity or quality in the structure or one of its components than the prudent purchaser or owner would include or would pay for in the particular type of structure under current market conditions.

**Supply and demand, principle of** —A valuation principle stating that market value is determined by the interaction of the forces of supply and demand in the appropriate market as of the date of the appraisal.

**Surplus productivity; principle of**—States the net income remaining after the cost of the agents of production, (land, labor, capital and management) has been paid is considered surplus productivity.

**Tangible property**—Property that, by its nature, is susceptible to the senses. Generally the land, fixed improvements, furnishings, merchandise, and other items used in carrying on an enterprise.

**Template**—A transparent plastic instrument calibrated with various sized squares and rectangles (representing 2 acres, 5 acres, 10 acres, 40 acres, etc.) used for measuring acreage on aerial photographs.

**Tenancy**—The nature of tenure. The holding of property by any form of title. A lease or right to occupy for years; for a definite period, as one year and six months; at will, being ended at any time by landlord; at sufferance, when tenant remains after expiration of the lease; or for life, the right to occupy for one's life.

**Tenancy in common**—The holding of property by two or more persons each of whom has an undivided interest which upon their death, passes to their heirs and not to the survivor or survivors.

**Tenancy in severalty**—An ownership interest in real estate by one owner.

**Tier**—A row of townships, running east and west, lying between any two consecutive township lines, comprising an area six miles wide.

**Tillable land**—Land suitable for growing annual crops requiring plowing, harrowing, planting, cultivating and harvesting as distinguished from land on a farm not so adapted, as marsh or swampland and wood lots.

**Title**—Evidence of ownership, typically in written form. Title passes when a deed is accepted by the grantee.

**Topographic map**—A map charting natural and manmade features and surface vegetation of an area of the earth's surface. The map uses contour lines, symbols, tinting, and shading to show these features.

**Topography**—The relief features or surface configurations of an area, such as hills, valleys, slopes, lakes and rivers. Surface gradations are classified as: compound slope, gently sloping land, hilly land, hogwallows, hummocks, rolling land, steep land, undulating land and very steep land.

**Trended historical cost**—The use of cost factors (time-location) to bring historical cost to current cost levels.

G-41 Revised 12/10

Unimproved land—Vacant land, a parcel without an improvement value.

**Unit cost or price**—The price or cost of one item of a quanity of similar items.

**Unit-in-place method**—A method of cost estimating in which all direct and some of the indirect costs of each individual construction component (such as foundation walls) are specified in appropriate units (such as area, volume, or length), multiplied by an estimate of quantity required by the particular structure, and added to obtain an estimate of the cost of the structure.

Use density—The number of buildings in a particular use per unit of area, such as a density of so many apartment units per acre.

Use value—The actual value of a commodity to a specific owner, as opposed to its value in exchange.

**Useful life**—The period of time over which the structure may reasonably be expected to perform the function for which it was designed or intended.

**Vacancy**—An unrented unit of rental property.

**Vacant land**—Unimproved land; a parcel for which there is no improvement.

**Valuation**—The process or business of appraising, of making estimates of the value of something. The value typically required to be estimated is market value.

Valuation principles—Economic principles or laws concerning value which are applicable in the valuation of real property. Significant ones include: anticipation, supply and demand, change, substitution, highest and best use, increasing and decreasing returns, competition, contribution, and conformity.

Value—The quantity of one thing that can be obtained in exchange for another; the ratio of exchange of one commodity for another, e.g., one bushel of wheat in terms of a given number of bushels of corn; thus, the value of one thing may be expressed in terms of another. Money is the common denominator by which real property value is usually measured. Value also depends upon the relation of an object to unsatisfied needs; i.e., scarcity of supply and demand. Value is the present worth of future benefits arising out of ownership to typical users or investors.

**Warranty deed**—A deed conveying to the grantee title to the property free and clear of all encumbrances except those stated in the deed itself.

**Water frontage**—Land abutting on a body of water.

**Woodland**—Land that is fairly densely covered with trees.

**Zoning**—The public regulation of the character and intensity of the use of real estate through employment of police power. This is accomplished by the establishment of districts or areas in each of which uniform restrictions relating to improvements, structure heights, areas, bulk, density of population, and other limitations are imposed upon the use and development of private property.

G-42 Revised 12/10

# **APPENDIX**

	Page
Compound Interest Tables	A-2
Tables of Weights and Measure	
Linear Measure	A-9
Surveyor's Linear Measure	A-9
Square Measure	A-9
Cubic Measure	A-9
Angles and Arcs	A-9
Other Measurements	
Hay Measure	
Grain Measure	
Capacity of Cylindrical Tanks	
Conversion of Cubic Measure into Gallons and Bushels	
Contents of Corn Crib	
Approximate Capacity of Round Silos	
Legal Weight of Various Commodities Per Bushel	A-11
Sources of Information, Maps, and Publications	
Equalization Districts and Addresses	A-12
Manufacturing Districts and Addresses	
Sources of Information within the Department of Revenue	
Other Sources of Information	
State Vocational, Technical, Adult Education District Offices	
Sources of Maps	
Sources of Publications	
Cost Manuals and Services	
Other Suggested Publications	A-24
A Standard System of Identifying and Coding Local Assessment Classification	A-28
Percent Change	A-33
Interpolation	A-33
Extrapolation	A-35
Cash Equivalent Financing	A-35
Website Links	A-49
Acronyms	A-51

#### COMPOUND INTEREST TABLES

Compound interest tables are used in the direct sales comparison and income approaches. The tables are used for the conversion of cash equivalency in the direct sales approach and the determination of the capitalization rate in the income approach. An explanation of the derivation of these factors can be found in many mathematical, economic and appraisal texts. The following information will describe: (1) the six compound interest factors; (2) the relationship between the factors; and, (3) the determination of values using a financial calculator.

The basic tenet of compound interest is that interest payments left on deposit earn interest themselves. The original principal is increased by the amount of interest earned during the term of deposit; and, that interest amount will also earn interest during the subsequent terms of the deposit. This "compounding" of the principal by the earned interest is the basic principle from which each of the six compound interest factors are derived.

The six compound interest factors are often compiled into a table calculated on an expressed interest rate (e.g., 5-1/4%, 8%, 10-1/2%) over a range of years for a specified term (e.g., annual. semi-annual, quarterly, monthly). A conventional format is to arrange the values for the factors into six columns. Although the interest rate is always expressed as an annual rate, it is important to note that the calculations to determine the tabular factors use the appropriate periodic interest rate. For example, the calculations for a monthly table at an annual interest rate of 9%, use the monthly rate of .0075 (.09/12) instead of the .09 annual interest rate and the term is expressed in the number of months instead of the number of years.

The factors displayed in columns one through three address the future value of the given amount. The factors displayed in columns four through six address the present worth of the given amount. Examples of monthly tables at rates of 8%, 9%, and 10% are shown at the end of this section. Factors from these three tables are referred to in the previous cash equivalency adjustment problems and will be used in the Illustrations that follow. The formulas used to develop the tables are also described although a working knowledge of them is not necessary in order to use the tables.

#### **Column One:**

**Future Value Of \$1 At Interest** - The total amount available in the future from the deposit of one dollar today. The total includes the initial deposit and the interest earned. The factor is calculated by adding the periodic interest rate (I) to the one dollar (1) and then raising that quantity by a power (n) that is equal to the number of terms in the deposit:  $(1+I)^n$ . For example, one dollar deposited for five years at an annual rate of 9%, paid monthly, has a future value of \$1.57 at the end of the 60 month term:  $(1+.0075)^{60} = 1.565681$ . Note that both the interest rate and the term of the deposit in this example are expressed in monthly quantities. The formula for column one is the basis for calculating all six compound interest tables.

This future value of 1.565681 in the above example may be obtained in several ways: by using column one of the 9% monthly compound interest table; by using the  $(1+I)^n$  formula; or, by using a financial calculator. Financial calculators typically have the following special function keys: n = number of terms; I = interest rate; PV = present value; FV = future value; and, PMT = amount of the payment. By entering the appropriate interest rate, term, and present value (I, n, PV), a financial calculator can be used to determine the future value (FV) for a column one factor. The calculator's handbook will explain the proper way to use these keys.

The future value of a deposit of \$2,500 made under the same conditions stated above, can be determined by multiplying the factor (1.565681) by the amount of the principal (\$2,500). The \$2,500 will be worth \$3,914.20 at the end of the 60 month term:  $\$2,500 \times 1.565681 = \$3,914.20$ . The future value can also be determined by using 2500 as the amount of the PV entry on a financial calculator (the I and n entries remain the same). The use of a financial calculator will save a step in the calculations, as opposed to using the formula method, since it is not necessary to first calculate the column one factor and then multiply that value by the principal amount in order to obtain the future worth of the deposit.

It is important to apply the appropriate interest rate and term in these calculations whether the future value is being determined by use of the compound interest table, the formula, or a financial calculator. For example, if the 9% interest in the above calculations is paid annually instead of monthly, the column one factor will be lowered to 1.538624 and the \$2,500 deposit will be worth \$3,846.56 at the end of five years since the factor will now be based on the calculation of  $(1+.09)^5$ . The factors in column one are reciprocals of the factors in column four, the present value of reversion. The reciprocal of a given quantity is the result of dividing 1 by that quantity. The reciprocal of x is equal to 1/x.

#### **Column Two:**

**Accumulation Of 1 Pe r Period** - Instead of having just the original deposit of one dollar compounding interest, as in the column one situation, one dollar is added to the deposit at the end of each term. Column two calculates the future worth of the deposit in this situation.

To calculate the future value of 1 for the column two factor, one dollar (1) is subtracted from the basic formula (since the deposits are made at the end of the terms); and, the remainder is divided by the periodic interest rate:  $[(1+I)^n - 1]/I$ . Expanding on the column one example, if one dollar is deposited each month for 60 months, the future value of 1 will be \$75.42: (1.565681 - 1)/.0075 = 75.424136.

Again, the use of a financial calculator is much more convenient. In addition to making entries for the term and interest, only a payment entry (PMT) needs to be made to determine the future value (FV). A deposit of \$50 per month for five years at an annual interest rate of 9%, paid monthly, will have a future value of \$3,771.21 at the end of the 60 months. Making entries on a financial calculator for n, I, and PMT in order to calculate FV, is an easier process than having to first determine the column two factor (75.424136), and multiplying it by the amount of the payment (\$50) to determine the future value of \$3,771.21. The value for the column two factor obtained from a table must be multiplied by the payment amount in order to calculate the future value. The factors in column two are reciprocals of the factors in column three, the sinking fund factor.

#### **Column Three:**

**Sinking Fund Factor** - The amount that must be deposited in order to accumulate one dollar at the end of the term, given the interest rate, is the factor shown in column three. This factor is the reciprocal of column two; therefore, it is calculated by dividing the periodic interest rate by the remainder of one subtracted from the basic formula:  $1/[(1n+1)^n - 1]$ .

How much must be deposited each month in order to accumulate \$1,000 at the end of three years given an 8% annual interest rate? From the compound interest table or by the calculation of the formula, the Sinking Fund Factor is .02467. Multiplying the factor by \$1,000 shows that \$24.67 must be deposited each month in order to accumulate the desired amount. Monthly deposits of \$24.67, plus the interest earned, will accumulate \$1,000 at the end of three years.

Determining this value on a financial calculator requires entries for n, I, and FV. The FV entry will be the desired amount (1000) to be accumulated at the end of the period. The PMT is the value to be determined. The use of \$24.67 as the PMT entry in a column two calculation, illustrates the reciprocal relationship between columns two and three, as that calculation will derive a future value of \$1,000.01.

#### **Column Four:**

**Present Value Of Reversion** - The present worth of one dollar that will be obtained at a future date, is the factor shown in column four. That future dollar is discounted by the given interest rate for the time between the present and its future date of collection. This factor is the reciprocal of the future value of one and can be calculated by determining the reciprocal of column one's factor:  $1/(1+I)^n$ .

A property estimated to be worth \$20,000 in three years, is currently worth how much given an 8% annual interest rate, paid monthly? From the compound interest table, or by calculation of the formula, the column four factor is .787255. Multiplying this value by the \$20,000 future worth, indicates a present value of \$15,745.10.

A financial calculator can determine this present value (PV) with n, I, and FV entries. The FV entry for this example will be the \$20,000 future worth of the property. The indicated PV of \$15,745.10 can be used with entries for n and I to determine a future value for the property in a column one calculation. This again illustrates the reciprocal relationship between columns one and four.

#### **Column Five:**

**Present Worth Of 1 Per Period** - The present value of the deposit needed in order to receive one dollar per period for a given number of periods, at a given interest rate, is the factor shown in column five. This factor is calculated by dividing the remainder of one subtracted from the basic formula by the product of the periodic interest rate multiplied by the basic formula:  $[(1+1)^n - 1]i(1+1)^n$ .

What amount must be deposited today, given a 9% interest rate, in order to receive \$50 per month for three years? The formula and the compound interest table will show a column five factor of 31.446805. Multiplying this factor by the desired payment of \$50 shows that the percent value of the deposit is \$1,572.34.

The financial calculator needs entries for n, I, and PMT in order to calculate the present value (PV) for this case. Since the PMT entry is the desired \$50 per month, the use of a financial calculator will save time as opposed to calculating this value by use of the formula.

Column five factors were used in many of the cash equivalency problems in Chapter 7. The column five factors are the reciprocals of the column six factors, the installment to amortize.

#### **Column Six:**

**Installment To Amortize** - The factor shown in column six is the amount required to amortize the principal and interest in a given number of terms. This value can be calculated by dividing the product of the periodic interest rate multiplied by the basic formula, by the remainder of one subtracted from the basic formula:  $I(1+I)^n/[(1+I)^n-1]$ .

What monthly payment, given a 9% annual interest rate, will be required in order to repay a \$1,500 loan in three years? The formula and the compound interest table show a factor value of .031799. The multiplication of the loan amount by the factor results in a monthly payment amount of \$47.70.

Entries of n, I, and PV are needed on a financial calculator in order to determine the PMT. The reciprocal relationship between columns five and six can be shown by using \$47.70 as the PMT entry in a column five calculation. This will result in a PV of \$1,500.01.

The value of a financial calculator can be seen in the cash equivalency adjustment determinations discussed in Chapter 7. For example, in the Discounting Payments section, the property is purchased at a favorable 8% rate as opposed to the normal 10% rate, the present value (PV) adjustment for cash equivalency can be readily determined. The loan amount of \$75,000 is entered as the present value (PV); the term of the loan and the favorable interest rate are entered as n and I; and, a PMT can be determined. The normal interest rate (I) can then be entered (no need to re-key the value for n) and the cash equivalent value of financing (PV) can then be determined. These few entries will obtain the same results (with minor rounding variations) as the step-by-step calculations shown in the discounting payments section.

#### **Summary:**

The ability to use compound interest tables is essential to the solution of many income approach and direct sales comparison approach problems. The cash equivalency problems show the importance of the tables. Deriving the formulas is not necessary in order to use the tables or a financial calculator. The use of the compound interest tables is not complicated, but the assessor should be careful to select the table (monthly, quarterly, annually) that reflects the conditions of the problem.

## **COLUMN RELATIONSHIPS**

This chart shows five ways that the compound interest table factors can be determined. The chart illustrates the relationships between the columns.

COLUMN 1	COLUMN 2	COLUMN 3	COLUMN 4	COLUMN 5	COLUMN 6
(1+I) <sup>n</sup>	$[(1+.I)^n - 1]/I$	I/[(1+I) <sup>n</sup> - 1]	1/(1+I) <sup>n</sup>	$[(1+I)^n -1]/$ $I(1+I)^n$	$I(1+I)^{n}/$ $[(1+I)^{n}-1]$
1/	1/	1/	1/	1/	1/
Col. 4	Col. 3	Col. 2	Col. 1	Col. 6	Col. 5
<u>Col. 6</u>	<u>Col. 1</u>	<u>Col. 6</u>	<u>Col. 3</u>	<u>Col. 2</u>	<u>Col. 1</u>
Col. 3	Col. 6	Col. 1	Col. 6	Col. 1	Col. 2
<u>Col. 2</u>	<u>Col. 5</u>	1/	<u>Col. 5</u>	<u>Col. 4</u>	<u>Col. 3</u>
Col. 5	Col. 4	Col. 5 x Col. 1	Col. 2	Col. 3	Col. 4
Col. 6 x Col. 2	Col. 1 x Col.5	Col. 6 x Col.4	Col. 5 x Col. 3	1/ Col. 3 x Col. 1	Col. 1 x Col. 3

## COMPOUND INTEREST TABLES MONTHLY PAYMENTS INTEREST RATE - 8.00%

				1 .	1 <u>-</u>		
	1	2	3	4	5	6	
DEDVOD	13 (T) OF 61	A GOVERNMENT A FEVOLVA	an wrn i a	DD EGEN VE	DVI ODD	DAGE LA LA GENTE	DEDVOD
PERIOD	AMT OF \$1	ACCUMULATION	SINKING	PRESENT	P.V. ORD.	INSTALLMENT	PERIOD
	AT INTEREST	OF ONE	FUND	VAL. OF	ANNUITY	TO AMORTIZE	
DITERECT	0.080	PER PERIOD	FACTOR BASE =	REVERSION	1 PER PERIOD	AMORTIZE	
INTEREST =			BASE =	0.006667			n PERIODS
RATE MONTHS	(DECIMAL)						PERIODS
MONTES	1.006667	1.000000	1.000000	0.993377	0.993377	1.006667	1
2	1.013378	2.006667	0.498339	0.986799	1.980176	0.505006	2
3	1.020134	3.020044	0.438339	0.980264	2.960440	0.337788	3
4	1.026935	4.040178	0.247514	0.973772	3.934212	0.254181	4
5	1.033781	5.067113	0.197351	0.967323	4.901535	0.204018	5
6	1.040673	6.100893	0.163910	0.960917	5.862452	0.170577	6
7	1.047610	7.141566	0.140025	0.954553	6.817005	0.146692	7
8	1.054595	8.189176	0.122112	0.948232	7.765237	0.128779	8
9	1.061625	9.243771	0.108181	0.941952	8.707189	0.114848	9
10	1.068703	10.305396	0.097037	0.935714	9.642903	0.103703	10
11	1.075827	11.374099	0.087919	0.929517	10.572420	0.094586	11
YEARS							
1	1.083000	12.449926	0.080322	0.923361	11.495782	0.086988	12
2	1.172888	25.933190	0.038561	0.852596	22.110544	0.045227	24
3	1.270237	40.535558	0.024670	0.787255	31.911805	0.031336	36
4	1.375666	56.349915	0.017746	0.726921	40.961913	0.024413	48
5	1.489846	73.476856	0.013610	0.671210	49.318433	0.020276	60
6	1.613502	92.025325	0.010867	0.619770	57.034522	0.017533	72
7	1.747422	112.113308	0.008920	0.572272	64.159261	0.015586	84
8	1.892457	133.868583	0.007470	0.528414	70.737970	0.014137	96
9	2.049530	157.429536	0.006352	0.487917	76.812497	0.013019	108
10	2.219640	182.946036	0.005466	0.450523	82.421481	0.012133	120
11	2.403869	210.580392	0.004749	0.415996	87.600600	0.011415	132
12	2.603389	240.508387	0.004158	0.384115	92.382799	0.010825	144
13	2.819469	272.920391	0.003664	0.354677	96.798498	0.010331	156
14	3.053484	308.022575	0.003247	0.327495	100.875783	0.009913	168
15	3.306922	346.038223	0.002890	0.302396	104.640591	0.009557	180
16	3.581394	387.209151	0.002583	0.279221	108.116870	0.009249	192
17	3.878648	431.797246	0.002316	0.257822	111.326732	0.008983	204
18	4.200574	480.086130	0.002083	0.238063	114.290595	0.008750	216
19	4.549220	532.382968	0.001878	0.219818	117.027312	0.008545	228
20	4.926803	589.020419	0.001698	0.202971	119.554291	0.008364	240
21	5.335725	650.358749	0.001538	0.187416	121.887606	0.008204	252
22	5.778588	716.788131	0.001395	0.173053	124.042099	0.008062	264
23 24	6.258207 6.777636	788.731118 866.645339	0.001268 0.001154	0.159790 0.147544	126.031474 127.868387	0.007935 0.007821	276 288
25	7.340176	951.026401	0.001134	0.14/344	127.868387	0.007821	300
25 26	7.949407	1042.411049	0.001051	0.136237	131.130667	0.007/18	312
27	8.609204	1141.380579	0.000939	0.123796	132.576785	0.007626	324
28	9.323764	1248.564531	0.000870	0.110133	133.912075	0.007343	336
29	10.097631	1364.644697	0.000733	0.099033	135.145030	0.007408	348
30	10.935730	1490.359461	0.000733	0.091443	136.283493	0.007333	360

## COMPOUND INTEREST TABLES MONTHLY PAYMENTS INTEREST RATE - 9.00%

	1	2	3	4	5	6	
PERIOD	AMT OF \$1	ACCUMULATION	SINKING	PRESENT	P.V. ORD.	INSTALLMENT	PERIOD
	AT INTEREST	OF ONE	FUND	VAL. OF	ANNUITY	TO	
		PER PERIOD	FACTOR	REVERSION	1 PER PERIOD	AMORTIZE	
INTEREST =	0.090		BASE =	0.007500			n
RATE	(DECIMAL)						PERIODS
MONTHS							
1	1.007500	1.000000	1.000000	0.992555	0.992555	1.007500	1
2	1.015056	2.007500	0.498132	0.985167	1.977722	0.505632	2
3	1.022669	3.022556	0.330845	0.977833	2.955556	0.338345	3
4	1.030339	4.045225	0.247205	0.970554	3.926110	0.254705	4
5	1.038066	5.075564	0.197022	0.963329	4.889439	0.204522	5
6	1.045852	6.113631	0.163568	0.956158	5.845597	0.171068	6
7	1.053696	7.159483	0.139674	0.949040	6.794637	0.147174	7
8	1.061598	8.213179	0.121755	0.941975	7.736613	0.129255	8
9	1.069560	9.274778	0.107819	0.934963	8.671576	0.115319	9
10	1.077582	10.344339	0.096671	0.928003	9.599579	0.104171	10
11	1.085664	11.421921	0.087550	0.921094	10.520674	0.095050	11
YEARS							
1	1.093806	12.507586	0.079951	0.914238	11.434912	0.087451	12
2	1.196413	26.188470	0.038184	0.835831	21.889146	0.045684	24
3	1.308645	41.152716	0.024299	0.764148	31.446805	0.031799	36
4	1.431405	57.520711	0.017385	0.698614	40.184781	0.024885	48
5	1.565681	75.424136	0.013258	0.638699	48.173373	0.020758	60
6	1.712552	95.007027	0.010525	0.583923	55.476848	0.018025	72
7	1.873202	116.426928	0.008589	0.533845	62.153964	0.016089	84
8	2.048921	139.856163	0.007150	0.488061	68.258438	0.014650	96
9	2.241124	165.483222	0.006042	0.446204	73.839381	0.013542	108
10	2.451357	193.514277	0.005167	0.407937	78.941692	0.012667	120
11	2.681311	224.174837	0.004460	0.372951	83.606420	0.011960	132
12	2.932836	257.711569	0.003880	0.340966	87.871091	0.011380	144
13	3.207957	294.394279	0.003396	0.311724	91.770017	0.010896	156
14	3.508885	334.518079	0.002989	0.284990	95.334564	0.010489	168
15	3.838043	378.405768	0.002642	0.260549	98.593408	0.010142	180
16	4.198078	426.410426	0.002345	0.238204	101.572760	0.009845	192
17	4.591886	478.918252	0.002088	0.217775	104.296610	0.009588	204
18	5.022637	536.351674	0.001864	0.199098	106.786856	0.009364	216
19	5.493795	599.172747	0.001668	0.182023	109.063531	0.009168	228
20	6.009151	667.886869	0.001497	0.166412	111.144954	0.008997	240
21	6.572851	743.046851	0.001345	0.152140	113.047870	0.008845	252
22	7.189430	825.257357	0.001211	0.139093	114.787589	0.008711	264
23	7.863848	915.179777	0.001092	0.127164	116.378106	0.008592	276
24	8.601532	1013.537538	0.000986	0.116258	117.832217	0.008486	288
25	9.408415	1121.121937	0.000891	0.106287	119.161622	0.008391	300
26	10.290988	1238.798494	0.000807	0.097172	120.377014	0.008307	312
27	11.256354	1367.513924	0.000731	0.088838	121.488172	0.008231	324
28	12.312278	1508.303749	0.000662	0.081219	122.504034	0.008162	336
29	13.467254	1662.300631	0.000601	0.074254	123.432775	0.008101	348
30	14.730576	1830.743483	0.000546	0.067886	124.281865	0.008046	360

### COMPOUND INTEREST TABLES MONTHLY PAYMENTS INTEREST RATE - 10.00%

MONTHS		1	2	3	4	5	6	
NTEREST   OF ONE   PER PERIOD   FACTOR   REVERSION   PER PERIOD   AMORTIZE	DEDIOD	AMT OF 61	A COLUMNIA A TION	CDIVDIC	DDECENT	D.V. ODD	DICTALLMENT	DEDIOD
NTEREST	PERIOD							PERIOD
INTEREST		ATINTEREST						
RATE   MONTHS	INITEDECT -	0.100	TERTERIOD			TTERTERIOD	AWORTZE	n
MONTHS				DASE -	0.008333			PERIODS
1		(DECIMAL)						TERIODS
2	1	1.008333	1 000000	1.000000	0.991735	0.991735	1 008333	1
3         1.025208         3.025069         0.330570         0.975410         2.950685         0.338904           4         1.03752         4.050278         0.246896         0.967349         3.918035         0.255229           5         1.042366         5.084030         0.196694         0.959355         4.877390         0.205027           6         1.051053         6.126397         0.163228         0.951426         8.282817         0.17161           7         1.059812         7.177450         0.139325         0.943563         6.772380         0.147658           8         1.068643         8.237263         0.121399         0.935765         7.708146         0.129732           9         1.077549         9.305906         0.107458         0.928031         8.636177         0.115791           10         1.086528         10.383456         0.096307         0.920362         9.556540         0.104640           11         1.095583         11.469984         0.087184         0.91755         10.469295         0.095517           YEARS         1         1.104713         12.565568         0.079582         0.905212         11.374508         0.087915           2         1.220391 <td< td=""><td>2</td><td></td><td></td><td></td><td></td><td></td><td></td><td>2</td></td<>	2							2
4         1,033752         4,050278         0,246896         0,967349         3,918035         0,255229           5         1,042366         5,084030         0,196694         0,959355         4,877390         0,205027           6         1,051053         6,126397         0,163228         0,951426         5,828817         0,171561           7         1,059812         7,177450         0,139325         0,943563         6,772380         0,147658           8         1,068643         8,237263         0,121399         0,935765         7,708146         0,129732           9         1,077549         9,305906         0,107458         0,928031         8,636177         0,115791           10         1,086528         1,0333456         0,096307         0,920362         9,556540         0,104640           11         1,09583         11,469984         0,87184         0,912755         10,469295         0,09517           YEARS           1         1,104713         12,565568         0,079582         0,905212         11,374508         0,087915           2         1,220391         26,446915         0,037811         0,819499         21,670884         0,046144           3         1,34								3
5         1,042366         5,084030         0.196694         0.959355         4,877390         0.205027           6         1,051053         6,126397         0.163228         0.951426         5,828817         0.171561           7         1,059812         7,177450         0.139325         0.943563         6,772380         0.147688           8         1,068643         8,237263         0.121399         0.935765         7,708146         0.129732           9         1,077549         9,3059906         0.104458         0.920362         7,708146         0.129732           10         1,086528         10,383456         0.096307         0.920362         9,556540         0.104640           11         1,095583         11,469984         0.087184         0.912755         10,469295         0.095517           YEARS           1         1,104713         12,565568         0.079582         0.905212         11,374508         0.087915           2         1,220391         26,446915         0.037361         0.819409         21,670854         0.046144           3         1,348181         41,781821         0.023933         0,741739         30,991235         0.032267           4 <t< td=""><td></td><td></td><td></td><td></td><td></td><td></td><td></td><td>4</td></t<>								4
7								5
8         1.068643         8.237263         0.121399         0.935765         7.708146         0.129732           9         1.077549         9.305906         0.107458         0.92831         8.636177         0.115791           10         1.086528         10.383456         0.096307         0.920362         9.556540         0.104640           11         1.095583         11.469984         0.087184         0.912755         10.469295         0.095517           YEARS           ***********************************	6	1.051053	6.126397	0.163228	0.951426	5.828817	0.171561	6
9 1.077549 9.305906 0.107458 0.928031 8.636177 0.115791 10 1.086528 10.383456 0.096307 0.920362 9.556540 0.104640 1.1095583 11.469984 0.087184 0.912755 10.469295 0.095517	7	1.059812	7.177450	0.139325	0.943563	6.772380	0.147658	7
10	8	1.068643	8.237263	0.121399	0.935765	7.708146	0.129732	8
1	9	1.077549	9.305906	0.107458	0.928031	8.636177	0.115791	9
Texas	10	1.086528	10.383456	0.096307	0.920362	9.556540	0.104640	10
1	11	1.095583	11.469984	0.087184	0.912755	10.469295	0.095517	11
2         1.220391         26.446915         0.037811         0.819409         21.670854         0.046144           3         1.348181         41.781821         0.023933         0.741739         30.991235         0.032267           4         1.489354         58.722491         0.017029         0.671432         39.428160         0.022362           5         1.645308         77.437072         0.012913         0.607788         47.065369         0.021247           6         1.817594         98.111313         0.010192         0.550177         53.978665         0.018525           7         2.007920         120.950418         0.008267         0.498027         60.236667         0.016601           8         2.218175         146.181075         0.006840         0.450820         65.901488         0.015174           9         2.450447         174.053712         0.005745         0.408088         71.029355         0.014078           10         2.707041         204.844978         0.004881         0.369406         75.671163         0.013215           11         2.990504         238.860492         0.004186         0.334391         79.872986         0.012519           13         3.049584         317.950101	YEARS							
2         1.220391         26.446915         0.037811         0.819409         21.670854         0.046144           3         1.348181         41.781821         0.023933         0.741739         30.991235         0.032267           4         1.489354         58.722491         0.017029         0.671432         39.428160         0.022362           5         1.645308         77.437072         0.012913         0.607788         47.065369         0.021247           6         1.817594         98.111313         0.010192         0.550177         53.978665         0.018525           7         2.007920         120.950418         0.008267         0.498027         60.236667         0.016601           8         2.218175         146.181075         0.006840         0.450820         65.901488         0.015174           9         2.450447         174.053712         0.005745         0.408088         71.029355         0.014078           10         2.707041         204.844978         0.004881         0.369406         75.671163         0.013215           11         2.990504         238.860492         0.004186         0.334391         79.872986         0.012519           13         3.049584         317.950101			1 12 2 2 2 2 2 2			1	1 000=01=	1
3         1.348181         41.781821         0.023933         0.741739         30.991235         0.032267           4         1.489354         58.722491         0.017029         0.671432         39.428160         0.025362           5         1.645308         77.437072         0.012913         0.607788         47.065369         0.021247           6         1.817594         98.111313         0.010192         0.550177         53.978665         0.018525           7         2.007920         120.950418         0.008267         0.498027         60.236667         0.016601           8         2.218175         146.181075         0.006840         0.450820         65.901488         0.015174           9         2.450447         174.053712         0.005745         0.408088         71.029355         0.014078           10         2.707041         204.844978         0.004881         0.369406         75.671163         0.013215           11         2.990504         238.860492         0.004186         0.334391         79.872986         0.012519           12         3.303649         276.437875         0.003617         0.302695         83.676528         0.011950           13         3.649584         317.9501								12
4         1.489354         58.722491         0.017029         0.671432         39.428160         0.025362           5         1.645308         77.437072         0.012913         0.607788         47.065369         0.021247           6         1.817594         98.111313         0.010192         0.550177         53.978665         0.018525           7         2.007920         120.950418         0.008267         0.498027         60.236667         0.016601           8         2.218175         146.181075         0.006840         0.450820         65.901488         0.015174           9         2.450447         174.053712         0.005745         0.408088         71.029355         0.014078           10         2.707041         204.844978         0.004881         0.369406         75.671163         0.013215           11         2.990504         238.860492         0.004186         0.334391         79.872986         0.012519           12         3.303649         276.437875         0.003617         0.302695         83.676528         0.011950           13         3.649584         317.950101         0.003145         0.274003         87.119542         0.011478           14         4.031743         363.80								24
5         1.645308         77.437072         0.012913         0.607788         47.065369         0.021247           6         1.817594         98.111313         0.010192         0.550177         53.978665         0.018525           7         2.007920         120.950418         0.008267         0.498027         60.236667         0.016601           8         2.218175         146.181075         0.006840         0.450820         65.901488         0.015174           9         2.450447         174.053712         0.005745         0.408088         71.029355         0.014078           10         2.707041         204.844978         0.004881         0.369406         75.671163         0.013215           11         2.990504         238.860492         0.004186         0.334391         79.872986         0.012519           12         3.303649         276.437875         0.003617         0.302695         83.676528         0.011950           13         3.649584         317.950101         0.003145         0.274003         87.119542         0.011478           14         4.031743         363.809199         0.002748         0.248031         90.236200         0.011082           15         4.453919         414.								36
6         1.817594         98.111313         0.010192         0.550177         53.978665         0.018525           7         2.007920         120.950418         0.008267         0.498027         60.236667         0.016601           8         2.218175         146.181075         0.006840         0.450820         65.901488         0.015174           9         2.450447         174.053712         0.005745         0.408088         71.029355         0.014078           10         2.707041         204.844978         0.004881         0.369406         75.671163         0.013215           11         2.990504         238.860492         0.004186         0.334391         79.872986         0.012519           12         3.303649         276.437875         0.003617         0.302695         83.676528         0.011950           13         3.649584         317.950101         0.003145         0.274003         87.119542         0.011478           14         4.031743         363.809199         0.002748         0.248031         90.236200         0.011082           15         4.453919         414.470344         0.002412         0.224521         93.057439         0.0104746           16         4.920303         4								48 60
7         2.007920         120.950418         0.008267         0.498027         60.236667         0.016601           8         2.218175         146.181075         0.006840         0.450820         65.901488         0.015174           9         2.450447         174.053712         0.005745         0.408088         71.029355         0.014078           10         2.707041         204.844978         0.004881         0.369406         75.671163         0.013215           11         2.990504         238.860492         0.004186         0.334391         79.872986         0.012519           12         3.303649         276.437875         0.003617         0.302695         83.676528         0.011950           13         3.649584         317.950101         0.003145         0.274003         87.119542         0.011478           14         4.031743         363.809199         0.002748         0.248031         90.236200         0.011478           15         4.453919         414.470344         0.002412         0.224521         93.057439         0.010746           16         4.920303         470.436373         0.002125         0.203239         95.611258         0.010459           17         5.435523								72
8         2.218175         146.181075         0.006840         0.450820         65.901488         0.015174           9         2.450447         174.053712         0.005745         0.408088         71.029355         0.014078           10         2.707041         204.844978         0.004881         0.369406         75.671163         0.013215           11         2.990504         238.860492         0.004186         0.334391         79.872986         0.012519           12         3.303649         276.437875         0.003617         0.302695         83.676528         0.011950           13         3.649584         317.950101         0.003145         0.274003         87.119542         0.011478           14         4.031743         363.809199         0.002748         0.248031         90.236200         0.011478           15         4.453919         414.470344         0.002412         0.224521         93.057439         0.010746           16         4.920303         470.436373         0.002125         0.203239         95.611258         0.010459           17         5.435523         532.262777         0.001878         0.183974         97.923008         0.010212           18         6.004693 <td< td=""><td></td><td></td><td></td><td></td><td></td><td></td><td></td><td>84</td></td<>								84
9         2.450447         174.053712         0.005745         0.408088         71.029355         0.014078           10         2.707041         204.844978         0.004881         0.369406         75.671163         0.013215           11         2.990504         238.860492         0.004186         0.334391         79.872986         0.012519           12         3.303649         276.437875         0.003617         0.302695         83.676528         0.011950           13         3.649584         317.950101         0.003145         0.274003         87.119542         0.011478           14         4.031743         363.809199         0.002748         0.248031         90.236200         0.011082           15         4.453919         414.470344         0.002412         0.224521         93.057439         0.010746           16         4.920303         470.436373         0.002125         0.203239         95.611258         0.010459           17         5.435523         532.262777         0.001878         0.183974         97.923008         0.010212           18         6.004693         600.563213         0.001665         0.166536         100.015632         0.009998           19         6.633463         <								96
10         2,707041         204,844978         0.004881         0.369406         75,671163         0.013215           11         2,990504         238,860492         0.004186         0.334391         79,872986         0.012519           12         3,303649         276,437875         0.003617         0.302695         83,676528         0.011950           13         3,649584         317,950101         0.003145         0.274003         87,119542         0.011478           14         4,031743         363,809199         0.002748         0.248031         90,236200         0.011082           15         4,453919         414,470344         0.002412         0.224521         93,057439         0.010746           16         4,920303         470,436373         0.002125         0.203239         95,611258         0.010459           17         5,435523         532,262777         0.001878         0.183974         97,923008         0.010212           18         6,004693         600,563213         0.001665         0.166536         100,015632         0.009998           19         6,633463         676,015597         0.001479         0.150750         101,90902         0.009812           20         7,328073								108
11         2.990504         238.860492         0.004186         0.334391         79.872986         0.012519           12         3.303649         276.437875         0.003617         0.302695         83.676528         0.011950           13         3.649584         317.950101         0.003145         0.274003         87.119542         0.011478           14         4.031743         363.809199         0.002748         0.248031         90.236200         0.011082           15         4.453919         414.470344         0.002412         0.224521         93.057439         0.010746           16         4.920303         470.436373         0.002125         0.203239         95.611258         0.010459           17         5.435523         532.262777         0.001878         0.183974         97.923008         0.010212           18         6.004693         600.563213         0.001665         0.166536         100.015632         0.009998           19         6.633463         676.015597         0.001479         0.150750         101.909902         0.009812           20         7.328073         759.368832         0.001174         0.123526         105.176801         0.009507           21         8.095418	-							120
12         3.303649         276.437875         0.003617         0.302695         83.676528         0.011950           13         3.649584         317.950101         0.003145         0.274003         87.119542         0.011478           14         4.031743         363.809199         0.002748         0.248031         90.236200         0.011082           15         4.453919         414.470344         0.002412         0.224521         93.057439         0.010746           16         4.920303         470.436373         0.002125         0.203239         95.611258         0.010459           17         5.435523         532.262777         0.001878         0.183974         97.923008         0.010212           18         6.004693         600.563213         0.001665         0.166536         100.015632         0.009998           19         6.633463         676.015597         0.001479         0.150750         101.909902         0.009812           20         7.328073         759.368832         0.001316         0.136461         103.624619         0.009650           21         8.095418         851.450239         0.001174         0.123526         105.176801         0.009507           22         8.943114								132
13         3.649584         317.950101         0.003145         0.274003         87.119542         0.011478           14         4.031743         363.809199         0.002748         0.248031         90.236200         0.011082           15         4.453919         414.470344         0.002412         0.224521         93.057439         0.010746           16         4.920303         470.436373         0.002125         0.203239         95.611258         0.010459           17         5.435523         532.262777         0.001878         0.183974         97.923008         0.010212           18         6.004693         600.563213         0.001665         0.166536         100.015632         0.009998           19         6.633463         676.015597         0.001479         0.150750         101.909902         0.009812           20         7.328073         759.368832         0.001316         0.136461         103.624619         0.009650           21         8.095418         851.450239         0.001174         0.123526         105.176801         0.009507           22         8.943114         953.173773         0.001049         0.111817         106.581856         0.009382           23         9.879575								144
15         4.453919         414.470344         0.002412         0.224521         93.057439         0.010746           16         4.920303         470.436373         0.002125         0.203239         95.611258         0.010459           17         5.435523         532.262777         0.001878         0.183974         97.923008         0.010212           18         6.004693         600.563213         0.001665         0.166536         100.015632         0.009998           19         6.633463         676.015597         0.001479         0.150750         101.909902         0.009812           20         7.328073         759.368832         0.001316         0.136461         103.624619         0.009650           21         8.095418         851.450239         0.001174         0.123526         105.176801         0.009507           22         8.943114         953.173773         0.001049         0.111817         106.581856         0.009382           23         9.879575         1065.549090         0.000938         0.101218         107.853729         0.009271           24         10.914096         1189.691572         0.000840         0.091624         109.005045         0.009173           25         12.056945 <td>13</td> <td></td> <td></td> <td></td> <td></td> <td></td> <td></td> <td>156</td>	13							156
16         4.920303         470.436373         0.002125         0.203239         95.611258         0.010459           17         5.435523         532.262777         0.001878         0.183974         97.923008         0.010212           18         6.004693         600.563213         0.001665         0.166536         100.015632         0.009998           19         6.633463         676.015597         0.001479         0.150750         101.909902         0.009812           20         7.328073         759.368832         0.001316         0.136461         103.624619         0.009650           21         8.095418         851.450239         0.001174         0.123526         105.176801         0.009507           22         8.943114         953.173773         0.001049         0.111817         106.581856         0.009382           23         9.879575         1065.549090         0.000938         0.101218         107.853729         0.009271           24         10.914096         1189.691572         0.000840         0.091624         109.005045         0.009173           25         12.056945         1326.833393         0.000753         0.082939         110.047230         0.0090087           26         13.319464	14	4.031743	363.809199	0.002748	0.248031	90.236200	0.011082	168
17         5.435523         532,262777         0.001878         0.183974         97.923008         0.010212           18         6.004693         600.563213         0.001665         0.166536         100.015632         0.009998           19         6.633463         676.015597         0.001479         0.150750         101.909902         0.009812           20         7.328073         759.368832         0.001316         0.136461         103.624619         0.009650           21         8.095418         851.450239         0.001174         0.123526         105.176801         0.009507           22         8.943114         953.173773         0.001049         0.111817         106.581856         0.009382           23         9.879575         1065.549090         0.000938         0.101218         107.853729         0.009271           24         10.914096         1189.691572         0.000840         0.091624         109.005045         0.009173           25         12.056945         1326.833393         0.000753         0.082939         110.047230         0.009009           26         13.319464         1478.335755         0.000676         0.075078         110.990629         0.009009           27         14.7141	15	4.453919	414.470344	0.002412	0.224521	93.057439	0.010746	180
18         6.004693         600.563213         0.001665         0.166536         100.015632         0.009998           19         6.633463         676.015597         0.001479         0.150750         101.909902         0.009812           20         7.328073         759.368832         0.001316         0.136461         103.624619         0.009650           21         8.095418         851.450239         0.001174         0.123526         105.176801         0.009507           22         8.943114         953.173773         0.001049         0.111817         106.581856         0.009382           23         9.879575         1065.549090         0.000938         0.101218         107.853729         0.009271           24         10.914096         1189.691572         0.000840         0.091624         109.005045         0.009173           25         12.056945         1326.833393         0.000753         0.082939         110.047230         0.009087           26         13.319464         1478.335755         0.000676         0.075078         110.990629         0.009009           27         14.714186         1645.702395         0.000607         0.067961         111.844605         0.008849           28         16.2	16	4.920303	470.436373	0.002125	0.203239	95.611258	0.010459	192
19         6.633463         676.015597         0.001479         0.150750         101.909902         0.009812           20         7.328073         759.368832         0.001316         0.136461         103.624619         0.009650           21         8.095418         851.450239         0.001174         0.123526         105.176801         0.009507           22         8.943114         953.173773         0.001049         0.111817         106.581856         0.009382           23         9.879575         1065.549090         0.000938         0.101218         107.853729         0.009271           24         10.914096         1189.691572         0.000840         0.091624         109.005045         0.009173           25         12.056945         1326.833393         0.000753         0.082939         110.047230         0.009087           26         13.319464         1478.335755         0.000676         0.075078         110.990629         0.009009           27         14.714186         1645.702395         0.000607         0.067961         111.844605         0.008879           28         16.254954         1830.594508         0.000546         0.061519         112.617635         0.008879	17	5.435523	532.262777	0.001878	0.183974	97.923008	0.010212	204
20         7.328073         759.368832         0.001316         0.136461         103.624619         0.009650           21         8.095418         851.450239         0.001174         0.123526         105.176801         0.009507           22         8.943114         953.173773         0.001049         0.111817         106.581856         0.009382           23         9.879575         1065.549090         0.000938         0.101218         107.853729         0.009271           24         10.914096         1189.691572         0.000840         0.091624         109.005045         0.009173           25         12.056945         1326.833393         0.000753         0.082939         110.047230         0.009087           26         13.319464         1478.335755         0.000676         0.075078         110.990629         0.009009           27         14.714186         1645.702395         0.000607         0.067961         111.844605         0.008940           28         16.254954         1830.594508         0.000546         0.061519         112.617635         0.008879	-							216
21         8.095418         851.450239         0.001174         0.123526         105.176801         0.009507           22         8.943114         953.173773         0.001049         0.111817         106.581856         0.009382           23         9.879575         1065.549090         0.000938         0.101218         107.853729         0.009271           24         10.914096         1189.691572         0.000840         0.091624         109.005045         0.009173           25         12.056945         1326.833393         0.000753         0.082939         110.047230         0.009087           26         13.319464         1478.335755         0.000676         0.075078         110.990629         0.009009           27         14.714186         1645.702395         0.000607         0.067961         111.844605         0.008940           28         16.254954         1830.594508         0.000546         0.061519         112.617635         0.008879								228
22         8.943114         953.173773         0.001049         0.111817         106.581856         0.009382           23         9.879575         1065.549090         0.000938         0.101218         107.853729         0.009271           24         10.914096         1189.691572         0.000840         0.091624         109.005045         0.009173           25         12.056945         1326.833393         0.000753         0.082939         110.047230         0.009087           26         13.319464         1478.335755         0.000676         0.075078         110.990629         0.009009           27         14.714186         1645.702395         0.000607         0.067961         111.844605         0.008940           28         16.254954         1830.594508         0.000546         0.061519         112.617635         0.008879	-							240
23         9.879575         1065.549090         0.000938         0.101218         107.853729         0.009271           24         10.914096         1189.691572         0.000840         0.091624         109.005045         0.009173           25         12.056945         1326.833393         0.000753         0.082939         110.047230         0.009087           26         13.319464         1478.335755         0.000676         0.075078         110.990629         0.009009           27         14.714186         1645.702395         0.000607         0.067961         111.844605         0.008940           28         16.254954         1830.594508         0.000546         0.061519         112.617635         0.008879								252
24     10.914096     1189.691572     0.000840     0.091624     109.005045     0.009173       25     12.056945     1326.833393     0.000753     0.082939     110.047230     0.009087       26     13.319464     1478.335755     0.000676     0.075078     110.990629     0.009009       27     14.714186     1645.702395     0.000607     0.067961     111.844605     0.008940       28     16.254954     1830.594508     0.000546     0.061519     112.617635     0.008879								264
25     12.056945     1326.833393     0.000753     0.082939     110.047230     0.009087       26     13.319464     1478.335755     0.000676     0.075078     110.990629     0.009009       27     14.714186     1645.702395     0.000607     0.067961     111.844605     0.008940       28     16.254954     1830.594508     0.000546     0.061519     112.617635     0.008879								276
26     13.319464     1478.335755     0.000676     0.075078     110.990629     0.009009       27     14.714186     1645.702395     0.000607     0.067961     111.844605     0.008940       28     16.254954     1830.594508     0.000546     0.061519     112.617635     0.008879								288
27     14.714186     1645.702395     0.000607     0.067961     111.844605     0.008940       28     16.254954     1830.594508     0.000546     0.061519     112.617635     0.008879								300
28         16.254954         1830.594508         0.000546         0.061519         112.617635         0.008879								312
								324
1 - 20 - 1 - 17.057060 - 1 - 2024.947241 - 1 - 0.000401 - 1 - 0.055600 - 1 - 12.217202 - 1 - 0.00004 - 1 - 12.217202 - 1 - 0.00004 - 1 - 1 - 1.00004 - 1 - 1 - 1.00004 - 1 - 1 - 1.00004 - 1 - 1 - 1.00004 - 1 - 1 - 1.00004 - 1 - 1 - 1.00004 - 1 - 1 - 1.00004 - 1 - 1 - 1.00004 - 1 - 1 - 1.00004 - 1 - 1 - 1.00004 - 1 - 1 - 1.00004 - 1 - 1 - 1.00004 - 1 - 1 - 1.00004 - 1 - 1 - 1.00004 - 1 - 1 - 1.00004 - 1 - 1 - 1.00004 - 1 - 1 - 1.00004 - 1 - 1 - 1.00004 - 1 - 1 - 1.00004 - 1 - 1 - 1.00004 - 1 - 1 - 1.00004 - 1 - 1 - 1.00004 - 1 - 1 - 1.00004 - 1 - 1 - 1.00004 - 1 - 1 - 1.00004 - 1 - 1 - 1.00004 - 1 - 1 - 1.00004 - 1 - 1 - 1.00004 - 1 - 1 - 1.00004 - 1 - 1 - 1.00004 - 1 - 1 - 1.00004 - 1 - 1 - 1.00004 - 1 - 1 - 1.00004 - 1 - 1 - 1.00004 - 1 - 1 - 1.00004 - 1 - 1 - 1.00004 - 1 - 1 - 1.00004 - 1 - 1 - 1.00004 - 1 - 1 - 1.00004 - 1 - 1 - 1.00004 - 1 - 1 - 1.00004 - 1 - 1 - 1.00004 - 1 - 1 - 1.00004 - 1 - 1 - 1.00004 - 1 - 1 - 1.00004 - 1 - 1 - 1.00004 - 1 - 1 - 1.000004 - 1 - 1 - 1.000004 - 1 - 1 - 1.000004 - 1 - 1 - 1.000004 - 1 - 1 - 1.000004 - 1 - 1 - 1.000004 - 1 - 1 - 1.000004 - 1 - 1 - 1.000004 - 1 - 1 - 1.000004 - 1 - 1 - 1.0000004 - 1 - 1 - 1.0000004 - 1 - 1 - 1.000000000000000000000000000	28 29	16.254954 17.957060	1830.594508	0.000546 0.000491	0.061519	112.61/635	0.008879	336 348
30								348

1 foot

12 inches

### **TABLES OF WEIGHTS AND MEASURES**

Some of the cost commonly used tables of weights and measures, together with other useful information follow:

#### **LINEAR MEASURE**

1 rod	5 ½ yards or 16 ½ feet or 198 inches
1 furlong	40 rods or 220 yards or 660 feet or 7,920 inches
1 mile	rods or 1,760 yards or 5,280 feet or 63,360 inches
1 link	7.92 inches 25 links 4 rods or 100 links or 66 feet 10 chains 8 furlongs or 80 chains or 320 rods
SQU	ARE MEASURE
1 square foot	
1 square yard	9 square feet or 1,296 square inches
1 square rod	re yards or 272 1/4 square feet or 625 square links
1 square chain	
•	BIC MEASURE
1 cubic foot	1,728 cubic inches
1 cubic yard	
1 cord foot	
1 cord of wood	
1 perch of stone or masonry	

#### **ANGLES AND ARCS**

1 minute	
1 degree	
1 right angle	90 degrees
1 quadrant	90 degrees
1 circumference	360 degrees

#### **OTHER MEASUREMENTS**

1 span	
1 hand	4 inches
1 knot	6,086 feet
1 fathom	
1 stone	

#### **HAY MEASURE**

About 500 cubic feet of well settled hay is considered a ton. Hay at the bottom of a large mow, other than clover hay, would probably weigh a ton for about 450 cubic feet. It may take 600 to 700 cubic feet of dry, unsettled hay to make a ton.

#### **GRAIN MEASURE**

To find the capacity in bushels of a bin or wagon-bed, multiply the cubic feet by 8/10. For greater accuracy, add 1/3 of a bushel for every 100 cubic feet.

To find the cubic feet, multiply the length, width, and depth in feet together.

#### TO FIND CAPACITY OF CYLINDRICAL TANKS STANDING ON END

To find the capacity in cubic feet of a round cistern or tank: multiply the square of the average diameter by the depth, and multiply the product by .785.

#### TO CONVERT CUBIC MEASURE INTO GALLONS AND BUSHELS

To convert cubic inches into gallons, divide by 231. To convert cubic feet to gallons, multiply by 7.48.

To convert cubic inches into level bushels, divide by 2,150.42. To convert cubic feet into bushels, multiply by .8. For greater accuracy, add 1/3 of a bushel for every 100 cubic feet.

#### TO FIND CONTENTS OF CORN IN CRIB

To find the contents in bushels of a corn crib multiply the cubic feet by 4 and divide the product by 9. This allows 2 1/4 cubic feet for a bushel. It is the rule most generally used, and will hold out in ordinary good corn, even if measured at the time it is cribbed.

Example: Find the contents of a corn crib 18 feet long, 7 feet wide, and 8 feet high.

Answer:  $7 \times 8 \times 18 = 1,008$  cubic feet  $\times 4 = 4,032 \div 9 = 448$  bushels.

#### APPROXIMATE CAPACITY OF ROUND SILOS

(The diameter is shown at the top of the columns and depth at the left.)

Height of		Inside Diameter of Silo in Feet and Capacity in Tons (2,000 lbs.)					
Silo	10 ft.	12 ft.	14 ft.	16 ft.	18 ft.	20 ft.	
Feet	Tons	Tons	Tons	Tons	Tons	Tons	
20	26						
22	30						
24	34	49					
26	38	55					
28	42	61	83				
30	47	67	91				
32	51	74	100	131			
34	56	80	109	143			
36	61	87	118	155	196		
38	66	94	128	167	212		
40	70	101	138	180	229	280	

## LEGAL WEIGHT OF VARIOUS COMMODITIES PER BUSHEL

## (Minimum Weights by Wisconsin Statute)

,	, Pounds per
	Bushel
110.10.00	
Alfalfa Seed	
Alsike Seed	
Apples	44
Barley	
Beans, white	
Blue Grass Seed	14
Bran	20
Buckwheat	5
Clover Seed	60
Coal	80
Corn, shelled	56
Corn in the ear	70
Flaxseed	56
Hungarian Grass Seed	48
Malt, Barley	34
Millet Seed	50
Oats	
Onions	
Onion Sets	32
Peaches	
Peaches, dried	
Pears	
Peas	
Peas, wrinkled	
Potatoes, Irish	
Potatoes, Sweet	
Rye	
Timothy Seed	
Wheat	

# **Equalization Districts Office**

District Supervisor	Counties
Madison District Office (76) Reed Johnson MS 6-301 PO Box 8909 Madison, WI 53708-8909  Phone (608) 266-8184  E-mail FAX (608) 267-1355	Columbia, Crawford, Dane, Dodge, Grant, Green, Green Lake, Iowa, Jefferson, Lafayette, Marquette, Richland, Rock, Sauk, Vernon
Milwaukee District Office (77) Allan Land 819 North 6th St Room 530 Milwaukee, WI 53203-1606  Phone (414) 227-4455   E-mail FAX (414) 227-4071	Fond du Lac, Kenosha, Milwaukee, Ozaukee, Racine, Sheboygan, Walworth, Washington, Waukesha
Eau Claire District (79) Thomas Janssen 610 Gibson St Ste 7 Eau Claire, WI 54701  Phone (715) 836-2866   E-mail FAX (715) 836-6690	Barron, Bayfield, Buffalo, Burnett, Chippewa, Douglas, Dunn, Eau Claire, Jackson, La Crosse, Monroe, Pepin, Pierce, Polk, Rusk, St. Croix, Sawyer, Trempealeau, Washburn
Wausau District Office (80) Albert Romportl 710 Third St Wausau, WI 54403-4700  Phone (715) 842-5885   E-mail FAX (715) 848-1033	Adams, Ashland, Clark, Iron, Juneau, Langlade, Lincoln, Marathon, Oneida, Portage, Price, Taylor, Vilas, Wood
Green Bay District Office (81) Mary Gawryleski Ste 126 200 N Jefferson St Green Bay, WI 54301-5100	Brown, Calumet, Door, Florence, Forest, Kewaunee, Manitowoc, Marinette, Menominee, Oconto, Outagamie, Shawano, Waupaca, Waushara, Winnebago
Phone (920) 448-5195   <u>E-mail</u> FAX (920) 448-5207	

#### **Addresses of Manufacturing & Utility Section Offices Wisconsin Department of Revenue**

(Mail the completed return to the appropriate office listed below.)

Madison District Office - Area 76 Manufacturing & Utility Section Mailing Address:

PO Box 8909

Madison WI 53708-8909

Street Address:

2135 Rimrock Road, Mail Stop 6-301 Madison WI 53713-1443

Phone: 608-267-2163 Fax: 608-267-1355

Email: mfgtel76@revenue.wi.gov

Milwaukee District Office - Area 77 Manufacturing & Utility Section Rm. 530 State Office Building 819 North 6th Street Milwaukee WI 53203-1610 Phone: 414-227-4456

Fax: 414-227-4095

Email: mfgtel77@revenue.wi.gov

Eau Claire District Office - Area 79 Manufacturing & Utility Section 610 Gibson St Suite 7

Eau Claire WI 54701-2650 Phone: 715-836-2866 Fax: 715-836-6690

Email: mfgtel79@revenue.wi.gov


Green Bay District Office - Area 81 Manufacturing & Utility Section 200 N. Jefferson Street, Suite 126 Green Bay WI 54301-5100

Phone: 920-448-5191 Fax: 920-448-5210

#### **Alphabetical List of Wisconsin Counties**

County Code		District Office Code	County Code		District Office Code	County Code		District Office Code
01 02 03 04 05 06 07 09 10 11	. ADAMS ASHLAND . BARRON BAYFIELD . BROWN BUFFALO . BURNETT . CALUMET . CALUMET . CLARK COLUMBI/. CRAWFOF		25	Name IOWA IRON JACKSON JEFFERSO JUNEAU KENOSHA KEWAUNE LA CROSS LAFAYETT LANGLAD LINCOLN. MANITOW		49 50 51 53 54 55 56 57 58	PORTAGE PRICE RACINE RICHLAND ROCK RUSK ST CROIX SAUK SAWYER. SHAWANG SHEBOYG	
14 15 16 17 18 19 20 21 22	DANE DONGE DODGE DOUGLAS DUNN EAU CLAIF . FLORENC . FOND DU . FOREST . GRANT GREEN GREEN LA		38	MARATHO MARINET MARQUET MILWAUKI MONROE OCONTO ONEIDA OUTAGAN OZAUKEE PEPIN PIERCE POLK	FE 81 TE 81 EE 77 79 81 79 IIE 81 77 79 79	62 63 64 65 66 *67 68 69 70	VERNON. VILAS WALWORT WASHBUF WASHING WAUKESH WAUPACA WAUSHAF WINNEBA	TON 77 HA 76/77 A 81 RA 81 GO 81

#### \*Waukesha County Municipal Assignment - Detail



#### SOURCES OF INFORMATION WITHIN THE DEPARTMENT OF REVENUE

Department of Revenue 2135 Rimrock Road P.O. Box 8971

Madison, Wisconsin 53708-8971

http://www.revenue.wi.gov

FOR INFORMATION ON: **CONTACT:** 

Appeals from the Board of Review Supervisor of Equalization for your district

http://www.revenue.wi.gov/faqs/slf/sups.html

Bureau of Assessment Practices

**Bureau of Assessment Practices** Approval of Forms

Supervisor of Equalization for your District **Assessment Process** 

Assessment of special type properties

Board of Review

Completion of various forms submitted to the

Supervisor of Equalization

Equalized Values Exempt properties Revaluation

**Assessor Certification** Assessor Certification and Training Unit

Continuing Education for Assessors Recertification Requirements

Temporary Certification

**Bureau of Assessment Practices Assessor Complaints** 

Certification of full values

Indebtedness Levy Limits School Loans **Shared Taxes** 

Statement of Assessments

Statement of Taxes

**Composite Conversion Factors** 

Local Modifiers

**Unindexed Depreciation Tables** 

Assessment Manuals Use of assessment manuals **Bureau of Assessment Practices** 

**Local Government Services** 

Manufacturing and Telco Assessment Supervisor of Manufacturing/Utilities for your district

(for address refer to the chart of manufacturing

districts)

Tax Incremental Finance Equalization Woodland Tax Law

#### OTHER SOURCES OF INFORMATION

**CONTACT:** FOR INFORMATION ON:

Farmland Preservation Program Department of Agriculture, Trade, and

Consumer Protection P.O. Box 8911

Madison, Wisconsin 53708

(608) 224-4634

Forest Crop Law Department of Natural Resources Managed Forest Law

Forest Tax Section

Madison, Wisconsin 53707

(608) 266-8019

Homestead Credit Homestead Credit Information

P.O. Box 8906

Madison, Wisconsin 53708-8906

(608) 266-8641

Property Tax Deferral Program **WHEDA** 

P.O. Box 1728

Madison, Wisconsin 53708-1728

(608) 266-7884 (800) 755-7835

#### **VOCATIONAL SCHOOLS**

Blackhawk Technical College 6004 Prairie Road, P.O. Box 5009 Janesville, WI 53547 Phone: (608) 758-6900, 1 (800) 498-1282 (Area Code 608 only) www.blackhawk.edu

Chippewa Valley Technical College 620 West Clairmont Avenue Eau Claire, WI 54701 Phone: (715) 833-6200, 1 (800) 547-2882 www.cvtc.edu

Fox Valley Technical College 1825 North Bluemound Drive Appleton, WI 54912 Phone: (920) 735-5600, 1 (800) 735-3882 www.fvtc.edu

Gateway Technical College 1001 South Main Street Racine, WI 53403 Phone: (262) 619-6200, 1 (800) 247-8170 www.gtc.edu

Lakeshore Technical College 1290 North Avenue Cleveland, WI 53015-1414 Phone: 1 (888) 468-6582 www.gotoltc.com

Madison Area Technical College 3550 Anderson Street Madison, WI 53704 Phone: (608) 246-6100, 1 (800) 322-6282 www.matcmadison.edu

Mid-State Technical College 500 - 32nd Street, North Wisconsin Rapids, WI 54494 Phone: (715) 422-5300, 1 (888) 575-6782 www.mstc.edu

Milwaukee Area Technical College 700 West State Street Milwaukee, WI 53233 Phone: (414) 297-6600 www.matc.edu

Moraine Park Technical College 235 North National Avenue, P.O. Box 1940 Fond du Lac, WI 54936 Phone: (920) 922-8611, 1 (800) 472-4554 http://www.moraine.tec.wi.us/ Nicolet Technical College Highway G South Box 518 Rhinelander, WI 54501 Phone: (715) 365-4410, 1 (800) 544-3039 www.nicoletcollege.edu

North Central Technical College 1000 West Campus Drive Wausau, WI 54401 Phone: (715) 675-3331, 1 (888) 682-7144 www.ntc.edu

Northeast Technical College 2740 West Mason Street P.O. Box 19042 Green Bay, WI 54307 Phone: (920) 498-5400, 1 (800) 422-6982 www.nwtc.edu

Southwest Wisconsin Technical College 1800 Bronson Boulevard Fennimore, WI 53809 Phone: (608) 822-3262, 1 (800) 362-3322 www.swtc.edu

Waukesha County Technical College 800 Main Street Pewaukee, WI 53072 Phone: (262) 691-5566, 1 (877) 463-9282 www.wctc.edu

Western Wisconsin Technical College 304 North 6th Street La Crosse, WI 54601 Phone: (608) 785-9200, 1 (800) 322-9982), 1 (800) 248-9982 (Outside of Wisconsin) www.wwtc.edu

Wisconsin Indianhead Technical College 505 Pine Ridge Drive Shell Lake, WI 54871 Phone: (715) 468-2815, 1 (800) 243-9482 www.witc.edu

Wisconsin Technical College System Board 310 Price Place P.O. Box 7874 Madison, WI 53707-7874 Phone: (608) 266-1207 http://www.witechcolleges.com/

**Note:** Links to individual technical college websites are available at the following address: <a href="http://www.witechcolleges.com/">http://www.witechcolleges.com/</a>

#### SOURCES OF MAPS USEFUL TO THE ASSESSOR

#### **AERIAL PHOTOGRAPHS:**

Wisconsin Department of Transportation P.O. Box 7916 Room 5B Madison, Wisconsin 53707-7916 (608) 266-7809

# **COMPUTERIZED MAPPING** (INFORMATION ONLY):

State Cartographer's Office 160 Science Hall 550 N. Park Street University of Wisconsin Madison, Wisconsin 53706-1491 (608) 262-3065 E-mail: sco@facstaff.wisc.edu Internet: http://www.sco.wisc.edu

#### **BASE OR SECTION MAPS:**

County Clerk's Office County Real Property Lister County Surveyor's Office Regional and/or County Planning or Zoning Office

State Cartographer's Office See Above Listing

#### **CONTOUR MAPS:**

University of Wisconsin Geological and Natural History Survey 3817 Mineral Point Road Madison, Wisconsin 53705 (608) 263-7389

#### **CERTIFIED SURVEYS:**

County Register of Deeds Office County Surveyor's Office

#### **GOVERNMENT SURVEYS (HISTORICAL):**

Board of Commissioner of Public Lands 125 South Webster Street P.O. Box 8943 Room 200 Madison, Wisconsin 53708-8943 (608) 266-1370

#### **HIGHWAY MAPS:**

Department of Transportation Division of Highways Document Map Sales 3617 Pierstorff Street Madison, Wisconsin 53707 (608) 246-3265

#### **LAKE MAPS:**

The Clarkson Map Company P.O. Box 218 Kaukauna, Wisconsin 54130 (920) 766-3000

University of Wisconsin Geological and Natural History Survey 3817 Mineral Point Road Madison, Wisconsin 53705 (608) 263-7389 (Madison-area maps only)

#### **PLANIMETRIC MAPS:**

University of Wisconsin Geological and Natural History Survey See Above Listing

#### **PLAT BOOKS:**

Commercial Mapping Companies County Clerk's Office County Real Property Lister

Rockford Map Publishers, Inc. P.O. Box 6126 Rockford, Illinois 61125-6126 (815) 399-4614

#### **RECORDED SUBDIVISIONS:**

County Surveyor's Office County Register of Deeds Office

#### **SOIL ASSOCIATION MAPS:**

United States Department of Agriculture Natural Resources Conservation Service (There is an NRCS office in each county in the state.)

University of Wisconsin Geological and Natural History Survey 3817 Mineral Point Road Madison, Wisconsin 53705 (608) 263-7389

#### **SOIL SURVEY MAPS:**

United States Department of Agriculture Farm Service Agency Natural Resources Conservation Service (There are ASCS and NRCS offices in each county in the state.) USDA-Natural Resources Conservation Service 6515 Watts Road, Suite 200 Madison, Wisconsin 53719 (608) 264-5341

University of Wisconsin Extension Services County Office

#### **TOPOGRAPHIC MAPS:**

University of Wisconsin Geological and Natural History Survey 3817 Mineral Point Road Madison, Wisconsin 53705 (608) 263-7389

#### **WETLAND MAPS:**

United States Department of Agriculture Natural Resources Conservation Service (There is an NRCS office in each county in the state.)

#### SOURCES OF PUBLICATIONS

Appraisal Institute 550 W. Van Buren Street Suite 1000 Chicago, Illinois 60607

Tel.: 312-335-4100 FAX: 312-335-4200 Internet: http://www.appraisalinstitute.org

- *The Appraisal Journal* (quarterly)
- Valuation Insights & Perspectives (quarterly)
- Appraiser News Online
- Real Estate Outlook (semi-annually)

# International Association of Assessing Officers 314 West 10<sup>th</sup> Street Kansas City MO 64105-1616

Tel.: 312-819-6100 FAX: 312-819-6149

E-mail: webmaster@iaao.org Internet http://www.iaao.org

- Property Assessment Valuation, 2d ed.
- Fair and Equitable
- Issues in Appraisal and Assessment
- Assessment Journal (bimonthly)
- Assessment Practices Self-Evaluation Guide
- GIS Guidelines for Assessors
- Guide to Real Property Demonstration Appraisal Report Writing
- Legal Issues in Property Valuation and Taxation: Cases and Materials
- Property Appraisal and Assessment Administration
- Other publications available

# League of Wisconsin Municipalities 202 State St., Suite 300 Madison, Wisconsin 53702-2215

Tel.: 608-267-2380 FAX: 608-267-0645 In Wisconsin 1-800-331-5502

- Proceedings, Institute for Municipal Assessors
- Special Assessments in Wisconsin

Internet http://www.lwm-info.org/

#### Wisconsin Agriculture Statistics Service P.O. Box 8934 Madison, Wisconsin 53708-8934

Tel.: 608-224-4848 FAX: 608-224-4855 1-800-789-9277

Internet: http://www.nass.usda.gov/wi/

- Agricultural Land Sales
- Wisconsin Farm Reporter (24 times per year)
- Agricultural Statistics (annually)
- Other publications, price list available

Wisconsin Department of Administration Document Sales Unit P.O. Box 7840 202 South Thornton Avenue Madison, Wisconsin 53707-7840

Tel.: 608-266-3358 FAX: 608-261-8150 Credit Card Orders Only: 1-800-362-7253

Email: docsales@doa.state.wi.us

- Wisconsin Property Assessment Manual
- Wisconsin Blue Book
- Wisconsin Statutes (reprints of chapter laws)
- Various publications, catalog available

Wisconsin Department of Revenue Bureau of Assessment Practices P.O. Box 8971 Madison, Wisconsin 53708-8971

Tel.: 608-266-7750 FAX: 608-267-0835

E-mail: bapdor@dor.state.wi.us Internet: http://www.revenue.wi.gov/

- Chapter 70 (Wisconsin Statutes)
- Guide for Property Owners
- Guide for Board of Review Members
- Property Assessment Appeal Guide
- Mobile Home Guide
- Guide to the Property Assessment Process for Wisconsin Municipal Officials
- Wisconsin Property Assessment Manuals
- Study Information for Assessor Certification Exams

Wisconsin Farm Bureau Federation Box 5550 Madison, Wisconsin 53705-0550

Tel.: 608-836-5575 FAX: 608-828-5769 1-800-261-FARM

Internet: <a href="http://www.wfbf.com/">http://www.wfbf.com/</a>

Wis. Government Finance Officers Assn. c/o Kathy Kasza Village of Brown Deer 4800 W Green Brook Drive Brown Deer, WI 53223

Tel.: 414-371-3040 FAX: 414-371-3045

Internet: <a href="http://www.wgfoa.org/">http://www.wgfoa.org/</a>

Wisconsin Municipal Clerks Assn. W136 S8415 Holz Drive Muskego, Wisconsin 53150-4307

Tel.: 414-422-1864 FAX: 414-422-0288

The Quill (quarterly)

Internet <a href="http://www.wisclerks.org/2/home.asp">http://www.wisclerks.org/2/home.asp</a>

Wisconsin Register of Deeds Assn. (WRDA) Attn: Jane Light P.O. Box 1438 Madison, WI 53701

Tel.: 608-266-4141 FAX: 608-267-3110

E-mail: light@co.dane.wi.us

Internet http://www.wrdaonline.org/

Wisconsin Taxpayers Alliance 335 W. Wilson Street Madison, Wisconsin 53703-3694

Tel.: 608-255-4581 FAX: 608-255-0642

- Notice of Legislative HearingsWisconsin Government in Focus
- other publications

Internet <a href="http://www.wistax.org">http://www.wistax.org</a>

Wisconsin Towns Association W7686 County Road MMM Shawano, WI 54166

Tel.: 715-526-3157 FAX: 715-524-3917

Madison Office 44 East Mifflin Street Madison, WI 53703

Tel.: 608-256-0543 FAX: 608-256-3986

Internet http://www.wisctowns.com/

Wisconsin Association of Assessing Officers (WAAO) c/o Joan Spencer 630 South Central Ave. P.O. Box 727 Mansfield, WI 54449-0727

Tel.: 715-384-3856 FAX: 715-384-7831

E-mail: webmaster@waao.org
Internet: http://www.waao.org/

- Assessor's Voice of Wisconsin (AVOW) (newsletter)
- Exemption Video
- other publications available

#### **COST MANUALS AND SERVICES**

Marshall & Swift / Boeckh P.O. Box 26307 Los Angeles, California 90017-0307 Phone: (800) 544-2678

Internet: http://www.marshallswift.com

R.S. Means Company, Inc. 100 Construction Plaza P.O. Box 800 Kingston, MA 02364-0800 Phone: (800) 448-8182

Internet: http://www.rsmeans.com

Mobile Home/Recreational Vehicle Blue Books and Marine Blue Books Intertec Publishing Corp. Dept. TIG, P.O. Box 12901 Overland Park, KS 66282 Phone: (800) 262-1954

Internet: http://www.intertec.com

#### OTHER SUGGESTED PUBLICATIONS

Appraisal Institute, *The Dictionary of Real Estate Appraisal*, third edition (Chicago: Appraisal Institute, 1993).

Bloom, George F., and Harrison, Henry S., *Appraising the Single Family Residence* (Chicago: American Institute of Real Estate Appraisers, 1978).

Dasso, Jerome, *Computerized Assessment Administration* (Chicago: International Association of Assessing Officers, 1974).

Dilmore, G., *The New Approach to Real Estate Appraising* (Englewood Cliffs, New Jersey: Prentice-Hall, 1971).

Draper, N.R. and Smith, H., Applied Regression Analysis (New York: John Wiley & Sons, Inc., 1966).

Ellwood, L.W., *Ellwood Tables for Real Estate Appraising and Financing*, third edition (Chicago: American Institute of Real Estate Appraisers, 1970).

Hoag, John S., Fundamentals of Land Measurement (Chicago: Chicago Title Insurance Company, 1977).

International Association of Assessing Officers, *Property Assessment Valuation*, second edition (Chicago: IAAO, 1996).

Johnson, Irvin E., Selling Real Estate by Mortgage-Equity Analysis (Lexington: Lexington Books, 1976).

Kinnard, William N., Jr., Income Property Valuation (Lexington: Lexington Books, 1971).

Murray, William G., Farm Appraisal and Valuation, fifth edition (Ames, Iowa: Iowa State University Press, 1969).

Ring, A.A., *The Valuation of Real Estate*, second edition (Englewood Cliffs, New Jersey: Prentice-Hall, 1970).

Robinson, Peter C., *How to Appraise Commercial Properties* (Englewood Cliffs, New Jersey: Prentice-Hall, 1970).

Youngman, Joan, Legal Issues in Property Valuation and Taxation (Chicago: IAAO, 1994).

# A Standard System of Identifying and Coding Local Assessment Classification - Three Digit Level

Category	Code
Residential Sites	160
Residential River Frontage Value	181
Residential Lake Frontage Value	182
Residential Road Frontage Value	183
Residential Unmeandered Land	184
Total Residential Frontage Value	180
Residential Parcel Size Adjustment	190
Total Residential Lands	100
Commercial Sites	260
Commercial River Frontage Value	281
Commercial Lake Frontage Value	282
Commercial Road Frontage Value	283
Commercial Unmeandered Land	284
Total Commercial Frontage Value	280
Commercial Parcel Size Adjustment	290
Total Commercial Lands	200
Manufacturing Sites	360
Manufacturing River Frontage Value	381
Manufacturing Lake Frontage Value	382
Manufacturing Road Frontage Value	383
Manufacturing Unmeandered Land	384
Total Manufacturing Frontage Value	380
Manufacturing Parcel Size Adjustment	390
Total Manufacturing Lands	300
1st GradeTillable Land	411
2nd Grade Tillable Land	412
3rd Grade Tillable Land	413
Irrigated Land	414
Total Tillable Land	410
Orchards	420
Prime Pasture	441
Secondary Pasture	442
Residual Pasture	443 440
Total Pasture Cranberry Bogs	440 451
Tobacco	451
Ginseng	453
Muck	454
Ponds	455
All Other Agricultural Land Not Elsewhere Coded	456
Total Specialty Lands	450
Agricultural River Frontage Value	481
Agricultural Lake Frontage Value	482
Agricultural Road Frontage Value	483
Agricultural Unmeandered Land	484
Total Agricultural Frontage Value	480
Agricultural Parcel Size Adjustment	490
Total Agricultural Lands	400
	-

A-27 REVISED 12/04

**Appendix** 

Wisconsin Property Assessment Manual	Appendix	
Category	Code	
Municipal Owned	870	
Other Exempt	881	
Exempt Unmeandered Land	884	
Total Other Exempt and Exempt Unmeandered Land	880	
Total Specially Taxes Lands and Exempt Lands	800	
Total Parcel	900	

A-28 REVISED 12/04

# A Standard System for Identifying and Coding Local Assessment Classification - Three Digit Level

- 160 Residential Sites include all of the land under the buildings and area immediately surrounding them; land that is used for wells, septic systems, etc.
- 181 Residential River Frontage Value.
- 182 Residential Lake Frontage Value.
- 183 Residential Road Frontage Value.
- 184 Residential Unmeandered Land land which, because of a change in the course of a river or a drop in the water level, now is "high and dry." This land may be residential.
- 180 Total Residential Frontage Value.
- 190 Residential Parcel Size Adjustment.
- 100 Total Residential Lands is the total of all the residential land within a specified area.
- 260 Commercial Sites include all of the land under buildings, parking lots, etc., and area immediately surrounding them. Also includes the land used for wells, septic systems, etc.
- 281 Commercial River Frontage Value.
- 282 Commercial Lake Frontage Value.
- 283 Commercial Road Frontage Value.
- 284 Commercial Unmeandered Land land which, because of a change in the course of a river or a drop in the water level, now is "high and dry." This land may be commercial.
- 280 Total Commercial Frontage Value.
- 290 Commercial Parcel Size Adjustment.
- 200 Total Commercial Lands is a total of all the commercial land.
- 360 Manufacturing Sites the acreages of manufacturing sites are taken directly from the SAM rolls.
- 381 Manufacturing River Frontage Value.
- 382 Manufacturing Lake Frontage Value.
- 383 Manufacturing Road Frontage Value.
- 384 Manufacturing Unmeandered Land land which, because of a change in the course of a river or a drop in the water level, now is "high and dry." This land may be manufacturing.
- 380 Total Manufacturing Frontage Value.
- 390 Manufacturing Parcel Size Adjustment.

- 300 Total Manufacturing Lands is a total of all the manufacturing land within a specified area.
- 411 1st Grade Tillable Land land being used for farm purposes and made up of all those soil series and types shown on the County or Regional Soil Survey as possessing the best production capabilities with suitable slope and erosion ratings.
- 412 2nd Grade Tillable Land land being used for farm purposes which is plowed or capable of being plowed and made up of soil series and types shown on the County Soil Survey as having a lesser production capability than 1st grade soils through of good slope and erosion ratings. It also includes lands comprised of those soil types with the best production capability but whose poorer slopes and erosion ratings exclude them from being classed as 1st grade.
- 413 3rd Grade Tillable Land land being used for farm purposes which is plowed or capable of being plowed and made up of soil series and types on the Soil Survey with the poorest productivity rating or those soils of higher productivity with the poorest slope and erosion ratings which prevent them from being classed in a higher grade. Sometimes the poorest lands in this grade have been cultivated for a period of years and then cultivation has been abandoned. Such land is not included in this grade but in pasture.
- 414 Irrigated Land tillable land that is being irrigated.
- 410 Total Tillable Land is the total of all tillable land which constitute the 1st grade, 2nd grade, 3rd grade and irrigated sub-classes.
- 420 Orchards is an acre or more of land that has any type of orchard planted on it i.e., apples, cherries, etc.
- 441 Prime Pasture pasture adjacent to a road; with water; well drained; near buildings; good forage grasses; relatively open.
- 442 Secondary Pasture pasture lacking 3 or more of the above elements of prime pasture.
- 443 Residual Pasture transitional; not E or F; marginal usefulness among tillable acreage, e.g., drainage ditches, rocky knobs, frost pockets, sink holes or waterswamp.
- 440 Total Pasture all pasture land.
- 451 Cranberry Bogs include producing bogs and any surrounding land used directly in production such as ditches, dams, dykes, etc. It does not include, reservoirs; they should be classed as swamp. NOTE: Producing bogs are limited by the Federal Market Order and all producers are members of the Wisconsin Cranberry Growers Association. A list of growers can be obtained from the association. Nonproducing bogs should be classed as swamp.
- 452 Tobacco land used to produce tobacco.
- 453 Ginseng land used to produce ginseng.
- 454 Muck land composed of very poorly drained, organic soils. Typically muck is black or dark gray in color. Some of this land is cleared of natural vegetation, drained and used for producing mint, horseradish and potatoes. Some of the land has remained in natural vegetation.
- 455 Pond a small body of water not surrounded by swampland.
- 456 All Other Agricultural Land Not Elsewhere Coded all other specialty agricultural lands not included in the other 450 series will be included in this category.

- 450 Total Specialty Lands total of specialty lands and other agricultural land not elsewhere coded in the 450 series of codes.
- 481 Agricultural River Frontage Value.
- 482 Agricultural Lake Frontage Value.
- 483 Agricultural Road Frontage Value.
- 484 Agricultural Unmeandered Land land which, because of a change in the course of a river or a drop in the water level, now is "high and dry." This land may be agricultural.
- 480 Total Agricultural Frontage Value.
- 490 Agricultural Parcel Size Adjustment.
- 400 Total Agricultural Lands this is a total of all tillable land plus total pasture and transitional land, orchards, cranberry bogs and agricultural homesites. The total for this code represents all land used for agricultural purposes.
- 501 Fallow 1st Grade Tillable Land Code 411 lands left fallow.
- 502 Fallow 2nd Grade Tillable Land Code 412 lands left fallow.
- 503 Fallow 3rd Grade Tillable Land Code 413 lands left fallow.
- 504 Fallow Pasture Land pasture land left fallow.
- 505 Total Fallow Lands all fallow land.
- 511 Swamp is water saturated land. The land is always low and usually displays small bodies or winding channels of open water. Organic soil texture and very high water tables are also characteristic of swamp.
- 512 Waste can refer to many land features such as bedrock outcrops, extremely steep slopes (over 30%), slag piles, and other non-productive land.
- 513 Conservation Easements these are normally lands in which a permanent easement either restricting farm use or for hunting and fishing rights are held either by the DNR or the Federal Fish and Wildlife Service. These lands would normally be classified as pasture or swamp and waste.
- 510 Total Swamp and Waste is the total of 511, 512 and 513.
- 531 Quarries, Pits and Mines these are quarries, pits and mines not listed on the SAM roll. If they are producing they may be listed on the SAM roll and carried as manufacturing. If they are not, they are classed as 531 whether they be non-producing or abandoned.
- 532 Privately Owned Sanitary Land Fills, Dumps, etc.
- 530 Total Quarries, Pits and Mines and Privately Owned Sanitary Land Fills, Dumps, etc. is the total of 531 and 532.

- 540 Unmeandered Waters Privately Owned Non-navigable those that do not have their bounds established on the government survey. An example would be a non-navigable stream that has changed its course. The government survey would indicate land where the water now flows. This section would be unmeandered privately owned water. By the same token, the former river bed would be classed as unmeandered land.
- 581 Residual River Frontage Value.
- 582 Residual Lake Frontage value.
- 583 Residual Road Frontage Value.
- Residual Unmeandered Land land which, because of a change in the course of a river or a drop in the water level, now is "high and dry." This land may be residual.
- 580 Total Residual Frontage Value.
- 590 Residual Parcel Size Adjustment.
- 500 Total Residual Lands the total of all residual land.
- 611 Primary Forest land covered with productive timber; has excellent access; has utilities available; is high and dry.
- 612 Secondary Forest small wooded pockets interspersed among tillable land; has poor access; is marginal in production.
- 613 Residual Forest low and wet; nearly inaccessible.
- 614 Cutover land in a transitional stage between forest and its next use; trees have been removed by logging.
- 610 Total Forest and Cutover total of all forest lands coded in the 610 series of codes.
- 651 Seedlings land planted in pines 0-3 feet tall where you cannot determine if ultimate use is logging or cutting Christmas tress.
- 652 Pine Plantation land planted with unsheared pines for the purpose of logging.
- 653 Christmas Tree Plantation land planted with sheared pines to be cut for Christmas trees. Shearing usually begins when trees are approximately 4 feet tall. Cutting usually occurs at 8-10 years maturity.
- 650 Total Seedling, Pine and Christmas Tree Plantations total land planted in seedlings, pine or Christmas trees.
- 681 Forest River Frontage Value.
- 682 Forest Lake Frontage Value
- 683 Forest Road Frontage Value.
- 684 Forest Unmeandered Land land which, because of a change in the course of a river or a drop in the water level, now is "high and dry." This land may be forest land.

- 680 Total Forest Frontage Value.
- 690 Forest Parcel Size Adjustment.
- 600 Total Forest Lands is the total of all forest lands.
- 700 Other Homesites includes all of the land under the buildings and area immediately surrounding them; land that is used for wells, septic systems, etc
- 811 Regular Forest Crop, Special Forest Crop, Managed Forest Land and Woodland Tax.
- 812 Utilities this classification includes all utilities such as electric companies, gas companies, railroads, etc., subject to taxation under Chapter 76.
- 810 Total Specially Taxed Lands reflects the total of specially taxed lands.
- 820 County Forest Crop forest lands which have been entered by action of county boards under Sec. 28.10 into the forest crop program under Sec. 77. This land is listed in the assessment roll under County Forest Crop Acres.
- 830 Federally Owned all of federally owned lands. If it is federally owned, it may be exempt from assessments. Examples are U.S. highways, federally owned forest, etc.
- 841 State Owned Meandered Waters all navigable bodies of water are property of the state. Their bounds have been established on the government survey.
- 842 State Owned Navigable Waters again, all navigable waters are property of the state. State owned navigable waters are those that have not had their bounds established on the government surveys. For example, new river channels or elevated lake levels may have occurred since the original government survey.
- 843 All Other State Owned as the category implies. Examples are: state highways, state owned forests, conservation lands, etc.
- 840 Total State Owned is the total of the 840 series.
- 850 County Owned all county owned lands.
- 860 School Owned all school owned lands.
- 870 Municipal Owned includes such things as dumps and sanitary land fills if not privately owned. All municipal owned lands fall into this category.
- 881 Other Exempt includes lands used for Lions Foundations, scouts, Bible camps, etc. (Sec. 70.11).
- 884 Exempt Unmeandered Land land which, because of a change in the course of a river or a drop in the water level, now is "high and dry," this land may be exempt property belonging to a unit of government or may be part of a parcel qualifying for an exemption under Sec. 70.11.
- 880 Total Other Exempt and Exempt Unmeandered Land is the total of 881 and 884.
- 880 Total, Other Lands the total of all exempt lands.
- 900 Total Parcel is the total acreage summation. For example, the 100, 200, 300, 400, 500, 600, 700, and 800 categories when added together, will equal the total parcel.

#### PERCENT CHANGE

A parcel of land that was valued at \$17,500 has been reassessed to a value of \$21,400. What is the percent change in the valuation of the parcel? To calculate the percent change in any number, multiply the quotient of the difference between the two values of the number, divided by the base (previous) value of the number, by 100: percent change = 100 [(new value - base value)/base value].

The percent change in the value of the parcel above is 22.3%.

100[21,400 - 17,500)/17,500] = 100[3,900/17,500] = 100(.22285) = 22.3%.

#### INTERPOLATION

Interpolation is a process whereby an unknown number between two given data points is determined. Interpolation assumes a linear relationship between data points. The process of interpolation will be illustrated in the calculations below.

The cost of a factory weighing scale is dependent on its weight capacity and surface area. The X-axis of this cost table shows the tonnage capabilities of the scale; wile the Y-axis shows the square footage of the scale's surface. The tabular values are the cost of the scales associated with those pairs of criteria.

				Factory Scales		
X	$\rightarrow$	1	5	10	25 Tons	
Υ↓						
Square	15	4,236	5,748	7,638	13,308	
Footage	30	5,147	6,510	8,214	13,326	
	48	6,516	7,578	8,906	12,889	
	63	7,275	8,256	9,482	13,160	
	75	8,130	8,936	9,942	12,962	

From the table, the cost of a 30 square foot, 5 ton capacity scale is \$6,510. However, how is the cost of a 60 square foot scale with a one ton capacity determined? Although a cost for that scale is not shown on the table, it can be calculated by interpolation. The estimated cost for the 60 foot/1 ton scale will be between \$6,516 and \$7,725, the costs for the 48 and 63 square foot, one ton scales, respectively. Furthermore, the estimated cost will be closer to \$7,275 than \$6,516 since the desired scale's size is closer to 63 square feet than it is to 48 square feet. This cost will be the same proportionate distance between the two tabular limits for cost (\$6,516 and \$7,275) as the desired area of 60 is between the two tabular areas (48 and 63).

The difference between the desired area and the smallest area (60-48 = 12) and, total difference between the two tabular areas (63-48 = 15), are the first calculated. The difference between the two known costs is determined (\$7,275-\$6,516=\$759); and, that remainder is multiplied by the ratio of the area's differences:  $\$759 \times 12/15 = \$607.20$ . This product is the proportionate amount that the estimated cost is above the cost associated with the lower area. Adding this amount to that cost (\$6,516 + \$607.20) results in an interpolated value for the 60 square foot/1 ton scale of \$7,123.20.

This process is illustrated as follows:

step: comment:

[1] (60-48)/(63-48) = 12/15 ratio between areas

[2] 7275 - 6516 = 759 difference between known costs

[3]  $759 \times 12/15 = 607.20$  difference times ratio

[4] 607.20 + 6516 = 7123.20 product added to the lower cost = interpolated value

The interpolation in the above example occurred in the vertical axis of the table. Interpolation can also occur along the horizontal axis. For example, the cost of a 15 square foot scale with 4 ton capability is interpolated as follows:

[1] (4-1)/(5-1) = 3/4 ratio between indices

[2] 5748 - 4236 = 1512 difference between known costs

[3]  $1512 \times 3/4 = 1134$  difference times ratio

[4] 1134 + 4236 = 5370 product added to the lower cost = interpolated value

What is the cost of a 35 square foot scale with a 7 ton capacity? Neither of the stated criteria for this scale are shown on the table. A double interpolation (both horizontal and vertical) must be performed in order to calculate the cost. The computations below, show that the sequence of the interpolation does not make a difference in the final estimate.

#### Horizontal:

- [1] (7-5)/(10-5) = 2/5
- [2] 8214 6510 = 1704
- $[3] 1704 \times 2/5 = 681.60$
- [4] 681.60 + 6510 = 7191.60 [30 square foot/7 ton scale]
- [5] 8906 7578 = 1328
- [6] 1328 x 2/5 = 531.20
- [7] 531.20 + 7578 = 8109.20 [48 square foot/7 ton scale]
- [8] (35-30)/(48-30) = 5/18
- [9] 8109.20 7191.60 = 917.60
- [10]  $917.60 \times 5/18 = 254.89$
- [11] 254.89 + 7191.60 = 7446.49 [35 square foot/7 ton scale]

#### Vertical:

- [1] (35-30)/(48-30) = 5/18
- [ 2] 7578 6510 = 1068
- $\begin{bmatrix} 3 \end{bmatrix}$  1068 x 5/18 = 296.67
- [4] 296.67 + 6510 = 6806.67 [35 square foot/5 ton scale]
- [ 5] 8906 8214 = 692
- [6] 692 x 5/18 = 192.22
- [ 7] 192.22 + 8214 = 8406.22 [35 square foot/10 ton scale]
- [8] (7-5)/(10-5) = 2/5
- [ 9] 8406.22 6806.67 = 1599.55
- [10]  $1599.55 \times 2/5 = 639.82$
- [11] 639.82 + 6806.67 = 7446.49 [35 square foot/7 ton scale]

Many statistical and financial calculators are able to estimate this linear function and interpolate a cost using simple linear regression. The X and Y values for the data pairs are entered into the calculator which is then used to estimate any other X or Y value. The calculator's handbook is the best source to determine if this process is possible on that machine.

Interpolation assumes a linear relationship exists throughout the table. The values in the table should be examined to see whether they vary at some constant rate, or with constant differences, or according to some other algebraic law. If the variation is not uniform, the reasonableness of the interpolation will be in question.

#### **EXTRAPOLATION**

Extrapolation is a process of estimating a value lying outside the range of data pairs given in a table.

What would be the cost of a 100 square foot scale of 5 ton capacity? The desired square footage is beyond the indices of the table. The use of a linear estimation process on a calculator mentioned above, is the easiest way to calculate this extrapolated cost.

Manually, extrapolation involves solving the linear equation for the estimated value of Y where: Y = A + Bx. For this equation, n = number of data pairs; A = mean(Y) - B[mean(X)]; and,  $B = [sum(XY) - (sum(X) sum(Y))/n]/[sum(X^2) - ((sum(X)^2)/n)]$ . Using the five costs from the five ton column as the Y values and their associated square footages as the X values, the following values can be calculated for A and B: B = 53.13; A = 4950.99.

Therefore, for an X of 100 square feet, the extrapolated cost for Y will be \$10,263.99: [4950.99 + 53.13(100) = 10263.99].

The inherent danger in extrapolation, is the same as for interpolation. A linear relationship is assumed to exist throughout (and beyond) the table's data pairs. The extrapolated value of \$10,264 for the 100 square foot/5 ton scale is accurate for the values and relationships assumed for the data pairs on the cost table. However, those assumptions may be wrong for data pairs outside the lower and upper limits of the table. Therefore, extrapolation, if done at all, should be performed with extreme caution; and, with the understanding that the reliability of extrapolated value will be subject to question.

### CASH EQUIVALENT FINANCING

According the *Uniform Standards of Professional Appraisal Practice*, the definition of market value is the most probable price which a property should bring in a competitive and open market under all conditions requisite to a fair sale, the buyer and seller each acting prudently and knowledgeably, and assuming the price is not affected by undue stimulus. Implicit in this definition is the consummation of a sale as of a specified date and the passing of title from seller to buyer under conditions whereby:

- 1. Buyer and seller are typically motivated;
- 2. Both parties re well informed or well advised, and acting in what they consider their own best interests;
- 3. A reasonable time is allowed for exposure in the open market;
- 4. Payment is made in terms of cash in U.S. dollars or in terms of financial arrangements comparable thereto; and
- 5. the price represents the normal consideration for the property sold unaffected by special or creative financing or sales concessions granted by anyone associated with the sale.

The best indication of market value would be an arm's-length sale of the property paid for totally in cash if, according to professionally accepted appraisal practices, the sale conforms to recent arm's-length sales of reasonably comparable property. However, because of the large dollar amounts involved in real estate transactions, strictly cash sales are rare. In most transactions, the buyer pays a portion of the sales price in cash and borrows the remainder. The seller rarely keeps all of the purchase price. The seller usually has a mortgage and a real estate commission to pay. In addition, both the buyer and seller may have to pay closing costs.

The process of cash equivalency is to analyze the transaction, to determine whether or not any of the financing conditions had an affect on the sales price, and to determine the amount that the sales price was affected. Cash equivalency assumes that through this process the transaction can be adjusted to a cash amount that is indicative of market value. The cash equivalency process is designed to adjust only financial items. This process is not designed to adjust those items that make the transaction a non-arm's-length transaction. For example, this process does not attempt to make adjustments for the length of time that the property was on the open market, that the buyer or seller was not knowledgeable, or that the buyer or seller was compelled to act.

The purpose of this section is to explain the basis for the adjustments for cash equivalency, what elements of a transaction do and do not need adjustment, and how to make the various adjustments. Note: When using the comparable sales approach, the cash equivalent adjustment must be made before making any other adjustments.

#### BASIS FOR CASH EQUIVALENCY

There are several reasons for making cash equivalent adjustments. Cash equivalent adjustments are required by statute, by court case, and by appraisal theory. In State ex. rel. Flint v. Kenosha County Rev. Bd., 126 Wis. 2d 152, 376 NW 2d 364, (1985), the court held that the law requires the use of the cash equivalency adjustment in assessing real property based upon the sale of comparable properties.

Section 70.32, Stats., directs the assessor to use professionally acceptable appraisal practices. Appraisal theory states that there may be a difference between sales price and market value. The arm's-length sale of a property is the best evidence of market value. However, not all sales are arm's-length. For example, the sale between a parent and child, is usually not an arm's-length sale. Even a sale that is arm's-length may not be market value. For example, a sale that is not recent will not represent market value; but, may be adjusted to show the effect of time on the sales price and, thus, become an indication of market value. Similarly, a property may sell for a price that is influenced by the financing terms. By making the adjustment as outlined in this section, the assessor can adjust this sale so that it becomes an indication of market value.

#### SALES NOT NEEDING ADJUSTMENT

Not every sale needs adjustment. Nor does every condition of a sale need adjustment. It is important that the assessor realizes what elements or conditions of a sale are "typical" of the market place and for which no adjustments need be made. It may be helpful to describe what a typical, or usual, transaction involves. A property owner lists the property with a real estate broker for a specific price. Either that broker or another broker produces a buyer who makes an offer at a price that is acceptable to the seller. This process may involve offers from several different buyers or offers and counter-offers between the buyer and the seller. The buyer agrees to pay a certain percentage of the sales price in cash and obtains the balance as a loan from a bank, savings and loan, credit union, or other third-party that is in the business of making real estate loans. At the closing, the seller receives the money, pays a commission to the real estate broker, pays off any outstanding mortgages on the property, and keeps the balance. Unless there is some unusual circumstance connected with this transaction, the sales price should need no adjustment to be an indication of market value. The sales price may need adjustment for such items as number of bedrooms, size, location, etc. in order to be used as an indication of market value for other properties.

## **Typical Financing**

The buyer in this transaction obtains a loan from a bank, savings and loan, credit union, or other third party that is in the business of making real estate loans. Because few transactions are strictly cash, most purchasers obtain a loan to cover part of the purchase price. This is typical of the real estate market and the assessor need make no adjustment for this.

## **Closing Costs**

Closing costs are fees usually expressed as a percentage of the loan amount charged to the buyer by the financial institution to cover the costs of processing the loan. These costs include an appraisal of the property, legal fees, survey, credit checks, and other costs associated with the processing of the loan. Since these costs are based on the loan and do not affect the sales price, no adjustment need be made for them. Closing costs should not be confused with seller's points which do affect the sales price and will be discussed later.

## **Real Estate Commissions**

Real estate commissions are the fees paid to the broker by the seller for bringing about the sale of the property. The commission is usually expressed as a percentage of the sales price and varies depending on the type of property involved and can vary from broker to broker. The real estate commission is considered an economic cost of acquiring the property and no adjustment need be made for it.

Properties sold by the owner will require a more thorough analysis. An owner who is knowledgeable and willing to devote a sufficient amount of time and energy should be able to receive a price close to or the same as if sold through a broker. If the seller could only obtain the same price as the broker less the commission, a prudent seller would not waste the time and effort necessary to sell the property without a broker. A prudent buyer should be willing to purchase a property for the same or nearly the same amount whether it is sold by the owner or through the broker. However, not all buyers and sellers are prudent. Therefore, the assessor will have to analyze each transaction not involving a broker to determine whether this affected the sales price. Any adjustment made for this situation should be made after the cash equivalency adjustment.

#### **Income Tax Considerations**

Income tax considerations can influence the structuring of the real estate transaction. One party may wish to structure the transaction so that some taxes are deferred, some taxes are treated as capital gains, or some of the price can be classified as a deductible expense. Although income tax considerations can and do play a role in the structuring of the transaction, they rarely influence the sales price of the property and, therefore, have no influence on the cash equivalency adjustment.

#### Title Insurance

Title insurance is often required by lending institutions to protect against any loss because of a defect in the title. This is not a part of the real estate transaction and has no affect on the sales price.

#### Transfer Fee

The sale of real estate usually requires the filing of a new deed with the County Register of Deeds. A transfer fee of  $30\phi$  per \$100 is required for all recordings except those exempted by statute. Although the transfer fee is based on the sales price or estimate of value, the fee has no affect on the sales price and no adjustment need be made for it.

#### SALES NEEDING ADJUSTMENT

The conditions of the sale that need adjustment are those noncash items that either have an affect on the sales price or are not expressed in cash. Remember, the purpose of the cash equivalency adjustment is to convert noncash items into their worth as cash in order to arrive at a market value estimate of the worth of the property. The noncash items can be divided into either tangible or intangible items.

## **Tangible Items**

Some real estate transactions will include such items as real estate, automobiles, boats, jewelry, furniture, and other items of tangible property as part of the purchase price. In many cases a recent appraisal of the real estate will have been made. The assessor should review the appraisal to be sure that it represents market value. If there is no appraisal or the appraisal does not represent market value, the assessor will have to make a market value estimate of the property. Similarly, for the other tangible items, appraisals may exist for these items or, the assessor should consult "blue books" or experts in these fields for estimates of the worth of the property.

## Intangible Items

Intangible items are items that have little worth in and of themselves but are representative of greater worth. Money is an intangible item in that the worth of \$100 does not represent the value of the paper or metal coins involved. This section gives a brief explanation of different intangible items that may be involved in a cash equivalency transaction.

## **Seller's Points**

Seller's points are additional percentages of the loan amount paid by the seller to enable the purchaser to obtain a loan through guaranteed loan programs such as the Veteran's Administration (VA) or Federal Home Administration (FHA). These programs restrict the maximum interest rate that a lending institution can charge the borrower. This rate is usually less than the current rate being charged by the institution. For the institution to achieve the desired rate, it charges points (a point is one percent of the loan amount). The points increase the yield that the lending institution receives to an amount equivalent to a loan at the market interest rate. Federal law prohibits the buyer from paying points. Therefore, the seller has to pay them. The seller usually either raises the selling price or does not reduce the asking price as much as the seller would for a "cash" sale. Either way the sales price is higher than it would be for a normal transaction and, thus, requires a cash equivalent adjustment.

#### Stocks and Bonds

Stocks and bonds represent ownership or liens on businesses and other property. Stocks and bonds have a par or face value on the certificates. However, this is not necessarily market value and thus, requires a cash equivalent adjustment.

## **Assumed Mortgages**

The seller usually must pay off any existing mortgage at the time of the sale. In some cases, the buyer may be allowed to continue the payments as if nothing had happened. This is called an assumed mortgage and can be advantageous to the buyer provided that the interest rate is below the current market rate. Because the assumed interest rate is less than the market interest rate, a cash equivalent adjustment is necessary. The purchaser still has to make a down payment to the seller and often obtain additional financing. Most mortgages written currently do not allow for loan assumption. Those that do usually require a fee from the purchaser that provides the lender with the same return as a current mortgage.

## **Blended Mortgages**

A blended mortgage takes the outstanding mortgage loan balance and interest rate and the new loan amount and interest rate and blends them into one mortgage. This is usually done by weighing the loan balances by the interest rate of each loan to come up with a new interest rate. Since the existing interest rate is below the current market rate, a cash equivalent adjustment is necessary.

# **Wrap-Around Mortgage**

A wrap-around mortgage is subordinate to but inclusive of an existing mortgage(s) on a property. In general, a third-party lender refinances the property by assuming the existing mortgage (and its debt service) and "wraps around" a new junior mortgage. The wrap-around lender extends to the borrower an amount equal to the difference between the balance outstanding on the existing mortgage(s) and the face amount of the new loan.

An alternative "wrap-around" is when the seller continues to pay off the existing institutional loan while the buyer makes payments on a seller financed loan. This allows the buyer the advantage of continuing the payments on an existing mortgage at a lower interest rate. In either case, since part of the mortgage is at a below market interest rate, a cash equivalent adjustment is necessary.

#### **Land Contracts**

Land contracts are seller carried loans at a less than market interest rate. They are usually for a short-term (usually 3-4 years) at which time the buyer obtains a loan from an institutional lender. The sales price is usually raised to compensate the seller for the below market interest rate. The buyer gets to pay the below market interest rate for several years in anticipation of interest rates being lower when the time comes to obtain an institutional loan. The use of the land contract also enables the buyer to purchase a property with a smaller down payment than an institutional lender would require. The balance of the purchase price due at the end of the land contract is often referred to as a "balloon" payment. Since the loan is made at a below market interest and the sales price raised because of it, a cash equivalent adjustment is necessary.

## **Subsidized Down Payment**

Many of today's mortgages require the buyer to make a substantial down payment. In order to allow the buyer to purchase the property, the seller will provide the down payment at a below market interest rate. The balance of the purchase price is financed through an institutional lender. Because the seller makes the loan at a below market interest rate, a cash equivalent adjustment is necessary.

# Interest Only Payments, Then Equal Amortization

In this type of financing, the buyer makes only the interest payment on the mortgage for several years. No principal payments are made. At the end of this period, the buyer makes amortization payments to cover both the principal and interest. This is done by a buyer who hopes that either interest rates will come down in several years or that the buyer's income will rise enough over several years to cover the interest and principal payments. Because the buyer is making lower payments than normal, a cash equivalent adjustment is necessary.

# STEPS IN THE CASH EQUIVALENT ADJUSTMENT

## **Determining the Date of Adjustment**

It is important that the assessor make sure that all data regarding the cash equivalent adjustment reflect the actual conditions on the date of sale. Interest rates, the availability of mortgage money, mortgage terms and conditions, and the value of noncash items will change over time. Therefore, the assessor must make sure that the cash equivalent adjustment reflects the conditions on the date of the sale. This date is established from the date of conveyance entered on the real estate transfer return. The closing date and transfer date could be several months after the sales terms were agreed upon and conditions may have changed since then.

## **Identify the Noncash Components**

In this step, the assessor determines what noncash items (both tangible and intangible) are involved in the transaction. This would be all elements except cash and include real property, personal property, assumed loans, new loans, seller's points, stocks and bonds, and other items.

# Ascertain the Face Value and Market Value of the Noncash Components as of the Date of Sale

In this step, the assessor determines the face value of any new mortgages and the outstanding balance of any assumed loans. The face value of new loans will be stated in the note and the outstanding balance of an existing loan can be readily calculated. The market value of stocks and bonds can be looked up in various financial papers. The market value of automobiles can be looked up in various "blue books." The market value of real estate, paintings, jewelry, etc. should have been established by appraisals done near the date of sale. If no appraisals were made, the assessor will either have to make an appraisal or consult an expert in that field to determine the market value of the item.

# **Determine the Terms and Conditions of the Financing**

In this step, the assessor determines the interest rate, down payment, amortization period, number of payments, timing of payments, seller points, and balloon for the loan, land contract, or other financing instrument.

# **Determine the Terms and Conditions of Typical Financing**

In this step, the assessor determines the same items as in the previous step that are typical or normal for the marketplace. The assessor should talk to real estate brokers, lenders, and appraisers to determine what is typical for the municipality for that type of property. The Department recommends using the Federal Land Bank interest rate for most preferred borrowers adjusted to reflect the required cost of stock purchase as the typical interest rate for agricultural property.

## Make the Adjustment as Needed

In this step, the assessor makes the calculations necessary to determine the value of the cash equivalent financing. Specific examples are given in the next section. The assessor must have access to Compound Interest Tables to make the adjustment.

# **Determine the Cash Equivalent Value of the Property**

In this step, the assessor adds the cash equivalent value of all noncash items to any cash payments to arrive at the cash equivalent value of the property.

#### **EXAMPLES OF CASH EQUIVALENT ADJUSTMENTS**

This section gives examples of how to apply the steps listed in the previous section to the various financing conditions of the sale that need adjustment. Some of the examples will be applicable to more than one situation and will be so identified.

#### **Seller Points**

Seller points are charged when the lending institution has to make a below market loan (VA or FHA) and charges the seller points (one point equals one percent) to give the lender the equivalent of the market interest rate. The points are charged on the loan amount and should be subtracted from the purchase price to yield the cash equivalent value. In this example, the purchase price is \$100,000, the buyer obtains a 95 percent loan, and the seller must pay 4 points.

Purchase Price	\$100,000
Less: Down Payment	<u> </u>
Loan Amount	95,000
	<u>x .04</u>
Seller Points	\$ 3,800
Purchase Price	\$100,000
Less: Seller Points	<u>- 3,800</u>
Cash Equivalent Value	\$ 96,200

# **Discounting Payments**

This adjustment is made when the buyer obtains a below market interest rate. The assessor calculates the payment at the below market interest rate. This is done by multiplying the loan amount times the periodic payment factor at the below market interest rate (from column 6 of the Compound Interest Tables). The payment is then divided by the periodic payment factor at the market interest rate. In this step, the assessor determines what loan amount at the market interest rate would require the same monthly payment as the below market loan. This result is the cash equivalent value of the financing. This amount is added to the down payment to yield the cash equivalent value of the transaction

NOTE: For information on the use of Compound Interest Tables, please refer to the Appendix in this Manual. In the following examples CEV stands for Cash Equivalent Value. PPF stands for Periodic Payment Factor.

Assume that a buyer purchases a property for \$100,000 with a 25 percent down payment, a 20 year term, at an 8 percent rate of interest. All conditions are normal except that the market interest rate is 10 percent. All payments are assumed to be monthly.

Purchase Pr	\$100,000
Less: Down Payment	- <u>25,000</u>
Loan Amount	75,000
PPF (20 years @ 8%) Monthly Payment PPF (20 years @ 10%) CEV of Financing	x .008364 \$ 627.30
Down Payment	\$ 25,000
CEV of Financing	65,005.18
CEV of Transaction	\$ 90,005.18
rounded	\$ 90,000

An alternative method to determine the cash equivalent value is to calculate the monthly payment as above and then to determine the present value of this income stream at the market interest rate by multiplying the monthly payment by the factor from column 5 of the Compound Interest Tables at the market interest rate.

Purchase Price		\$100,000
Less: Down Payment		-25,000
Loan Amount		75,000
PPF (20 years @ 8%)		x .008364
Monthly Payment		\$ 627.30
PV Coefficient (20 years	@ 10%	x 103.624619
CEV of Financing	0	\$ 65,003.72
_		
Down Payment		\$25,000
CEV of Financing		65,003.72
CEV of Transaction		\$ 90,003.72
rounded		\$ 90,000

Both methods produce the same result and can be used in valuing assumed mortgages, land contracts, or any financing at below market interest rates. This procedure will be used as part of the process of determining the cash equivalent value in several of the following procedures.

## **Mortgage With Balloon**

This type of financing involves payments at a below market interest rate with final payment of the balance at some time in the future. This is usually done in hopes that in several years the interest rate will drop enough for the buyer to finance the loan with a typical lending institution. This is done by discounting the payments (as done in the previous example) for the length of the below market interest rate loan. The next step is to determine the present worth of the payments to be made to the lending institution. This is done by multiplying the monthly payment times the Present Value of an Annuity (from column 5 of the Compound Interest Tables). Since these payments will not begin for several years, the present value of this income stream must be calculated by multiplying the present value, determined in the previous step by the Present Value of a Reversion factor (from column 4 of the Compound Interest Tables) at the market interest rate at the time of sale. Then add the down payment, the discounted payments, and the present value of the reversion to determine the cash equivalent value of the transaction.

Assume: The purchase price of the property is \$100,000. The seller will carry the loan for 5 years based on an 8 percent loan for 20 years. At the end of 5 years, the buyer anticipates getting a loan from a lending institution at 8 percent for the remaining 15 years. The current market interest rate is 10 percent. The buyer also makes a 10 percent down payment.

Purchase Price	\$ 100,000
Less: Down Payment (10%)	<u> </u>
Loan Amount	\$ 90,000
PPF (20 years @ 8%)	x .008364
Monthly Payment}	\$ 752.76
PPF (5 Years @ 10%)	÷ .021247
CEV of Discounted Payments	\$ 35,429

#### Value of the Balloon:

Monthly Payment (as	
calculated above)	\$ 752.76
PV Coefficient (15 yrs	
@ 8%)	x 104.640591
PV of Income Stream	\$ 78,769.25
PV of Reversion (5 yrs	
@ 10%)	x .607788
CEV of Balloon	\$ 47,875.01
Down Payment	\$ 10,000
CEV of Discounted Payments	35,429.00
CEV of Balloon	47,875.01
CEV of Transaction	\$ 93,304.01
rounded	\$ 93,300

# **Assumed Mortgage & Conventional Mortgage**

When a mortgage is assumed it rarely provides the total amount that the buyer needs to borrow. The buyer will need to obtain an additional loan for the balance of the purchase price. The cash equivalent value is calculated by determining the present worth of the remaining income stream for the assumed mortgage and adding it to the value of the new loan, assuming it is at the market interest rate, and the down payment.

Assume: The purchase price is \$100,000. The buyer makes a down payment of 10%, or \$10,000. The buyer assumes a mortgage which was written 5 years ago for \$50,000 for 20 years at 8% and has a remaining balance of \$43,750. The buyer also obtained a mortgage from a lending institution for the remainder of the purchase price, \$46,250, for 20 years at the market interest rate of 10%.

Assumed Mortgage Original Amoun	st \$50,000
PPF (20 years @ 8%)	x .008364
Monthly Payment	418.20
PPF (15 years @ 10%)	÷ .010746
CEV of Assumed Mortgage	\$38,916.81
Down Payment	<u> </u>
Face Value of New Mortgage	46,250
CEV of Assumed Mortgage	38,916 .81
CEV of Transaction	\$ 95,166.81
rounded	\$ 95,200

If the buyer obtained the new mortgage at a below market interest rate, the assessor would use the Discounting Payments procedure as previously explained to determine the cash equivalent value of the new mortgage. The assessor would add this value to the cash equivalent value of the assumed mortgage and the down payment to determine the cash equivalent value of the transaction.

# **Blended Mortgage**

A blended mortgage has the same principle as the previous example except that the two separate mortgages are weighted or "blended" into one new mortgage at a below market interest rate. The assessor discounts the payments for this new mortgage and adds it to the down payment to determine the cash equivalent value of the transaction. For this example we will assume the same conditions as the previous example. Determining the blended rate:

Assumed	$$43,750 \div $90,000 = 48.6\%$
Mortgage	$$46,250 \div $90,000 = 51.4\%$
New Mortgage	\$90,000 = 100.00
Assumed Mortgage Rate New Mortgage Rat Blended Rate	$8\% \times 48.6\% = 3.9\%$ $10\% \times 51.4\% = \frac{5.1\%}{9.0\%}$
Purchase Price Less: Down Payment	\$100,000 - 10,000
Loan Amount PPF (20 years @ 9%) Monthly Payment	90,000 <u>x .008997</u> 809.73
PPF (20 years @ 10%)	÷ .009650
CEV of Financing	\$ 83,909.84
CEV of Financing	\$ 83,909.84
Down Payment	- 10,000
CEV of Transaction	\$ 93,909.84
rounded	\$ 93,900

The cash equivalent value obtained by this method is slightly different from the results obtained in the previous example because the buyer assumed a mortgage with a 15 year term in the previous example. The blending of that mortgage into a 20 year mortgage in this example lowers the present value of the financing because the assumed loan in the previous example is recovered over a shorter period of time and thus has a higher value than the blended loan.

# Interest Only Payments, Then Equal Amortization

In this financing arrangement, the buyer makes only the interest payments on the mortgage for a certain period of time. At that time, the buyer pays equal amortization payments over a period of time to pay off the mortgage. The assessor discounts the interest payments as done in previous examples. The assessor also discounts the amortization payments and, since they do not start for several years, the assessor must determine the present worth of the income stream deferred for several years. The assessor adds the cash equivalent value of the two income streams to the down payment to determine the cash equivalent value of the transaction.

Assume: The purchase price is \$100,000 and the buyer makes a 20 percent down payment. The buyer makes interest only payments for three years, then amortization payments for 15 years, both at 8 percent interest. The market rate of interest is 10 percent.

Purchase Price	\$100,000
Less: Down Payment	<u> </u>
Loan Amount	\$180,000
Interest Rate	<u>x</u> .08
Annual Interest Payment	\$ 6,400
1 2111 VIII 211 VII VII VII VII VII VII VII VII VII V	÷ 12
Monthly Payments	533.33
PV Annuity Factor (3 yrs @ .10)	x 30.991235
CEV of Interest Payments	16,528.56
Loan Amount	\$ 80,000
PPF (15 years @ 8%)	x .009557
Monthly Payment	764.56
PPF (15 years @ 10%)	÷ .010746
Deferred Value Income Stream	\$71,148.33
PV of Reversion (3 yrs @ 10%)	x .741739
CEV of Amortization Payments	\$52,773.49
Down Payment	\$20,000
CEV of Interest Payments	16,528.56
CEV of Amortization Payments	\$52,773.49
CEV of Transaction	\$89,302.05
rounded	\$89,300

# **Subsidized Down Payment**

Many of today's mortgages require the buyer to make a substantial down payment. In order to allow the buyer to purchase the property, the seller may provide part or all of the down payment at a below market interest rate. The balance of the purchase price is financed through a lending institution. The assessor discounts the payments on the seller financed down payment and adds it to the buyer's down payment and the loan amount.

Assume: The purchase price is \$100,000. The buyer makes a \$5,000 down payment. The seller finances an additional \$15,000 down payment at 8 percent for 10 years. The balance of the purchase price is covered by a loan with a lending institution at the market interest rate of 10 percent.

Purchase Price	\$100,000
Less: Buyer's Down Payment	5,000
Seller Subsidized Payment	15,000
•	<u>- 20,000</u>
Mortgage Amount	\$ 80,000
Seller Subsidized Down Payment	15,000
PPF (10 years @ 8%)	x .012133
Monthly Payment	\$ 182.00
PPF (10 years @ 10%)	÷ .013215
CEV of Subsidized Down Paymer	nt $\$13,772.23$
CEV of Subsidized Down Paymer	
Buyer's Down Payment	5,000
Mortgage Amount	80,000
CEV of Transaction	\$98,772.23
rounded	\$98,800

Note: In some cases, part or all of the buyer's down payment will be financed by the buyer's parents, other relatives, or some other source. Unless this financing has some affect on the purchase price, no adjustments need to be made.

#### SUMMARY

Cash Equivalent Financing adjustments are made to recognize the affect of below market interest rates and other forms of "creative financing" on the purchase price of a property. This adjustment has been recognized in various statutes and court cases. This adjustment must be made before any other adjustments are made when using the comparable sales approach.

This section has differentiated between those items of a transaction that do not need adjustment and those items that do need adjustment. This section also describes the steps necessary in the cash equivalent adjustment process and gives examples of various types of adjustments. This section is not meant to cover all possible cash equivalent transactions. Buyers, sellers, investors, and brokers are constantly developing new methods of structuring the real estate transaction. This section is intended to provide the assessor with a basic understanding of the cash equivalent process and how to apply it to the more common situations.

# NOTE: Website links are not guaranteed as archival links.

## TOPIC

## WEBSITE ADDRESS

Act 11 - Manufactured & Mobile Homes http://www.legis.state.wi.us/2007/data/acts/07act11.pdf Act 86 - Clarification http://www.legis.state.wi.us/2007/data/acts/07Act86.pdf http://www.legis.state.wi.us/2007/data/AB580hst.html Act 86 - History

**Appraisal Foundation** http://www.appraisalfoundation.org Appraisal Institute http://www.appraisalinstitute.org

Assessor List http://www.revenue.wi.gov/training/assess/assrlist.pdf

Benevolent Retirement Home 130% Test

Chart http://www.revenue.wi.gov/equ/130 calc.pdf

http://www.dor.state.wi.us/forms/govtvc/pa-016.pdf Cable TV Personal Property Form (PA-016) http://www.revenue.wi.gov/pubs/slf/compexgd.pdf Computer Exemption Guidelines Electronic Real Estate Transfer Return https://ww2.revenue.wi.gov/RETRWebApp/application Exempt Computer Equipment - Appeal http://www.revenue.wi.gov/forms/manuf/pa-137.pdf

Frequently Asked Questions http://www.revenue.wi.gov/faqs/index-pt.html

Housing and Urban Development (HUD) http://www.hud.gov Internal Revenue Service (IRS) http://www.irs.gov

International Association of Assessing

Officers (IAAO) http://www.iaao.org

League of Wisconsin Municipalities http://www.lwm-info.org Marshall & Swift / Boeckh

http://marshallswift.com

NAICS Manual http://www.naics.com/manuals.htm National Cable and Telecommunications

Association http://www.ncta.com

**PAD System Instructions** http://www.revenue.wi.gov/eretr/training/viewpad.pdf Property Assessment Appeal Guide http://www.revenue.wi.gov/html/govpub.html#property

R. S. Means Company, Inc. http://www.rsmeans.com

Rural Housing Service (RHS) http://www.rurdev.usda.gov/rhs http://www.naics.com/manuals.htm SIC Manual

State Cartographer's Office www.sco.wisc.edu/

TID Criteria Matrix http://www.revenue.wi.gov/pubs/slf/tif/tif-trix.pdf

**Unindexed Depreciation Tables** http://www.revenue.wi.gov/slf/decbal.pdf

**Utility Taxation Information** http://www.revenue.wi.gov/html/govpub.html#utility

USDA Economic Research Service (corn

cost of production) http://www.ers.usda.gov USDA Economics and Statistics System at

Mann Library, Cornell University http://usda.mannlib.cornell.edu/MannUsda/homepage.do USDA Natural Resources Conservation

http://www.wi.nrcs.usda.gov/images/maps/mapping status web.jpg Service Map

USDA National Agricultural Statistics

Service (Corn prices, corn yield) http://www.nass.usda.gov/About NASS/index.asp Use Value Conversion Charge FAOs http://www.revenue.wi.gov/faqs/slf/usevalue.html Use Value - Eligible Programs http://www.dor.state.wi.us/pubs/slf/usprgm.pdf

> REVISED 12/10 A-48

Use Value -fads - Use Value conversion

charge per acre

**WHEDA** 

Wind Energy Systems Wind Energy Additional Information http://www.eere.energy.gov/ Wisconsin Agricultural Statistics Service

(corn price, corn yield)

Wisconsin Association of Assessing

Officers (WAAO)

Wisconsin Department of Revenue

Wisconsin Department of Revenue - State prescribed forms

Wisconsin Department of Revenue Assessor

Certification

Wisconsin Department of Revenue **Equalization District Offices** 

Wisconsin Department of Revenue Property

Tax FAOs

Wisconsin Farm Bureau Federation Wisconsin Government Finance Officers

Association

Wisconsin Municipal Clerks Association Wisconsin Register of Deeds Association

(WRDA)

Wisconsin State Statutes

Wisconsin Taxpayers Alliance

Wisconsin Technical Colleges

Blackhawk Technical College

Chippewa Valley Technical College Fox Valley Technical College Gateway Technical College Lakeshore Technical College Madison Area Technical College

Mid-State Technical College Milwaukee Area Technical College

Moraine Park Technical College

Nicolet Technical College North Central Technical College

Northeast Technical College Southwest Wisconsin Technical College Waukesha County Technical College Western Wisconsin Technical College

Wisconsin Technical College System Board

Wisconsin Indianhead Technical College

Wisconsin Towns Association

http://www.revenue.wi.gov/report/a.html#ag

http://www.wheda.com

http://www.renewwisconsin.org

http://www.nass.usda.gov/wi/

http://www.waao.org/

http://www.revenue.wi.gov

http://www.revenue.wi.gov/forms/govasr/spflist.html

http://www.revenue.wi.gov/training/assess/index.html

http://www.revenue.wi.gov/faqs/slf/sups.html

http://www.revenue.wi.gov/faqs/index-pt.html

http://www.wfbf.com/

http://www.wgfoa.org/

http://www.wisclerks.org/2/home.asp

http://www.wrdaonline.org

http://www.legis.state.wi.us/rsb/stats.html

http://www.wistax.org

http://www.witechcolleges.com/

www.blackhawk.edu

www.cvtc.edu www.fvtc.edu www.gtc.edu www.gotoltc.com www.matcmadison.edu

www.mstc.edu

www.matc.edu

http://www.moraine.tec.wi.us/

www.nicoletcollege.edu

www.ntc.edu www.nwtc.edu www.swtc.edu

www.wctc.edu www.wwtc.edu

www.witc.edu

http://www.witechcolleges.com/

http://www.wisctowns.com

# ACRONYM STANDS FOR

AFR Assessor Final Report (Replaced by MAR)
ANSI American National Standards Institute

ASCS Agricultural Stabilization and Conservation Service

BMIR Below Market Interest Rate

BOR Board of Review

BPT Bureau of Property Tax
CAD Computer-Aided Design

CAMA Computer Assisted Mass Appraisal CARS Cable Television Relay Service

CATV Cable TV or Community Antenna Television

CBD Central Business District

CEU Continuing Education Requirements
DNR Department of Natural Resources
DOA Department of Administration

DOR Department of Revenue

ECR Exempt Computer Value Report

EGI Effective Gross Income

EPA Environmental Protection Agency e-RETR Electronic Real Estate Transfer Return

ERTID Environmental Remediation Tax Incremental District
ERTIF Environmental Remediation Tax Incremental Finance

ETRA Economic Tax Recovery Act FAQ Frequently Asked Questions

FCC Federal Communications Commission

GI Gross Income

GIS Geographic Information System

GRM Gross Rent Multiplier

HAP Housing Assistance Payment
HUD Housing and Urban Development

IAAO International Association of Assessing Officers

IRR Internal Rate of Return
IRS Internal Revenue Service
LAN Local Area Network

LDS Local Distribution Service
LGS Local Government Services
LURA Land Use Restriction Agreement
MAR Municipal Assessment Report
MDS Multi-point Distribution Service

ME Management Expense
MFL Managed Forest Law

MLS Multiple Listing Service
MSO Multiple System Operator

NAICS North American Industry Classification System
NCTA National Cable and Telecommunications Association

NOI Net Operating Income
OCR Overall Capitalization Rate

OE Operating Expense

**RETR** 

PAD Provide Assessment Data

PAS Property Assessment Specialist
PILOT Payment in Lieu of Taxes
PRC Property Record Card
REA Rural Electric Association

RFP Request for Proposal
RHS Rural Housing Service
SCS Soil Conservation Service

SIC Standard Industrial Classification

SOA Statement of Assessment

SOT Statement of Taxes

TAR Tax Incremental District Assessment Report

Real Estate Transfer Return

TID Tax Incremental District
TIF Tax Incremental Finance

USC United States Code

USCGS United States Coast and Geodetic Survey USDA United States Department of Agriculture

USPAP Uniform Standards of Professional Appraisal Practices

WAAO Wisconsin Association of Assessing Officers

WAN Wide Area Network

WHEDA Wisconsin Housing and Economic Development Authority

WPAM Wisconsin Property Assessment Manual
WRDA Wisconsin Register of Deeds Association